PLACE: ET 6 MR NW 06-127

Thursday, September 21, 2017 10:00 am.



SUBDIVISION AUTHORITY MINUTES

MEETING NO. 38

PRESENT Blair McDow		Blair McDo	well, Chief Subdivision Officer				
1.	ADO	PTION OF AG	GENDA				
MOVED			Blair McDowell	Blair McDowell			
			That the Subdivision Authority Agenda for the Septem be adopted.	nber 21, 2017 meeting			
FOR THE MOTION		ON	Blair McDowell	CARRIED			
2.	ADOI	PTION OF MI	NUTES				
MOVED			Blair McDowell				
			That the Subdivision Authority Minutes for the September 14, 2017 meeting be adopted.				
FOR THE MOTION		ON	Blair McDowell	CARRIED			
3.	OLD BUSINESS						
1.							
MOVED			Blair McDowell				
			That the application for subdivision be Approved.				
FOR THE MOTION		ON	Blair McDowell	CARRIED			
4.	NEW	NEW BUSINESS					
1.		6-0452 0159-001	REVISION of conditionally approved plan of subdivision to create 21 single detached residential lots and 50 semi-detached residential lots from the NW 14-51-25-W4M located south of 28 Avenue SW and east of 156 Street SW; CHAPPELLE				
MOVED			Blair McDowell				
			That the application for subdivision be Approved.				
FOR THE MOTION			Blair McDowell	CARRIED			

2.	LDA17-0410	Tentative plan of subdivision to create one (1) add	litional single detached		
	257475963-001	residential lot from Lot 11, Block 2, Plan 1875 R, located north of Jasper Avenue NW and east of 81 Street NW; CROMDALE			
MOVED	·	Blair McDowell	Blair McDowell		
		That the application for subdivision be Approved	That the application for subdivision be Approved		
FOR TH	E MOTION	Blair McDowell	CARRIED		
3.	LDA17-0435	Tentative plan of subdivision to create one (1) add	litional single detached		
	258334263-001	residential lot from Lot 1, Block 9, Plan RN60, located north of 110 Avenu NW and west of 128 Street NW; WESTMOUNT			
MOVED	•	Blair McDowell			
	x	That the application for subdivision be Approved.	,		
FOR THE	E MOTION	Blair McDowell	CARRIED		
4.	LDA17-0437	Tentative plan of subdivision to create one (1) additional single detached residential lot from Lot 49, Block 12, Plan 4116 HW, located north of Saskatchewan Drive NW and West of 117 Street NW; WINDSOR PARK			
	#258510000-001				
MOVED		Blair McDowell			
		That the application for subdivision be Approved.			
FOR THE	E MOTION	Blair McDowell	CARRIED		
5. LDA17-0438 259213160-001		Tentative plan of subdivision to create one (1) additional single detached residential lot from Lots 10 and 11, Block 74, Plan 6813 AL, located north of 83 Avenue NW and west of 97 Street NW; STRATHCONA			
MOVED	L	Blair McDowell			
		That the application for subdivision be Approved.			
FOR THE	E MOTION	Blair McDowell	CARRIED		
6.	LDA17-0445 258690592-001	Tentative plan of subdivision to create one (1) additional single detached residential lot from Lot 32 and 33U, Block 7, Plan 1125 KS located south of 91 Avenue NW and west of 148 Street NW; PARKVIEW			
MOVED		Blair McDowell			
		That the application for subdivision be Approved.			
FOR THE	MOTION	Blair McDowell	CARRIED		
7.	LDA17-0450	Tentative plan of subdivision to create one (1) additional single detached			
	258443696-001	residential lot from Lot 23, Block 23, Plan 172 1761, located north of 114 Avenue NW and east of 123 Street NW; INGLEWOOD			
MOVED		Blair McDowell			
		That the application for subdivision be Approved.			
FOR THE	MOTION	Blair McDowell	CARRIED		

8.	LDA17-0456 259670716-001	Tentative plan of subdivision to create separate titles for a semi-detached dwelling from Lot 28, Block 11, Plan 1131 HW, located north of 103 Avenue NW and east of 149 Street NW; GROVENOR			
MOVEI)	Blair McDowell			
		That the application for subdivision be Approved As A	mended		
FOR TH	IE MOTION	Blair McDowell	CARRIED		
9.	LDA17-0459 259981551-001	Tentative plan of subdivision to create one (1) additional single detached residential lot from Lot 10, Block 22, Plan 2655 HW, located south of 71 Avenue and west 95 of Street; HAZELDEAN			
MOVED		Blair McDowell			
		That the application for subdivision be Approved.			
FOR TH	E MOTION	Blair McDowell	CARRIED		
10.	LDA17-0461 259992081-001	Tentative plan of subdivision to create one (1) additional single detached residential lot from Lot 11, Block 7, Plan 2947 HW, located south of 93 Avenue and east of 86 Street; STRATHEARN			
MOVED		Blair McDowell			
		That the application for subdivision be Approved.			
FOR TH	E MOTION	Blair McDowell	CARRIED		
11.	LDA17-0471 246694916-001	Tentative plan of subdivision to create separate titles for a semi-detached dwelling from Lot 56, Block 2, Plan RN63, located north of 121 Avenue NW and west of 80 Street NW; EASTWOOD			
MOVED		Blair McDowell			
		That the application for subdivision be Approved As A	mended.		
FOR TH	E MOTION	Blair McDowell	CARRIED		
5.	ADJOURMENT				
	The meeting adjourned at 10:05 a.m.				



7th Floor, Edmonton Tower 10111 – 104 Avenue NW Edmonton, Alberta T5J 0J4

September 21, 2017

File No. LDA16-0452

Stantec Consulting Ltd. 10160 - 112 Street NW Edmonton, AB T5K 2L6

ATTENTION: Nick Dyjack

RE: REVISION of conditionally approved plan of subdivision to create 21 single detached residential lots and 50 semi-detached residential lots from the NW 14-51-25-W4M located south of 28 Avenue SW and east of 156 Street SW; CHAPPELLE

The application converts six (6) semi-detached lots to six (6) single detached lots.

- I The Subdivision by Plan is APPROVED on September 21, 2017, subject to the following conditions:
 - 1. that the owner enter into a Servicing Agreement with the City of Edmonton pursuant to Section 655 of the Municipal Government Act;
 - 2. that the owner shall submit redline revisions or resubmit engineering drawings for Chappelle Stage 52, subject to the extent of the proposed revisions, to the satisfaction of Subdivision and Development Coordination;
 - 3. that the owner prepare the necessary plans and documentation to grant new or carry forward existing easements and restrictive covenants in favour of the City of Edmonton, EPCOR
 - Distribution & Transmission Inc., and EPCOR Water Services Inc., as required by the aforementioned agencies or shown on the engineering drawings that are deemed to be part of the Servicing Agreement;
 - 4. that the owner be permitted to register this plan of subdivision in phases in sequential order, at the discretion of the Chief Subdivision Officer, having regard to the provision of roadways, Municipal Reserve (MR), and the logical extension of services, as shown on the "Conditions of Approval" map, Enclosure I;
 - that the owner register a freeboard restrictive covenant in favour of the City of Edmonton against the lots backing onto the Storm Water Management Facility (SWMF) as shown on the "Conditions of Approval" map, Enclosure I; and
 - 6. that the owner pay all outstanding property taxes prior to the endorsement of the plan of survey.

II That the Servicing Agreement required in Clause I (1) contain, among other things, the following:

- 1. that the owner pay all servicing costs, assessments, roadway modification costs (including but not limited to sidewalk, shared use path and/or transit infrastructure), construction costs and inspection costs required by this subdivision;
- 2. that the owner pay all costs specified in the Servicing Agreement prior to endorsement of the plan of survey;
- 3. that the owner pay the Drainage Assessments applicable to this subdivision;
- 4. that the owner pay the Arterial Roadway Assessments applicable to this subdivision;
- 5. that the owner submits an Erosion and Sediment Control (ESC) Plan specific for this development and for implementation during and after construction in accordance with the City of Edmonton ESC Guidelines and Field Manual;
- 6. that the owner submits detailed engineering drawings and technical studies in accordance with the City of Edmonton Design and Construction Standards and to the satisfaction of the City Departments and affected utility agencies;
- 7. that the engineering drawings include a temporary 4 m gravel surface emergency access with T-bollards, with Phase 2, to the satisfaction of Transportation Planning and Engineering as shown on the "Conditions of Approval" map, Enclosure I. This roadway will be required prior to CCC for roads (or when required by Transportation Planning and Engineering);
- that the owner design the SWMF to the ultimate standard and construct the interim requirement, including all necessary off site storm infrastructure and accommodations for major drainage to the satisfaction of Drainage Planning and Engineering, as shown on the "Conditions of Approval" map, Enclosure I; and
- 9. that the owner construct all fences wholly on privately-owned lands, to the satisfaction of Transportation Planning and Engineering and Parkland Developer Services, as shown on the "Conditions of Approval" map, Enclosure I.

Enclosure I is a map of the subdivision identifying major conditions of this approval.

MR for the NW 14-51-25-W4M was addressed by Deferred Reserve Caveat (DRC) through LDA15-0176. The DRC will carry forward on title.

Please be advised that this revision is not an extension of the approval and is valid for one (1) year from the date on which the subdivision approval was given to the original application. An extension beyond that time may be granted by the City of Edmonton.

Please be advised that an appeal may be lodged in accordance to Section 678 of the Municipal Government Act with the Subdivision and Development Appeal Board, 10019 – 103 Avenue NW, Edmonton Alberta, T5J 0G9, within 14 days from the date of the receipt of this decision. The date of receipt of the decision is deemed to be five (5) days from the date the decision is mailed.

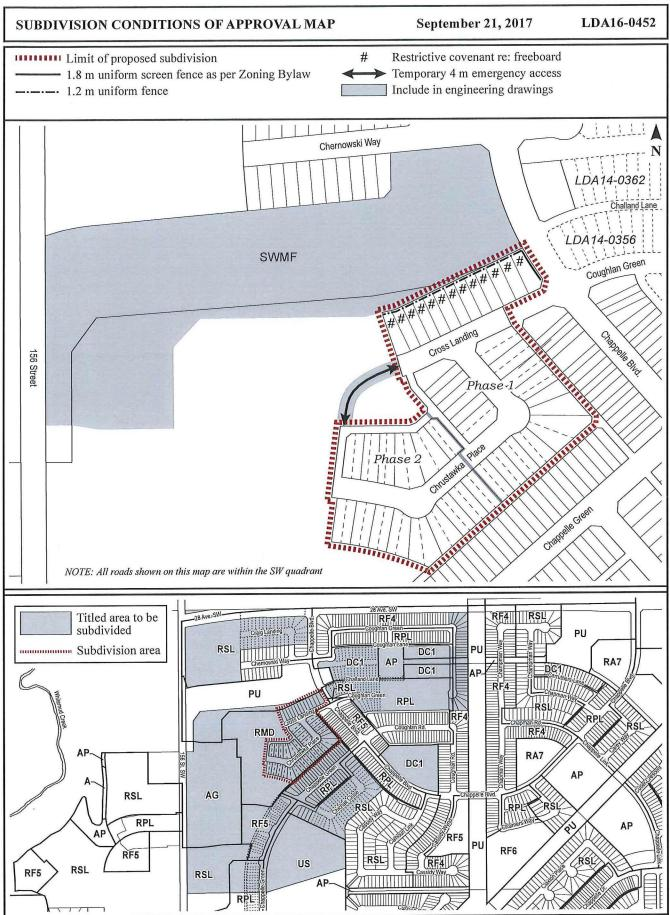
If you have further questions, please contact Kyle Witiw at kyle.witiw@edmonton.ca or 780-442-4308.

Regards,

Blair McDowell Subdivision Authority

BM/kw/Posse #230920159-001

Enclosure





7th Floor, Edmonton Tower 10111 – 104 Avenue NW Edmonton, Alberta T5J 0J4

September 21, 2017

File No. LDA17-0410

Hagen Surveys Ltd. 8929 - 20 Street NW Edmonton, AB T6P 1K8

ATTENTION: Roy Maxwell

RE: Tentative plan of subdivision to create one (1) additional single detached residential lot from Lot 11, Block 2, Plan 1875 R, located north of Jasper Avenue NW and east of 81 Street NW; **CROMDALE**

The Subdivision by Plan is REFUSED on September 21, 2017 for the following reason(s):

- pursuant to Section 654(1) (a) & (b) of the Municipal Government Act, the Subdivision Authority must ensure that the lots being created can accommodate development that will conform to the statutory plan, in this case the Stadium Station Area Redevelopment Plan. Section 11.17.4.6 of the Stadium Station Area Redevelopment Plan states that new development "shall reflect the character and proportions of existing pre-1940 structures in the District". The vast majority of existing development, both pre-1940 and newer, within this DC1 (Area 3) Viewpoint Direct Development Control District (which does not authorize variances) consists of two-storey single family houses; and
- 2. with respect to the above and pursuant to section 11.17.4.11 of the Stadium Station Area Redevelopment Plan, minimum site and yard requirements shall be in accordance with Section 140.4, Clauses (6) to (8) of the Land Use Bylaw 5800, as amended. Clause (8) states that houses being proposed at a height of 7.5 m or more (which is standard to achieve a two-storey house), must maintain side setbacks of at least 2 m on each side. Given that the subdivision proposes two lots at 7.6 m in width, this would yield only 3.6 m of developable width for the future houses on these lots. As such, it is the opinion of the Subdivision Authority that these lots cannot be developed in conformance with the Stadium Station Area Redevelopment Plan.

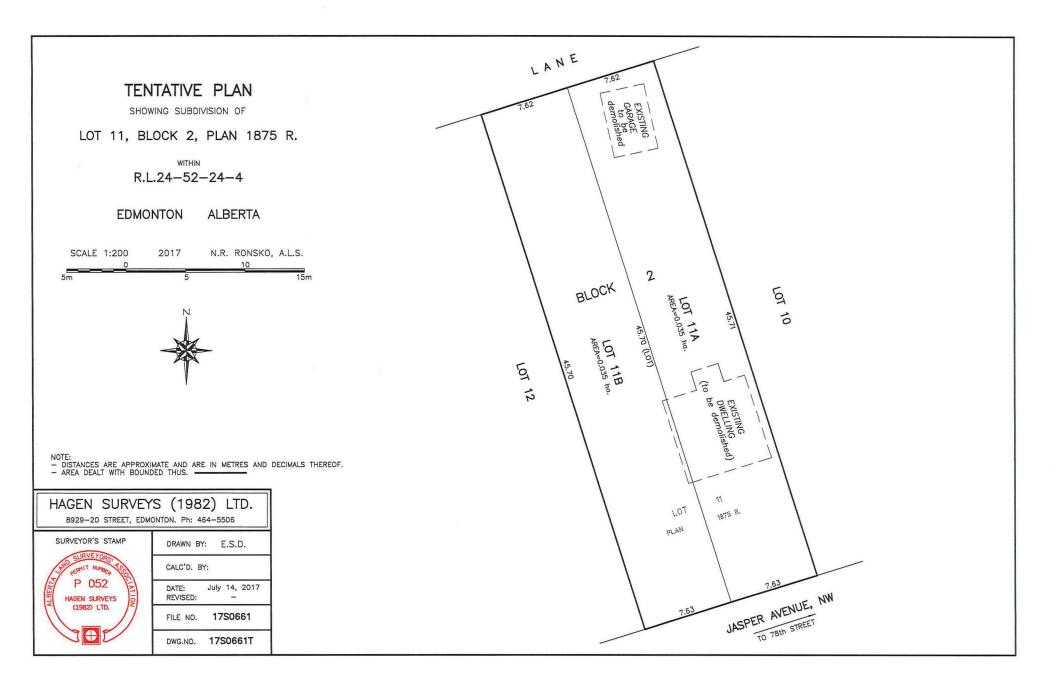
Please be advised that the owner may lodge an appeal in accordance with Section 678 of the Municipal Government Act with the Subdivision and Development Appeal Board, 10019 – 103 Avenue NW, Edmonton Alberta, T5J 0G9, within 14 days from the date of the receipt of this decision. The date of receipt of the decision is deemed to be five (5) days from the date the decision is mailed.

If you have further questions, please contact Adam Todd at geraldadam.todd@edmonton.ca or 780-496-8080.

Regards,

Blair McDowell Subdivision Authority

BM/at/Posse #257475963-001





7th Floor, Edmonton Tower 10111 – 104 Avenue NW Edmonton, Alberta T5J 0J4

September 21, 2017

File No. LDA17-0435

Satt Engineering Ltd. 3132 Parsons Road NW Edmonton, AB T6N 1L6

ATTENTION: Floyd Strochinski

RE: Tentative plan of subdivision to create one (1) additional single detached residential lot from Lot
 1, Block 9, Plan RN60, located north of 110 Avenue NW and west of 128 Street NW;
 WESTMOUNT

The Subdivision by Plan is APPROVED on September 21, 2017, subject to the following conditions:

- that the owner obtain a permit to demolish the existing dwelling and garage prior to endorsement of the final plan. Demolition permits can be obtained from Development Services located on the 2nd floor of Edmonton Tower at 10111 - 104 Avenue NW; and
- 2. that the owner pay all outstanding property taxes prior to the endorsement of the plan of survey.

- that the owner is required to make satisfactory arrangements for, and pay all costs associated with separate servicing to each lot, as well as the modification, relocation and/or removal of existing services. For further information, please contact: EPCOR Distribution & Transmission Inc. (780-4124000), TELUS Communications (Edmonton) Inc. (Real Estate Division [Rights of Way] 780-5082456), ATCO Gas (780-4245222) and Drainage Planning and Engineering (water and sewer 780-4965444);
- that the owner be aware of an existing power pole in the lane that may interfere with future access to the proposed northern lot, as shown on the enclosure. Should relocation of the pole be required, all costs associated with the relocation will be borne by the owner. Contact Ron Hewitt (780-412-3128) of EPCOR Customer Engineering for more information;
- 3. that the existing services (water and sanitary) enter the proposed subdivision approximately 9.5 m north of the south property line of Lot 1. As per the Sewers and Waterworks Bylaws, these services cannot cross the proposed property line;
- 4. that if power service crosses the proposed property line the owner may be required to provide a blanket easement in favour of EPCOR Distribution & Transmission Inc. If required, said easement shall be registered prior to or concurrent with the final plan (contact EPCOR Land and Administration Group at 780-412-3252);

- 5. that the owner shall ensure that any change in property boundaries does not cause any structures on site to become non-compliant with the *Safety Codes Act* and *Alberta Building Code*. Permits may be required for such changes. Please contact 311 for more information;
- 6. that the next step in the subdivision process is to have a legal instrument prepared (ie. Plan of Survey) in order to register the approved subdivision. The legal instrument is then forwarded to the City for endorsement along with the endorsement fee (\$649.00) and subsequently released to the applicant for registration at the Land Titles Office;
- 7. that the Subdivision Authority will not endorse the plan of subdivision or other instrument until the appeal period as prescribed by the Municipal Government Act, 2000 has lapsed;
- that the approval is valid for one (1) year from the date on which the subdivision approval is given to the application. An extension beyond that time may be granted by the City of Edmonton; and
- 9. that the owner may lodge an appeal in accordance with Section 678 of the Municipal Government Act with the Subdivision and Development Appeal Board, 10019 – 103 Avenue NW, Edmonton Alberta, T5J 0G9, within 14 days from the date of the receipt of this decision. The date of receipt of the decision is deemed to be five (5) days from the date the decision is mailed.

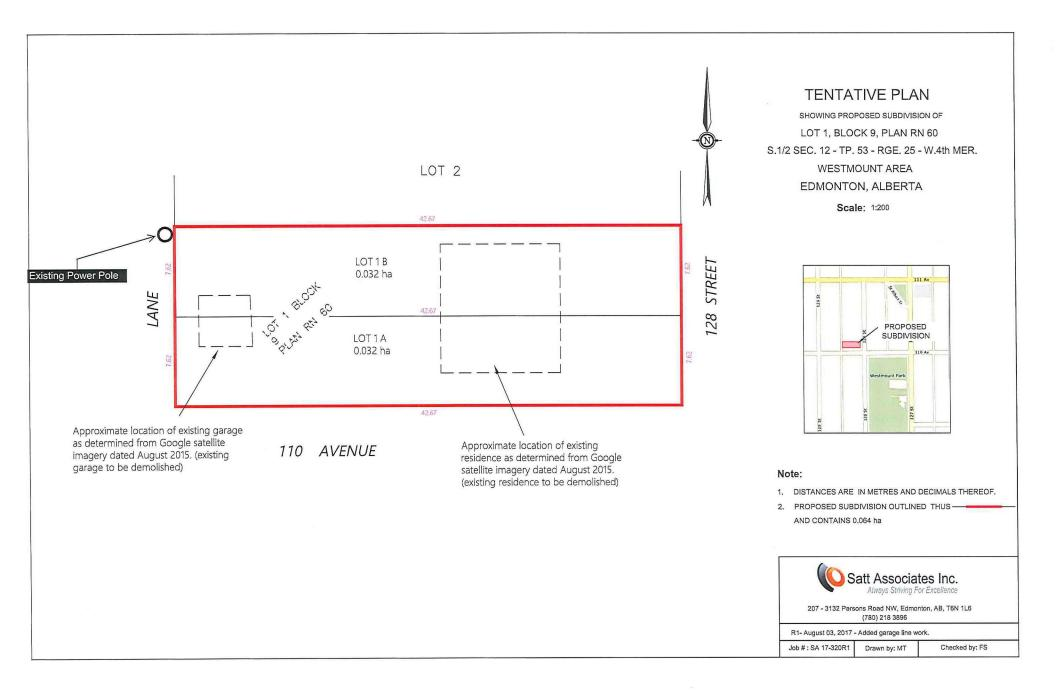
If you have further questions, please contact Stephanie Mah at stephanie.mah@edmonton.ca or 780-442-5387.

Regards,

Blair McDowell Subdivision Authority

BM/sm/Posse #258334263-001

Enclosure





7th Floor, Edmonton Tower 10111 – 104 Avenue NW Edmonton, Alberta T5J 0J4

September 21, 2017

File No. LDA17-0437

William Yin 8307 - Saskatchewan Drive NW Edmonton, AB T6G 2A7

RE: Tentative plan of subdivision to create one (1) additional single detached residential lot from Lot 49, Block 12, Plan 4116 HW, located north of Saskatchewan Drive NW and West of 117 Street NW; WINDSOR PARK

The Subdivision by Plan is APPROVED on September 21, 2017, subject to the following conditions:

- 1. that the final plan of survey shall conform to the attached revised tentative plan;
- 2. that the owner obtain a permit to demolish the existing dwelling and garage prior to endorsement of the final plan. Demolition permits can be obtained from Development Services located on the 2nd floor of Edmonton Tower at 10111 104 Avenue NW; and
- 3. that the owner pay all outstanding property taxes prior to the endorsement of the plan of survey.

- that the owner is required to make satisfactory arrangements for, and pay all costs associated with separate servicing to each lot, as well as the modification, relocation and/or removal of existing services. For further information, please contact: EPCOR Distribution & Transmission Inc. (780-4124000), TELUS Communications (Edmonton) Inc. (Real Estate Division [Rights of Way] 780-5082456), ATCO Gas (780-4245222) and Drainage Planning and Engineering (water and sewer 780-4965444);
- 2. that the existing services (water and sanitary) enter the proposed subdivision off of the lane approximately 10.67 m north of the south property line of Lot 49. The existing storm service enters the proposed subdivision off of Saskatchewan Drive approximately 13.78 m north of the south property line of Lot 49. As per the Sewers and Waterworks Bylaws, these services cannot cross the proposed property line;
- that if power service crosses the proposed property line the owner may be required to provide a blanket easement in favour of EPCOR Distribution & Transmission Inc. If required, said easement shall be registered prior to or concurrent with the final plan (contact EPCOR Land and Administration Group at 780-412-3252);

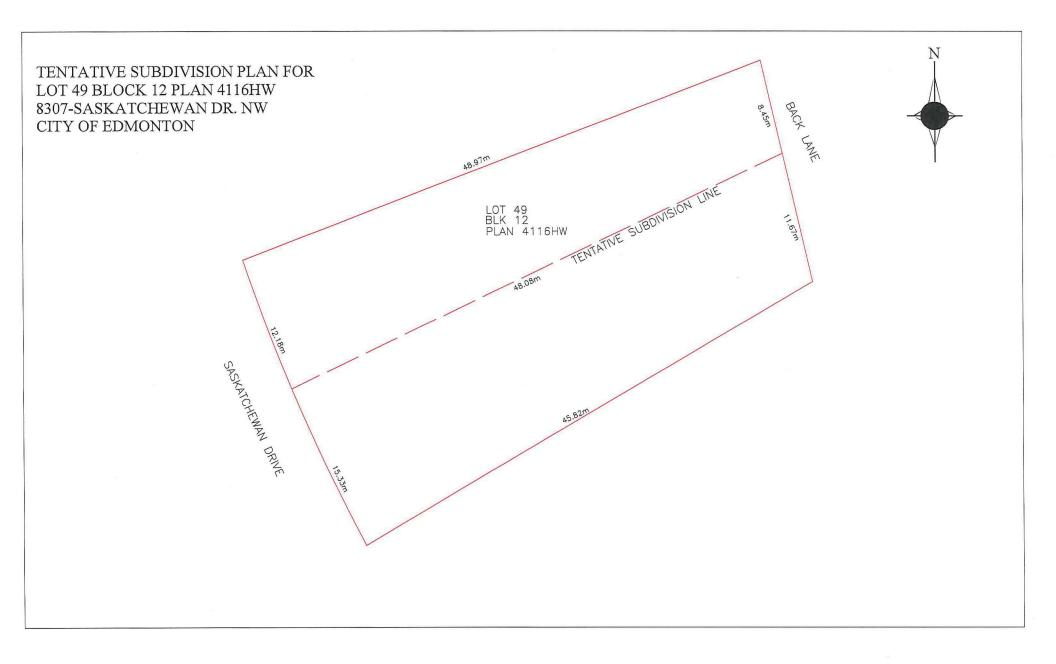
- 4. that the owner shall ensure that any change in property boundaries does not cause any structures on site to become non-compliant with the *Safety Codes Act* and *Alberta Building Code*. Permits may be required for such changes. Please contact 311 for more information;
- 5. that the next step in the subdivision process is to have a legal instrument prepared (ie. Plan of Survey) in order to register the approved subdivision. The legal instrument is then forwarded to the City for endorsement along with the endorsement fee (\$649.00) and subsequently released to the applicant for registration at the Land Titles Office;
- 6. that the Subdivision Authority will not endorse the plan of subdivision or other instrument until the appeal period as prescribed by the Municipal Government Act, 2000 has lapsed;
- that the approval is valid for one (1) year from the date on which the subdivision approval is given to the application. An extension beyond that time may be granted by the City of Edmonton; and
- 8. that the owner may lodge an appeal in accordance with Section 678 of the Municipal Government Act with the Subdivision and Development Appeal Board, 10019 – 103 Avenue NW, Edmonton Alberta, T5J 0G9, within 14 days from the date of the receipt of this decision. The date of receipt of the decision is deemed to be five (5) days from the date the decision is mailed.

If you have further questions, please contact Stuart Carlyle at stuart.carlyle@edmonton.ca or 780-496-6068.

Regards,

Blair McDowell Subdivision Authority

BM/sc/Posse #258510000-001





7th Floor, Edmonton Tower 10111 – 104 Avenue NW Edmonton, Alberta T5J 0J4

September 21, 2017

File No. LDA17-0438

Hagen Surveys Ltd. 8929-20 Street NW Edmonton, AB T6P 1K8

ATTENTION: Roy Maxwell

RE: Tentative plan of subdivision to create one (1) additional single detached residential lot from Lots 10 and 11, Block 74, Plan 6813 AL, located north of 83 Avenue NW and west of 97 Street NW; STRATHCONA

The Subdivision by Plan is APPROVED on September 21, 2017, subject to the following conditions:

- that the owner obtain a permit to demolish the existing dwelling and garage prior to endorsement of the final plan. Demolition permits can be obtained from Development Services located on the 2nd floor of Edmonton Tower at 10111 - 104 Avenue NW; and
- 2. that the owner pay all outstanding property taxes prior to the endorsement of the plan of survey.

- that the owner is required to make satisfactory arrangements for, and pay all costs associated with separate servicing to each lot, as well as the modification, relocation and/or removal of existing services. For further information, please contact: EPCOR Distribution & Transmission Inc. (780-412-4000), TELUS Communications (Edmonton) Inc. (Real Estate Division [Rights of Way] 780-508-2456), ATCO Gas (780-424-5222) and Drainage Planning and Engineering (water and sewer 780-496-5444);
- that the existing services (water and sanitary) enter the proposed subdivision approximately 81.38 m west of the west property line of 97 Street NW. As per the Sewers and Waterworks Bylaws, these services cannot cross the proposed property line;
- 3. that if power service crosses the proposed property line the owner may be required to provide a blanket easement in favour of EPCOR Distribution & Transmission Inc. If required, said easement shall be registered prior to or concurrent with the final plan (contact EPCOR Land and Administration Group at 780-412-3252);
- 4. that the owner shall ensure that any change in property boundaries does not cause any structures on site to become non-compliant with the *Safety Codes Act* and *Alberta Building Code*. Permits may be required for such changes. Please contact 311 for more information;

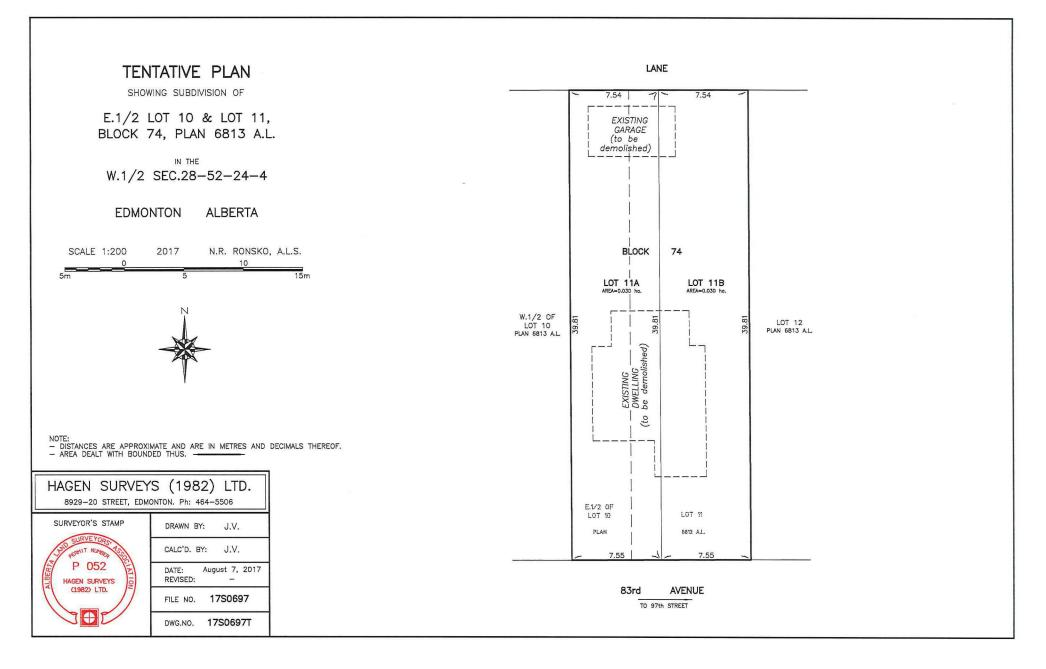
- 5. that the next step in the subdivision process is to have a legal instrument prepared (ie. Plan of Survey) in order to register the approved subdivision. The legal instrument is then forwarded to the City for endorsement along with the endorsement fee (\$649.00) and subsequently released to the applicant for registration at the Land Titles Office;
- 6. that the Subdivision Authority will not endorse the plan of subdivision or other instrument until the appeal period as prescribed by the Municipal Government Act, 2000 has lapsed;
- that the approval is valid for one (1) year from the date on which the subdivision approval is given to the application. An extension beyond that time may be granted by the City of Edmonton; and
- that the owner may lodge an appeal in accordance with Section 678 of the Municipal Government Act with the Subdivision and Development Appeal Board, 10019 – 103 Avenue NW, Edmonton Alberta, T5J 0G9, within 14 days from the date of the receipt of this decision. The date of receipt of the decision is deemed to be five (5) days from the date the decision is mailed.

If you have further questions, please contact Tina Lee at tina.lee@edmonton.ca or 780-496-1758.

Regards,

Blair McDowell Subdivision Authority

BM/tl/Posse #259213160-001





7th Floor, Edmonton Tower 10111 – 104 Avenue NW Edmonton, Alberta T5J 0J4

September 21, 2017

File No. LDA17-0445

Sean Gerke 312 Saddleback Road NW Edmonton, AB T6J 4R7

ATTENTION: Sean Gerke

RE: Tentative plan of subdivision to create one (1) additional single detached residential lot from Lot 32 and 33U, Block 7, Plan 1125 KS located south of 91 Avenue NW and west of 148 Street NW; PARKVIEW

The Subdivision by Plan is APPROVED on September 21, 2017, subject to the following conditions:

- 1. that the final plan of survey shall conform to the attached revised tentative plan;
- 2. that the owner obtain a permit to demolish the existing dwelling and garage prior to endorsement of the final plan. Demolition permits can be obtained from Development Services located on the 2nd floor of Edmonton Tower at 10111 104 Avenue NW; and
- 3. that the owner pay all outstanding property taxes prior to the endorsement of the plan of survey.

- that the owner is required to make satisfactory arrangements for, and pay all costs associated with separate servicing to each lot, as well as the modification, relocation and/or removal of existing services. For further information, please contact: EPCOR Distribution & Transmission Inc. (780-412-4000), TELUS Communications (Edmonton) Inc. (Real Estate Division [Rights of Way] 780-508-2456), ATCO Gas (780-424-5222) and Drainage Planning and Engineering (water and sewer 780-496-5444);
- 2. that the existing services (water and sanitary) enter the proposed subdivision approximately 7.7 m north of the south property line of Lot 32. The existing storm service enters the proposed subdivision approximately 8.2 m north of the south property line of Lot 32. As per the Sewers and Waterworks Bylaws, these services cannot cross the proposed property line;
- that if power service crosses the proposed property line the owner may be required to provide a blanket easement in favour of EPCOR Distribution & Transmission Inc. If required, said easement shall be registered prior to or concurrent with the final plan (contact EPCOR Land and Administration Group at 780-412-3252);

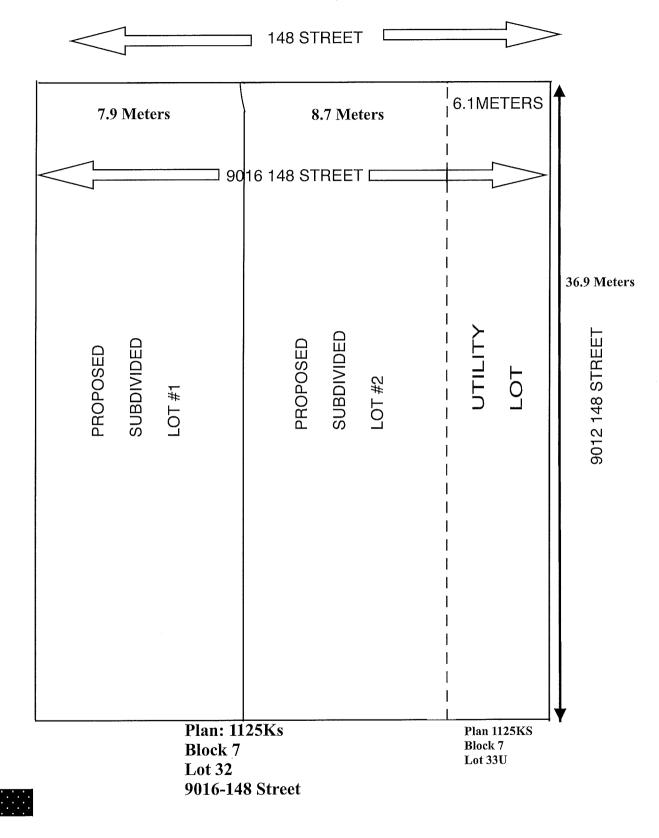
- 4. that the owner shall ensure that any change in property boundaries does not cause any structures on site to become non-compliant with the *Safety Codes Act* and *Alberta Building Code*. Permits may be required for such changes. Please contact 311 for more information;
- 5. that the next step in the subdivision process is to have a legal instrument prepared (ie. Plan of Survey) in order to register the approved subdivision. The legal instrument is then forwarded to the City for endorsement along with the endorsement fee (\$649.00) and subsequently released to the applicant for registration at the Land Titles Office;
- 6. that the Subdivision Authority will not endorse the plan of subdivision or other instrument until the appeal period as prescribed by the Municipal Government Act, 2000 has lapsed;
- that the approval is valid for one (1) year from the date on which the subdivision approval is given to the application. An extension beyond that time may be granted by the City of Edmonton; and
- that the owner may lodge an appeal in accordance with Section 678 of the Municipal Government Act with the Subdivision and Development Appeal Board, 10019 – 103 Avenue NW, Edmonton Alberta, T5J 0G9, within 14 days from the date of the receipt of this decision. The date of receipt of the decision is deemed to be five (5) days from the date the decision is mailed.

If you have further questions, please contact Adam Todd at geraldadam.todd@edmonton.ca or 780-496-8080.

Regards,

Blair McDowell Subdivision Authority

BM/at/Posse #258690592-001



NORTH



7th Floor, Edmonton Tower 10111 – 104 Avenue NW Edmonton, Alberta T5J 0J4

September 21, 2017

File No. LDA17-0450

Delta Land Surveys Ltd. 9809 - 89 Avenue NW Edmonton, AB T6E 2S3

ATTENTION: John Sung

RE: Tentative plan of subdivision to create one (1) additional single detached residential lot from Lot 23, Block 23, Plan 172 1761, located north of 114 Avenue NW and east of 123 Street NW; INGLEWOOD

The Subdivision by Plan is APPROVED on September 21, 2017, subject to the following conditions:

- that the existing "Transfer of Easement" (1344 FP) be discharged and the owner register a strata easement around the combined sewer trunk within proposed Lot 23B, as shown on Enclosure II; and
- 2. that the owner pay all outstanding property taxes prior to the endorsement of the plan of survey.

- that the owner is required to make satisfactory arrangements for, and pay all costs associated with separate servicing to each lot, as well as the modification, relocation and/or removal of existing services. For further information, please contact: EPCOR Distribution & Transmission Inc. (780-412-4000), TELUS Communications (Edmonton) Inc. (Real Estate Division [Rights of Way] 780-508-2456), ATCO Gas (780-424-5222) and Drainage Planning and Engineering (water and sewer 780-496-5444);
- that the existing services (water and sanitary) enter the proposed subdivision approximately 8.60 m north of the south property line of Lot 23. As per the Sewers and Waterworks Bylaws, these services cannot cross the proposed property line;
- 3. that if power service crosses the proposed property line the owner may be required to provide a blanket easement in favour of EPCOR Distribution & Transmission Inc. If required, said easement shall be registered prior to or concurrent with the final plan (contact EPCOR Land and Administration Group at 780-412-3252);
- 4. that the owner shall ensure that any change in property boundaries does not cause any structures on site to become non-compliant with the *Safety Codes Act* and *Alberta Building Code*. Permits may be required for such changes. Please contact 311 for more information;

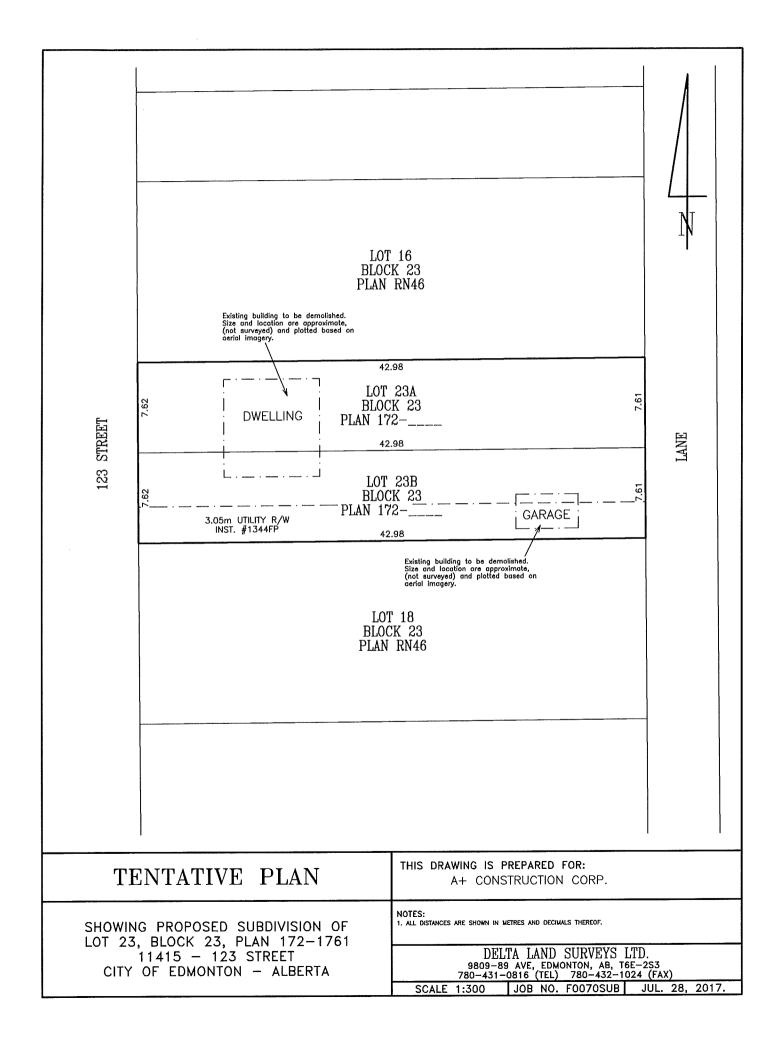
- 5. that the next step in the subdivision process is to have a legal instrument prepared (ie. Plan of Survey) in order to register the approved subdivision. The legal instrument is then forwarded to the City for endorsement along with the endorsement fee (\$649.00) and subsequently released to the applicant for registration at the Land Titles Office;
- 6. that the Subdivision Authority will not endorse the plan of subdivision or other instrument until the appeal period as prescribed by the Municipal Government Act, 2000 has lapsed;
- that the approval is valid for one (1) year from the date on which the subdivision approval is given to the application. An extension beyond that time may be granted by the City of Edmonton; and
- that the owner may lodge an appeal in accordance with Section 678 of the Municipal Government Act with the Subdivision and Development Appeal Board, 10019 – 103 Avenue NW, Edmonton Alberta, T5J 0G9, within 14 days from the date of the receipt of this decision. The date of receipt of the decision is deemed to be five (5) days from the date the decision is mailed.

If you have further questions, please contact Stephanie Mah at stephanie.mah@edmonton.ca or 780-442-5387.

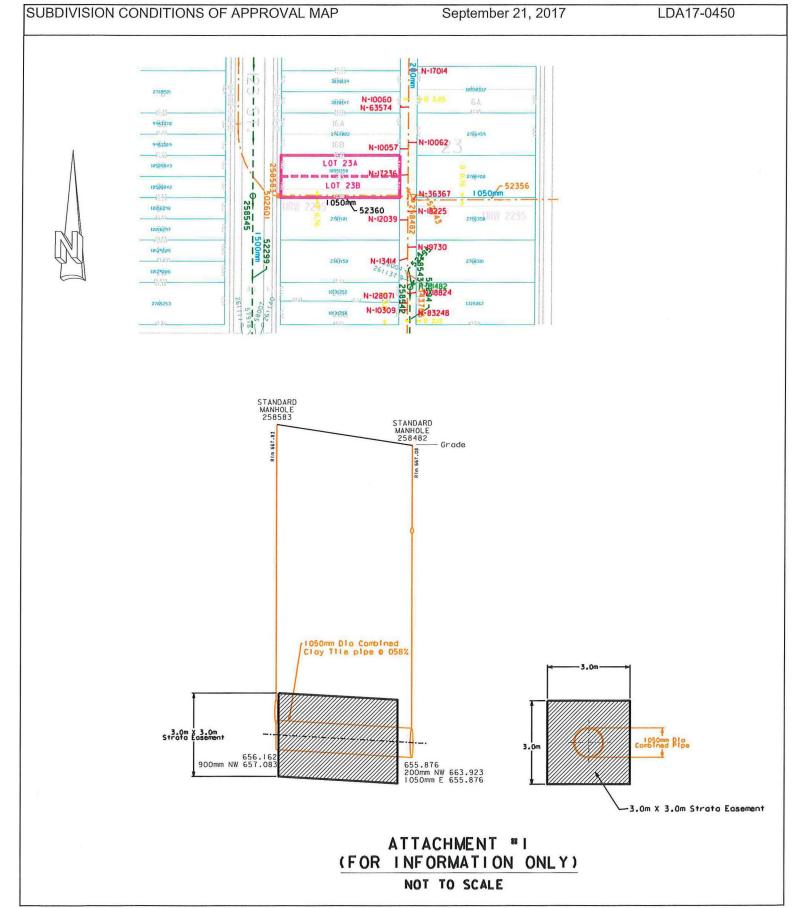
Regards,

Blair McDowell Subdivision Authority

BM/sm/Posse #258443696-001



ENCLOSURE II



pipe Profile.dgn 8/31/2017 11:58:15 AM The City provides no warranty for any inaccuracies in the information provided



7th Floor, Edmonton Tower 10111 – 104 Avenue NW Edmonton, Alberta T5J 0J4

September 21, 2017

File No. LDA17-0456

Satt Engineering Ltd. 207, 3132-Parsons Road NW Edmonton, AB T6N 1L6

ATTENTION: Floyd Strochinski

RE: Tentative plan of subdivision to create separate titles for a semi-detached dwelling from Lot 28, Block 11, Plan 1131 HW, located north of 103 Avenue NW and east of 149 Street NW; GROVENOR

The Subdivision by Plan is APPROVED on September 21, 2017, subject to the following conditions:

- 1. that the owner make satisfactory arrangements with Drainage Planning and Engineering for the provision of separate services (water and sanitary) to the proposed southern lot;
- that the owner obtain a permit to demolish the existing dwelling and garage prior to endorsement of the final plan. Demolition permits can be obtained from Development Services located on the 2nd floor of Edmonton Tower at 10111 - 104 Avenue NW; and
- 3. that the owner pay all outstanding property taxes prior to the endorsement of the plan of survey.

- that the owner is required to make satisfactory arrangements for, and pay all costs associated with separate servicing to each lot, as well as the modification, relocation and/or removal of existing services. For further information, please contact: EPCOR Distribution & Transmission Inc. (780-412-4000), TELUS Communications (Edmonton) Inc. (Real Estate Division [Rights of Way] 780-508-2456), ATCO Gas (780-424-5222) and Drainage Planning and Engineering (water and sewer 780-496-5444);
- 2. that if power service crosses the proposed property line the owner may be required to provide a blanket easement in favour of EPCOR Distribution & Transmission Inc. If required, said easement shall be registered prior to or concurrent with the final plan (contact EPCOR Land and Administration Group at 780-412-3252);
- 3. that the owner shall ensure that any change in property boundaries does not cause any structures on site to become non-compliant with the *Safety Codes Act* and *Alberta Building Code*. Permits may be required for such changes. Please contact 311 for more information;

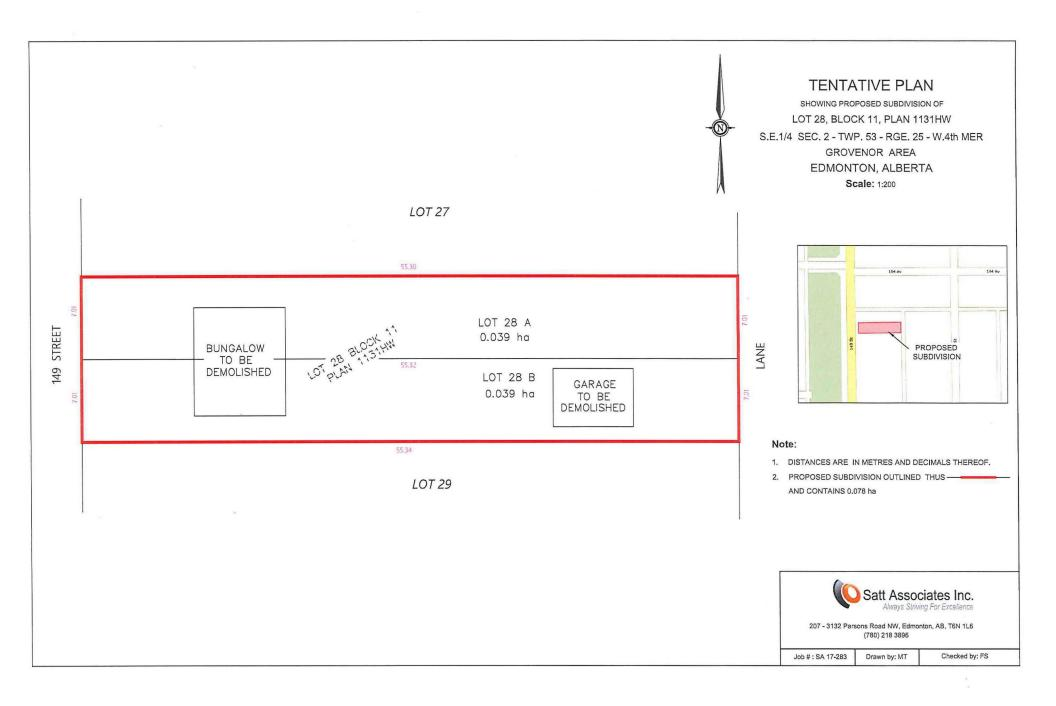
- 4. that the next step in the subdivision process is to have a legal instrument prepared (ie. Plan of Survey) in order to register the approved subdivision. The legal instrument is then forwarded to the City for endorsement along with the endorsement fee (\$649.00) and subsequently released to the applicant for registration at the Land Titles Office;
- 5. that the Subdivision Authority will not endorse the plan of subdivision or other instrument until the appeal period as prescribed by the Municipal Government Act, 2000 has lapsed;
- that the approval is valid for one (1) year from the date on which the subdivision approval is given to the application. An extension beyond that time may be granted by the City of Edmonton; and
- 7. that the owner may lodge an appeal in accordance with Section 678 of the Municipal Government Act with the Subdivision and Development Appeal Board, 10019 – 103 Avenue NW, Edmonton Alberta, T5J 0G9, within 14 days from the date of the receipt of this decision. The date of receipt of the decision is deemed to be five (5) days from the date the decision is mailed.

If you have further questions, please contact Tina Lee at tina.lee@edmonton.ca or 780-496-1758.

Regards,

Blair McDowell Subdivision Authority

BM/tl/Posse #259670716-001





7th Floor, Edmonton Tower 10111 – 104 Avenue NW Edmonton, Alberta T5J 0J4

September 21, 2017

File No. LDA17-0459

Pals Geomatics Corp 10704 - 176 Street NW Edmonton Ab, T5S 1G7

ATTENTION: Ben de Jong

RE: Tentative plan of subdivision to create one (1) additional single detached residential lot from Lot 10, Block 22, Plan 2655 HW, located south of 71 Avenue and west 95 of Street; **HAZELDEAN**

The Subdivision by Plan is APPROVED on September 21, 2017, subject to the following conditions:

- that the owner enter into a Servicing Agreement with the City of Edmonton for the payment of the applicable Permanent Area Contributions, pursuant to Section 655 of the Municipal Government Act (contact Susana Maki (780) 423-6889);
- 2. that the owner pay all outstanding property taxes prior to the endorsement of the plan of survey.

- that the owner is required to make satisfactory arrangements for, and pay all costs associated with separate servicing to each lot, as well as the modification, relocation and/or removal of existing services. For further information, please contact: EPCOR Distribution & Transmission Inc. (780-412-4000), TELUS Communications (Edmonton) Inc. (Real Estate Division [Rights of Way] 780-508-2456), ATCO Gas (780-424-5222) and Drainage Planning and Engineering (water and sewer 780-496-5444);
- 2. that the existing services (water and sanitary) enter the proposed subdivision approximately 9.1 m west of the east property line of lot 10. As per the Sewers and Waterworks Bylaws, these services cannot cross the proposed property line;
- 3. that if power service crosses the proposed property line the owner may be required to provide a blanket easement in favour of EPCOR Distribution & Transmission Inc. If required, said easement shall be registered prior to or concurrent with the final plan (contact EPCOR Land and Administration Group at 780-412-3252);
- 4. that the owner shall ensure that any change in property boundaries does not cause any structures on site to become non-compliant with the *Safety Codes Act* and *Alberta Building Code*. Permits may be required for such changes. Please contact 311 for more information;

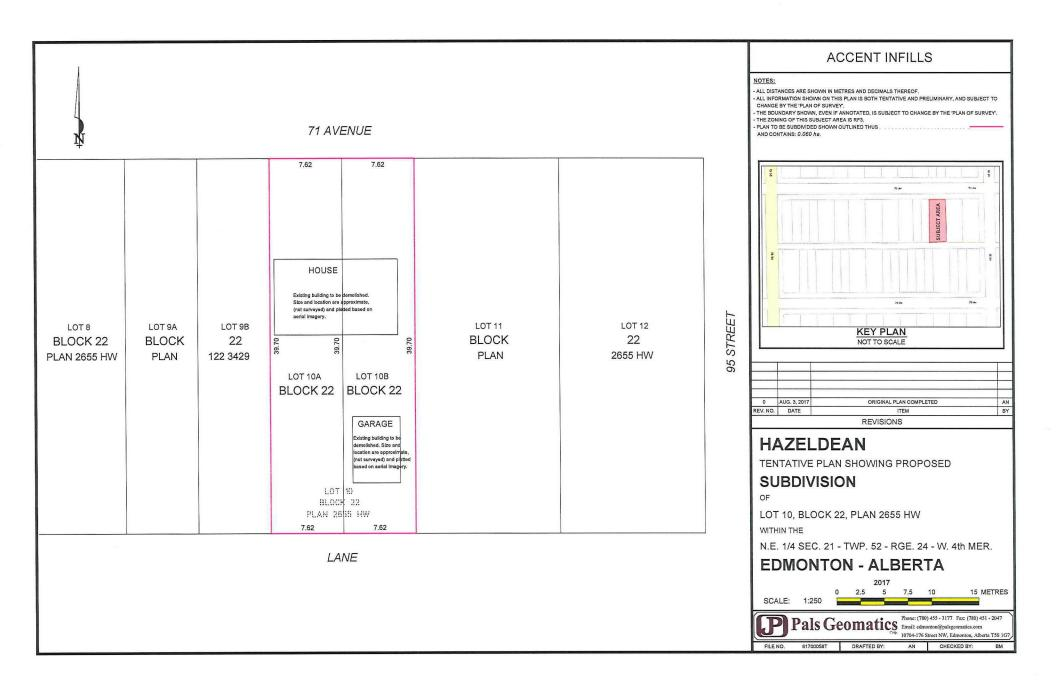
- 5. that the next step in the subdivision process is to have a legal instrument prepared (ie. Plan of Survey) in order to register the approved subdivision. The legal instrument is then forwarded to the City for endorsement along with the endorsement fee (\$649.00) and subsequently released to the applicant for registration at the Land Titles Office;
- 6. that the Subdivision Authority will not endorse the plan of subdivision or other instrument until the appeal period as prescribed by the Municipal Government Act, 2000 has lapsed;
- that the approval is valid for one (1) year from the date on which the subdivision approval is given to the application. An extension beyond that time may be granted by the City of Edmonton; and
- that the owner may lodge an appeal in accordance with Section 678 of the Municipal Government Act with the Subdivision and Development Appeal Board, 10019 – 103 Avenue NW, Edmonton Alberta, T5J 0G9, within 14 days from the date of the receipt of this decision. The date of receipt of the decision is deemed to be five (5) days from the date the decision is mailed.

If you have further questions, please contact Stephen Raitz at stephen.raitz@edmonton.ca or 780-508-9536.

Regards,

Blair McDowell Subdivision Authority

BM/sr/Posse #259981551-001





7th Floor, Edmonton Tower 10111 – 104 Avenue NW Edmonton, Alberta T5J 0J4

September 21, 2017

File No. LDA17-0461

Pals Geomatics Corp 10704 - 176 Street NW Edmonton Ab, T5S 1G7

ATTENTION: Ben de Jong

RE: Tentative plan of subdivision to create one (1) additional single detached residential lot from Lot 11, Block 7, Plan 2947 HW, located south of 93 Avenue and east of 86 Street; **STRATHEARN**

The Subdivision by Plan is APPROVED on September 21, 2017, subject to the following conditions:

 that the owner pay all outstanding property taxes prior to the endorsement of the plan of survey.

- that the owner is required to make satisfactory arrangements for, and pay all costs associated with separate servicing to each lot, as well as the modification, relocation and/or removal of existing services. For further information, please contact: EPCOR Distribution & Transmission Inc. (780-412-4000), TELUS Communications (Edmonton) Inc. (Real Estate Division [Rights of Way] 780-508-2456), ATCO Gas (780-424-5222) and Drainage Planning and Engineering (water and sewer 780-496-5444);
- that the existing services (water and sanitary) enter the proposed subdivision approximately
 6.14 m north of the north property line of the lane north of 92 Avenue. As per the Sewers and
 Waterworks Bylaws, these services cannot cross the proposed property line;
- that if power service crosses the proposed property line the owner may be required to provide a blanket easement in favour of EPCOR Distribution & Transmission Inc. If required, said easement shall be registered prior to or concurrent with the final plan (contact EPCOR Land and Administration Group at 780-412-3252);
- 4. that the owner shall ensure that any change in property boundaries does not cause any structures on site to become non-compliant with the *Safety Codes Act* and *Alberta Building Code*. Permits may be required for such changes. Please contact 311 for more information;
- 5. that the next step in the subdivision process is to have a legal instrument prepared (ie. Plan of Survey) in order to register the approved subdivision. The legal instrument is then forwarded to the City for endorsement along with the endorsement fee (\$649.00) and subsequently released to the applicant for registration at the Land Titles Office;

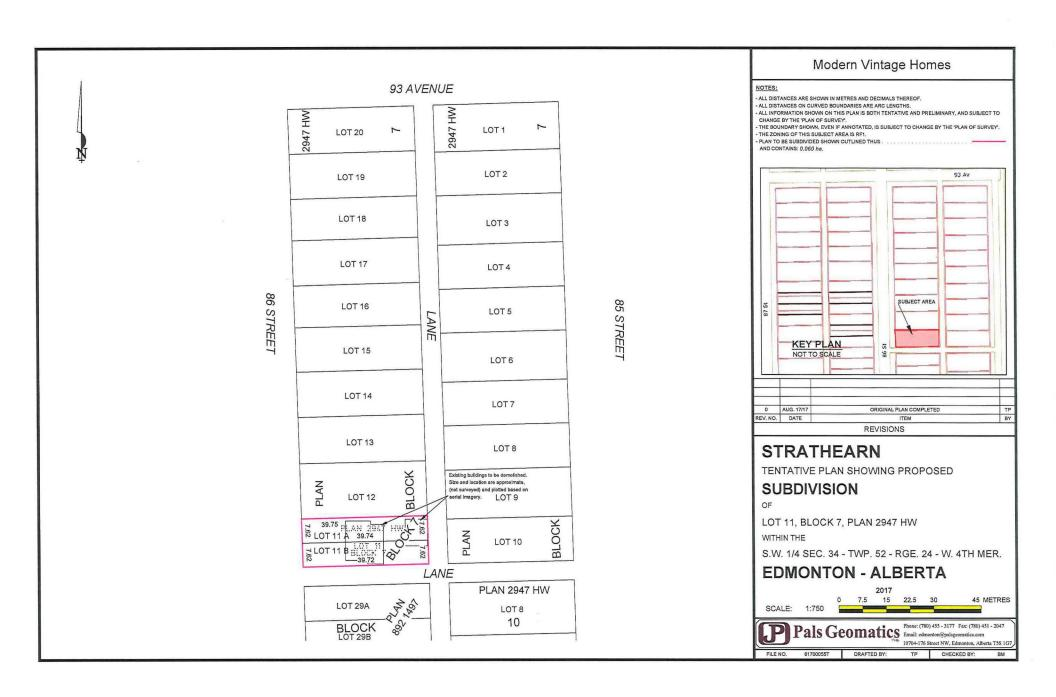
- 6. that the Subdivision Authority will not endorse the plan of subdivision or other instrument until the appeal period as prescribed by the Municipal Government Act, 2000 has lapsed;
- that the approval is valid for one (1) year from the date on which the subdivision approval is given to the application. An extension beyond that time may be granted by the City of Edmonton; and
- that the owner may lodge an appeal in accordance with Section 678 of the Municipal Government Act with the Subdivision and Development Appeal Board, 10019 – 103 Avenue NW, Edmonton Alberta, T5J 0G9, within 14 days from the date of the receipt of this decision. The date of receipt of the decision is deemed to be five (5) days from the date the decision is mailed.

If you have further questions, please contact Stephen Raitz at stephen.raitz@edmonton.ca or 780-508-9536.

Regards,

Blair McDowell Subdivision Authority

BM/sr/Posse #259992081-001





7th Floor, Edmonton Tower 10111 – 104 Avenue NW Edmonton, Alberta T5J 0J4

September 21, 2017

File No. LDA17-0471

Hagen Surveys Ltd. 8929 -20 Street NW Edmonton, AB T6P 1K8

ATTENTION: Roy Maxwell

RE: Tentative plan of subdivision to create separate titles for a semi-detached dwelling from Lot 56, Block 2, Plan RN63, located north of 121 Avenue NW and west of 80 Street NW; **EASTWOOD**

The Subdivision by Plan is APPROVED on September 21, 2017, subject to the following conditions:

- that the owner obtain a permit to demolish the existing dwelling and garage prior to endorsement of the final plan. Demolition permits can be obtained from Development Services located on the 2nd floor of Edmonton Tower at 10111 - 104 Avenue NW;
- 2. that the owner make satisfactory arrangements with Drainage Planning and Engineering for the provision of separate services (water and sanitary) to the proposed southern lot; and
- 3. that the owner pay all outstanding property taxes prior to the endorsement of the plan of survey.

- that the owner is required to make satisfactory arrangements for, and pay all costs associated with separate servicing to each lot, as well as the modification, relocation and/or removal of existing services. For further information, please contact: EPCOR Distribution & Transmission Inc. (780-4124000), TELUS Communications (Edmonton) Inc. (Real Estate Division [Rights of Way] 780-5082456), ATCO Gas (780-4245222) and Drainage Planning and Engineering (water and sewer 780-4965444);
- that if power service crosses the proposed property line the owner may be required to provide a blanket easement in favour of EPCOR Distribution & Transmission Inc. If required, said easement shall be registered prior to or concurrent with the final plan (contact EPCOR Land and Administration Group at 780-412-3252);
- 3. that the owner shall ensure that any change in property boundaries does not cause any structures on site to become non-compliant with the *Safety Codes Act* and *Alberta Building Code*. Permits may be required for such changes. Please contact 311 for more information;
- 4. that the next step in the subdivision process is to have a legal instrument prepared (ie. Plan of Survey) in order to register the approved subdivision. The legal instrument is then forwarded to

the City for endorsement along with the endorsement fee (\$649.00) and subsequently released to the applicant for registration at the Land Titles Office;

- 5. that the Subdivision Authority will not endorse the plan of subdivision or other instrument until the appeal period as prescribed by the Municipal Government Act, 2000 has lapsed;
- that the approval is valid for one (1) year from the date on which the subdivision approval is given to the application. An extension beyond that time may be granted by the City of Edmonton; and
- 7. that the owner may lodge an appeal in accordance with Section 678 of the Municipal Government Act with the Subdivision and Development Appeal Board, 10019 – 103 Avenue NW, Edmonton Alberta, T5J 0G9, within 14 days from the date of the receipt of this decision. The date of receipt of the decision is deemed to be five (5) days from the date the decision is mailed.

If you have further questions, please contact Marco Beraldo at marco.beraldo@edmonton.ca or 780-496-6092.

Regards,

Blair McDowell Subdivision Authority

BM/mb/Posse #246694916-001

Enclosure

