Thursday, July 19, 2018 10:00 am.



PLACE: ET 6 MR NW 06-127

SUBDIVISION AUTHORITY AGENDA MEETING NO. 29

1. ADOPTION OF AGENDA

RECOMMENDATION

That the Subdivision Authority Agenda for the July 19, 2018 meeting be adopted.

2. ADOPTION OF MINUTES

RECOMMENDATION

That the Subdivision Authority Minutes for the July 12, 2018 meetings be adopted.

3.	OLD BUSINESS				
4.	NEW BUSINESS				
1.	LDA15-0144 169345110-001	REVISION of conditionally approved tentative plan of subdivision to create two (2) Municipal Reserve lots from the SE 13-51-25-W4M located north of 41 Avenue SW and west of James Mowatt Trail SW; HERITAGE VALLEY TOWN CENTRE			
2.	LDA18-0239 281602447-001	Tentative plan of subdivision to create one (1) additional single detached residential lot from Lot 8, Block 23, Plan 235 HW, located north of 99 Avenue NW and west of 153 Street NW; WEST JASPER PLACE			
3.	LDA18-0248 277469710-001	Tentative plan of subdivision to create separate titles for a semi-detached dwelling from Lot 51, Block 1, Plan RN63, located north of 122 Avenue NW and west of 81 Street NW; ELMWOOD PARK			
4.	LDA18-0256 280443703-001	Tentative plan of subdivision to create one (1) additional single detached residential lot from Lot 4, Block 22, Plan 3875 P, located south of 109 Avenue NW and west of 129 Street NW; WESTMOUNT			
5.	LDA18-0258 282065591-001	Tentative plan of subdivision to create one (1) additional single detached residential lot from Lot 20, Block 60, Plan RN 39B located north of 109 Avenue NW and east of 127 Street NW; WESTMOUNT			
6.	LDA18-0263 282260140-001	Tentative plan of subdivision to create separate titles for a semi-detached dwelling from Lot 16, Block 5, Plan 1884 KS, located north of 84 Avenue NW and east of 149 Street NW; LAURIER HEIGHTS			
7.	LDA18-0265 280317382-001	Tentative plan of subdivision to create one (1) additional single detached residential lot from Lots 36-37, Block 3, Plan 1000 AJ, located south of 112 Avenue NW and west of 51 Street NW; HIGHLANDS			

8.	LDA18-0267 281808409-001	Tentative plan of subdivision to create one (1) additional single detached residential lot from Lot 17, Block 27, Plan 5112 HW located south of 91 Avenue NW and east of 83 Street NW; HOLYROOD
9.	LDA18-0282 282691667-001	Tentative plan of subdivision to create one (1) additional single detached residential lot from Lots 11-12, Block 14, Plan 965 AH, located south of 107 Avenue NW and west of 154 Street NW; CANORA
10.	LDA18-0291 282434321-001	Tentative plan of subdivision to create one (1) additional single detached residential lot from Lot 11, Block 11, Plan 1760 KS, located north of 88 Avenue NW and west of 143 Street NW; PARKVIEW
11.	LDA18-0309 283718570-001	Tentative plan of subdivision to create one (1) additional single detached residential lot from Lot 21 and the east half of Lot 20, Block 128, Plan I 21 located south of 92 Avenue NW and west of 98 Street NW; STRATHCONA
12.	LDA18-0321 284640892-001	Tentative plan of subdivision to create one (1) additional single detached residential lot from Lot 24, Block 1, Plan 5271 MC located south of 54 Avenue NW and east of 107 Street NW; PLEASANTVIEW
13.	LDA18-0332 284439777-001	Tentative plan of subdivision to create one (1) additional single detached residential lot from Lot 28, Block 3, Plan 2831 HW, located south of 79 Avenue NW and east of 119 Street NW; BELGRAVIA
5.	OTHER BUSINESS	



7th Floor, Edmonton Tower 10111 – 104 Avenue NW Edmonton, Alberta T5J 0J4

July 19, 2018

File No. LDA15-0144

Stantec Consulting Ltd. 10160 112 Street NW Edmonton, AB T5K 2L6

ATTENTION: Yolanda Lew

RE:

REVISION of conditionally approved tentative plan of subdivision to create two (2) Municipal Reserve lots from the SE 13-51-25-W4M located north of 41 Avenue SW and west of James Mowatt Trail SW; **HERITAGE VALLEY TOWN CENTRE**

This is the third revision to this application. The application proposes to separate the 6.44 ha Municipal Reserve (MR) lot and the 0.35 ha MR lot into two (2) phases. The application was first conditionally approved on March 17, 2016. Subsequent rephasing applications were conditionally approved on October 6, 2016 and June 15, 2017. Change request LDA17-0049 was approved on March 23, 2017 and added two (2) additional row housing lots to the original approval. The 6.44 ha and 0.35 ha MR lots are the only remaining portions of the initial application that have not been registered.

I The Subdivision by Plan is APPROVED on July 19, 2018, subject to the following conditions:

- 1. that the owner dedicate MR as 6.44 ha and 0.35 ha lots pursuant to Section 666 of the Municipal Government Act as shown on the "Conditions of Approval" map, Enclosure I;
- 2. that the owner provide MR in the amount of 0.317 ha by a Deferred Reserve Caveat (DRC) registered against Lot 1, Block 1, Plan 092 6061 pursuant to Section 669 of the Municipal Government Act;
- 3. that the owner enter into a Servicing Agreement with the City of Edmonton pursuant to Section 655 of the Municipal Government Act;
- 4. that the owner prepare the necessary plans and documentation to grant new or carry forward existing easements and restrictive covenants in favour of the City of Edmonton, EPCOR Distribution & Transmission Inc., EPCOR Water Services Inc., and EPCOR Drainage Services, as required by the aforementioned agencies or shown on the engineering drawings that are deemed to be part of the Servicing Agreement;
- 5. that the owner be permitted to register this plan of subdivision in phases in sequential order, as shown on the "Conditions of Approval" map, Enclosure I;
- 6. that phases 1, 2, and 3 of the approved subdivision LDA14-0468 be registered prior to or concurrent with phase 1 of this application for the logical extension of roadway connections and underground utilities; and

7. that the owner pay all outstanding property taxes prior to the endorsement of the plan of survey.

II That the Servicing Agreement required in Clause I (3) contain, among other things, the following:

- that the owner pay all servicing costs, assessments, roadway modification costs (including but not limited to sidewalk, shared use path and/or transit infrastructure), construction costs and inspection costs required by this subdivision;
- 2. that the owner pay all costs specified in the Servicing Agreement prior to endorsement of the plan of survey;
- 3. that the owner pay the Drainage Assessments applicable to this subdivision;
- 4. that the owner pay the Arterial Roadway Assessments applicable to this subdivision;
- 5. that the owner submits an Erosion and Sediment Control (ESC) Plan specific for this development and for implementation during and after construction in accordance with the City of Edmonton ESC Guidelines and Field Manual;
- that the owner submits detailed engineering drawings and technical studies in accordance with the City of Edmonton Design and Construction Standards and to the satisfaction of the City Departments and affected utility agencies;
- 7. that the owner provides full site servicing for the 6.44 ha MR lot including, 3-phase power, water, sanitary and storm services, to the satisfaction of all affected Departments and agencies;
- 8. that the owner constructs a 3 m hard surface shared use path with "Shared Use" signage, lighting, and bollards, within the 6.44 ha MR lot, to the satisfaction of Subdivision and Development Coordination, as shown on the "Conditions of Approval" map, Enclosure I. The alignment of the 3 m shared use path may be revised with the design of the school site;
- 9. that the owner constructs a 3 m mono-walk with straight faced curb and gutter to the satisfaction of Subdivision and Development Coordination, as shown on the "Conditions of Approval" map, Enclosure I;
- 10. that the engineering drawings for Phase 1 include the temporary storm water storage facility. Construction Completion Certificate (CCC) for storm infrastructure constructed under Phase 1 will not be issued until such time as the storm water management facility (SWMF) 9A and other downstream permanent storm sewer systems are completed and operational to the satisfaction of Subdivision and Development Coordination;
- 11. that, once SWMF 9A is constructed, the owner abandons the temporary storm water storage facility including all inlets, outlets and other associated storm infrastructure installed under the temporary storm servicing system and restore the site to a condition suitable for its future intended use to the satisfaction of Subdivision and Development Coordination. The restoration process must follow geotechnical investigation and recommendations;

File No. LDA15-0144 2 of 3

- 12. that the owner construct all fences wholly on privately-owned land and/or MR lots, to the satisfaction of Subdivision and Development Coordination, as shown on the "Conditions of Approval" map, Enclosure I; and
- 13. that the owner is responsible for the landscape design and construction within the MR lots and road rights of way, to the satisfaction of City Departments and affected utility agencies.

Enclosure I is a map of the subdivision identifying major conditions of this approval.

MR for the SE 13-51-25-W4M in the amount of 6.79 ha is being provided by dedication with this subdivision. The existing DRC (#152 094 665) for the SE 13-51-25-W4M is for 5.89 ha. To account for the shortfall, the DRC (#142 245 620) on the SW 18-51-24-W4M will be transferred to the SE 13-51-25-W4M to assemble the 6.44 ha MR lot. Subsequent to DRC transfer and dedication of the 6.44 ha MR lot, the DRC on the SE 13-51-25-W4M will be adjusted accordingly with the remainder to carry forward on title.

A 0.317 ha DRC will be registered on Lot 1, Block 1, Plan 092 6061 with this subdivision. A portion of this DRC will be transferred to the SE 13-51-25-W4M for assembly of the 0.35 ha MR lot and to account for pipeline right-of-way credit in the northwest corner of the SE 13-51-25-W4M. Subsequent to dedication of the 0.35 ha MR lot, a small amount of DRC shall remain on title to account for pipeline right-of-way credit in the northwest corner of the SE 13-51-25-W4M. Subsequent to DRC transfer, the remainder of the DRC registered on Lot 1, Block 1, Plan 092 6061 will carry forward on the title.

Please be advised that the approval is valid for one (1) year from the date on which the subdivision approval is given to the application. An extension beyond that time may be granted by the City of Edmonton.

Please be advised that an appeal may be lodged in accordance to Section 678 of the Municipal Government Act with the Subdivision and Development Appeal Board, 10019 – 103 Avenue NW, Edmonton Alberta, TSJ 0G9, within 14 days from the date of the receipt of this decision. The date of receipt of the decision is deemed to be seven (7) days from the date the decision is mailed.

If you have further questions, please contact Kyle Witiw at kyle.witiw@edmonton.ca or 780-442-4308.

Regards,

Blair McDowell Subdivision Authority

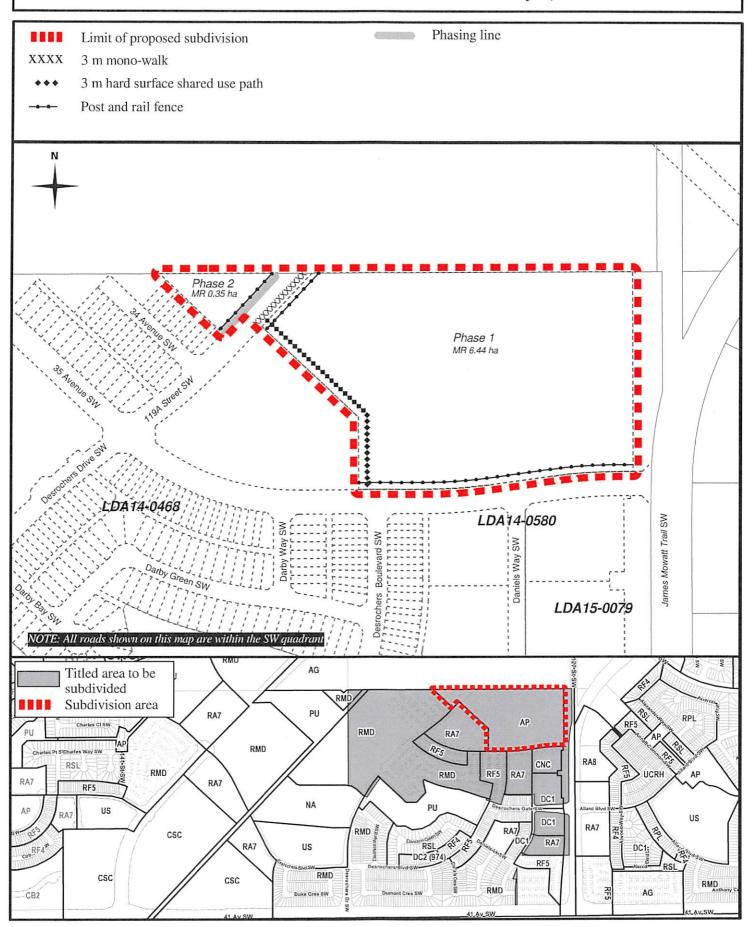
BM/kw/Posse #169345110-001

Enclosure

File No. LDA15-0144 3 of 3

July 19, 2018

LDA 15-0144





7th Floor, Edmonton Tower 10111 – 104 Avenue NW Edmonton, Alberta T5J 0J4

July 19, 2018

File No. LDA18-0239

Delta Land Surveys Ltd. 9809 89 Avenue NW Edmonton, AB T6E 2S3

ATTENTION: John Sung

RE:

Tentative plan of subdivision to create one (1) additional single detached residential lot from Lot 8, Block 23, Plan 235 HW, located north of 99 Avenue NW and west of 153 Street NW; **WEST JASPER PLACE**

The Subdivision by Plan is APPROVED on July 19, 2018, subject to the following conditions:

1. that the owner pay all outstanding property taxes prior to the endorsement of the plan of survey.

Enclosure I is an attachment of the major advisements throughout the subdivision process. Enclosure II is a map of the subdivision and identifies major conditions and advisements of this approval.

Please be advised that the approval is valid for one (1) year from the date on which the subdivision approval is given to the application. An extension beyond that time may be granted by the City of Edmonton.

Please be advised that an appeal may be lodged in accordance to Section 678 of the Municipal Government Act with the Subdivision and Development Appeal Board, 10019 - 103 Avenue NW, Edmonton Alberta, T5J 0G9, within 14 days from the date of the receipt of this decision. The date of receipt of the decision is deemed to be seven (7) days from the date the decision is mailed.

If you have further questions, please contact Marco Beraldo at marco.beraldo@edmonton.ca or 780-496-6092.

Regards,

Blair McDowell
Subdivision Authority

BM/mb/Posse #281602447-001

Enclosures

Next Steps for Subdivision Approval

• The next step in the subdivision process is to have a legal instrument prepared (ie. Plan of Survey) in order to register the approved subdivision. The legal instrument is then forwarded to the City for endorsement along with the endorsement fee (\$662.00 - 2018 Fees Schedule) and subsequently released to the applicant for registration at the Land Titles Office.

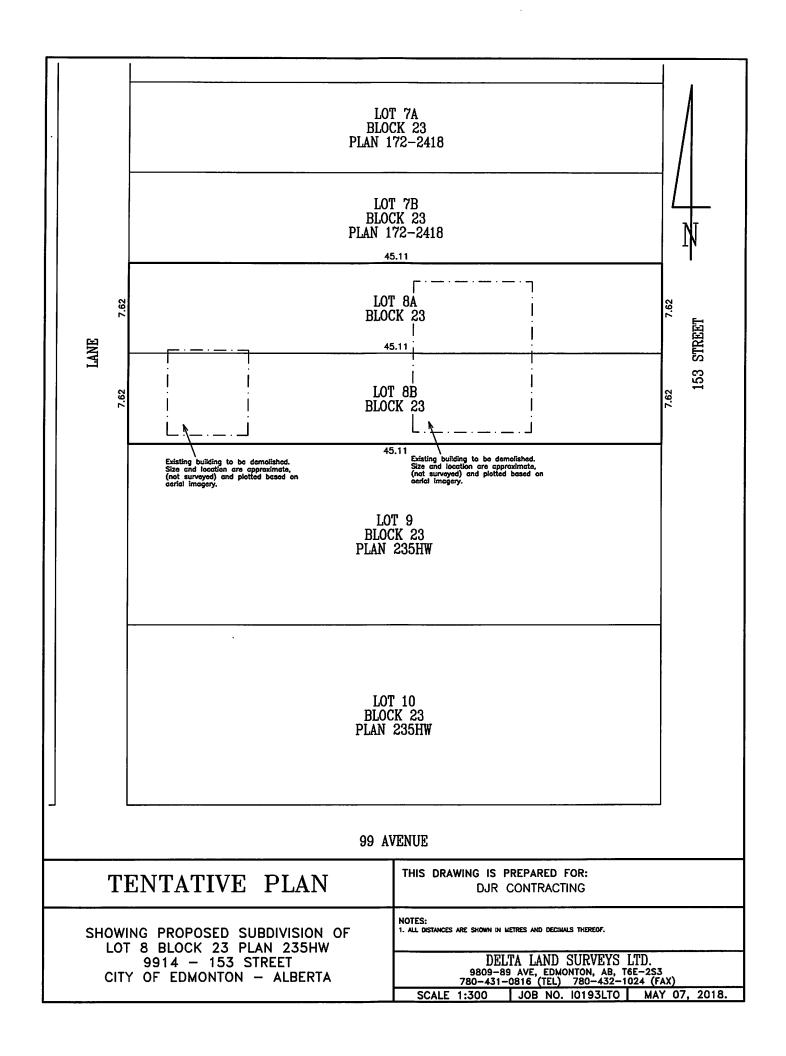
Transportation

- Access for future development must be to the adjacent alley in conformance with the Mature Neighbourhood Overlay Sec. 814.3(17) of the Zoning Bylaw #12800.
- There is an existing access to 153 Street NW. Upon redevelopment of proposed Lot 8A, the
 existing residential access to 153 Street NW must be removed. The owner/applicant will be
 required to obtain a Permit to remove the access, available from Development and Zoning
 Services, 2nd Floor, 10111 104 Avenue NW.

Building / Site

• The owner shall ensure that any change in property boundaries does not cause any structures on site to become non-compliant with the Safety Codes Act and Alberta Building Code. Permits may be required for such changes. Please contact 311 for more information.

- The owner is required to make satisfactory arrangements for, and pay all costs associated with separate servicing to each lot, as well as the modification, relocation and/or removal of existing services. For further information, please contact: EPCOR Distribution & Transmission Inc. (780-412-4000), TELUS Communications (Edmonton) Inc. (Real Estate Division [Rights of Way] 780-508-2456), ATCO Gas (780-424-5222) and EPCOR Drainage Services (water and sewer servicing 780-496-5444).
- The existing services (water and sanitary) enter the proposed subdivision approximately 10.9 m north of the south property line of Lot 8 off 153 Street NW. As per the EPCOR Drainage Services Bylaw and the EPCOR Water Services and Wastewater Treatment Bylaw, these services cannot cross the proposed property line.
- There is a deficiency in on-street hydrant spacing adjacent to the property. The applicant/owner is advised to review on-site fire protection requirements to ensure adequate coverage (contact EPCOR Water at 780-412-3955).
- If power service crosses the proposed property line the owner may be required to provide a blanket easement in favour of EPCOR Distribution & Transmission Inc. If required, said easement shall be registered prior to or concurrent with the final plan of survey (contact EPCOR Land Administration Group at 780-412-3252).
- there is an existing power pole that will interfere with access to the proposed Lot 8A, as shown
 on the Enclosure. Subdivision Planning highly recommends that the applicant/landowner initiate
 the relocation of the power pole with EPCOR Distribution & Transmission as soon as possible as
 this pole will inhibit alley access to the site and will result in a delay with the issuance of the
 Development Permit. Contact Andy Balding (780-412-3520) of EPCOR Distribution &
 Transmission for more information.





7th Floor, Edmonton Tower 10111 – 104 Avenue NW Edmonton, Alberta T5J 0J4

July 19, 2018

File No. LDA18-0248

Dan and Ricca Perri 16128 78 Street NW Edmonton, AB T5Z 3K7

ATTENTION: Dan and Rica Perri

RE: Tentative plan of subdivision to create separate titles for a semi-detached dwelling from Lot 51, Block 1, Plan RN63, located north of 122 Avenue NW and west of 81 Street NW; **ELMWOOD PARK**

The Subdivision by Plan is APPROVED on July 19, 2018, subject to the following conditions:

- 1. that the owner make satisfactory arrangements with EPCOR Water Services Inc. and EPCOR Drainage Services for the provision of separate services (water and sanitary) to each half of the semi-detached dwelling. However, for buildings constructed prior to 1992 there is an option to retain the existing services (please refer to Enclosure II);
- 2. that the owner obtain a permit to demolish the existing garage prior to endorsement of the final plan. Demolition permits can be obtained from Development Services located on the 2nd floor of Edmonton Tower at 10111 104 Avenue NW; and
- 3. that the owner pay all outstanding property taxes prior to the endorsement of the plan of survey.

Enclosure I is an attachment of the major advisements throughout the subdivision process. Enclosure II is Optional Servicing Conditions for Sewer and Water Services. Enclosure III is a map of the subdivision and identifies major conditions and advisements of this approval.

Please be advised that the approval is valid for one (1) year from the date on which the subdivision approval is given to the application. An extension beyond that time may be granted by the City of Edmonton.

Please be advised that an appeal may be lodged in accordance to Section 678 of the Municipal Government Act with the Subdivision and Development Appeal Board, 10019 – 103 Avenue NW, Edmonton Alberta, TSJ 0G9, within 14 days from the date of the receipt of this decision. The date of receipt of the decision is deemed to be seven (7) days from the date the decision is mailed.

If you have further questions, please contact Kristen Rutherford at kristen.rutherford@edmonton.ca or 780-442-5047.

Regards,

Blair McDowell
Subdivision Authority

BM/kr/Posse #277469710-001 Enclosure(s)

Next Steps for Subdivision Approval

• The next step in the subdivision process is to have a legal instrument prepared (ie. Plan of Survey) in order to register the approved subdivision. The legal instrument is then forwarded to the City for endorsement along with the endorsement fee (\$662.00 - 2018 Fees Schedule) and subsequently released to the applicant for registration at the Land Titles Office.

Transportation

- There are existing boulevard trees adjacent to the site on 81 Street NW that must be protected during construction. For information about tree protection please refer to the City of Edmonton's web site (Trees and Construction).
- Access for future development must be to the adjacent alley in conformance with the Mature Neighbourhood Overlay Sec. 814.3(17) of the Zoning Bylaw #12800.

Building / Site

• The owner shall ensure that any change in property boundaries does not cause any structures on site to become non-compliant with the Safety Codes Act and Alberta Building Code. Permits may be required for such changes. Please contact 311 for more information.

- The owner is required to make satisfactory arrangements for, and pay all costs associated with separate servicing to each lot, as well as the modification, relocation and/or removal of existing services. For further information, please contact: EPCOR Distribution & Transmission Inc. (780-412-4000), TELUS Communications (Edmonton) Inc. (Real Estate Division [Rights of Way] 780-508-2456), ATCO Gas (780-424-5222) and EPCOR Drainage Services (water and sewer servicing 780-496-5444).
- There is a deficiency in on-street hydrant spacing adjacent to the property. The applicant/owner is advised to review on-site fire protection requirements to ensure adequate coverage (contact EPCOR Water at 780-412-3955).
- If power service crosses the proposed property line the owner may be required to provide a
 blanket easement in favour of EPCOR Distribution & Transmission Inc. If required, said easement
 shall be registered prior to or concurrent with the final plan of survey (contact EPCOR Land
 Administration Group at 780-412-3252).

Optional Servicing Conditions for Sewer and Water Services

The following conditions must be met for the City to consider, as an option, not to enforce Schedule 2, Section 4.9 (a) of the Drainage Bylaw 18100.

- a. The building must have been constructed prior to 1992.
- b. The applicants for subdivision must verify that the private sanitary and/or storm drainage systems for each unit are connected separately outside of the building. If the storm or sanitary drainage systems are interconnected within or under the building structure, the subdivision application will not be supported.
- c. The private building sewers on the property must be inspected with a camera by Drainage Operations (phone 780-442-5311). The condition of the sanitary and/or storm building sewers must be verified as being functional and free of defects and able to provide effective sewer servicing.
- d. The applicants/owners must register on the titles of each separate lot an irrevocable caveat and easement allowing for the excavation, repair or replacement of the sanitary and/or storm building sewers within each separate lot by both owners. The caveat must save harmless EPCOR Drainage Services from liability due to failure or repair of the private building sewers foundation drainage systems and roof drainage systems resulting from allowing the cross lot servicing due to subdivision to separate titled lots.
- e. Surface drainage and discharge of roof leaders and/or sump pump discharge must be corrected so as not to cause a nuisance, hazard or damage to either the subdivided lots or neighboring properties.
- f. If a new development permit is taken out on either of the subdivided properties to construct a new building (dwelling unit), then each of the lots must be serviced with sanitary and/or storm directly from EPCOR sewer mains, and must separate, redirect and not interconnect any private building sewers within each of the lots to the city services.
- g. The Chief Plumbing Inspector must also support the subdivision application as a variance to the National Plumbing Code.

The following conditions must be met for EPCOR Water Services Inc. to consider as an option, not to enforce Article 12 (c) of Schedule 2 (Terms and Conditions of Service) of the Water Services and Wastewater Treatment Bylaw 17698, where there is an application to subdivide a single semi-detached residential lot into two separately titled properties.

- a. The subdivision application must be supported by EPCOR Drainage Services.
- b. The applicants for subdivision must verify that the private water systems for each unit are connected separately outside of the building. If the water systems are interconnected within or under the building structure, the subdivision application will not be supported.

- c. The condition of the private water systems must be verified as being functional and free of defects and the private systems must be able to provide effective water servicing to both dwelling units. The applicants / owners are accepting the existing water system(s) "as-is". The cost of any relocation, modification or upgrading required by the owners at any time, will be entirely the responsibility of the owners.
- d. The applicants / owners must register on the titles of each separate lot an irrevocable caveat and easement allowing for the operation, maintenance, excavation, repair or replacement of the water systems within each separate lot by both owners. The caveat must save harmless EPCOR Drainage Services and EPCOR Water Services Inc. from liability for any cost, loss or damage due to failure or repair of the private water systems resulting from allowing the cross lot servicing due to subdivision to separate titled lots.
- e. If a new development permit is taken out on either of the subdivided properties to construct a new building (dwelling unit), then each of the lots must be separately serviced with water directly from city water mains, and must not interconnect any private water system to any other private water system.
- f. The Chief Plumbing Inspector must also support the subdivision.

Should the applicant/owner fail to satisfy EPCOR Drainage Services and EPCOR Water Services Inc. regarding the above conditions, the final plan of survey will not be signed until the conditions of the Drainage Services Bylaw and Wastewater Treatment Bylaw are satisfied.

berta Tand Surveyors' Real Property Report HAGEN SURVEYS (1982) LTD.

ALBERTA LAND SURVEYORS 8929 — 20 STREET EDMONTON — ALBERTA T6P 1K8 TELEPHONE: 464—5506

'. HAGEN A.L.S.



. HAGEN A.L.S. D. J.	HAGEN A.L.S.	SURVE	YORS STAMP
April 30, 2002			AGE 2
WINDOW B/W ADJACENT ADJ. FIREPLACE F.P. WEWAY D/W CONCRETE CONC. IRON POST I INDATION FDN. EAVES E. RIGHT-OF-WAY R/W PHALT ASPH. FENCE XXXXXXXXXXXXXXXXXXXXXXXXXXXXXXXXXXX	BOUNDARY BD' SUBDIVISION SUB	H MARK ENCROA Y. PROPER B. MOVEAB	RTY LINE P/L
70° LANE	·	25 ¹ /	
45.72 LOT 10			Fd.L
PLAN 6506 E.T.			1
			8
Tentative LOT 47			v
Plan			86.98
			·
•	•	1	
LOT 50	ound Level		
	Conc. Curb	10"	3.12 4.
9 041	157 F.II 7.18		Q. 24 N.
8.00	0.30		627
E.=0.40 DUPLEX	-		*
9-3/ DWELLING EAVES = 0.60			8 1
LOT 51	0.09	Facing Width	7,62m Oc Ack of SW: STREET
BLK. 1	m	7.58 To FDU,	7,62m O BACK OF S/W. STREET
	****		3.10 . 0.22N.
Graind Lavel Conc. Curb O. 15 Width	•	0511	, <u>*</u>
Garage tobe demolished		*	81st
LOT 52A	LOT 52 B		ģ
PLAN 772-0063			
		Fd. No Mk	1
	Fd. No Mk		4.5
41.15 59'	F4. NO MR	4.57	8
		45"	` <u>`</u>
122nd AVENUE		[-	24.38 A 55'
		J	" "



7th Floor, Edmonton Tower 10111 – 104 Avenue NW Edmonton, Alberta T5J 0J4

July 19, 2018 File No. LDA18-0256

Pals Geomatics Corp. 10704 176 Street NW Edmonton, AB T5S 1G7

ATTENTION: Ryan Smith

RE:

Tentative plan of subdivision to create one (1) additional single detached residential lot from Lot 4, Block 22, Plan 3875 P, located south of 109 Avenue NW and west of 129 Street NW;

WESTMOUNT

The Subdivision by Plan is APPROVED on July 19, 2018, subject to the following conditions:

1. that the owner pay all outstanding property taxes prior to the endorsement of the plan of survey.

Enclosure I is an attachment of the major advisements throughout the subdivision process. Enclosure II is a map of the subdivision and identifies major conditions and advisements of this approval.

Please be advised that the approval is valid for one (1) year from the date on which the subdivision approval is given to the application. An extension beyond that time may be granted by the City of Edmonton.

Please be advised that an appeal may be lodged in accordance to Section 678 of the Municipal Government Act with the Subdivision and Development Appeal Board, 10019 - 103 Avenue NW, Edmonton Alberta, T5J 0G9, within 14 days from the date of the receipt of this decision. The date of receipt of the decision is deemed to be seven (7) days from the date the decision is mailed.

If you have further questions, please contact Kristen Rutherford at kristen.rutherford@edmonton.ca or 780-442-5047.

Regards,

Blair McDowell
Subdivision Authority

BM/kr/Posse #280443703-001

Enclosure(s)

Next Steps for Subdivision Approval

• The next step in the subdivision process is to have a legal instrument prepared (ie. Plan of Survey) in order to register the approved subdivision. The legal instrument is then forwarded to the City for endorsement along with the endorsement fee (\$662.00 - 2018 Fees Schedule) and subsequently released to the applicant for registration at the Land Titles Office.

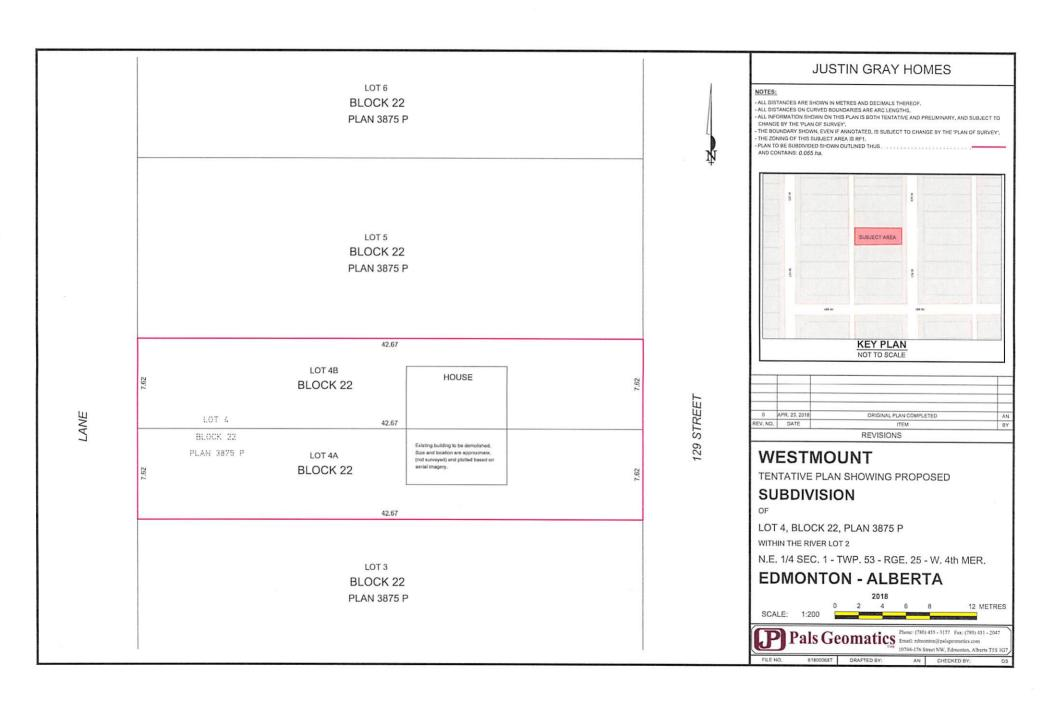
Transportation

- There are existing boulevard trees adjacent to the site on 129 Street NW that must be protected during construction. For information about tree protection please refer to the City of Edmonton's web site (Trees and Construction).
- Access for future development must be to the adjacent alley in conformance with the Mature Neighbourhood Overlay Sec. 814.3(17) of the Zoning Bylaw #12800.

Building / Site

• The owner shall ensure that any change in property boundaries does not cause any structures on site to become non-compliant with the Safety Codes Act and Alberta Building Code. Permits may be required for such changes. Please contact 311 for more information.

- The owner is required to make satisfactory arrangements for, and pay all costs associated with separate servicing to each lot, as well as the modification, relocation and/or removal of existing services. For further information, please contact: EPCOR Distribution & Transmission Inc. (780-412-4000), TELUS Communications (Edmonton) Inc. (Real Estate Division [Rights of Way] 780-508-2456), ATCO Gas (780-424-5222) and EPCOR Drainage Services (water and sewer servicing 780-496-5444).
- The existing services (water and sanitary) enter the proposed subdivision approximately 5.49 m south of the north property line of Lot 4 off of the lane. As per the EPCOR Drainage Services Bylaw and the EPCOR Water Services and Wastewater Treatment Bylaw, these services cannot cross the proposed property line.
- If power service crosses the proposed property line the owner may be required to provide a blanket easement in favour of EPCOR Distribution & Transmission Inc. If required, said easement shall be registered prior to or concurrent with the final plan of survey (contact EPCOR Land Administration Group at 780-412-3252).





7th Floor, Edmonton Tower 10111 – 104 Avenue NW Edmonton, Alberta T5J 0J4

July 19, 2018

File No. LDA18-0258

Pals Geomatics Corp. 10704 176 Street NW Edmonton, AB T5S 1G7

ATTENTION: Ryan Smith

RE:

Tentative plan of subdivision to create one (1) additional single detached residential lot from Lot 20, Block 60, Plan RN 39B located north of 109 Avenue NW and east of 127 Street NW; WESTMOUNT

The Subdivision by Plan is APPROVED on July 19, 2018, subject to the following conditions:

- that the owner obtain a permit to demolish the existing dwelling and garage prior to endorsement of the final plan. Demolition permits can be obtained from Development Services located on the 2nd floor of Edmonton Tower at 10111 - 104 Avenue NW; and
- 2. that the owner pay all outstanding property taxes prior to the endorsement of the plan of survey.

Enclosure I is an attachment of the major advisements throughout the subdivision process. Enclosure II is a map of the subdivision and identifies major conditions and advisements of this approval.

Please be advised that the approval is valid for one (1) year from the date on which the subdivision approval is given to the application. An extension beyond that time may be granted by the City of Edmonton.

Please be advised that an appeal may be lodged in accordance to Section 678 of the Municipal Government Act with the Subdivision and Development Appeal Board, 10019 – 103 Avenue NW, Edmonton Alberta, T5J 0G9, within 14 days from the date of the receipt of this decision. The date of receipt of the decision is deemed to be seven (7) days from the date the decision is mailed.

If you have further questions, please contact Kristen Rutherford at kristen.rutherford@edmonton.ca or 780-442-5047.

Regards,

Blair McDowell
Subdivision Authority

BM/kr/Posse #282065591-001

Enclosure(s)

Next Steps for Subdivision Approval

• The next step in the subdivision process is to have a legal instrument prepared (ie. Plan of Survey) in order to register the approved subdivision. The legal instrument is then forwarded to the City for endorsement along with the endorsement fee (\$662.00 - 2018 Fees Schedule) and subsequently released to the applicant for registration at the Land Titles Office.

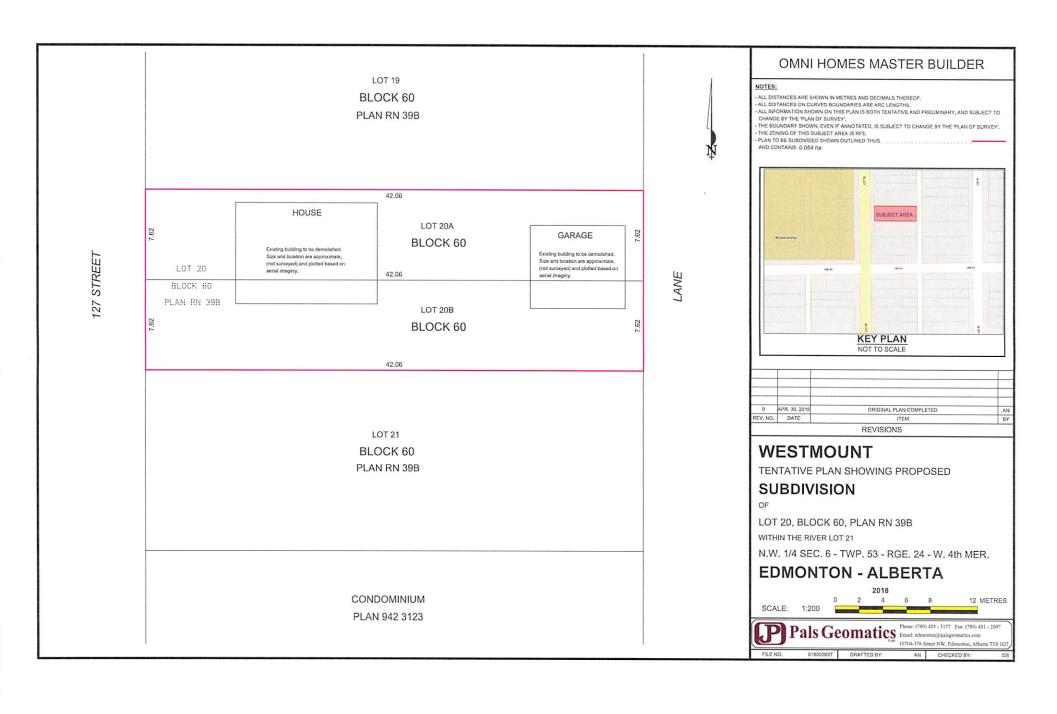
Transportation

- There are existing boulevard trees adjacent to the site on 127 Street NW that must be protected during construction. For information about tree protection please refer to the City of Edmonton's web site (Trees and Construction).
- Access for future development must be to the adjacent alley in conformance with the Mature Neighbourhood Overlay Sec. 814.3(17) of the Zoning Bylaw #12800.

Building / Site

• The owner shall ensure that any change in property boundaries does not cause any structures on site to become non-compliant with the Safety Codes Act and Alberta Building Code. Permits may be required for such changes. Please contact 311 for more information.

- The owner is required to make satisfactory arrangements for, and pay all costs associated with separate servicing to each lot, as well as the modification, relocation and/or removal of existing services. For further information, please contact: EPCOR Distribution & Transmission Inc. (780-412-4000), TELUS Communications (Edmonton) Inc. (Real Estate Division [Rights of Way] 780-508-2456), ATCO Gas (780-424-5222) and EPCOR Drainage Services (water and sewer servicing 780-496-5444).
- The existing services (water and sanitary) enter the proposed subdivision approximately 5.7 m north of the south property line of Lot 20 off of the lane. As per the EPCOR Drainage Services Bylaw and the EPCOR Water Services and Wastewater Treatment Bylaw, these services cannot cross the proposed property line.
- There is a deficiency in on-street hydrant spacing adjacent to the property. The applicant/owner is advised to review on-site fire protection requirements to ensure adequate coverage (contact EPCOR Water at 780-412-3955).
- If power service crosses the proposed property line the owner may be required to provide a blanket easement in favour of EPCOR Distribution & Transmission Inc. If required, said easement shall be registered prior to or concurrent with the final plan of survey (contact EPCOR Land Administration Group at 780-412-3252).





7th Floor, Edmonton Tower 10111 – 104 Avenue NW Edmonton, Alberta T5J 0J4

July 19, 2018

File No. LDA18-0263

Navland Geomatics Inc. 10722 181 Street NW Edmonton, AB T5S 1K8

ATTENTION: David Higgins

RE:

Tentative plan of subdivision to create separate titles for a semi-detached dwelling from Lot 16, Block 5, Plan 1884 KS, located north of 84 Avenue NW and east of 149 Street NW; LAURIER HEIGHTS

The Subdivision by Plan is APPROVED on July 19, 2018, subject to the following conditions:

- that the owner make satisfactory arrangements with EPCOR Water Services Inc. and EPCOR
 Drainage Services for the provision of separate services (water, sanitary and storm) to the
 proposed northern lot; and
- 2. that the owner pay all outstanding property taxes prior to the endorsement of the plan of survey.

Enclosure I is an attachment of the major advisements throughout the subdivision process. Enclosure II is a map of the subdivision and identifies major conditions and advisements of this approval.

Please be advised that the approval is valid for one (1) year from the date on which the subdivision approval is given to the application. An extension beyond that time may be granted by the City of Edmonton.

Please be advised that an appeal may be lodged in accordance to Section 678 of the Municipal Government Act with the Subdivision and Development Appeal Board, 10019 – 103 Avenue NW, Edmonton Alberta, T5J 0G9, within 14 days from the date of the receipt of this decision. The date of receipt of the decision is deemed to be seven (7) days from the date the decision is mailed.

If you have further questions, please contact Christian Schmitt at 780-944-0459 or christian.schmitt@edmonton.ca.

Regards,

Blair McDowell Subdivision Authority

BM/cs/Posse #282260140-001

Enclosures

Next Steps for Subdivision Approval

• The next step in the subdivision process is to have a legal instrument prepared (ie. Plan of Survey) in order to register the approved subdivision. The legal instrument is then forwarded to the City for endorsement along with the endorsement fee (\$662.00 - 2018 Fees Schedule) and subsequently released to the applicant for registration at the Land Titles Office.

Transportation

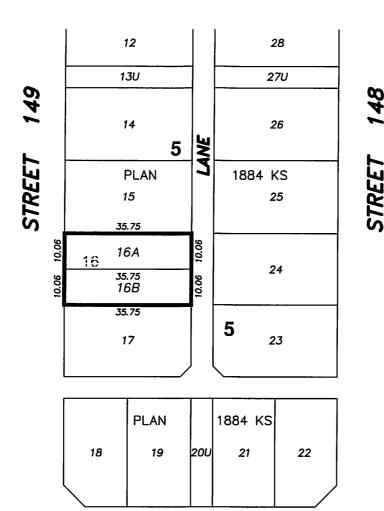
- Access for future development must be to the adjacent alley in conformance with the Mature Neighbourhood Overlay Sec. 814.3(17) of the Zoning Bylaw #12800.
- There is an existing access to 149 Street NW. Upon redevelopment of proposed Lot 16A, the
 existing residential access to 149 Street NW must be removed. The owner/applicant will be
 required to obtain a Permit to remove the access, available from Development and Zoning
 Services, 2nd Floor, 10111 104 Avenue NW.

Building / Site

• The owner shall ensure that any change in property boundaries does not cause any structures on site to become non-compliant with the Safety Codes Act and Alberta Building Code. Permits may be required for such changes. Please contact 311 for more information.

- The owner is required to make satisfactory arrangements for, and pay all costs associated with separate servicing to each lot, as well as the modification, relocation and/or removal of existing services. For further information, please contact: EPCOR Distribution & Transmission Inc. (780-412-4000), TELUS Communications (Edmonton) Inc. (Real Estate Division [Rights of Way] 780-508-2456), ATCO Gas (780-424-5222) and EPCOR Drainage Services (water and sewer servicing 780-496-5444).
- The existing services (water and sanitary) enter the proposed subdivision approximately 6.97 m north of the south property line of Lot 16 off of the lane. The existing storm service enters the proposed subdivision approximately 6.97 m north of the south property line of Lot 16 off 149 Street NW. As per the EPCOR Drainage Services Bylaw and the EPCOR Water Services and Wastewater Treatment Bylaw, these services cannot cross the proposed property line.
- There is a deficiency in on-street hydrant spacing adjacent to the property. The applicant/owner is advised to review on-site fire protection requirements to ensure adequate coverage (contact EPCOR Water at 780-412-3955).
- If power service crosses the proposed property line the owner may be required to provide a blanket easement in favour of EPCOR Distribution & Transmission Inc. If required, said easement shall be registered prior to or concurrent with the final plan of survey (contact EPCOR Land Administration Group at 780-412-3252).





84 **AVENUE**

TENTATIVE PLAN

SHOWING PROPOSED SUBDIVISION
OF LOT 16, BLOCK 5, PLAN 1884 KS
WITHIN SE 1/4 SEC. 26 - 52 - 25 - W 4th M.

EDMONTON - ALBERTA

SCALE 1:1000

MAY, 2018

NOTES:

NAVLAND GEOMATICS INC.

10722 - 181st STREET, EDMONTON, ALBERTA PHONE NO. 780-486-1119 FAX NO. 780-483-0240 FILE NO. 2689/18 2689-TENT-18.DWG BOOK NO. 2___



7th Floor, Edmonton Tower 10111 – 104 Avenue NW Edmonton, Alberta T5J 0J4

July 19, 2018

File No. LDA18-0265

Everest Dream Homes 1220 115 Street SW Edmonton, AB T6W 1W6

ATTENTION: Janak Acharya

RF:

Tentative plan of subdivision to create one (1) additional single detached residential lot from Lots 36-37, Block 3, Plan 1000 AJ, located south of 112 Avenue NW and west of 51 Street NW;

HIGHLANDS

The Subdivision by Plan is APPROVED on July 19, 2018, subject to the following conditions:

- 1. that the owner obtain a permit to demolish the existing dwelling and garage prior to endorsement of the final plan. Demolition permits can be obtained from Development Services located on the 2nd floor of Edmonton Tower at 10111 104 Avenue NW; and
- 2. that the owner pay all outstanding property taxes prior to the endorsement of the plan of survey.

Enclosure I is an attachment of the major advisements throughout the subdivision process. Enclosure II is a map of the subdivision and identifies major conditions and advisements of this approval.

Please be advised that the approval is valid for one (1) year from the date on which the subdivision approval is given to the application. An extension beyond that time may be granted by the City of Edmonton.

Please be advised that an appeal may be lodged in accordance to Section 678 of the Municipal Government Act with the Subdivision and Development Appeal Board, 10019 – 103 Avenue NW, Edmonton Alberta, T5J 0G9, within 14 days from the date of the receipt of this decision. The date of receipt of the decision is deemed to be seven (7) days from the date the decision is mailed.

If you have further questions, please contact Kristen Rutherford at kristen.rutherford@edmonton.ca or 780-442-5047.

Regards,

Blair McDowell Subdivision Authority

BM/kr/Posse #280317382-001

Enclosure(s)

Next Steps for Subdivision Approval

 The next step in the subdivision process is to have a legal instrument prepared (ie. Plan of Survey) in order to register the approved subdivision. The legal instrument is then forwarded to the City for endorsement along with the endorsement fee (\$662.00 - 2018 Fees Schedule) and subsequently released to the applicant for registration at the Land Titles Office.

Transportation

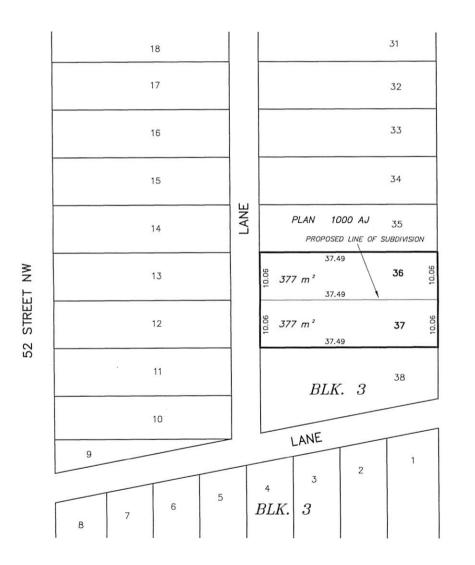
- Access for future development must be to the adjacent alley in conformance with the Mature Neighbourhood Overlay Sec. 814.3(17) of the Zoning Bylaw #12800.
- There is an existing access to 51 Street NW. Upon redevelopment of proposed Lot 37, the
 existing residential access to 51 Street NW must be removed. The owner/applicant will be
 required to obtain a Permit to remove the access, available from Development and Zoning
 Services, 2nd Floor, 10111 104 Avenue NW.

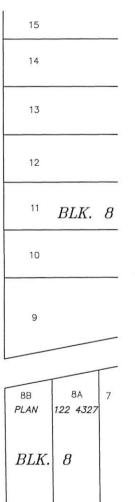
Building / Site

• The owner shall ensure that any change in property boundaries does not cause any structures on site to become non-compliant with the Safety Codes Act and Alberta Building Code. Permits may be required for such changes. Please contact 311 for more information.

- The owner is required to make satisfactory arrangements for, and pay all costs associated with separate servicing to each lot, as well as the modification, relocation and/or removal of existing services. For further information, please contact: EPCOR Distribution & Transmission Inc. (780-412-4000), TELUS Communications (Edmonton) Inc. (Real Estate Division [Rights of Way] 780-508-2456), ATCO Gas (780-424-5222) and EPCOR Drainage Services (water and sewer servicing 780-496-5444).
- The existing services (water and sanitary) enter the proposed subdivision approximately 9.2 m north of the south property line of Lot 37 off of the lane. As per the EPCOR Drainage Services Bylaw and the EPCOR Water Services and Wastewater Treatment Bylaw, these services cannot cross the proposed property line.
- There is a deficiency in on-street hydrant spacing adjacent to the property. The applicant/owner is advised to review on-site fire protection requirements to ensure adequate coverage (contact EPCOR Water at 780-412-3955).
- If power service crosses the proposed property line the owner may be required to provide a blanket easement in favour of EPCOR Distribution & Transmission Inc. If required, said easement shall be registered prior to or concurrent with the final plan of survey (contact EPCOR Land Administration Group at 780-412-3252).







× N

STREET

51



Stantec Geomatics Ltr 10160-112th Street NW Edmonton, Alberta, Canar TSK 216

Tel. 780-917-7000 Fax. 780-917-7289 www.stantec.com

Copyright Reserved

Depring in Reserved

The Centrott that verify and be responsible for all dimensions, DO NOT scale the drawing- any error or amissions shall be reported to Stantec Geomatics Ltd., without delay.

The Copyrights to all designs and drawings are the property of Stantec Geomatics Ltd. Reproduction or use for any purpose other that authorized by Stantec Geomatics Ltd. Is forbidden.

Client

EVEREST DREAM HOMES

TENTATIVE PLAN SHOWING PROPOSED SUBDIVISION

OF

LOTS 36 & 37, BLOCK 3, PLAN 1000AJ

RIVER LOT 34, TWP. 53, RGE. 24, W.4 MER.

HIGHLANDS

SCALE 1:500 MARCH 2018

NOTES

- All distances are expressed in metres and decimals therec
- Area referred to bounded thus
 Containing 0.075 Hectares, including 2 residential lots.



7th Floor, Edmonton Tower 10111 – 104 Avenue NW Edmonton, Alberta T5J 0J4

July 19, 2018

File No. LDA18-0267

Bernhard Jess 401 - 8503 108 Street NW Edmonton, AB T6E 6J9

ATTENTION: Bernhard Jess

RE:

Tentative plan of subdivision to create one (1) additional single detached residential lot from Lot 17, Block 27, Plan 5112 HW located south of 91 Avenue NW and east of 83 Street NW;

HOLYROOD

The Subdivision by Plan is APPROVED on July 19, 2018, subject to the following conditions:

- 1. that the owner obtain a permit to demolish the existing dwelling and garage prior to endorsement of the final plan. Demolition permits can be obtained from Development Services located on the 2nd floor of Edmonton Tower at 10111 104 Avenue NW; and
- 2. that the owner pay all outstanding property taxes prior to the endorsement of the plan of survey.

Enclosure I is an attachment of the major advisements throughout the subdivision process. Enclosure II is a map of the subdivision and identifies major conditions and advisements of this approval.

Please be advised that the approval is valid for one (1) year from the date on which the subdivision approval is given to the application. An extension beyond that time may be granted by the City of Edmonton.

Please be advised that an appeal may be lodged in accordance to Section 678 of the Municipal Government Act with the Subdivision and Development Appeal Board, 10019 – 103 Avenue NW, Edmonton Alberta, T5J 0G9, within 14 days from the date of the receipt of this decision. The date of receipt of the decision is deemed to be seven (7) days from the date the decision is mailed.

If you have further questions, please contact Gilbert Quashie-Sam at gilbert.quashie-sam@edmonton.ca or 780-496-6295.

Regards,

Blair McDowell Subdivision Authority

BM/gq/Posse #281808409-001

Enclosure(s)

Next Steps for Subdivision Approval

• The next step in the subdivision process is to have a legal instrument prepared (ie. Plan of Survey) in order to register the approved subdivision. The legal instrument is then forwarded to the City for endorsement along with the endorsement fee (\$662.00 - 2018 Fees Schedule) and subsequently released to the applicant for registration at the Land Titles Office.

<u>Transportation</u>

- There are existing boulevard trees adjacent to the site on 91 Avenue NW that must be protected during construction. For information about tree protection please refer to the City of Edmonton's web site (Trees and Construction).
- Access for future development must be to the adjacent alley in conformance with the Mature Neighbourhood Overlay Sec. 814.3(17) of the Zoning Bylaw #12800.

Building / Site

• The owner shall ensure that any change in property boundaries does not cause any structures on site to become non-compliant with the Safety Codes Act and Alberta Building Code. Permits may be required for such changes. Please contact 311 for more information.

- The owner is required to make satisfactory arrangements for, and pay all costs associated with separate servicing to each lot, as well as the modification, relocation and/or removal of existing services. For further information, please contact: EPCOR Distribution & Transmission Inc. (780-412-4000), TELUS Communications (Edmonton) Inc. (Real Estate Division [Rights of Way] 780-508-2456), ATCO Gas (780-424-5222) and EPCOR Drainage Services (water and sewer servicing 780-496-5444).
- The existing services (water and sanitary) enter the proposed subdivision approximately 6.0 m east of the west property line of Lot 17 off 90 Avenue NW. As per the EPCOR Drainage Services Bylaw and the EPCOR Water Services and Wastewater Treatment Bylaw, these services cannot cross the proposed property line.
- If power service crosses the proposed property line the owner may be required to provide a blanket easement in favour of EPCOR Distribution & Transmission Inc. If required, said easement shall be registered prior to or concurrent with the final plan of survey (contact EPCOR Land Administration Group at 780-412-3252).

Plan Showing Proposed Subdivision Lot 17, Block 27, Plan 5112HW 7959-91 Avenue

91 Avenue

	8.23	8.23	
LOT 18	42.67 LOT 17B 351.1 Sq.m.	42.67 LOT 17A 351.1 Sq.m.	LOT 16

Client: Excelsior Builders

Neighbourhood: Holyrood

Zoning: RF1

File: 1817 Planning App



7th Floor, Edmonton Tower 10111 – 104 Avenue NW Edmonton, Alberta T5J 0J4

July 19, 2018

File No. LDA18-0282

Pals Geomatics Corp 10704 176 Street NW Edmonton, AB T5S 1G7

ATTENTION: Ryan Smith

RE:

Tentative plan of subdivision to create one (1) additional single detached residential lot from Lots 11-12, Block 14, Plan 965 AH, located south of 107 Avenue NW and west of 154 Street NW;

CANORA

The Subdivision by Plan is APPROVED on July 19, 2018, subject to the following conditions:

1. that the owner pay all outstanding property taxes prior to the endorsement of the plan of survey.

Enclosure I is an attachment of the major advisements throughout the subdivision process. Enclosure II is a map of the subdivision and identifies major conditions and advisements of this approval.

Please be advised that the approval is valid for one (1) year from the date on which the subdivision approval is given to the application. An extension beyond that time may be granted by the City of Edmonton.

Please be advised that an appeal may be lodged in accordance to Section 678 of the Municipal Government Act with the Subdivision and Development Appeal Board, 10019 – 103 Avenue NW, Edmonton Alberta, T5J 0G9, within 14 days from the date of the receipt of this decision. The date of receipt of the decision is deemed to be seven (7) days from the date the decision is mailed.

If you have further questions, please contact Stephanie Mah at stephanie.mah@edmonton.ca or 780-442-5387.

Regards,

Blair McDowell
Subdivision Authority

BM/sm/Posse #282691667-001

Enclosure(s)

Next Steps for Subdivision Approval

 The next step in the subdivision process is to have a legal instrument prepared (ie. Plan of Survey) in order to register the approved subdivision. The legal instrument is then forwarded to the City for endorsement along with the endorsement fee (\$662.00 - 2018 Fees Schedule) and subsequently released to the applicant for registration at the Land Titles Office.

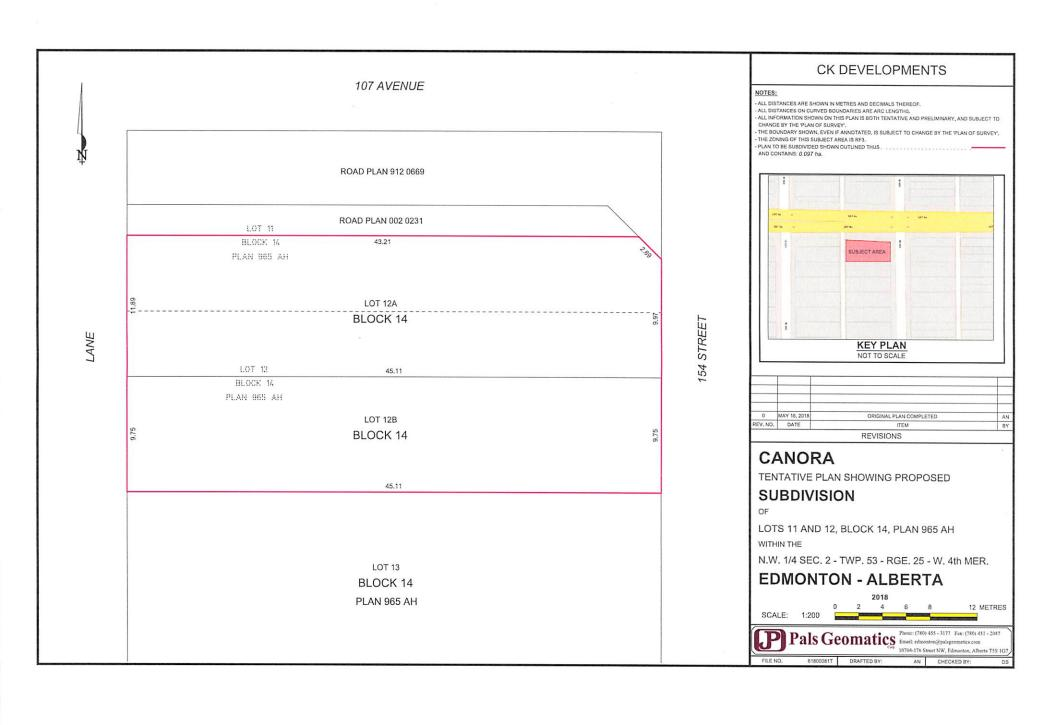
Transportation

 Access for future development must be to the adjacent alley in conformance with the Mature Neighbourhood Overlay Sec. 814.3(17) of the Zoning Bylaw #12800.

Building / Site

• The owner shall ensure that any change in property boundaries does not cause any structures on site to become non-compliant with the Safety Codes Act and Alberta Building Code. Permits may be required for such changes. Please contact 311 for more information.

- The owner is required to make satisfactory arrangements for, and pay all costs associated with separate servicing to each lot, as well as the modification, relocation and/or removal of existing services. For further information, please contact: EPCOR Distribution & Transmission Inc. (780-412-4000), TELUS Communications (Edmonton) Inc. (Real Estate Division [Rights of Way] 780-508-2456), ATCO Gas (780-424-5222) and EPCOR Drainage Services (water and sewer servicing 780-496-5444).
- The existing services (water and sanitary) enter the proposed subdivision approximately 6.5 m north of the south property line of Lot 12 off 154 Street NW. Water and sanitary services may exist approximately 6.5 m south of the north property line of 107 Avenue NW off 154 Street NW. The status of the water and sanitary services is unknown and must be confirmed by the owner/developer. As per the EPCOR Drainage Services Bylaw and the EPCOR Water Services and Wastewater Treatment Bylaw, these services cannot cross the proposed property line.
- There is an existing power pole and guy wire that will interfere with access to the proposed Lot 12A. Subdivision Planning highly recommends that the applicant/owner initiate the relocation of the power pole/guy wire with EPCOR Distribution & Transmission as soon as possible as this pole will inhibit alley access to the site and will result in a delay with the issuance of the Development Permit. Contact Andy Balding (780-412-3520) of EPCOR Distribution & Transmission for more information.
- If power service crosses the proposed property line the owner may be required to provide a blanket easement in favour of EPCOR Distribution & Transmission Inc. If required, said easement shall be registered prior to or concurrent with the final plan of survey (contact EPCOR Land Administration Group at 780-412-3252).





7th Floor, Edmonton Tower 10111 – 104 Avenue NW Edmonton, Alberta T5J 0J4

July 19, 2018

File No. LDA18-0291

Hagen Surveys (1982) Ltd. 8929 20 Street NW Edmonton, AB T6P 1K8

ATTENTION:

RE:

Tentative plan of subdivision to create one (1) additional single detached residential lot from Lot 11, Block 11, Plan 1760 KS, located north of 88 Avenue NW and west of 143 Street NW; PARKVIEW

The Subdivision by Plan is APPROVED on July 19, 2018, subject to the following conditions:

1. that the owner pay all outstanding property taxes prior to the endorsement of the plan of survey.

Enclosure I is an attachment of the major advisements throughout the subdivision process. Enclosure II is a map of the subdivision and identifies major conditions and advisements of this approval.

Please be advised that the approval is valid for one (1) year from the date on which the subdivision approval is given to the application. An extension beyond that time may be granted by the City of Edmonton.

Please be advised that an appeal may be lodged in accordance to Section 678 of the Municipal Government Act with the Subdivision and Development Appeal Board, 10019 - 103 Avenue NW, Edmonton Alberta, T5J 0G9, within 14 days from the date of the receipt of this decision. The date of receipt of the decision is deemed to be seven (7) days from the date the decision is mailed.

If you have further questions, please contact Kristen Rutherford at kristen.rutherford@edmonton.ca or 780-442-5047.

Regards,

Blair McDowell
Subdivision Authority

BM/kr/Posse #282434321-001

Enclosure(s)

Next Steps for Subdivision Approval

• The next step in the subdivision process is to have a legal instrument prepared (ie. Plan of Survey) in order to register the approved subdivision. The legal instrument is then forwarded to the City for endorsement along with the endorsement fee (\$662.00 - 2018 Fees Schedule) and subsequently released to the applicant for registration at the Land Titles Office.

Transportation

- Access for future development must be to the adjacent alley in conformance with the Mature Neighbourhood Overlay Sec. 814.3(17) of the Zoning Bylaw #12800.
- There is an existing access to 143 Street NW. Upon redevelopment of proposed Lot 11A, the
 existing residential access to 143 Street NW must be removed. The owner/applicant will be
 required to obtain a Permit to remove the access, available from Development and Zoning
 Services, 2nd Floor, 10111 104 Avenue NW.

Building / Site

• The owner shall ensure that any change in property boundaries does not cause any structures on site to become non-compliant with the Safety Codes Act and Alberta Building Code. Permits may be required for such changes. Please contact 311 for more information.

- The owner is required to make satisfactory arrangements for, and pay all costs associated with separate servicing to each lot, as well as the modification, relocation and/or removal of existing services. For further information, please contact: EPCOR Distribution & Transmission Inc. (780-412-4000), TELUS Communications (Edmonton) Inc. (Real Estate Division [Rights of Way] 780-508-2456), ATCO Gas (780-424-5222) and EPCOR Drainage Services (water and sewer servicing 780-496-5444).
- The existing services (water and sanitary) enter the proposed subdivision approximately 13.7 m west of the east property line of Lot 11 off of the lane. The existing storm service enters the proposed subdivision approximately 8.34 m east of the west property line of Lot 11 off 88 Avenue NW. As per the EPCOR Drainage Services Bylaw and the EPCOR Water Services and Wastewater Treatment Bylaw, these services cannot cross the proposed property line.
- There is an existing power pole that will interfere with access to the proposed Lot 11A.
 Subdivision Planning highly recommends that the applicant/owner initiate the relocation of the power pole/guy wire with EPCOR Distribution & Transmission as soon as possible as this pole will inhibit alley access to the site and will result in a delay with the issuance of the Development Permit. Contact Andy Balding (780-412-3520) of EPCOR Distribution & Transmission for more information.
- If power service crosses the proposed property line the owner may be required to provide a blanket easement in favour of EPCOR Distribution & Transmission Inc. If required, said easement shall be registered prior to or concurrent with the final plan of survey (contact EPCOR Land Administration Group at 780-412-3252).

TENTATIVE PLAN

SHOWING SUBDIVISION OF

LOT 11, BLOCK 11, PLAN 1760 K.S.

N.E.1/4 SEC.26-52-25-4

EDMONTON ALBERTA

SCALE 1:200 2018 N.R. RONSKO, A.L.S.


0 10
m 5 15n



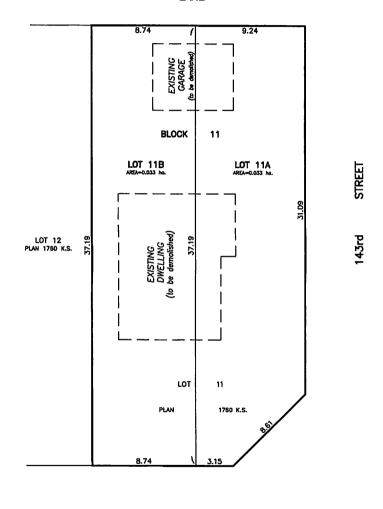
NOTE:

— DISTANCES ARE APPROXIMATE AND ARE IN METRES AND DECIMALS THEREOF.

— AREA DEALT WITH BOUNDED THUS.



LANE



88th AVENUE



7th Floor, Edmonton Tower 10111 - 104 Avenue NW Edmonton, Alberta T5J 0J4

July 19, 2018

File No. LDA18-0309

Hagen Surveys (1982) Ltd. 8929 20 Street NW Edmonton, AB T6P 1K8

ATTENTION: Jordan Widmer

RE:

Tentative plan of subdivision to create one (1) additional single detached residential lot from Lot 21 and the east half of Lot 20, Block 128, Plan I 21 located south of 92 Avenue NW and west of 98 Street NW; STRATHCONA

The Subdivision by Plan is APPROVED on July 19, 2018, subject to the following conditions:

- 1. that the owner remove and replace the existing lead water service to proposed Lot 21A (contact EPCOR Water Services at 780-412-3955); and
- 2. that the owner pay all outstanding property taxes prior to the endorsement of the plan of survey.

Enclosure I is an attachment of the major advisements throughout the subdivision process. Enclosure II is a map of the subdivision and identifies major conditions and advisements of this approval.

Please be advised that the approval is valid for one (1) year from the date on which the subdivision approval is given to the application. An extension beyond that time may be granted by the City of Edmonton.

Please be advised that an appeal may be lodged in accordance to Section 678 of the Municipal Government Act with the Subdivision and Development Appeal Board, 10019 – 103 Avenue NW, Edmonton Alberta, T5J 0G9, within 14 days from the date of the receipt of this decision. The date of receipt of the decision is deemed to be seven (7) days from the date the decision is mailed.

If you have further questions, please contact Gilbert Quashie-Sam at gilbert.quashie-sam@edmonton.ca or 780-496-6295.

Regards,

Blair McDowell Subdivision Authority

BM/gq/Posse #283718570-001

Enclosure(s)

Next Steps for Subdivision Approval

 The next step in the subdivision process is to have a legal instrument prepared (ie. Plan of Survey) in order to register the approved subdivision. The legal instrument is then forwarded to the City for endorsement along with the endorsement fee (\$662.00 - 2018 Fees Schedule) and subsequently released to the applicant for registration at the Land Titles Office.

Transportation

- There are existing boulevard trees adjacent to the site on 92 Avenue NW that must be protected during construction. For information about tree protection please refer to the City of Edmonton's web site (Trees and Construction).
- Access for future development must be to the adjacent alley in conformance with the Mature Neighbourhood Overlay Sec. 814.3(17) of the Zoning Bylaw #12800.
- The Strathcona neighbourhood is on the Neighbourhood Renewal program. This particular location is scheduled for reconstruction between 2019 and 2022. Subdivision Planning recommends that the owner/applicant email BuildingGreatNeighbourhoods@edmonton.ca to coordinate any work on road right of way.
- There are existing stairs, walkway and a retaining wall adjacent to 92 Avenue NW that encroach
 on road right of way. Upon redevelopment of proposed Lots 21A and 21B, the existing stairs,
 walkway and retaining wall must be removed. The owner/applicant will be required to obtain a
 permit, available from Development and Zoning Services, 2nd Floor, 10111 104 Avenue.

Building / Site

• The owner shall ensure that any change in property boundaries does not cause any structures on site to become non-compliant with the Safety Codes Act and Alberta Building Code. Permits may be required for such changes. Please contact 311 for more information.

- The owner is required to make satisfactory arrangements for, and pay all costs associated with separate servicing to each lot, as well as the modification, relocation and/or removal of existing services. For further information, please contact: EPCOR Distribution & Transmission Inc. (780-412-4000), TELUS Communications (Edmonton) Inc. (Real Estate Division [Rights of Way] 780-508-2456), ATCO Gas (780-424-5222) and EPCOR Drainage Services (water and sewer servicing 780-496-5444).
- The existing services (water and sanitary) enter the proposed subdivision approximately 13.6 m west of the east property line of Lot 21 off 92 Avenue NW. As per the EPCOR Drainage Services Bylaw and the EPCOR Water Services and Wastewater Treatment Bylaw, these services cannot cross the proposed property line.
- If power service crosses the proposed property line the owner may be required to provide a blanket easement in favour of EPCOR Distribution & Transmission Inc. If required, said easement shall be registered prior to or concurrent with the final plan of survey (contact EPCOR Land Administration Group at 780-412-3252).

TENTATIVE PLAN

SHOWING SUBDIVISION OF

E.1/2 OF LOT 20 & LOT 21 BLOCK 128, PLAN I21

IN THE


RIVER LOT 17, EDMONTON SETTLEMENT THEO. TWP.52 RGE.24 W.4 M.

EDMONTON ALBERTA

SCALE 1:200 2018 N.R. RONSKO, A.L.S.



DISTANCES ARE APPROXIMATE AND ARE IN METRES AND DECIMALS THEREOF.
 AREA DEALT WITH BOUNDED THUS.



92nd **AVENUE** PLAN E.1/2 OF LOT 21 LOT 20 W.1/2 OF 10 LOT 19 LOT 22 PLAN I21 LOT 20 C PLAN 121 LOT 21A LOT 21B AREA=0.030 ha. BLOCK 128

LANE

TO 98th STREET



7th Floor, Edmonton Tower 10111 - 104 Avenue NW Edmonton, Alberta T5J 0J4

July 19, 2018

File No. LDA18-0321

Hagen Surveys (1982) Ltd. 8929 20 Street NW Edmonton, AB T6P 1K8

ATTENTION: Jordan Widmer

RE:

Tentative plan of subdivision to create one (1) additional single detached residential lot from Lot 24, Block 1, Plan 5271 MC located south of 54 Avenue NW and east of 107 Street NW;

PLEASANTVIEW

The Subdivision by Plan is APPROVED on July 19, 2018, subject to the following conditions:

- 1. that the owner obtain a permit to demolish the existing dwelling and garage prior to endorsement of the final plan. Demolition permits can be obtained from Development Services located on the 2nd floor of Edmonton Tower at 10111 - 104 Avenue NW;
- 2. that the owner remove and replace the existing lead water service to proposed Lot 24B (contact EPCOR Water Services at 780-412-3955); and
- 3. that the owner pay all outstanding property taxes prior to the endorsement of the plan of survey.

Enclosure I is an attachment of the major advisements throughout the subdivision process. Enclosure II is a map of the subdivision and identifies major conditions and advisements of this approval.

Please be advised that the approval is valid for one (1) year from the date on which the subdivision approval is given to the application. An extension beyond that time may be granted by the City of Edmonton.

Please be advised that an appeal may be lodged in accordance to Section 678 of the Municipal Government Act with the Subdivision and Development Appeal Board, 10019 - 103 Avenue NW, Edmonton Alberta, T5J 0G9, within 14 days from the date of the receipt of this decision. The date of receipt of the decision is deemed to be seven (7) days from the date the decision is mailed.

If you have further questions, please contact Gilbert Quashie-Sam at gilbert.quashie-sam@edmonton.ca or 780-496-6295.

Regards,

Blair McDowell Subdivision Authority

BM/gq/Posse #284640892-001 Enclosure(s)

Next Steps for Subdivision Approval

• The next step in the subdivision process is to have a legal instrument prepared (ie. Plan of Survey) in order to register the approved subdivision. The legal instrument is then forwarded to the City for endorsement along with the endorsement fee (\$662.00 - 2018 Fees Schedule) and subsequently released to the applicant for registration at the Land Titles Office.

Transportation

- Access for future development of proposed Lot 24B must be to the adjacent alley in conformance with the Mature Neighbourhood Overlay Sec. 814.3(17) of the Zoning Bylaw #12800.
- There is an existing access to 107 Street NW. Upon redevelopment of Lot 24B, the existing
 residential access to 107 Street NW must be removed. The owner/applicant will be required to
 obtain a permit to remove the access, available from Development and Zoning Services, 2nd
 Floor, 10111 104 Avenue

Building / Site

• The owner shall ensure that any change in property boundaries does not cause any structures on site to become non-compliant with the Safety Codes Act and Alberta Building Code. Permits may be required for such changes. Please contact 311 for more information.

- The owner is required to make satisfactory arrangements for, and pay all costs associated with separate servicing to each lot, as well as the modification, relocation and/or removal of existing services. For further information, please contact: EPCOR Distribution & Transmission Inc. (780-412-4000), TELUS Communications (Edmonton) Inc. (Real Estate Division [Rights of Way] 780-508-2456), ATCO Gas (780-424-5222) and EPCOR Drainage Services (water and sewer servicing 780-496-5444).
- The existing service (water) enters the proposed subdivision approximately 9.14 m south of the
 north property line of Lot 24 off 107 Street NW. It is assumed that the sanitary service is in
 common trench with the water service. As per the EPCOR Drainage Services Bylaw and the
 EPCOR Water Services and Wastewater Treatment Bylaw, these services cannot cross the
 proposed property line.
- If power service crosses the proposed property line the owner may be required to provide a
 blanket easement in favour of EPCOR Distribution & Transmission Inc. If required, said easement
 shall be registered prior to or concurrent with the final plan of survey (contact EPCOR Land
 Administration Group at 780-412-3252).

TENTATIVE PLAN

SHOWING SUBDIVISION OF

LOT 24, BLOCK 1, PLAN 5271 M.C.

IN THE

N.W.1/4 SEC.17-52-24-4

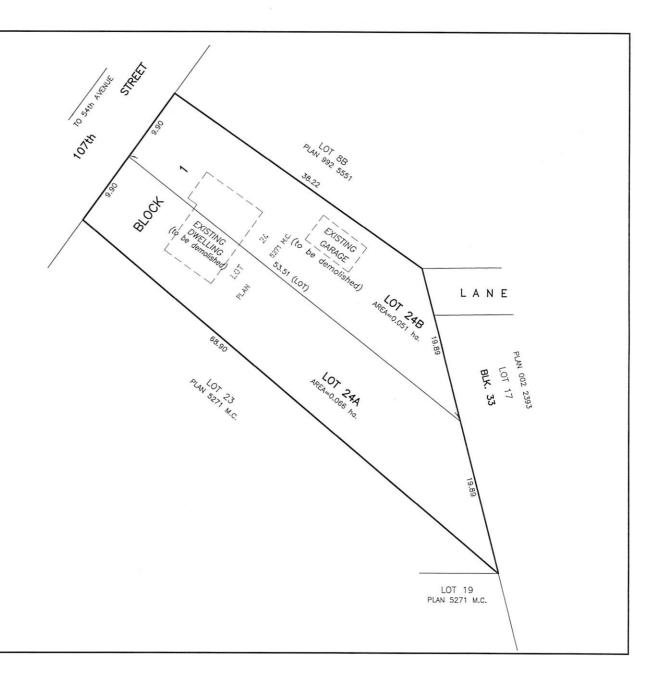
EDMONTON ALBERTA

SCALE 1:300 N.R. RONSKO, A.L.S. 2018



NOTE: — DISTANCES ARE APPROXIMATE AND ARE IN METRES AND DECIMALS THEREOF. — AREA DEALT WITH BOUNDED THUS. $\underline{\hspace{1cm}}$

HAGEN SURVEYS (1982) LTD. 8929-20 STREET, EDMONTON. Ph: 464-5506 SURVEYOR'S STAMP DRAWN BY: E.S.D. CALC'D. BY: P 052 JUNE 06, 2018 REVISED: HAGEN SURVEYS 18S0434 FILE NO. DWG.NO. 18S0434T





7th Floor, Edmonton Tower 10111 – 104 Avenue NW Edmonton, Alberta T5J 0J4

July 19, 2018

File No. LDA18-0332

Hagen Surveys (1982) Ltd. 8929 20 Street NW Edmonton, AB T6P 1K8

ATTENTION: Jordan Widmer

RE: Tentative plan of subdivision to create one (1) additional single detached residential lot from Lot 28, Block 3, Plan 2831 HW, located south of 79 Avenue NW and east of 119 Street NW; BELGRAVIA

The Subdivision by Plan is APPROVED on July 19, 2018, subject to the following conditions:

- that the owner obtain a permit to demolish the existing dwelling and garage prior to endorsement of the final plan. Demolition permits can be obtained from Development Services located on the 2nd floor of Edmonton Tower at 10111 - 104 Avenue NW;
- 2. that the final plan of survey shall conform to the attached revised tentative plan; and
- 3. that the owner pay all outstanding property taxes prior to the endorsement of the plan of survey.

Enclosure I is an attachment of the major advisements throughout the subdivision process. Enclosure II is a map of the subdivision and identifies major conditions and advisements of this approval.

Please be advised that the approval is valid for one (1) year from the date on which the subdivision approval is given to the application. An extension beyond that time may be granted by the City of Edmonton.

Please be advised that an appeal may be lodged in accordance to Section 678 of the Municipal Government Act with the Subdivision and Development Appeal Board, 10019 – 103 Avenue NW, Edmonton Alberta, T5J 0G9, within 14 days from the date of the receipt of this decision. The date of receipt of the decision is deemed to be seven (7) days from the date the decision is mailed.

If you have further questions, please contact Marco Beraldo at marco.beraldo@edmonton.ca or 780-496-6092.

Regards,

Blair McDowell Subdivision Authority

BM/mb/Posse #284439777-001

Enclosures

Next Steps for Subdivision Approval

• The next step in the subdivision process is to have a legal instrument prepared (ie. Plan of Survey) in order to register the approved subdivision. The legal instrument is then forwarded to the City for endorsement along with the endorsement fee (\$662.00 - 2018 Fees Schedule) and subsequently released to the applicant for registration at the Land Titles Office.

Transportation

• Access for future development must be to the adjacent alley in conformance with the Mature Neighbourhood Overlay Sec. 814.3(17) of the Zoning Bylaw #12800.

Building / Site

• The owner shall ensure that any change in property boundaries does not cause any structures on site to become non-compliant with the Safety Codes Act and Alberta Building Code. Permits may be required for such changes. Please contact 311 for more information.

- The owner is required to make satisfactory arrangements for, and pay all costs associated with separate servicing to each lot, as well as the modification, relocation and/or removal of existing services. For further information, please contact: EPCOR Distribution & Transmission Inc. (780-412-4000), TELUS Communications (Edmonton) Inc. (Real Estate Division [Rights of Way] 780-508-2456), ATCO Gas (780-424-5222) and EPCOR Drainage Services (water and sewer servicing 780-496-5444).
- The existing services (water and sanitary) enter the proposed subdivision approximately 8.2 m north of the south property line of Lot 28 off of the lane. The existing storm service enters the proposed subdivision approximately 8.1 m north of the south property line of Lot 28 off 79 Avenue NW. As per the EPCOR Drainage Services Bylaw and the EPCOR Water Services and Wastewater Treatment Bylaw, these services cannot cross the proposed property line.
- There is a deficiency in on-street hydrant spacing adjacent to the property. The applicant/owner is advised to review on-site fire protection requirements to ensure adequate coverage (contact EPCOR Water at 780-412-3955).
- If power service crosses the proposed property line the owner may be required to provide a blanket easement in favour of EPCOR Distribution & Transmission Inc. If required, said easement shall be registered prior to or concurrent with the final plan of survey (contact EPCOR Land Administration Group at 780-412-3252).

TENTATIVE PLAN

SHOWING SUBDIVISION OF

LOT 28, BLOCK 3, PLAN 2831 H.W.

IN THE

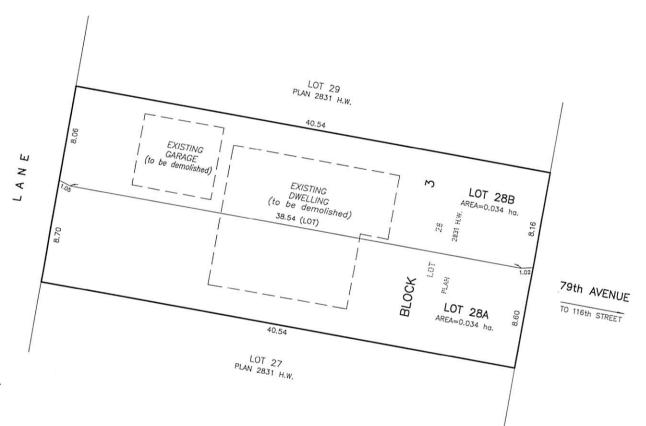
S.W.1/4 SEC.30-52-24-4

EDMONTON


ALBERTA







NOTE:
- DISTANCES ARE APPROXIMATE AND ARE IN METRES AND DECIMALS THEREOF.
- AREA DEALT WITH BOUNDED THUS.



Thursday, July 12, 2018 10:00 am.



PLACE: ET 6 MR NW 06-127

SUBDIVISION AUTHORITY MINUTES MEETING NO. 28

PRESEN	NT Blair McDow	vell, Chief Subdivision Officer		
1.	ADOPTION OF AGENDA			
MOVED		Blair McDowell		
,		That the Subdivision Authority Agenda for the July 12, 2018 meeting be adopted.		
FOR TH	E MOTION	Blair McDowell	CARRIED	
2.	ADOPTION OF MIN			
MOVED		Blair McDowell		
		That the Subdivision Authority Minutes for the July 5, 2018 meeting be adopted.		
FOR THE MOTION		Blair McDowell	CARRIED	
3. OLD BUSINESS				
4.	NEW BUSINESS			
1.	LDA17-0553 263934254-001	Tentative plan of subdivision to create two (2) commercial lots from Lot B, Block 22, Plan 112 2045, located north of Ellerslie Road SW and west of 50 Street SW; CHARLESWORTH		
MOVED		Blair McDowell	·	
		That the application for subdivision be Approved.		
FOR THE MOTION		Blair McDowell	CARRIED	
2.	LDA18-0176 278348922-001	Tentative plan of subdivision to create two (2) additional single detached residential lots from Lot 7, Block 25, Plan 2058 HW, located south of 106 Avenue NW and east of 38 Street NW; BEVERLY HEIGHTS		
MOVED		Blair McDowell		
		That the application for subdivision be Refused.		
FOR THE MOTION		Blair McDowell	CARRIED	

3.	LDA18-0262 277337196-001	Tentative plan of subdivision to create separate titles for a semi-detached dwelling from Lot 20, Block 4, Plan 1568 HW, located north of 115 Avenue NW and west of 130 Street NW; INGLEWOOD			
MOVED		Blair McDowell	i de la constantina della cons		
		That the application for subdivision be Approved.			
FOR THE	MOTION	Blair McDowell	CARRIED		
4.	LDA18-0268 281836692-001	Tentative plan of subdivision to create one (1) additional residential lot from Lot 31, Block 13, Plan 4892 HW, Avenue NW and east of 77 Street NW; IDYLWYLDI	located north of 83		
MOVED		Blair McDowell			
EOD THE	MOTION	That the application for subdivision be Approved.	G. PRYEN		
	MOTION	Blair McDowell	CARRIED		
5.	LDA18-0269 281991578-001	residential lot from Lot 8, Block 10, Plan 4870 AN, lo	Tentative plan of subdivision to create one (1) additional single detached residential lot from Lot 8, Block 10, Plan 4870 AN, located south of 113 Avenue NW and west of 123 Street NW; INGLEWOOD		
MOVED		Blair McDowell	Blair McDowell		
		That the application for subdivision be Approved.			
FOR THE	MOTION	Blair McDowell	CARRIED		
6.	LDA18-0271 282043504-001	Tentative plan of subdivision to create one (1) additional single detached residential lot from Lot 15, Block 32, Plan RN 46, located north of 116 Avenue NW and east of 126 Street NW; INGLEWOOD			
MOVED		Blair McDowell			
		That the application for subdivision be Approved.			
FOR THE	MOTION	Blair McDowell	CARRIED		
7.	LDA18-0272 282336149-001	Tentative plan of subdivision to create separate titles for a semi-detached dwelling on Lot 3, Block 2, Plan 5435 V, located north of 128 Avenue NW and east of 67 Street NW; BALWIN			
MOVED		Blair McDowell			
		That the application for subdivision be Approved.			
FOR THE MOTION		Blair McDowell	CARRIED		
8.	LDA18-0283 282897344-001	Tentative plan of subdivision to create one (1) additional single detached residential lot, from Lot 2 and the west half of Lot 3, Block 11, Plan 5765 Q, located south of 73 Avenue NW and east of 108 Street NW; QUEEN ALEXANDRA			
MOVED		Blair McDowell			
		That the application for subdivision be Approved.			
FOR THE MOTION		Blair McDowell	CARRIED		

9.	LDA18-0284	Tentative plan of subdivision to create separate titles for a semi-detached			
	275842783-001	dwelling on Lot O, Block 17, Plan 8370 ET, located north of 75 Avenue NW and west of 95 Street NW; RITCHIE			
MOVED		Blair McDowell	Blair McDowell		
		That the application for subdivision be Approved.			
FOR THI	E MOTION	Blair McDowell	CARRIED		
10.	LDA18-0298 283044464-001	Tentative plan of subdivision to create one (1) additional single detached residential lot from Lot 3, Block 7, Plan 239 HW, located south of 60 Avenue NW and east of 107 Street NW; PLEASANTVIEW			
MOVED		Blair McDowell That the application for subdivision be Approved.			
FOR THE	EMOTION	Blair McDowell	CARRIED		
11.	LDA18-0308 284074090-001	Tentative plan of subdivision to create one (1) additional single detached residential lot from Lot 10, Block 10A, Plan 6139 RS, located north of 59 Avenue NW and east of 108A Street NW; PLEASANTVIEW			
MOVED		Blair McDowell That the application for subdivision be Approved.			
FOR THE	E MOTION	Blair McDowell	CARRIED		
12.	LDA18-0312 284136174-001	This application proposes to create one (1) additional single detached residential lot from Lots 38 and 39, Block 4, Plan 1307 HW, , located north of 104 Avenue NW and west of 145 Street NW; GROVENOR			
MOVED		Blair McDowell			
EOD WYT	1) (OTTO) I	That the application for subdivision be Approved.			
	E MOTION	Blair McDowell	CARRIED		
13.	LDA18-0313 284123292-001	Tentative plan of subdivision to create separate titles for a semi-detached dwelling from Lot 2, Block 16, Plan 169 HW, located south of 77 Avenue NW and east of 112 Street NW; MCKERNAN			
MOVED		Blair McDowell			
		That the application for subdivision be Approved.			
FOR THE MOTION		Blair McDowell	CARRIED		
5. ADJOURNMENT					
	The meeting adjourned	1 at 10:15 a.m.			