# 66 Street Intersection Final Concept

# Welcome Public Engagement Session TODAY!



# Let's Talk

# Partial Interchange – 66 Street Flyover

Thank you for choosing to be here today.

Please review our display boards and the table maps as we share the final concept for what will be built at the intersection of Yellowhead Trail and 66 Street.

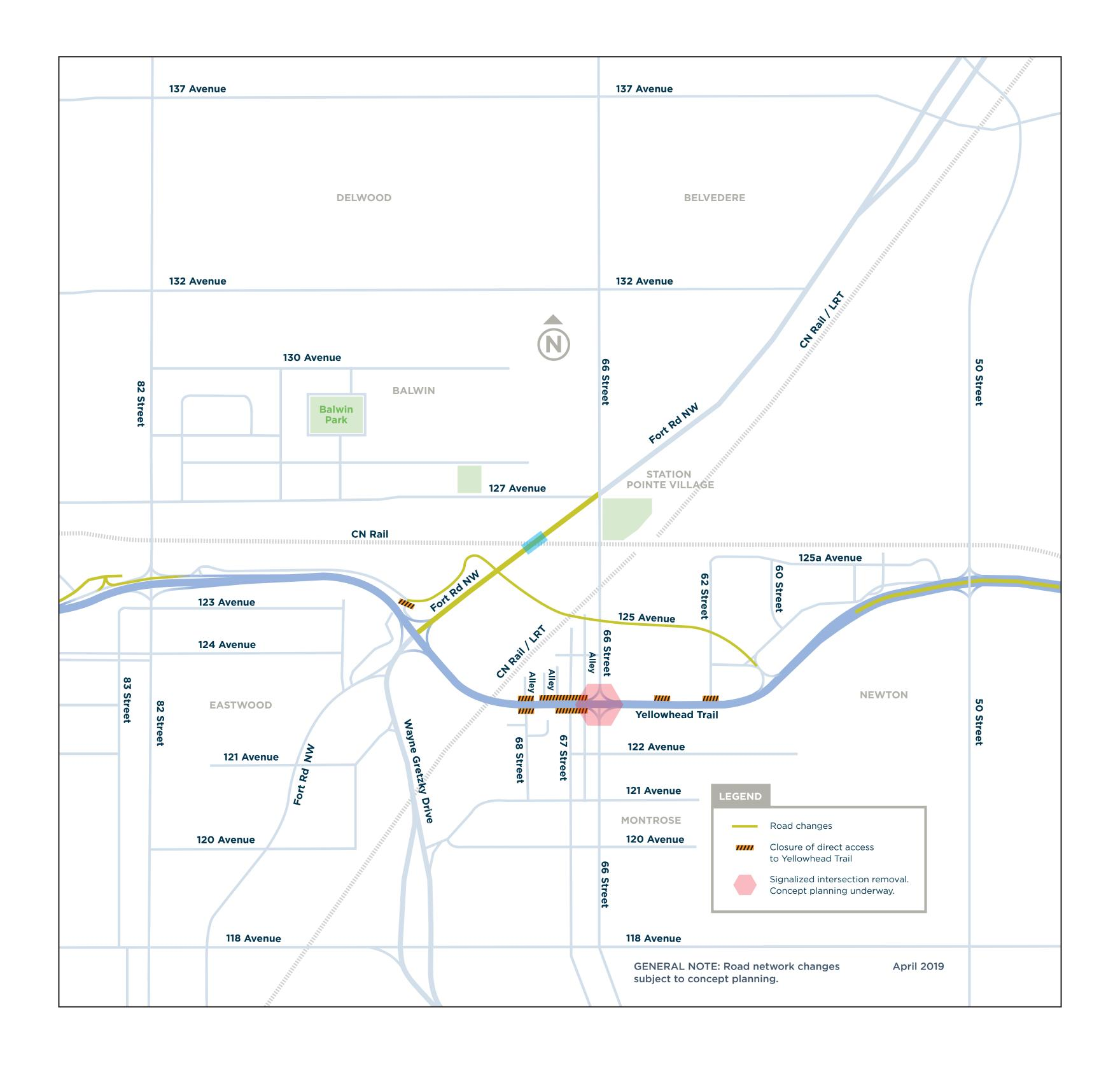
Only minor modifications will be considered from this point forward.

We invite you to share your thoughts.





# Project Area Map







# Project Overview

The City is now in the final stage of the concept planning study.

This study included:

- + Reviewing the removal of the 66 Street traffic signals
- + Reviewing the closure of other nearby accesses to Yellowhead Trail between 68 and 62 Street
- + Determining how these changes affect area traffic flow to and from Yellowhead Trail and area properties
- + Providing new solutions for the roadway network to ensure safe and reliable operation





### Project Phases



**STRATEGY** 

CONCEPT

BUILD

**OPERATE** 

#### 2011: Strategy

The Yellowhead Trail Freeway
Conversion Strategic Plan directed
the closure of access to and over
Yellowhead Trail at 66 Street.

#### 2020:

#### **Preliminary Design**

Develop the concept plan in more detail, determine issues and constraints and how those can be managed.

Prepare schedule and budget.

**DESIGN** 

#### 2024-2025: Build

Construction will start with roadway network changes off Yellowhead Trail.

#### 2018-2019: Concept

Developing a plan for what will be built and what it will look like, including changes to the broader roadway network.

#### 2021: Detailed Design

Complete the preliminary design and prepare plans and specifications that will guide construction and ensure that changes are built to standards.

#### **2026: Operate**

Construction will be completed.
The area will be fully open for use in its new form.

SHARE YOUR VOICE SHAPE OUR CITY



# Public Engagement Process

#### **Listen and Learn**

- We met with area residents, commercial businesses and property owners, and community organizations to discuss and understand the impact of the planned removal of the traffic signals at Yellowhead Trail and 66 Street.
- We conducted technical studies and used your input to consider design options.

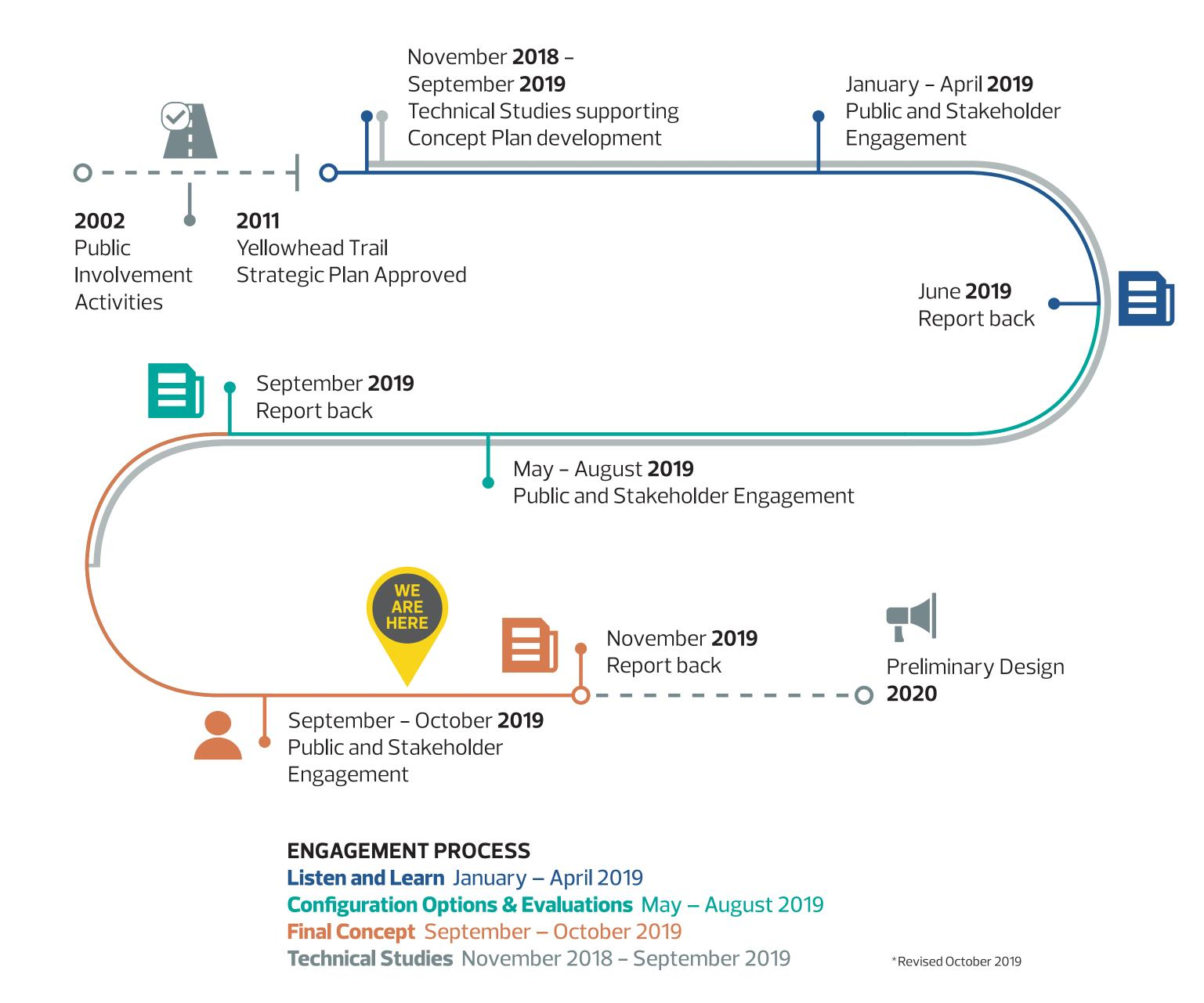
#### **Configuration Options and Evaluation**

- We presented three design options for the future roadway network and invited you to help us refine them.
- We conducted further studies on each option, considered public input and evaluated options to determine a final concept plan.

#### **Final Concept**



- We are sharing the final concept plan for the intersection of Yellowhead Trail and 66 Street.
- We want to know what you think of the final concept plan.





Edmonton

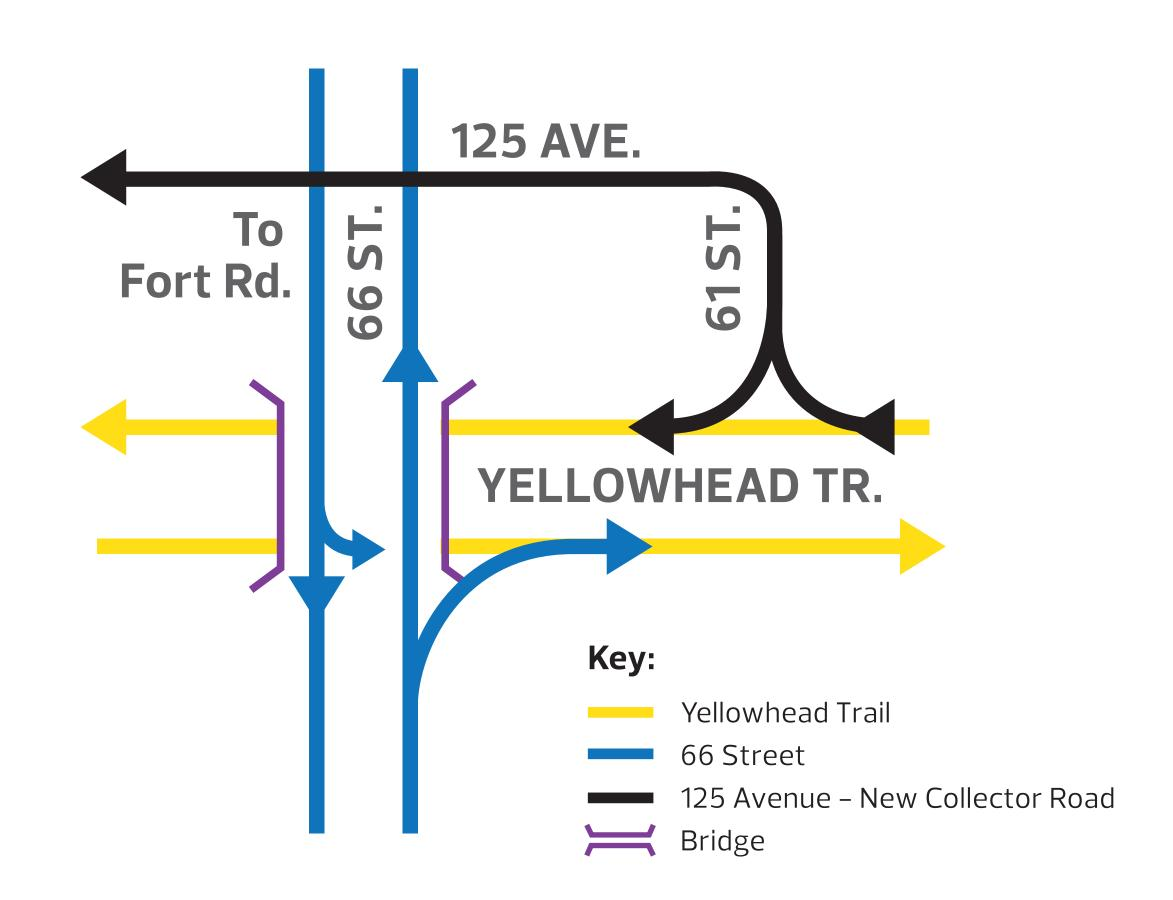


# Final Concept Partial Interchange – 66 Street Flyover

We are now sharing the **final concept** of what will be built at Yellowhead Trail and 66 Street.

Only minor modifications will be considered from this point forward.

We invite you to share your thoughts.

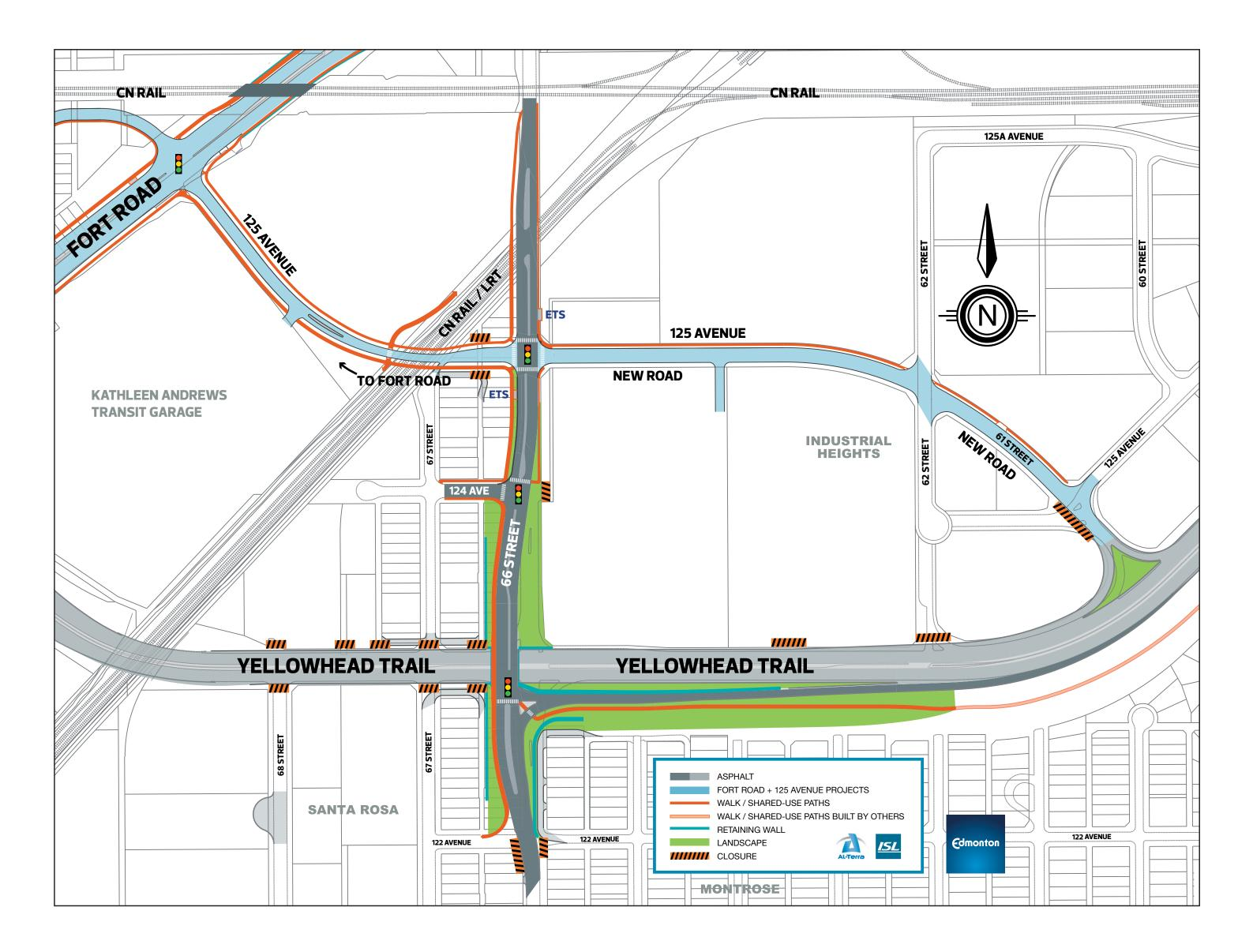






# Concept Plan Highlights

- Maintains north-south connection across Yellowhead
   Trail on 66 Street
- Constructed using both retaining walls and landscaped slopes to minimize cost and visual impact
- Provides access to Yellowhead Trail eastbound from both
   66 Street northbound and southbound via new ramp
- Provides westbound access onto and off of Yellowhead
   Trail at the new 61 Street / 125 Avenue collector road
- Includes closure of all streets, alleys and driveways along
   Yellowhead Trail between 68 Street and 62 Street
- Includes closure of 122 Avenue both east and west at 66 Street
- Provides new shared-use path along the west side of 66 Street for pedestrian and cycle connections across Yellowhead Trail
- + Requires changes to some area business accesses
- Requires some private property along 66 Street



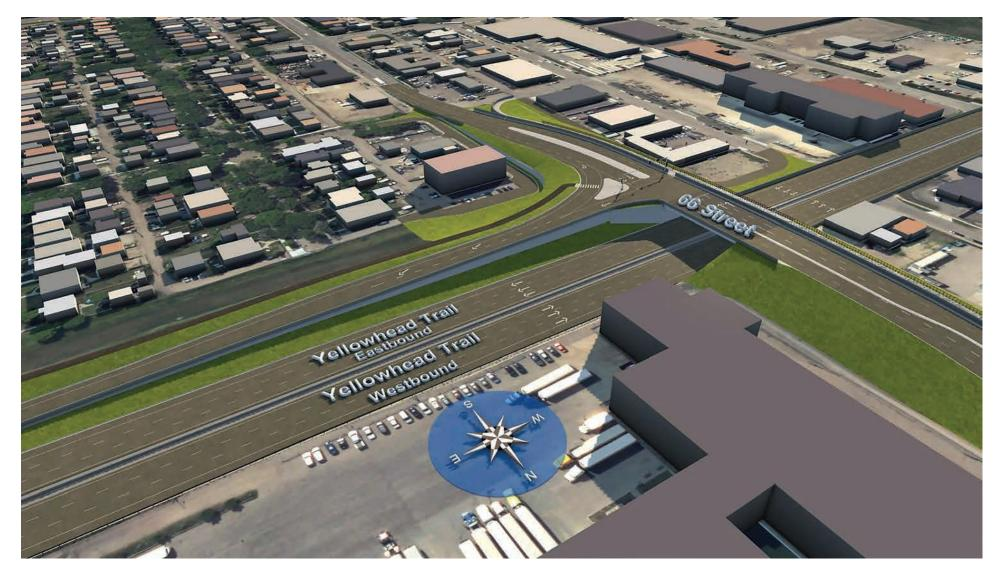




#### **Concept Renderings**

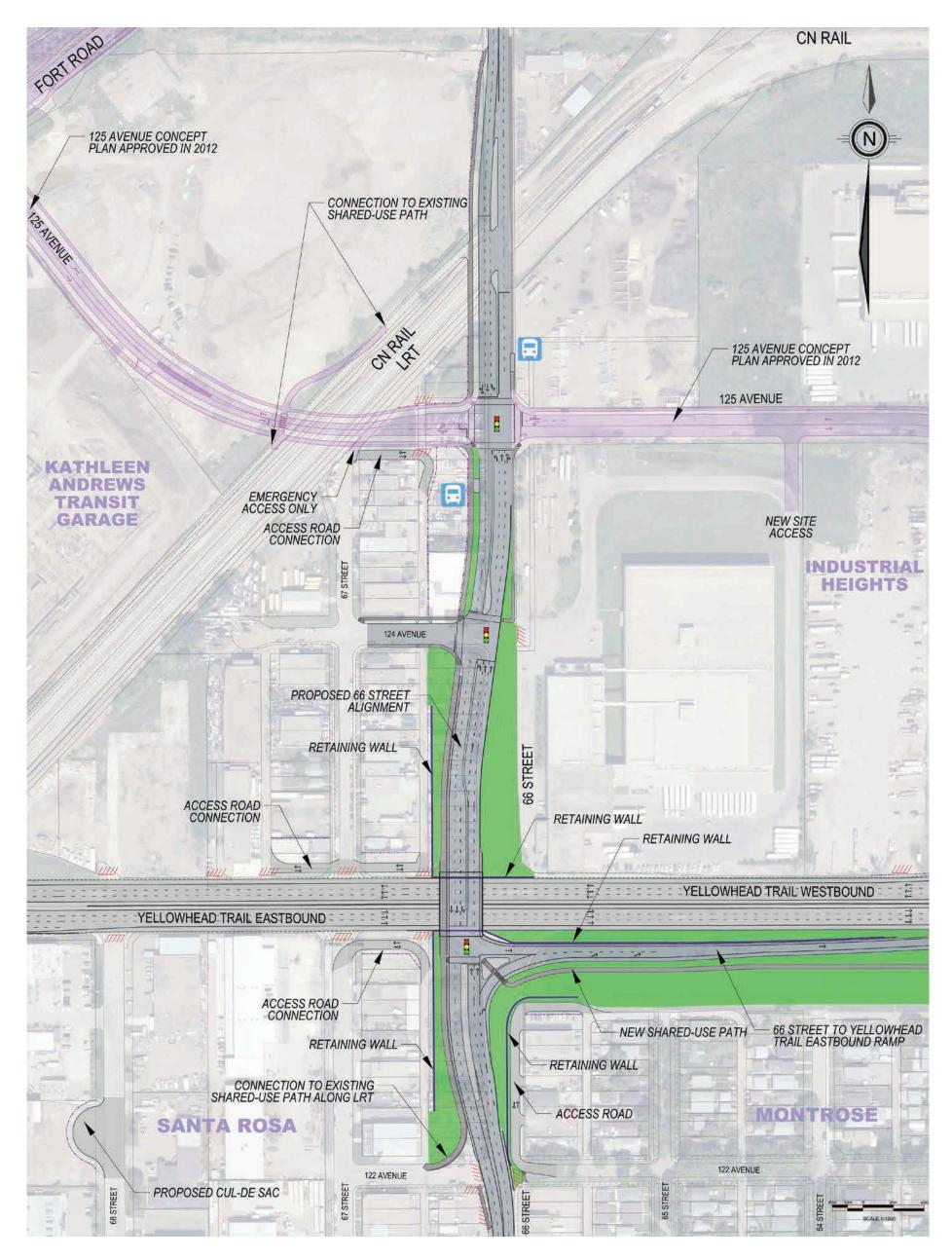


A. Concept images of the 66 Street Flyover and eastbound ramp onto Yellowhead Trail facing northwest.




B. Concept images of the 66 Street Flyover and eastbound ramp onto Yellowhead Trail facing southwest.

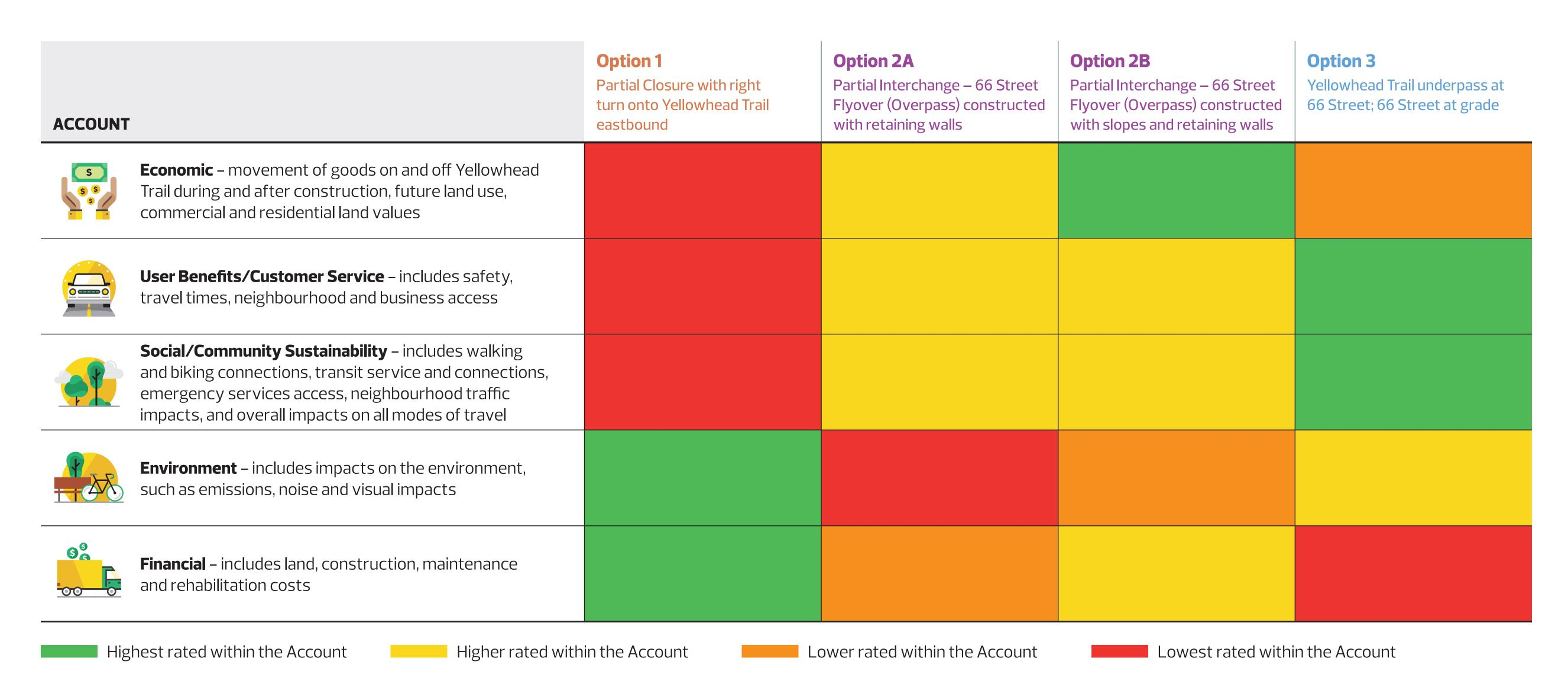
#### **Concept Plan**



View the engineering drawing of the full project area on the table maps.



# Option Evaluation



**Overall Assessment:** In considering all the criteria, Option 2B provided the highest rated assessment of the four options as it scored highest in two out of six criteria, and scored second highest in three out of six criteria. Option 2B was the only option that did not score the lowest in any of the six criteria.





### Noise Study

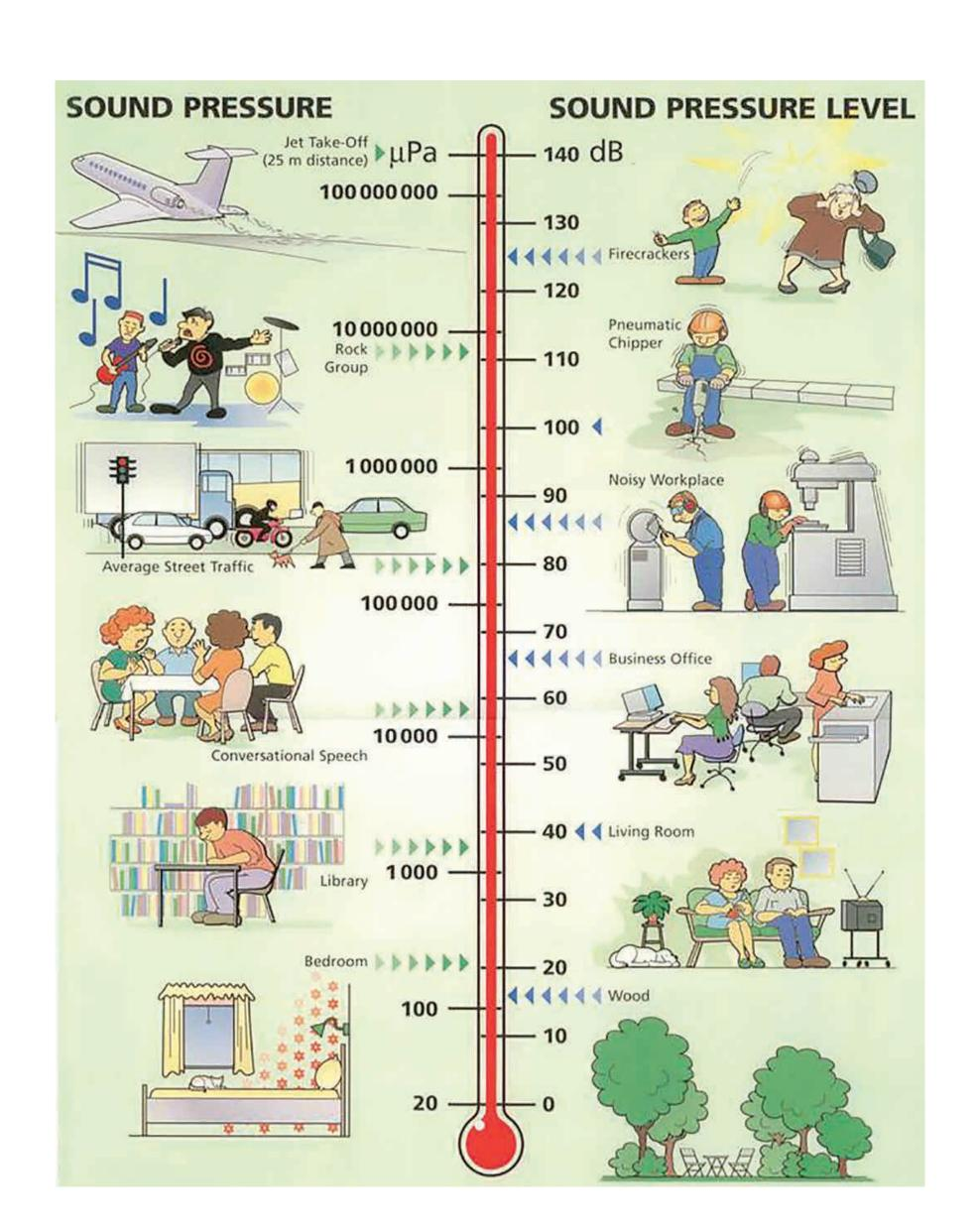
- + A noise study was conducted following the City of Edmonton Urban Traffic Noise Policy (UTNP) C506A, which sets the requirements for noise attenuation (e.g., noise wall).
- + A noise model was generated using the proposed concept plan and future traffic numbers (year 2050).
- + The study indicates that noise levels will be at acceptable levels below the City's threshold of 65 dBA Leq 24 and will not require noise attenuation measures.





### Understanding Noise

- Noise is measured using the Decibel (dB) Scale
- The Decibel Scale is a base-10 logarithm scale (similar to Richter Scale)
- A-weighted decibels (dBA) are an expression of the relative loudness of sounds in air as perceived by the human ear
- Double the traffic volume does not result in double the noise
  - + 2 times traffic volume results in only 3 dBA increase, which is barely noticeable
  - + 10 times traffic volume results in a 10 dBA increase, perceived as approximately twice as loud







### Traffic Study

- + A study was conducted to determine the effect of the concept plan on the overall roadway network.
  - + Projection of future traffic volumes in 2030
  - Analysis of traffic operations at key intersections within the project area
     (118 Avenue to 137 Avenue, 82 Street to 50 Street) in peak hours
- + Although traffic volumes increase by 2030, most intersections continue to operate reasonably well.
- + Changes to operation levels are generally a result of growth, with minimal impact from the changes at 66 Street.
- + As part of the Fort Road Widening project, further study is recommended at:
  - Yellowhead Trail and Fort Road/Wayne Gretzky Drive interchange
  - + Fort Road and 66 Street intersection





# Public Engagement: How We Engaged

#### **Listen and Learn**



#### **Stakeholder Meetings**

(Commercial property owners, community league and parent advisory councils)

January to April 2019
17 meetings



#### Business and Property Owner Drop-In Event

Jerry Forbes Centre for Community Spirit

February 2019
30 participants



#### **Two Drop-in Public Engagement Sessions**

Jerry Forbes Centre for Community Spirit and Balwin School

*March 2019* 343 participants



#### **Online Engagement**

Input was received on the City's project webpage

February to March 2019
181 participants

#### **Configuration Options and Evaluation**



#### **Stakeholder Meetings**

(Commercial property owners)

June to July 2019 8 property owners invited,

4 meetings held



#### Business and Property Owner Drop-In Event

Jerry Forbes Centre for Community Spirit

June 2019
2 participants



#### Two Drop-in Public Engagement Sessions

Jerry Forbes Centre for Community Spirit and Balwin School

June 2019 237 participants



#### **Public Survey**

Online, as well as paper copies at public events

June to July 2019 318 participants





# Public Engagement: What We Heard and What We Did

WHAT WE HEARD	WHAT WE DID
A north-south connection across 66 Street is important for all modes of travel	A north-south 66 Street connection is provided for all modes of travel
The existing roadway network is thought to be at maximum capacity during peak travel times; rerouted traffic from closed intersections will worsen existing congestion issues	A north-south connection will have minimal impacts on the broader roadway network congestion
Shortcutting through neighbourhoods may increase	Eastbound exits onto Yellowhead Trail help mitigate concerns relating to community shortcutting
Uncertainty about future routes for heavy trucks and dangerous goods vehicles to access / exit the project area	A transportation route for heavy trucks and dangerous goods is provided via a 66 Street north-south connection, an eastbound Yellowhead Trail access off of 66 Street and a westbound Yellowhead Trail access at the new 61 Street / 125 Avenue collector road
The communities of Montrose, Newton and the Santa Rosa area (located south of Yellowhead Trail) may become isolated	A north-south connection, as well as an eastbound connection onto Yellowhead Trail help mitigate concerns related to community isolation
Respondents tend to support options that are lower cost and have less negative visual impacts	Construction using retaining walls and slopes is a lower cost option with less visual impacts than using only retaining walls





# Video Flythrough

Watch our video to see a digital rendering of the new roadway network in the project area.

