

## Preliminary Design for Edmonton's Southeast to West Light Rail Transit

### September 19, 2012 - Area 1 - Mill Woods Town Centre to Whitemud Area 2 - Whitemud to Argyll



### TRANSFORMING EDMONTON BRINGING OUR CITY VISION TO LIFE

# Sit



 Meeting Purpose • Public Involvement Next Steps Question and Answer

# • SE to West LRT Overview

## Preliminary Design—Areas 1 and 2







# MEETING PURPOSE







Involvement

- To build upon input received from Stage 3 Public
- To present preferred preliminary design for Areas 1 and 2 and other key components of route
- To present rationale for recommendations
- To receive feedback to help confirm the preferred preliminary design
- To respond to questions

# Meeting Purpose



### Conceptual Design:

### City Council Approval of Concept Plan:

### Strategy

### Public Involvement and Communication:

Preliminary Design:

Detailed Design and Construction:

# Where were we?

### Where we are today Concept DESIGN PHASE

### In Future

# Project Schedule

- 2009 2011 (Completed)
- 2011 2012 (Completed)



- Where are we going?
- 2011 2013 (In Progress)
- Completed in Fall 2013







# PUBLIC INVOLVEMENT



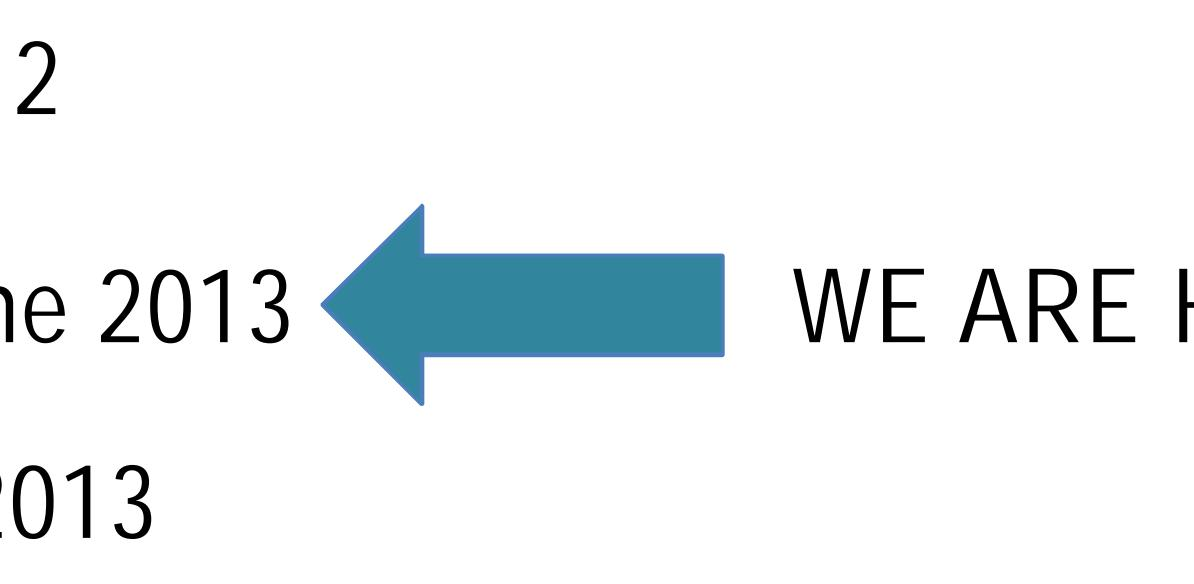


- Stage 1 Pre-Consultation February 2012
- Stage 2 Initiation March May 2012
- Stage 3 Consultation May November 2012
- Stage 4 Refinement September 2012 June 2013 WE ARE HERE
- Stage 5 Conclusion January December 2013

# Public Involvement Process

### Concept Planning: 2009 – 2011


Preliminary Design:







Edmonton



### • Public input: Is valuable Informs Preliminary Design along with other information Has been incorporated into the materials presented tonight

# How Your Input is Used

Technical and **Operations** & **Design Guidelines** Maintenance Requirements Public Input City of Edmonton Policies Preliminary Community Design Impact Best Practices Feasibility/ Environmental Constructability Considerations





### Confirmation of stop themes (exception Millbourne)

- Preference for organic shaped shelter canopy
  - Value for pedestrian realm and LRT access
- Access to businesses and residences a priority
  - Bicycle parking is priority

# What We Heard – Stage 3

Preference for signature or contemporary river bridge—less visual impact

Stop themes presented tonight Modified Millbourne from "Asian" to "Park"

Feedback along with technical and cost used to create shortlist of 3 for City Council decisions

Organic shelter canopy will be used

Pedestrian access is priority—new and retained crossings on corridor plans

New, retained and relocated accesses on corridor plans Bicycle parking located at all stops/stations





# presented tonight you at Stage 5

• Your feedback on the preferred preliminary design • Where possible, input will be incorporated into the recommended preliminary design that will be presented to • SE to Downtown - February 2013 • Downtown to West – Fall 2013

# Stage 4 - What We Need From You







# SE TO WEST LRT

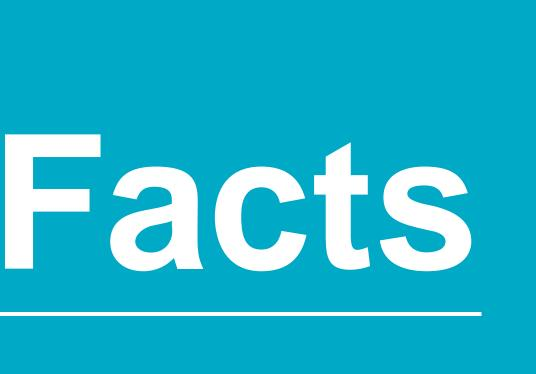







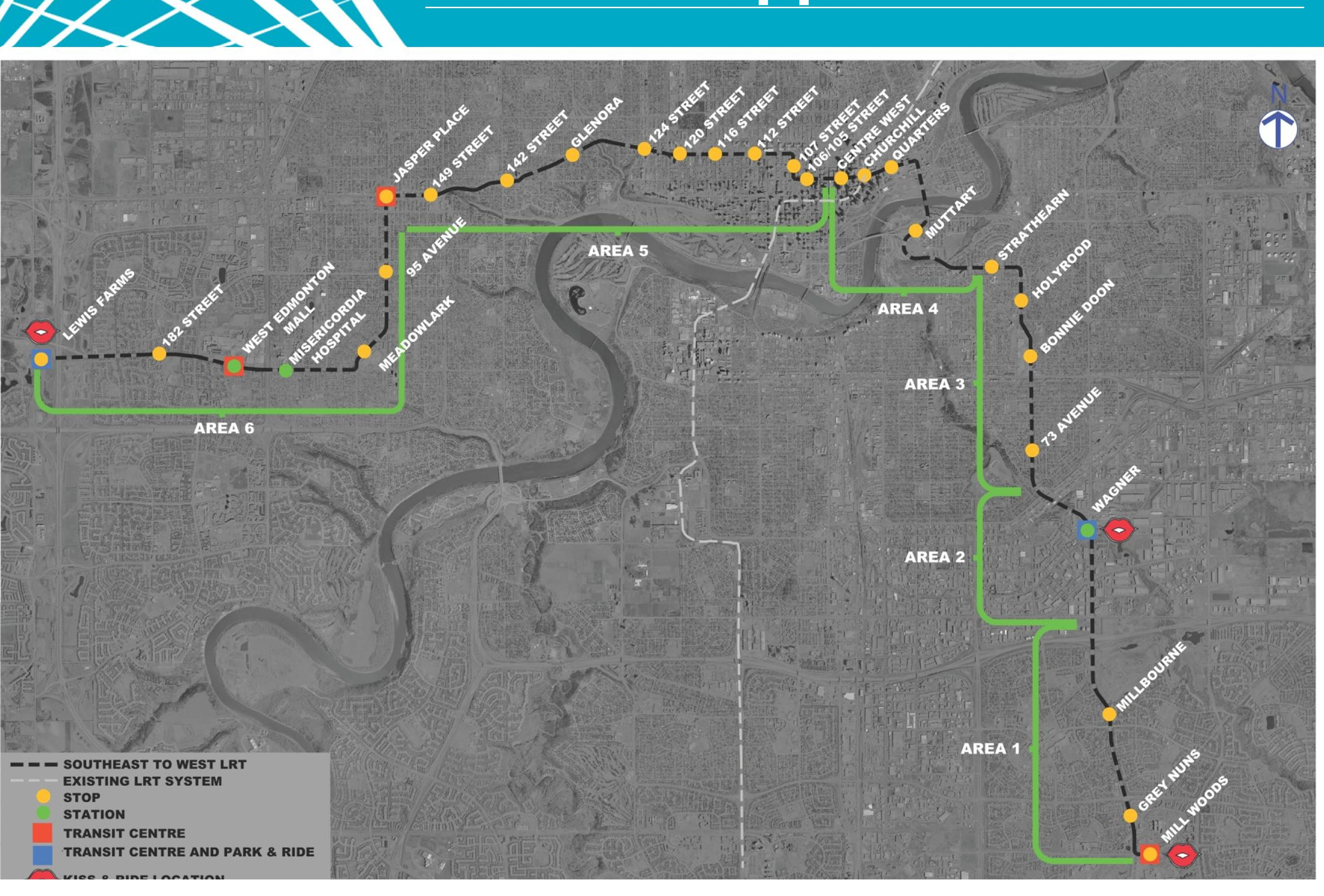
- 27 km route Mill Woods to Lewis Farms 3 stations and 25 stops Integrated with 5 transit centres • 2 Park and Ride sites (Wagner, Lewis Farms)
- - Kiss 'N' Ride drop-off sites
- Vertical connection to existing LRT at Churchill Station
- Low floor technology curb access, less infrastructure,
- "Edmonton" urban style
- Trains run on approximately 5 minute intervals
- Trains share traffic signals but not right-of-way

# SE to West IRI Facts



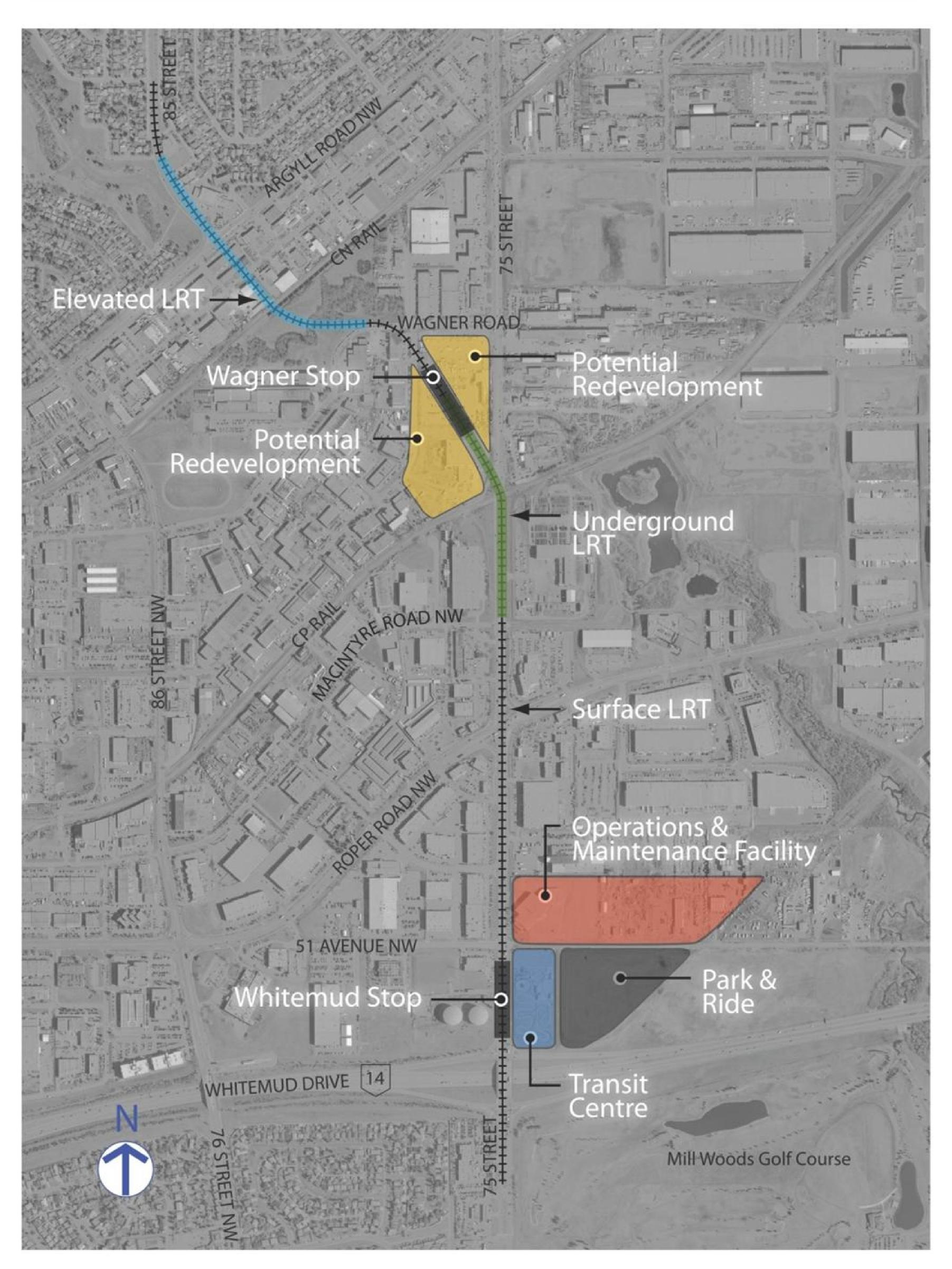




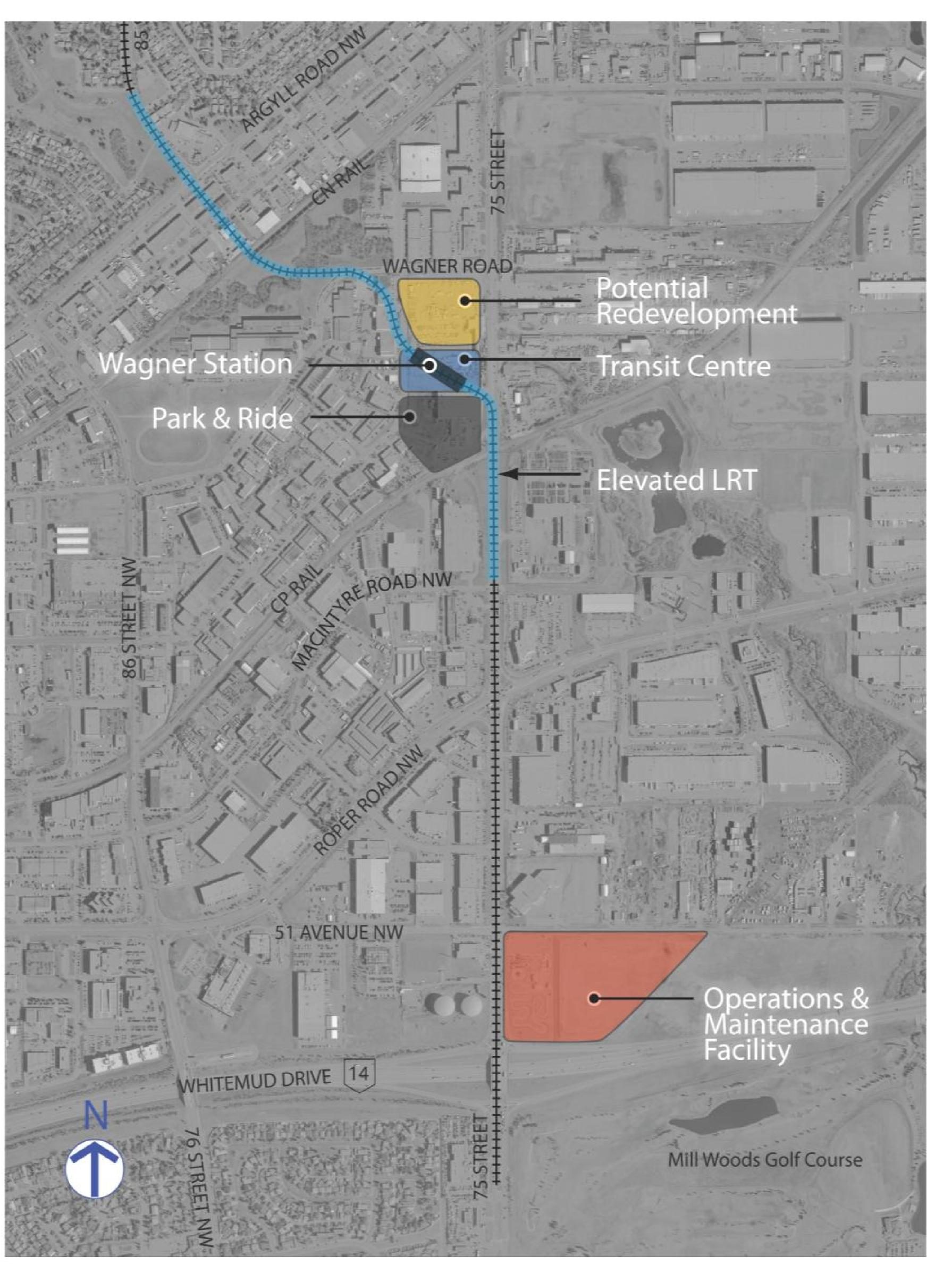


# **Approved Corridor**

# Original Concept Plan (2011)



# Approved Amendment to Concept Plan (July 2012)





# PRELIMINARY DESIGN OVERVIEW – AREAS 1 AND 2






### Stops/stations

- - Vehicle
  - Pedestrian
  - Bicycle
- Keep it green

 Integration into neighbourhood Good connections with bus network • Kiss 'N' Ride where possible • Bicycle parking at each stop/station • Infrastructure size based on ridership projections Community and business accesses are priority

# **Basic Principles**







 Locations • Impacts Travel time Property acquisition Additional Vehicle selection Track types

### Traction Power Sub Stations

- As per concept plan








## Gates, lights and bells Noise/vibration studies Budget and Timeline

# **Ongoing/Update (continued)**









# Mill Woods Stop







"Trees go with the name Mill Woods - big and small trees and lots of them."

"Simple, minimalist theme - contemporary."

Elements below reflect What We Heard from Stage 3

ELEMENTS SIMILAR TO THESE:



BENCHES wood seats and backs simple lines



GARBAGE BINS recycling simple lines







PAVING natural stone appearance

# Mill Woods Theme





COLUMN WRAPS simple lines wood appearance



RAILING simple lines





# Grey Nuns Stop









### "Statue of a nun."

"Colours could be used to designate locations – colour themes in each station."


"Sign of H to indicate hospital station."

Elements below reflect What We Heard from Stage 3

ELEMENTS SIMILAR TO THESE:




BENCHES wood seats and backs simple lines





### GARBAGE BINS

- covered
- simple lines
- wood



RETAINING WALLS rustic natural looking



# Grey Nuns Theme

PAVING natural slate like appearance







RAILING simple lines






# Millbourne Stop









### "Lots of trees – forest, park."

### Elements below reflect What We Heard from Stage 3

ELEMENTS SIMILAR TO THESE:



BENCHES wood seats and backs

simple lines





GARBAGE BINS recycling simple lines



RETAINING WALLS natural segmented



# Millbourne Theme







COLUMN WRAPS stone





RAILING simple lines









### Elements below reflect What We Heard from Stage 3

ELEMENTS SIMILAR TO THESE:







GARBAGE BINS



**RETAINING WALLS** 

PAVING

# Wagner Theme









**COLUMN WRAPS** 

RAILING





- Steel Structure
- Glass shelters

# Metal and wood canopy Unique concrete finishing



# Preferred Stop Canopy – Organic






# Access and Corridor








**Option 1 - Cable stayed bridge looking Northwest** 



**Option 3 - Variable box girder bridge looking Northwest** 



# North Saskatchewan River Bridge

**Option 2 - Extradosed bridge looking Northwest** 





# NEXT STEPS








## Incorporate any final comments into Preliminary Design Complete Preliminary Design Present recommended preliminary design to you – February 2013







# www.lrtprojects.ca





# OUESTIONS



