Southeast LRT Open House

www.edmonton.ca/LRTProjects

Welcome

Downtown to Argyll

September 14, 2010



Tonight's Meeting Purpose

- To present a DRAFT recommended alignment for the LRT within the approved corridor and obtain feedback
- To provide specific details on:
 - recommended alignment
 - station location and configurations
 - neighbourhood and pedestrian access



Proposed Agenda

- Welcome and Introductions
- Project Background
- Overall Southeast LRT Alignment
- Segment walkthrough of alignment, station, access and pedestrian recommendations
- Question and Answer



LRT Open House Schedule

www.edmonton.ca/LRTProjects

West LRT	
September 7, 2010	Lewis Estates to Stony Plain Road/ 156 Street
September 8, 2010	Meadowlark to Downtown

Southeast LRT	
September 14, 2010	Downtown to Argyll Road
September 15, 2010	Argyll Road to Mill Woods Town Centre



Southeast LRT Open House Downtown to Argyll

www.edmonton.ca/LRTProjects

Project Background



Council Approvals to Date

www.edmonton.ca/LRTProjects

- LRT Network Plan (June 2009)
- Southeast and West LRT Corridor

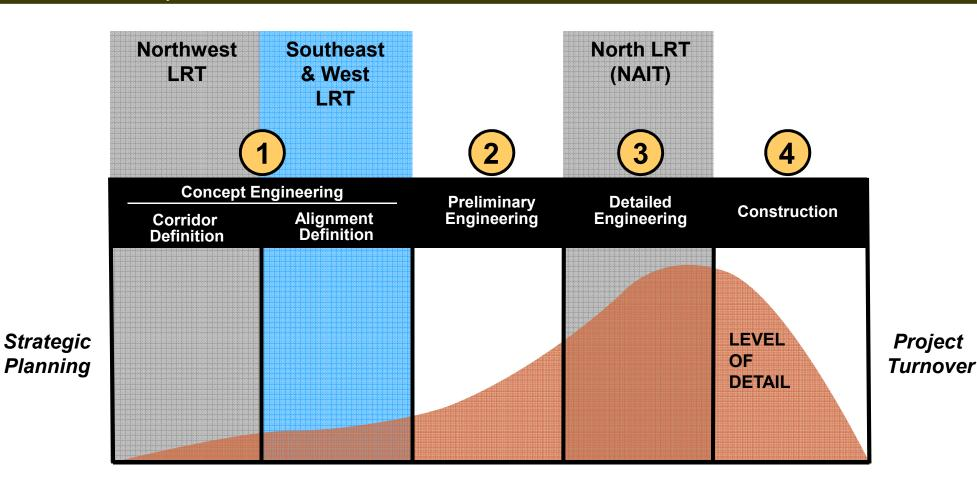
(December 2009)

 Downtown Corridor (June 2010)





LRT Development





Where we are in the process today

www.edmonton.ca/LRTProjects

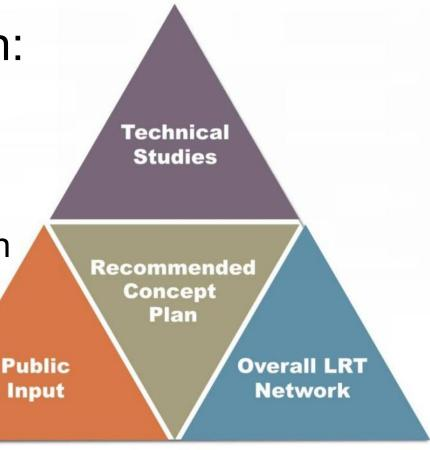
Presenting information on:

Alignment Recommendation

 Station Location and Configuration

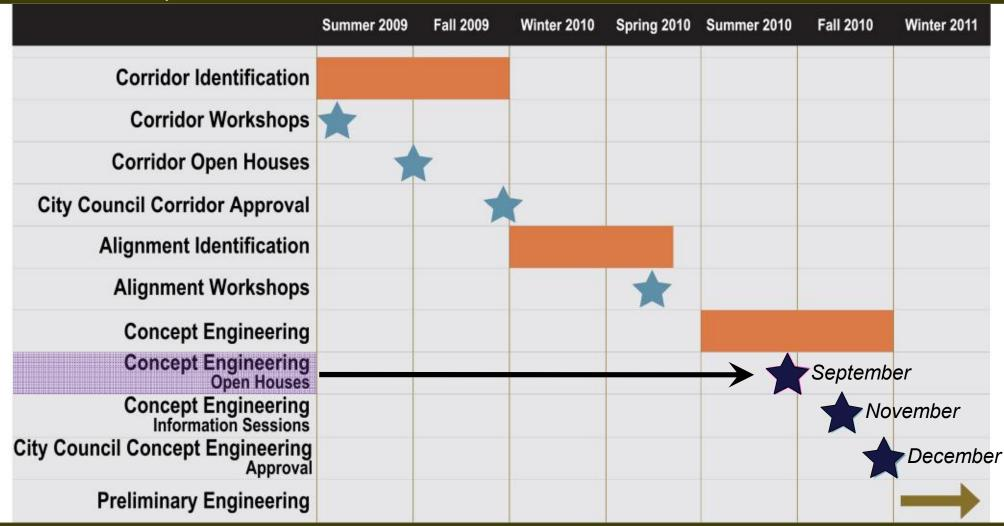
 Neighbourhood and Pedestrian Access

Parking Programs





Where We Are Going





LRT Network



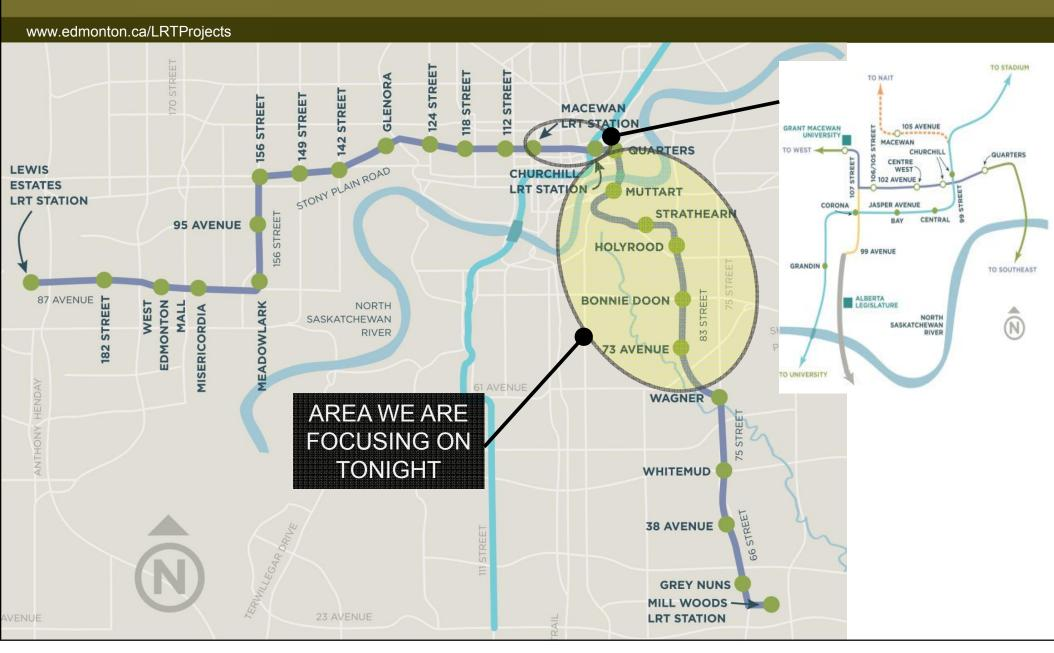
Urban Style LRT







Southeast and West LRT Corridors



Southeast LRT Open House Downtown to Argyll

www.edmonton.ca/LRTProjects

Public Involvement Process & Update



Public Involvement Process

www.edmonton.ca/LRTProjects

May/June 2010

- Process built on LRT corridor public involvement process
- 4 location specific workshops to get input on alignment options, station locations, and access management
- Additional meetings held with:
 - community leagues
 - major institutions
 - property owners
 - business owners

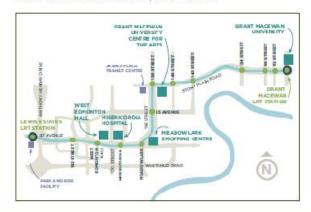


Public Meeting for Commercial and Business Owners

We're moving forward. Find out more.

Following a series of public workshops, the City of Edmonton is holding a special meeting to get input from commercial and business owners in the Stony Plain Road huriness district.

Wednesday, June 23, 2010 | 5:00 PM - 7:00 PM
West End Christian Reformed Church | 10015 - 149 Street





What We Heard

www.edmonton.ca/LRTProjects

Competing Themes:

ensure easy access into neighbourhoods



reduce travel lanes

station location



intersection operations

pedestrian access across the roadways



vehicle travel times

neighbourhood access



neighbourhood short-cutting

What We Heard – Next Steps

- Minimize construction costs
- Bus system integration ensure destinations off the LRT corridor are accessible by bus
- Concerned about noise and impact on residential life
- Emergency vehicle access
- Ensure snow removal can be managed
- Minimize potential for crime and risk to personal security
- Preserve or replace landscaping







Responding to Feedback

- When reviewing impacts for alignment, used philosophy to balance impact/benefit to communities on both sides of LRT corridor.
- Added signalized pedestrian crossings and intersections at key locations
- Recognizing multi-use trail and cyclist connections



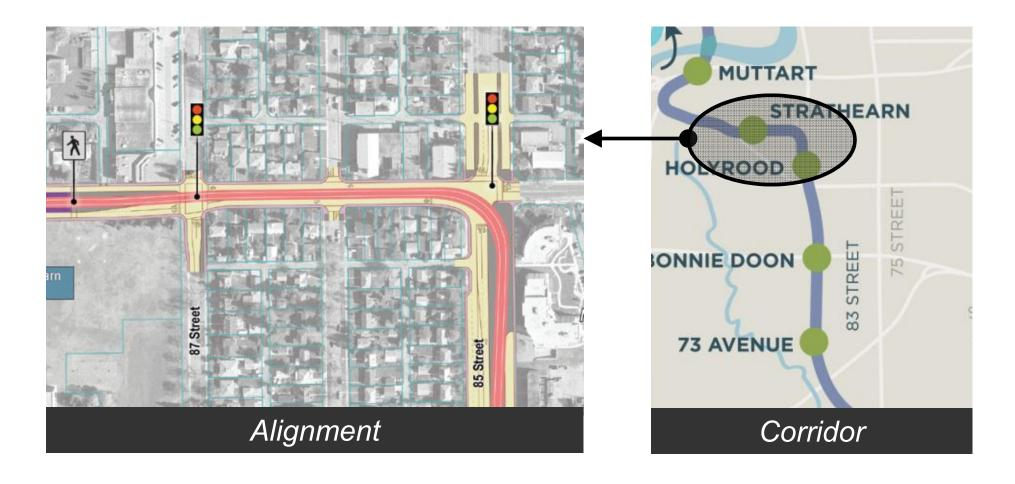
Southeast LRT Open House Downtown to Argyll

www.edmonton.ca/LRTProjects

Recommended Alignment



Alignment versus Corridor





Recommended Alignment Overview

www.edmonton.ca/LRTProjects **Strathearn Connors Road** - centre running QUARTERS - north running Holyrood MUTTART - side running w/ 2 lanes HOLYROOD **Bonnie Doon** - west running w/ 4 lanes BONNIE DOON SHERW **Avonmore / King** 73 AVENUE 75 Street **Edward Park** 61 AVENUE WAGNER - east running - centre running w/ 2 lanes Wagner Whitemud P & R WHITEMUD - Davies Road w/ tunnel - east running **38 AVENUE** 66 Street - east running **GREY NUNS** MILL WOODS LRT STATION 28 Avenue

Right-of-Way

- There are impacts
- Constrained Right-of-Way
- Minimize property requirements by
 - removing:
 - service roads
 - traffic lanes
 - on-street parking





Simple Stop Design

www.edmonton.ca/LRTProjects

Low floor vehicles and platforms provide:

- Simple infrastructure
- Best fits into surrounding areas
- Improved neighbourhood connections







Station Configurations

www.edmonton.ca/LRTProjects

Stations located to:

Balance access requirements

Minimize property acquisition

 Provide consistency across the system

Serve activity centres





Neighbourhood and Business Access

www.edmonton.ca/LRTProjects

Basic Principles:

- Turns across LRT tracks will be at signalized intersections
- Traffic signals will be located on major roads to balance access needs and train movement
- Access will be maintained using the supporting street and circulation system





Pedestrian Access





- Pedestrian movements provided at certain locations to maintain existing connectivity where feasible
- Pedestrian only crossings could have various methods of warning and control













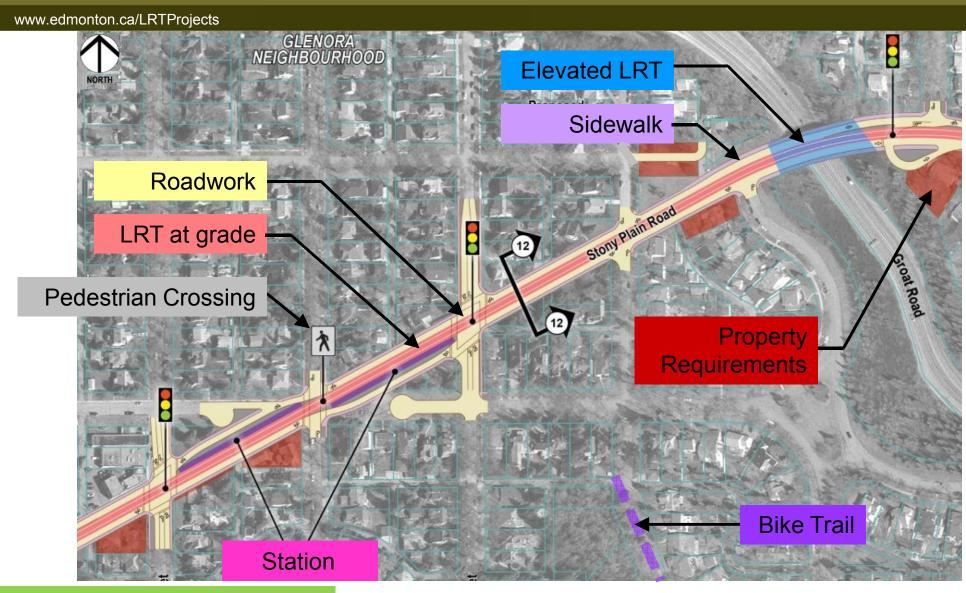
Southeast LRT Open House Downtown to Argyll

www.edmonton.ca/LRTProjects

Segment Walkthrough

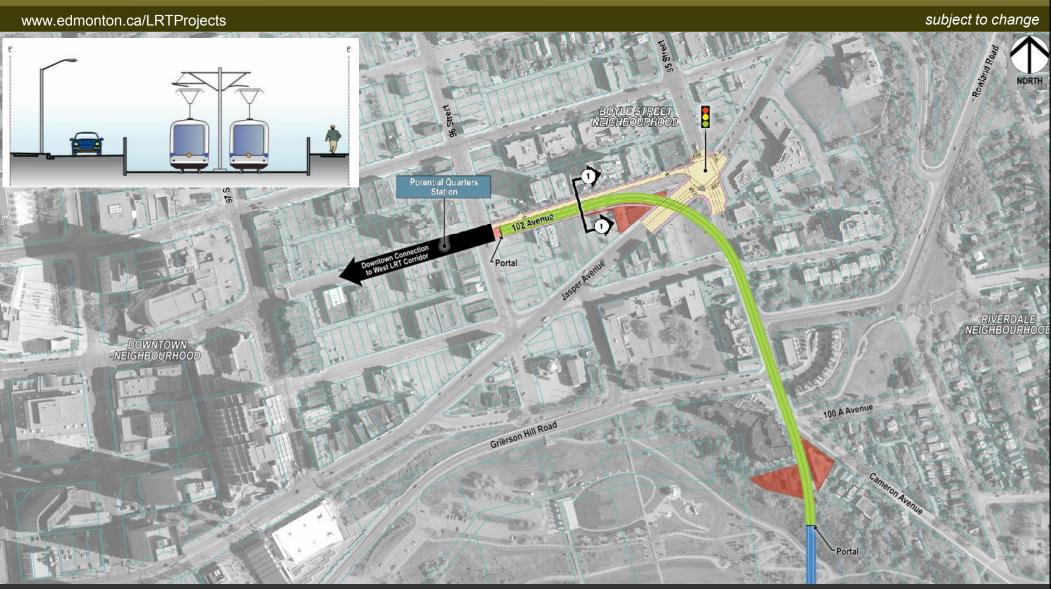


Legend / Key

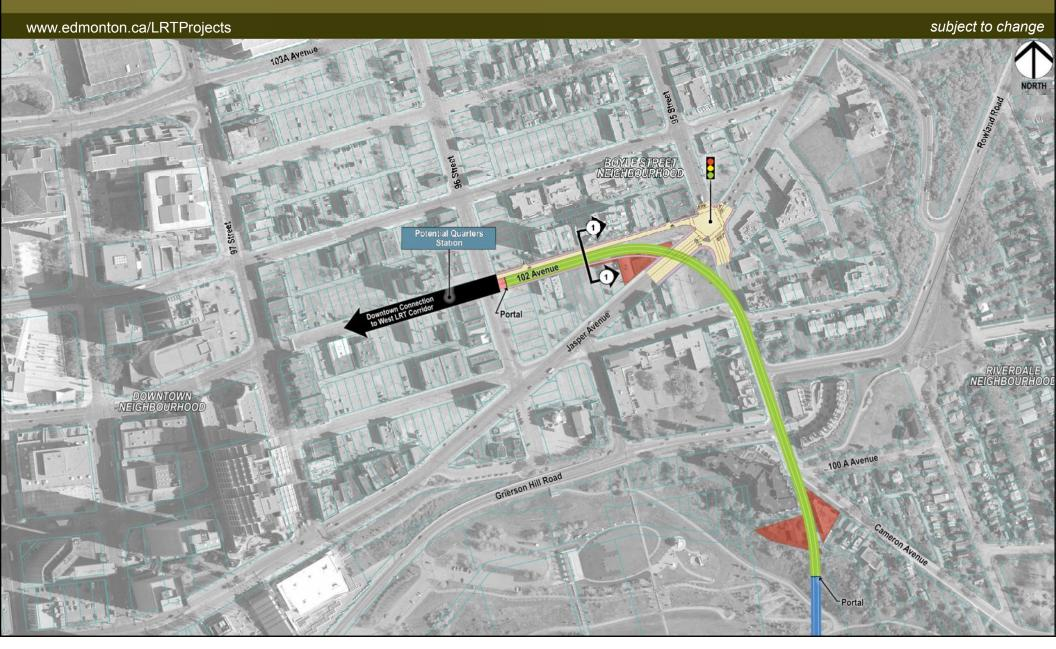


LRT Below Grade (not shown)

Alignment / Stations – Quarters




Access – Quarters



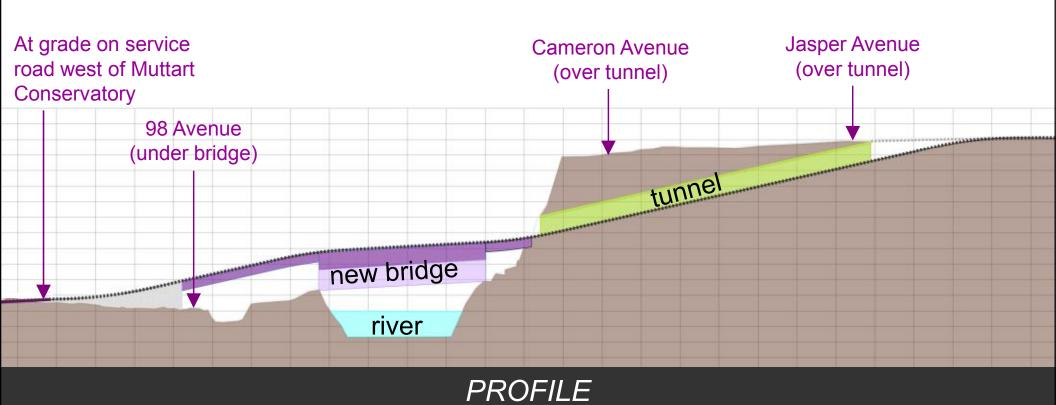
Alignment / Stations - North Saskatchewan River



Pedestrian and LRT River Crossing Examples

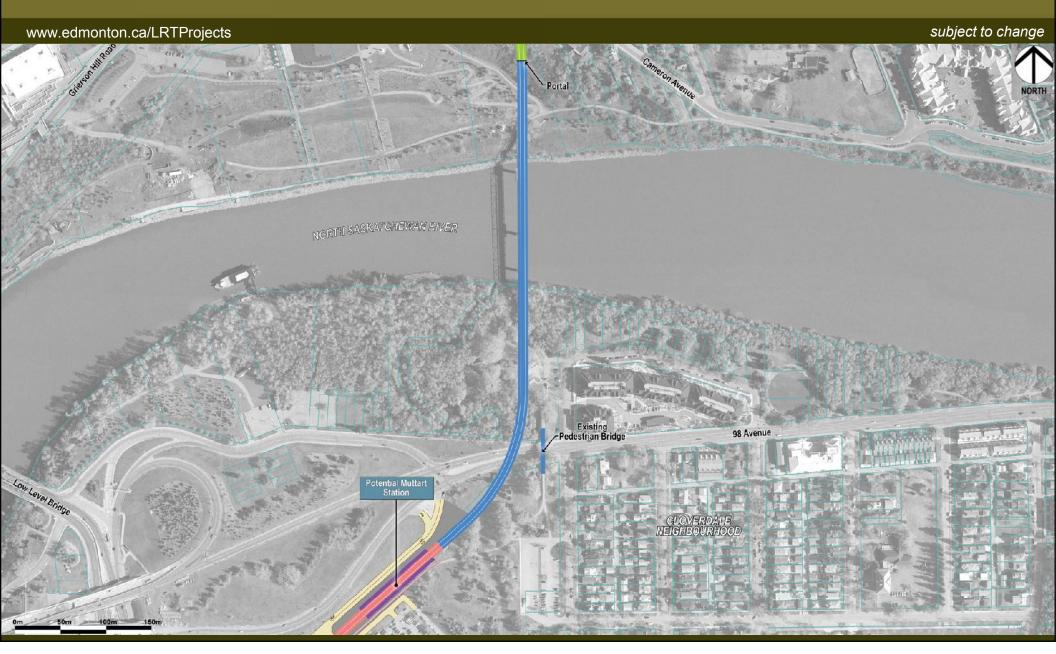


North Saskatchewan River Profile

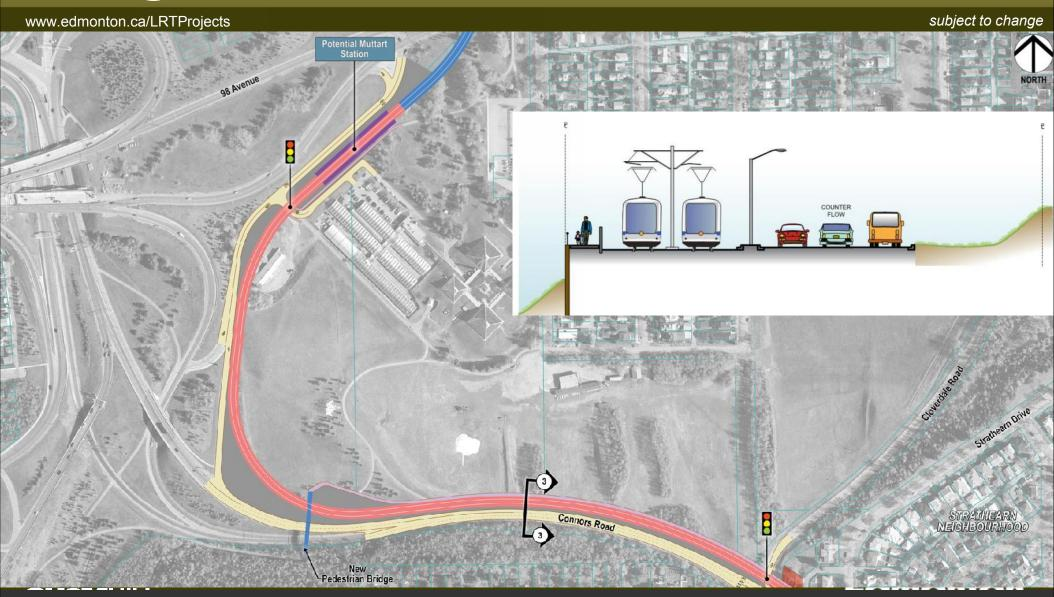




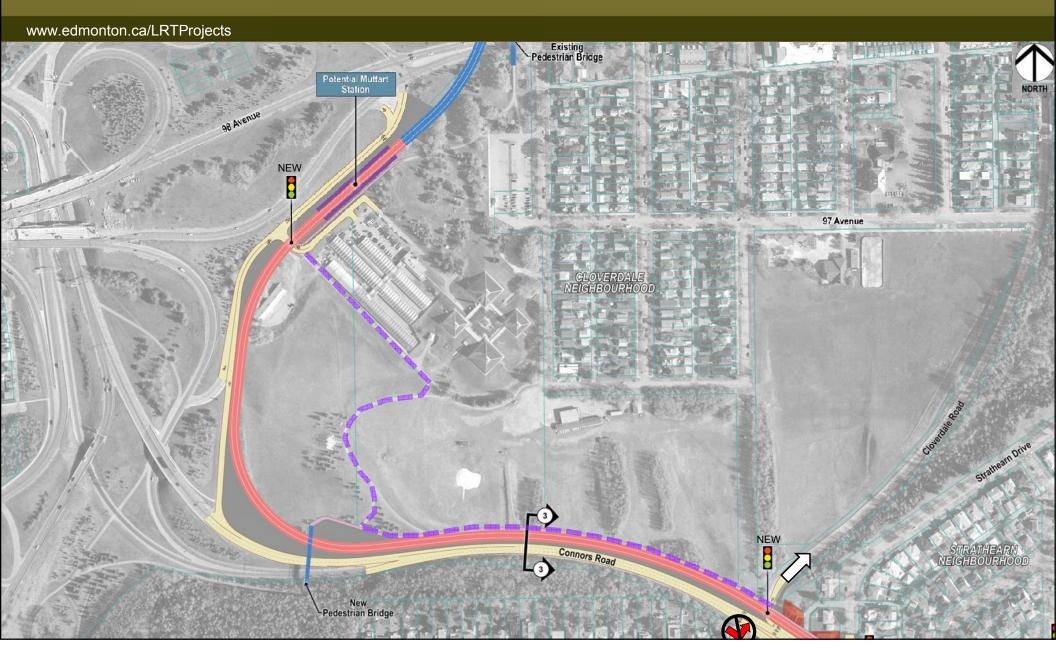
Access - North Saskatchewan River



Alignment / Stations – Cloverdale



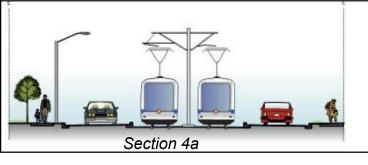
Access - Cloverdale

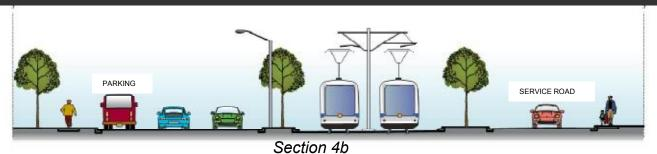


Alignment / Stations - Strathearn



Centre Running LRT





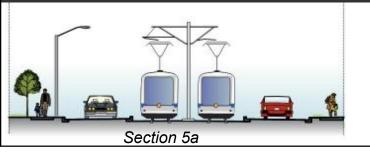
Access - Strathearn



Alignment / Stations – Holyrood

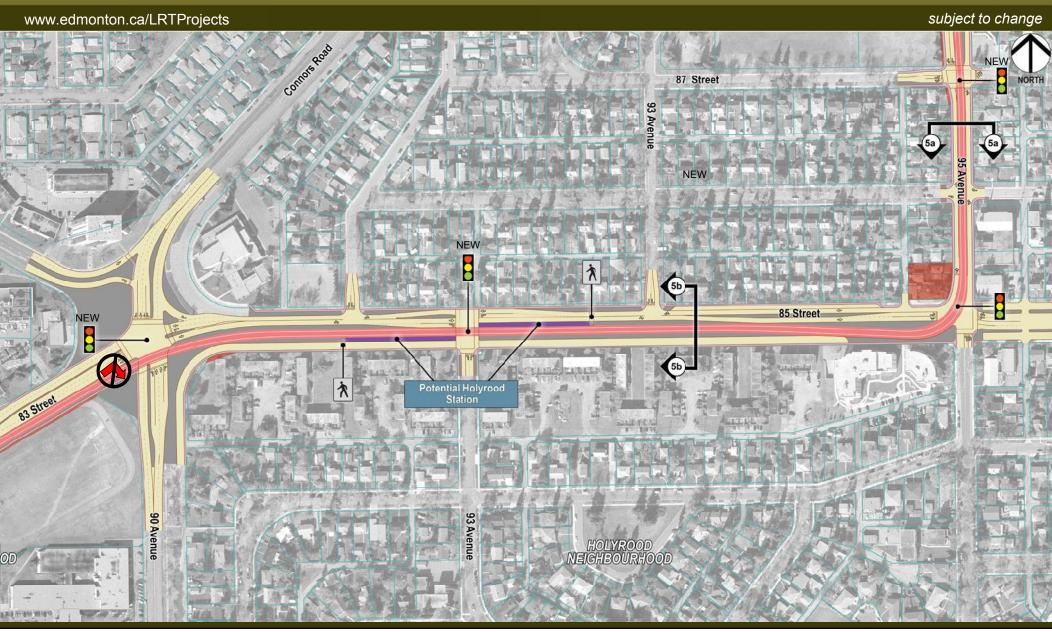


East Running LRT

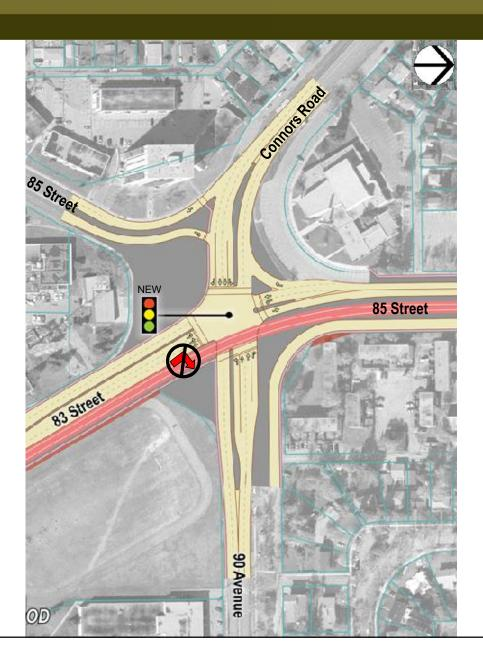




Access - Holyrood



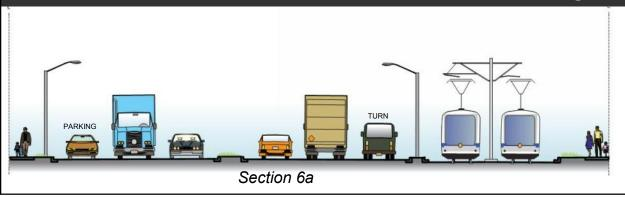
Access – Bonnie Doon Traffic Circle

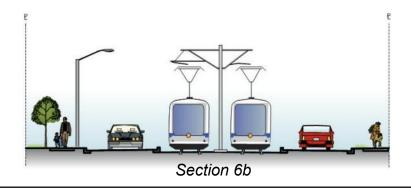


Alignment / Stations – Bonnie Doon

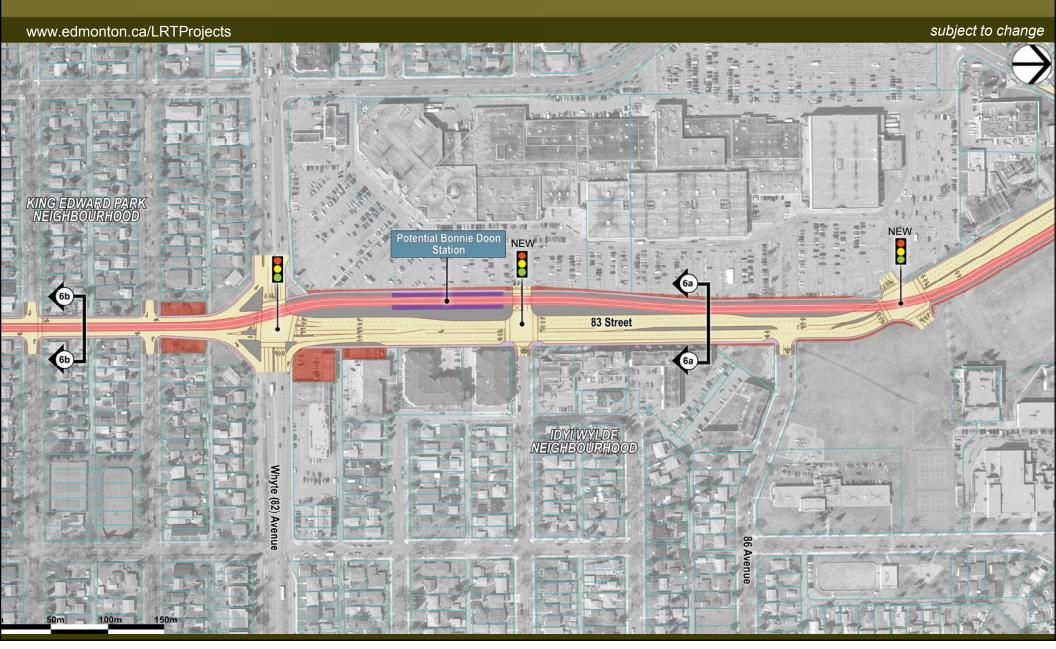


West Running LRT





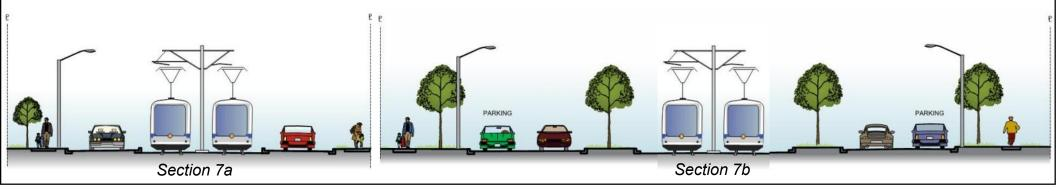
Access – Bonnie Doon



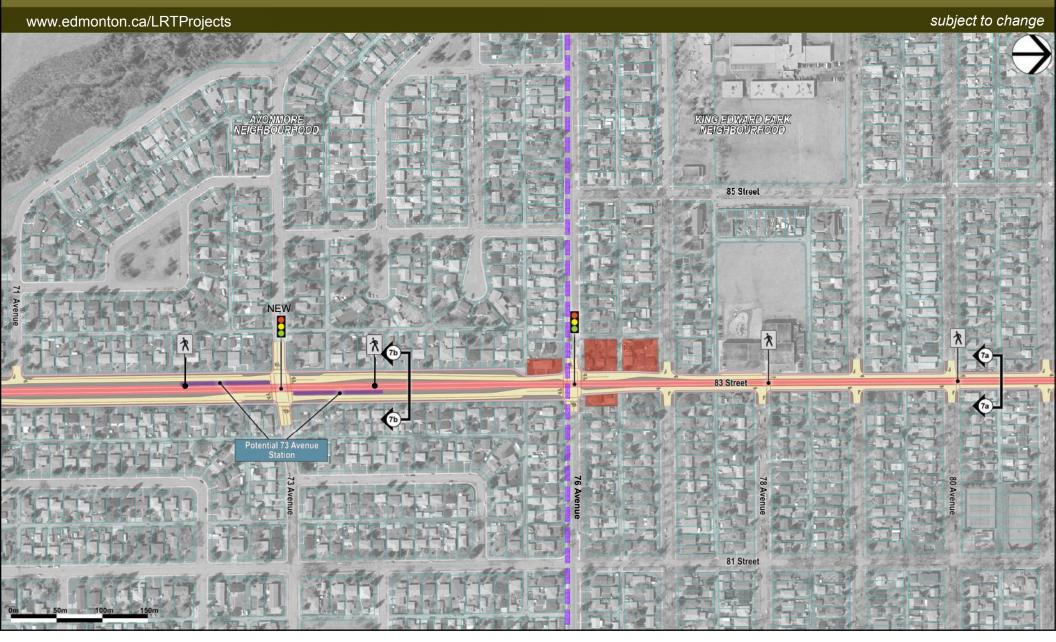
Alignment / Stations – Avonmore / King Edward Park



Centre Running LRT



Access – Avonmore / King Edward Park



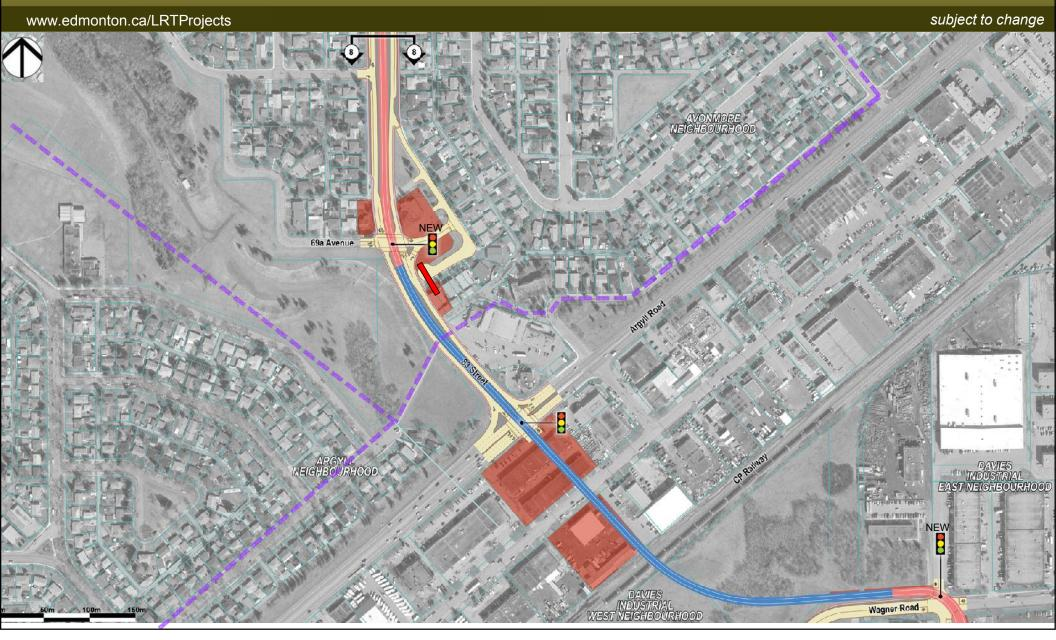
Alignment / Stations – Argyll



Elevated LRT



Access - Argyll




Southeast LRT Open House Downtown to Argyll

www.edmonton.ca/LRTProjects

Next Steps

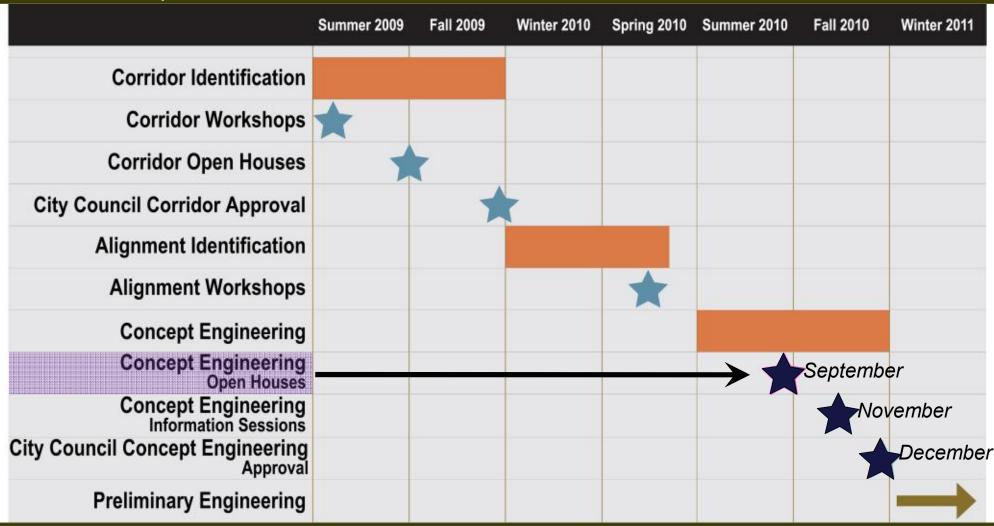


Overall Process





Next Steps





Other Items



- Available parking programs
 - Commercial
 (Bylaw 5590 signs, Private Parking Agency Enforcement)
 - Residential
 (Residential Parking Programs, localized parking restrictions)
 - Additional engineering and study is required
- Noise study (on going)
- Safety/Security (preliminary engineering)
- Traffic circulation within neighbourhoods (on going)



Ongoing Considerations



- Funding
- Traffic accommodation during construction
- Geotechnical / Environmental / Utilities
- Community/business impacts



Southeast LRT Open House Downtown to Argyll

www.edmonton.ca/LRTProjects

Question and Answer



Question and Answer Session "Ground Rules"

- 2 minutes for each participant to ask a question or make a comment
- One follow-up question (1 minute)
- Will recognize 3 people for each round of questions; persons with microphones will go to those participants to ask their questions
- 3 rounds of questions
- Additional questions from same person not recognized until no new participants are wanting to ask questions
- Questions and responses will be recorded; please use microphones



Conclusion

www.edmonton.ca/LRTProjects

- Fill out Questionnaires
- Presentation available on website:

www.edmonton.ca/LRTProjects



Home > Transportation > Edmonton Transit System (ETS) > LRT (Light Rail Transit) > Future LRT >

Transportation Transportation Services Cycling and Walking Edmonton Transit System (ETS) About ETS Bikes on ETS Customer Services DATS & Accessibility ETS Jobs & Careers ETS News Fares LRT (Light Rail Transit) Future LRT

LRT Planning & Design

Downtown LRT Connector

North LRT to NAIT

Future LRT

What's New

West LRT

Complete the West LRT Online Survey

The City is presenting a potential LRT alignment, station locations, and an access plan for review and feedback from the public. These presentations are available from both Open Houses following each meeting.

DATE AND COMMUNITY	LOCATION	TIME
Tuesday, September 7 Lewis Estates to 156 St/Stony Plain Road	Fantasyland Hotel, Ballroom West Edmonton Mall 17700 - 87 Avenue	4-9:30pm
Wednesday, September 8 Meadowlark to Grant MacEwan University		



Transit Oriented Development

Documents
ansion Benefits izens Say About
Links

Southeast LRT Open House Downtown to Argyll

www.edmonton.ca/LRTProjects

Thank you!

