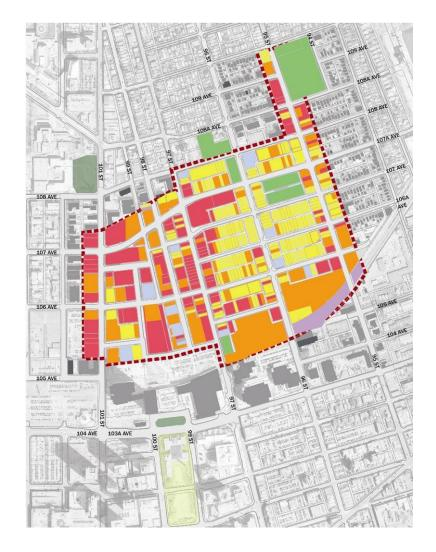
## 1960's





# **Existing Land-Use**



### Legend:

Residential

Institutional

Commercial

Industrial and Utilities

Transportation

Recreation and Open Space

Vacant

(Undeveloped/Undefined)



# **Existing Ownership**



### Legend:

Province of Alberta

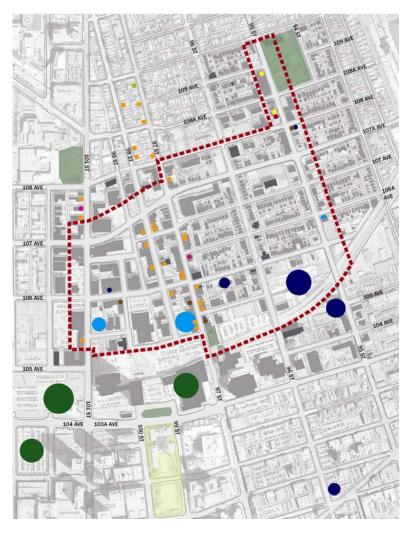
City of Edmonton

Private

Government of Canada



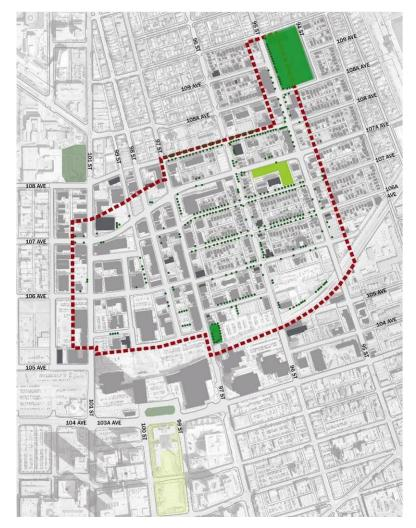
## **Development Activities**



- Façade Improvements Design Stage
- Façade Improvements Construction Stage
- Façade Improvements Completed
- Façade Improvements Reimbursement
- Façade Improvements Withdrawn
- Development Incentive Plan Approved
- Land Development Application On Hold
- Development Permit Issued
- Rezoned No Development Permit to Date



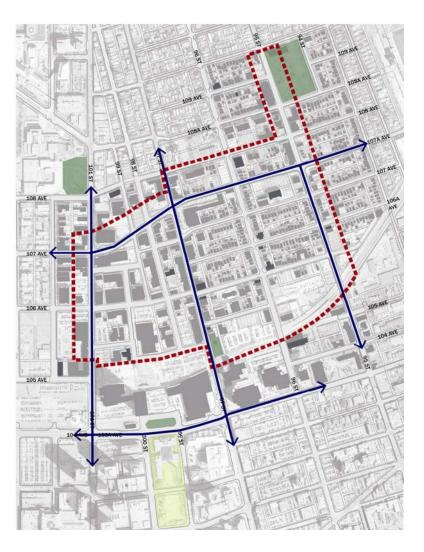
# **Green Space**



### Legend:

Park Space
School Yard Green Space
Trees

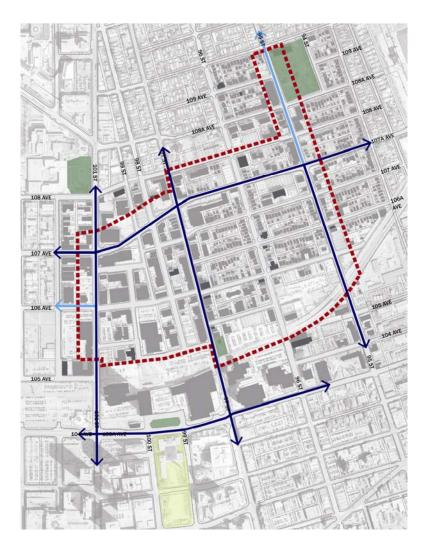




### Legend:

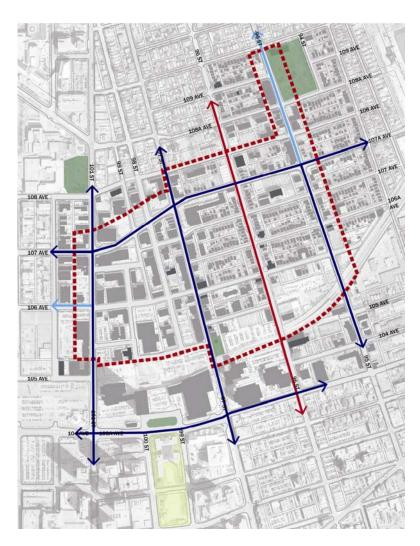
→ Arterial Roads & 24 Hour Truck Route





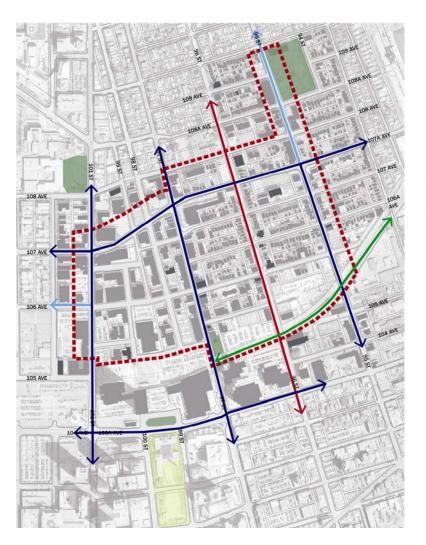
- → Arterial Roads & 24 Hour Truck Route
- → Arterial Roads (Not Truck Route)





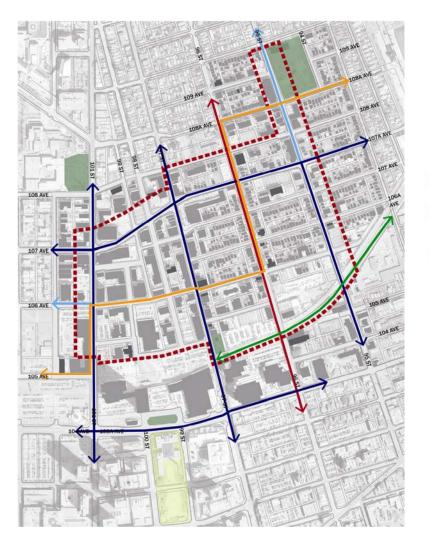
- → Arterial Roads & 24 Hour Truck Route
- Arterial Roads (Not Truck Route)
- Collector Roads





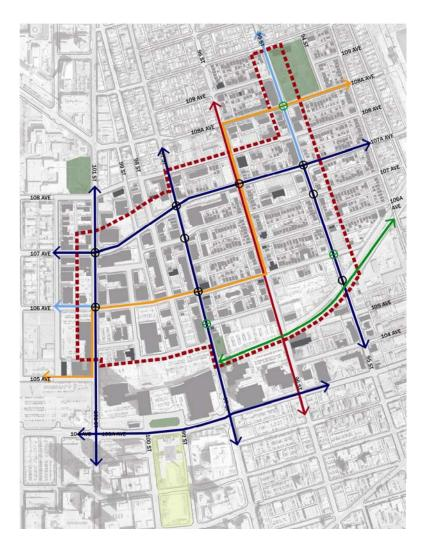
- → Arterial Roads & 24 Hour Truck Route
- Arterial Roads (Not Truck Route)
- → Collector Roads
- → Shared Use Pathway





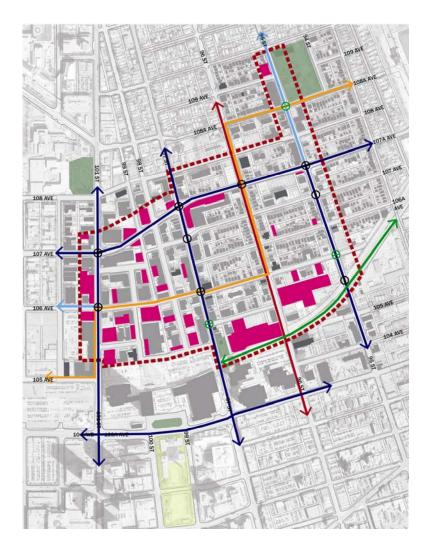
- → Arterial Roads & 24 Hour Truck Route
- Arterial Roads (Not Truck Route)
- Collector Roads
- → Shared Use Pathway
- → Signed On Road Bike Route





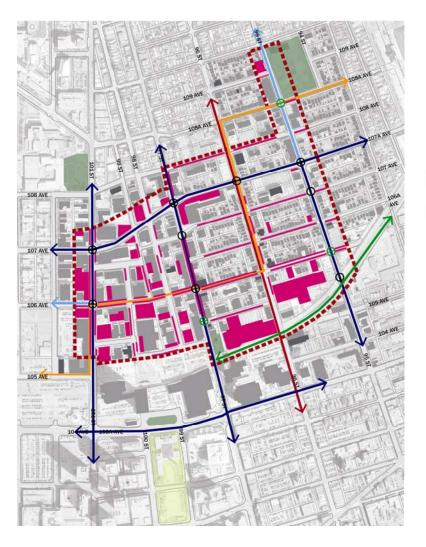
- → Arterial Roads & 24 Hour Truck Route
- → Arterial Roads (Not Truck Route)
- Collector Roads
- → Shared Use Pathway
- → Signed On Road Bike Route
- ⊕ 4-Way Signaled Intersection
- ① 2-Way Signaled Intersection
- **⊖** Signaled Crosswalk Intersection





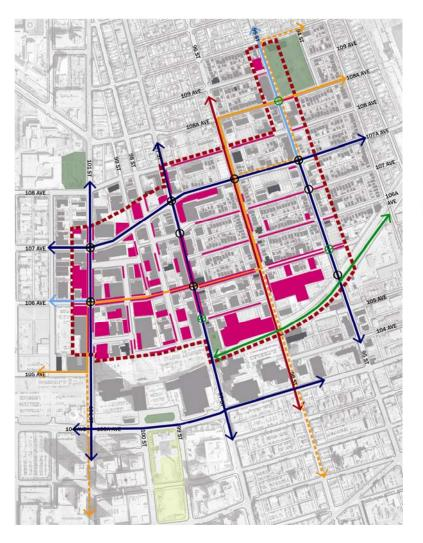
- → Arterial Roads & 24 Hour Truck Route
- → Arterial Roads (Not Truck Route)
- Collector Roads
- → Shared Use Pathway
- → Signed On Road Bike Route
- ⊕ 4-Way Signaled Intersection
- ① 2-Way Signaled Intersection
- **⊖** Signaled Crosswalk Intersection
- Surface Parking Lot





- → Arterial Roads & 24 Hour Truck Route
- → Arterial Roads (Not Truck Route)
- Collector Roads
- → Shared Use Pathway
- → Signed On Road Bike Route
- ⊕ 4-Way Signaled Intersection
- ① 2-Way Signaled Intersection
- **⊖** Signaled Crosswalk Intersection
- Surface Parking Lot
- On-Street Parking

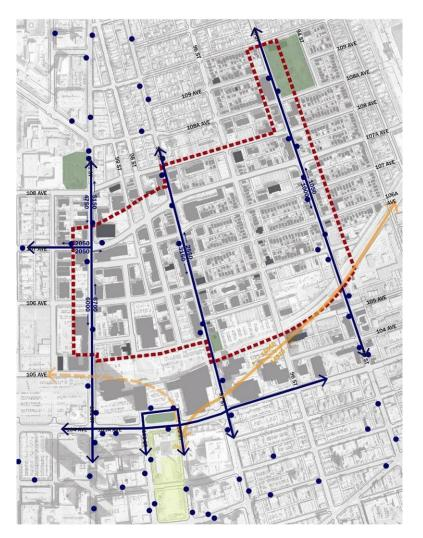




- → Arterial Roads & 24 Hour Truck Route
- → Arterial Roads (Not Truck Route)
- → Collector Roads
- → Shared Use Pathway
- → Signed On Road Bike Route
- ⊕ 4-Way Signaled Intersection
- ① 2-Way Signaled Intersection
- **⊖** Signaled Crosswalk Intersection
- Surface Parking Lot
- On-Street Parking
- ---> Potential Bike Route Extensions



# **Existing Public Transit**

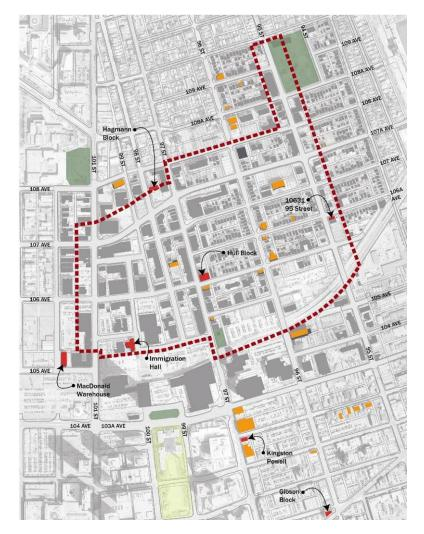


### Legend:

Existing Bus Service
Bus Stop
LRT Service
Future LRT Service



# **Heritage Resources**



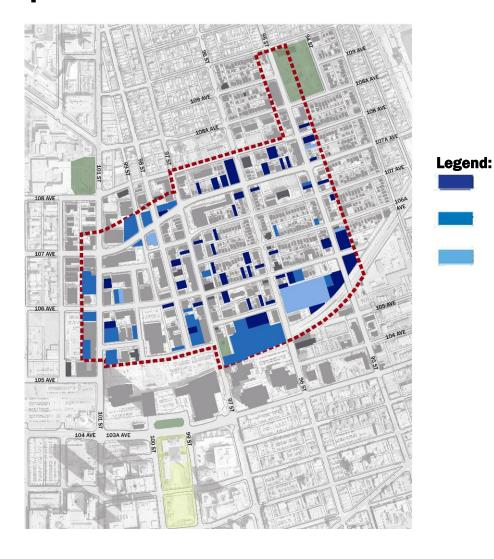
### Legend:

Designated Provincial or Municipal Heritage Resource

On the Inventory of Historic Resources



# **Potential Development Sites**



<sup>\*\*</sup> For illustration purposes only

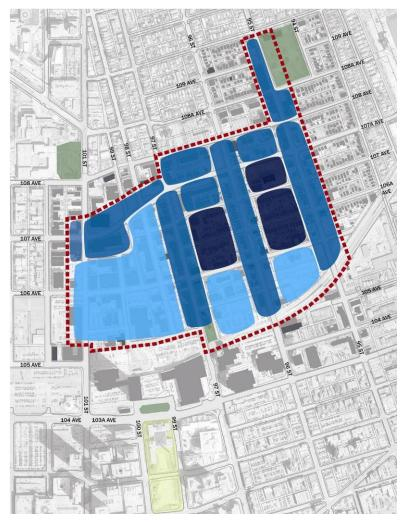
Vacant Lots – Potential Development Sites Parking Lots – Potential Development Sites

**Industrial Land - Potential** 

**Development Sites** 



## **Area of Potential Redevelopment**



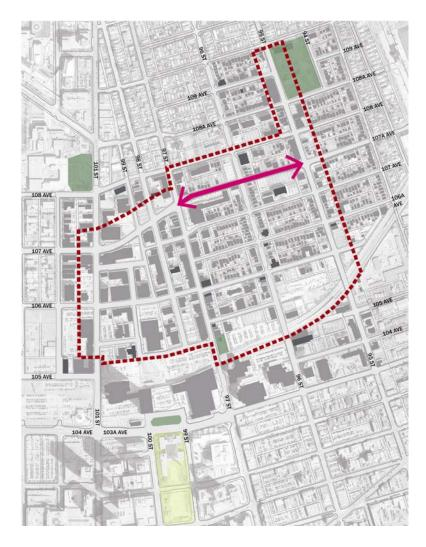
### Legend:

No Change Desired

Moderate Change Desired

High Potential Change





### Legend:

 $\rightarrow$ 

107A Ave
Potential Upgraded Connection
as Recommended by 1994 ARP
& 2010 Revitalization Strategy



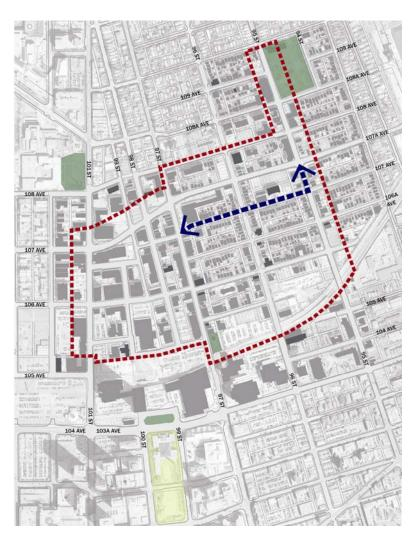


### Legend:



Option 2 – Southern Connector



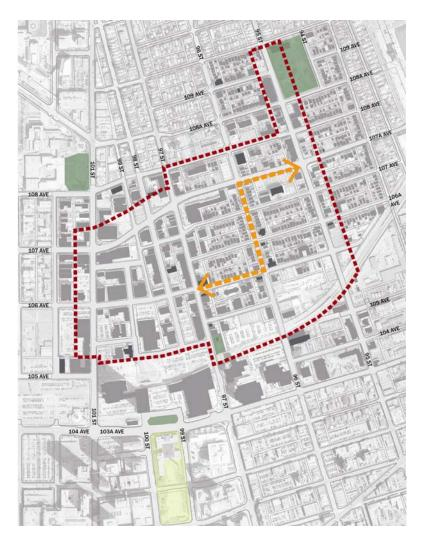


#### Legend:



Option 3 – 107 Ave Connector





### Legend:



Option 4 – 107A Ave, 96 Street, 106 Ave Connector