

Welcome Information Session April 28, 2011

Edmonton

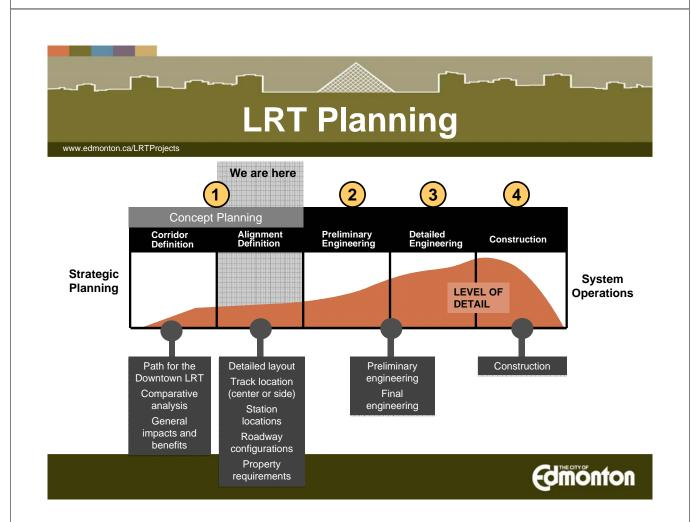
Meeting Purpose

- Our Team's commitment to you:
 - To provide you with information about the LRT planning process
 - Explain the Recommended Concept Plan for presentation to City Council
 - Answer questions and clarify information, so you are as informed as possible
 - Receive & summarize your feedback to inform City Council



- Meeting purpose
- LRT planning
- Edmonton LRT network
- Stakeholder & public involvement process & update
- Recommended concept plans
- Next steps
- Comments & questions







Edmonton LRT Network



Edmonton's Planning Hierarchy www.edmonton.ca/LRTProjects

- The Way Ahead (Strategic Plan) City Vision
- The Way We Grow (Municipal Development Plan)
- The Way We Move (Transportation Master Plan)
- Transit-Oriented Development (TOD) Guidelines
- Capital City Downtown Plan





Public Transportation - Strategic Objective 5.1

www.edmonton.ca/LRTProjects

"The City will pursue expansion of the LRT to all sectors of the city with a goal to increase transit ridership and transit mode split, and spur the development of compact, urban communities."

- Transportation Master Plan





Capital City Downtown Plan









- Integrates new and emerging City policy
- Guides development of the downtown
 - Vibrant
 - Attractive
 - Higher-density
 - Mixed-use
 - Walkable
- Supports the integration of at-grade LRT as a catalyst for mixed-used



Transit-Oriented Development (TOD) Guidelines

www.edmonton.ca/LRTProjects

 Outlines land use and community investment recommendations near LRT nodes and along major bus corridors.







Edmonton

Urban-Style Low-Floor LRT









- Operates on the surface
- Electrically powered from overhead lines.
- Low-floor vehicles
- Low-level platforms
- Integrated LRT stops in the Downtown streetscape
- Integrated facilities for pedestrians & bikes
- Urban design, redevelopment opportunities
- Encourage higher density & mixed use



Urban-Style Low-Floor LRT

www.edmonton.ca/LRTProjects











Edmonton

Urban-Style Low-Floor LRT

www.edmonton.ca/LRTProjects



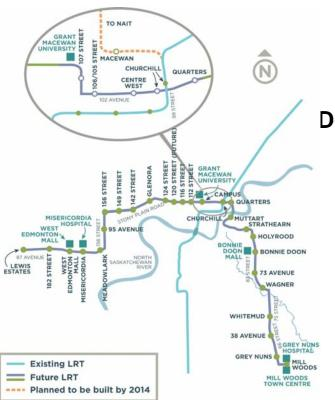








Edmonton



West LRT Downtown Connection Southeast LRT





Public Involvement



Public Outreach to Date

DOWNTOWN LRT CONCEPT PLAN REFINEMENT **DOWNTOWN CONCEPT** FEEDBACK ON NON-**OPTIONS OF CONCEPT** LRT CORRIDOR **DRAFT STATUTORY** CONCEPT PLAN PUBLIC **REVIEWED PLAN** APPROVED Sept.-Oct. 2010 **HEARING** Jan.-Apr. 2011 Nov. 2, 2010 Jun. 21, 2010 Dec.8, 2010 **OPEN HOUSE INFO SESSION**

Edmonton



- LRT is a benefit Downtown should be a focal point
- Competing theme:

www.edmonton.ca/LRTProjects

- Desire for transit and pedestrian focused environment vs preserving vehicle access
- Safety and security enhance at LRT stops and in adjacent areas
- LRT stop locations balance interests
- Concerns with portal location in the Quarters
- Access & circulation concerns
- Architectural features

Address public concerns with design process...





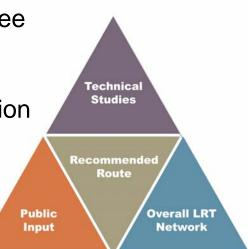


Evaluation & Corridor Details

 Critical components - three components impacted decisions about the Downtown LRT Connection

The overall LRT NetworkPlan

- Technical Analysis
- Public Input







Recommended Concept Plan



Benefits & Trade Offs

www.edmonton.ca/LRTProjects

- Benefits and impacts exist
- Potential positive transportation and land use effects:
 - Creating improved mobility options
 - Encouraging density and redevelopment
 - Creating active streets
 - Supporting pedestrian/bike connections and network
 - Implementing the vision of Capital City Downtown Plan





Edmonton

Benefits & Trade Offs

- Minimize property acquisition by utilizing:
 - Traffic lanes
 - On-street parking
- Constrained Rights-of-Way
- Transportation hierarchy:
 - Transit
 - Pedestrian
 - Cycle
 - Auto/freight







Changes Since Nov. 2010

www.edmonton.ca/LRTProjects

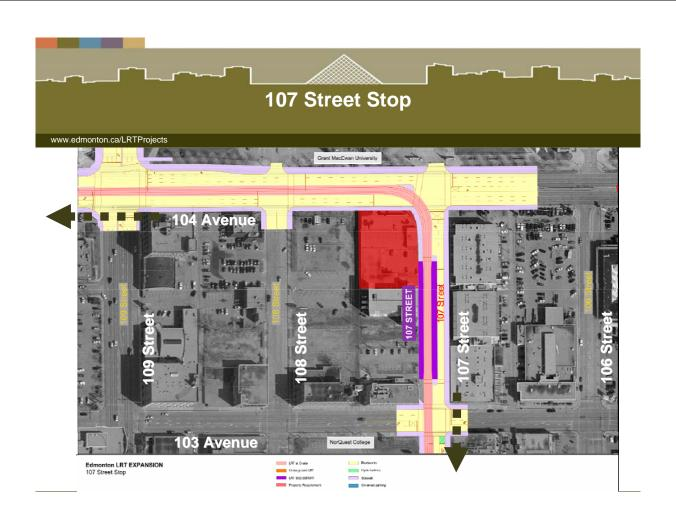
- Campus Stop has been moved to 107 Street (between 104 & 103 Avenue) & is now referred to as the 107 St. Stop
- LRT vehicle parking lane provided on 107 Street (between 102 & Jasper Avenue)
- Dedicated two way cycle lane provided on 102 Avenue (between 107 & 99 Street)
- Continuous eastbound traffic lane provided on 102 Avenue (between 107 & 95 Street)
- On street parking provided on 102 Avenue
- Parking loading provided between 96 & 95 Street
- Pedestrian crossing provided west of 95 Street on 102 Avenue





Recommended Concept Plan Walk Through

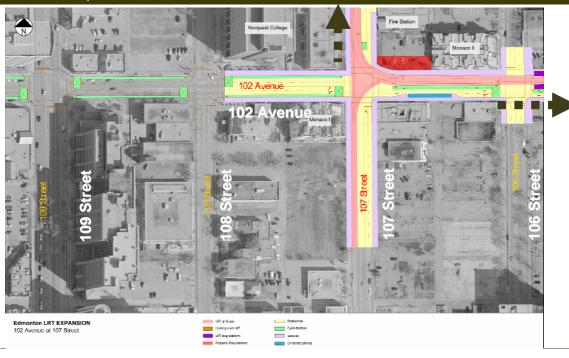






107/106 Street

www.edmonton.ca/LRTProjects

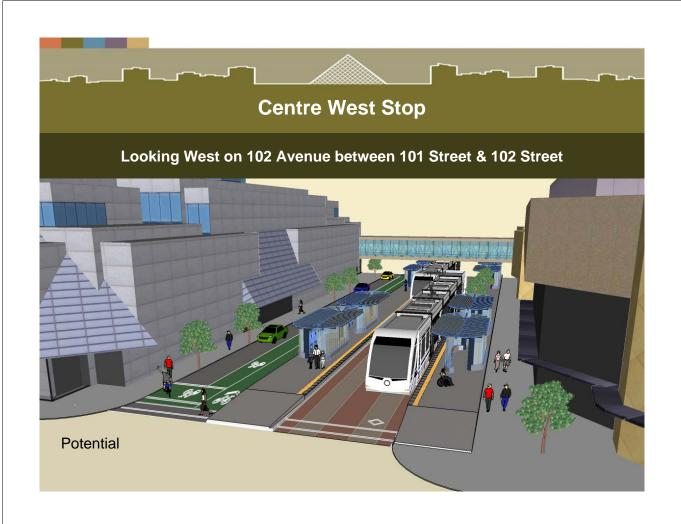


105/106 Street Stop









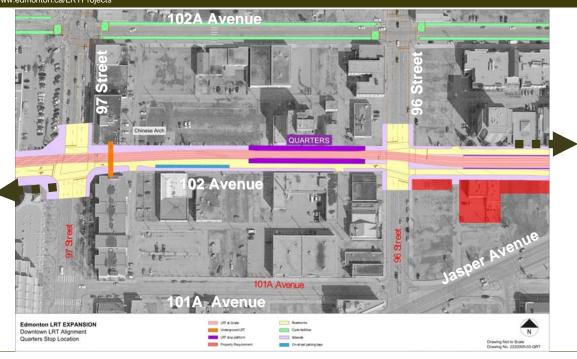








www.edmonton.ca/LRTProjects



Connection to Southeast LRT



Sample Portal Pictures

www.edmonton.ca/LRTProjects

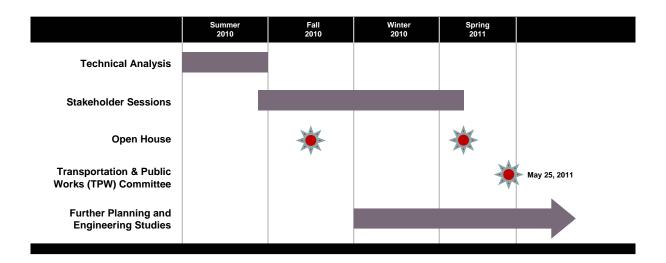








Next Steps







Question & Answer Session

Edmonton

"Ground Rules" www.edmonton.ca/LRTProjects

- 2 minutes for each participant to ask a question or make a comment. One follow-up question (1 minute)
- Will recognize 3 people for each round of questions; persons with microphones will go to those participants to ask their questions
- 3 rounds of questions
- Additional questions from same person not recognized until no new participants are wanting to ask questions
- Questions and responses will be recorded; please use microphones





THANK YOU

