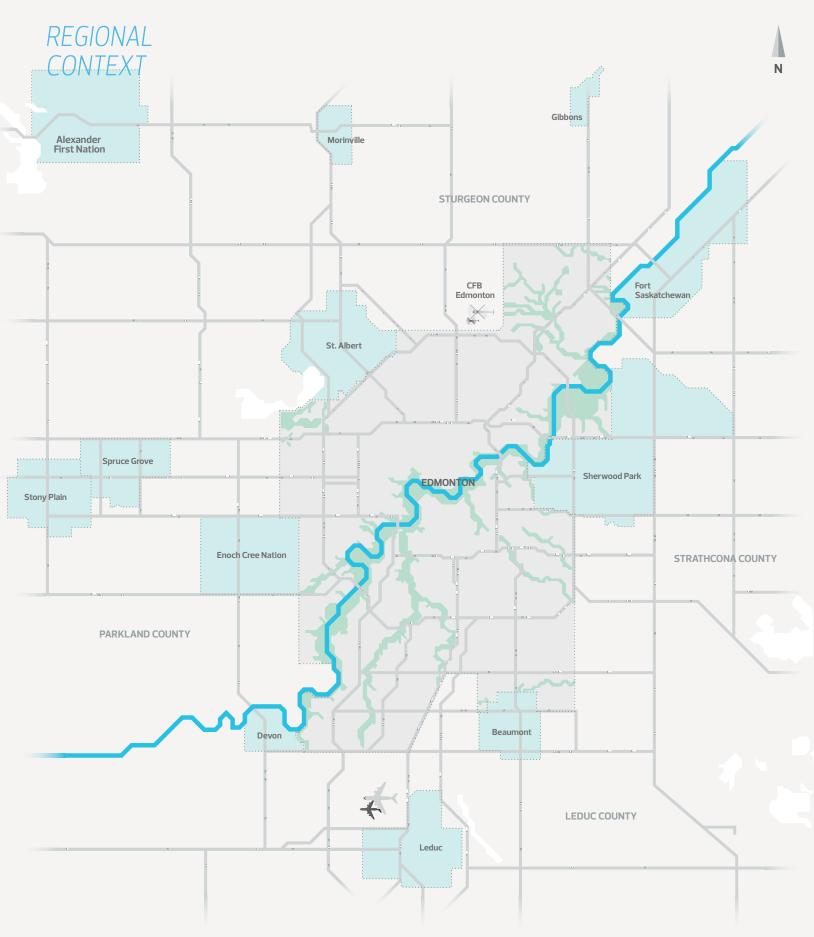
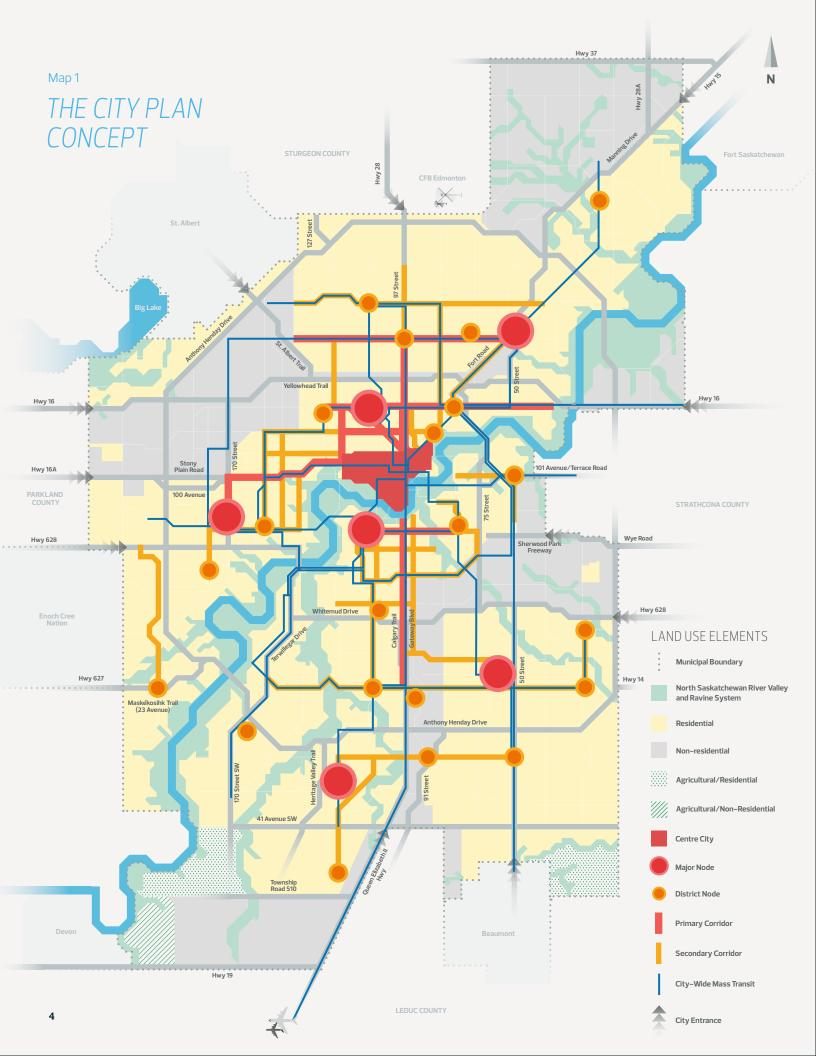


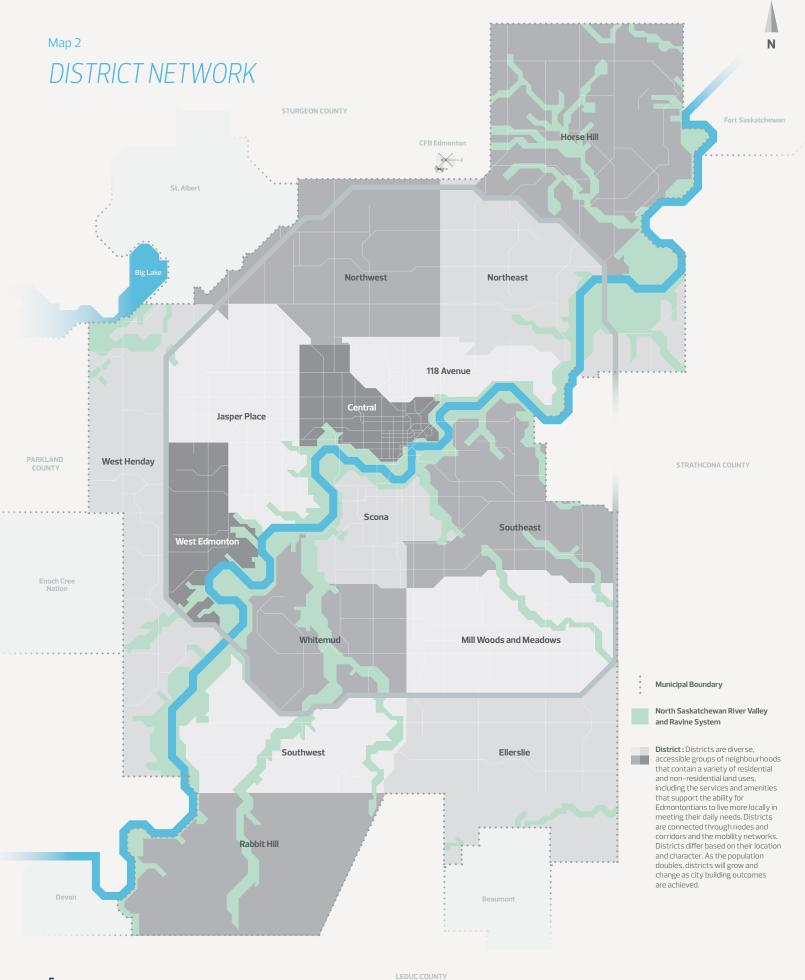
## **TABLE OF CONTENTS**

- **3 REGIONAL CONTEXT**
- 4 Map 1: CITY PLAN CONCEPT
- 5 Map 2: DISTRICT NETWORK
- 6 Map 3: NODES AND CORRIDORS NETWORK
- 7 Map 4: GREEN AND BLUE NETWORK
- 8 Map 5: NON-RESIDENTIAL OPPORTUNITIES NETWORK
- 9 Map 6: ACTIVE TRANSPORTATION NETWORK
- 10 Map 7: MASS TRANSIT NETWORK
- 11 Map 8: ROADWAY AND GOODS MOVEMENT NETWORK
- 12 Map 9: DEVELOPMENT PATTERN AREAS
- 13 Map 10A: ANTICIPATED GROWTH FROM 1 TO 1.25 MILLION
- 14 Map 10B: ANTICIPATED GROWTH FROM 1.25 TO 1.5 MILLION
- 15 Map 10C: ANTICIPATED GROWTH FROM 1.5 TO 1.75 MILLION
- 16 Map 10D: ANTICIPATED GROWTH FROM 1.75 TO 2 MILLION

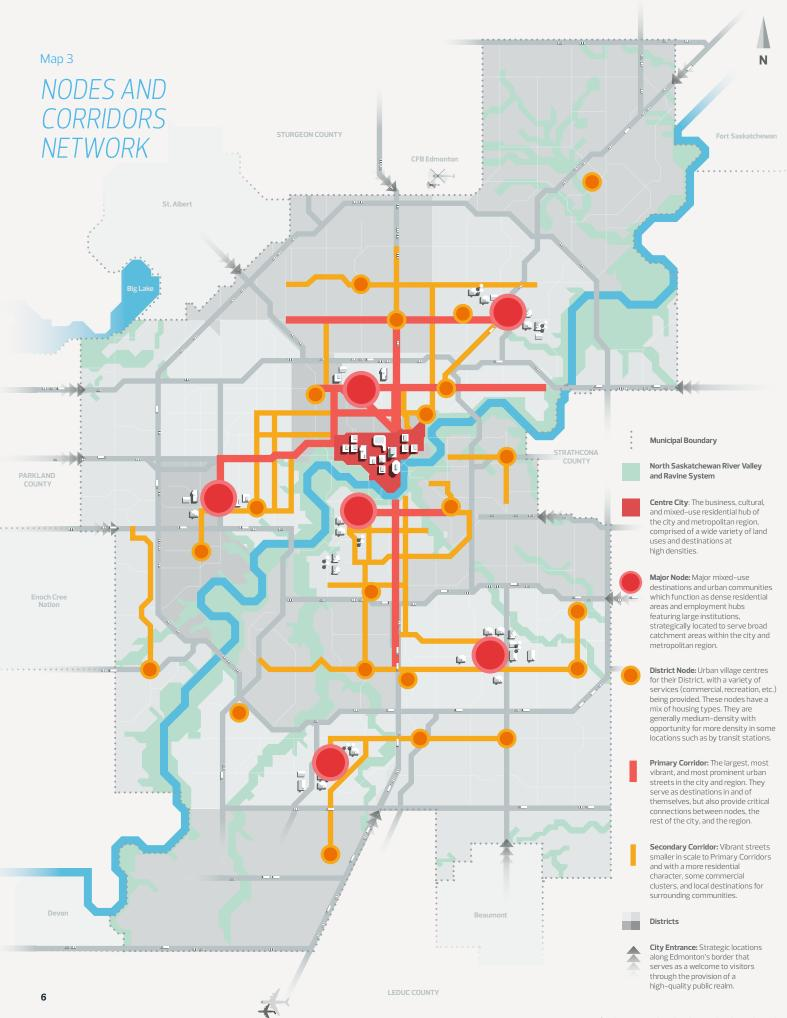
- 17 Map 11A: ACTIVATION APPROACH FROM 1 TO 1.25 MILLION
- 18 Map 11B: ACTIVATION APPROACH FROM 1.25 TO 1.5 MILLION
- 19 Map 11C: ACTIVATION APPROACH FROM 1.5 TO 1.75 MILLION
- 20 Map 11D: ACTIVATION APPROACH FROM 1.75 TO 2 MILLION
- 21 Map 12: DEVELOPMENT INFLUENCES AND CONSTRAINTS
- 22 LIST OF NODES
- 23 LIST OF CORRIDORS

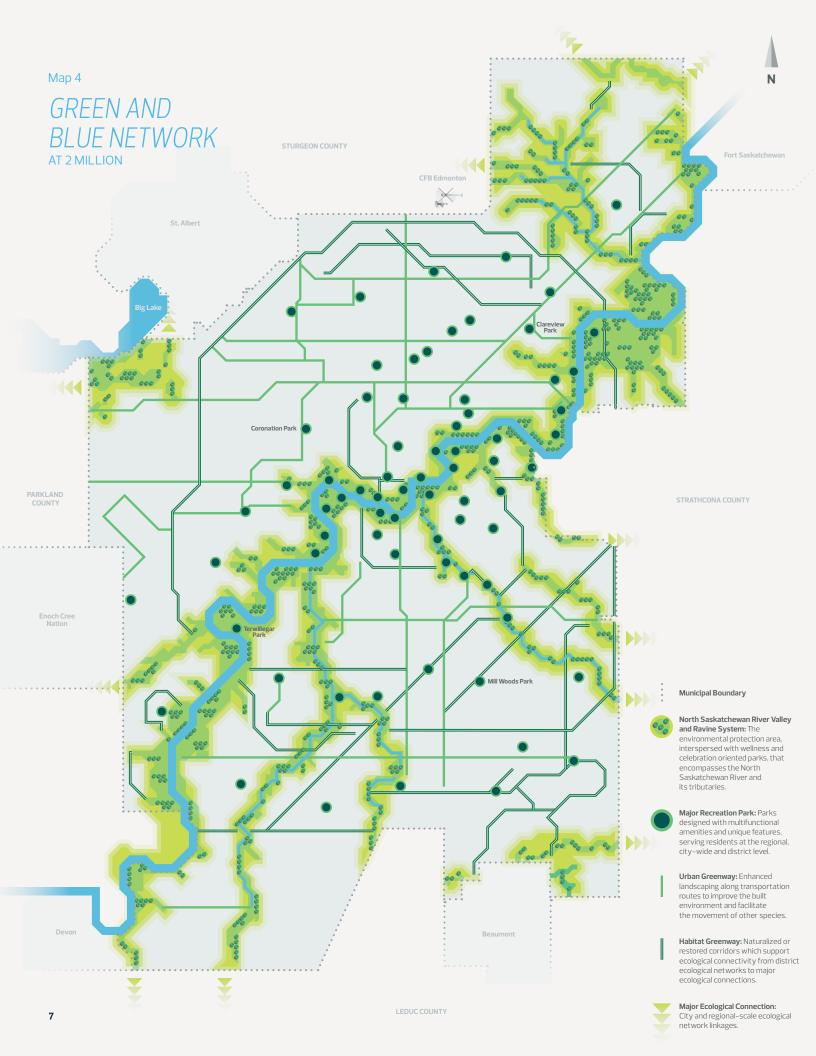


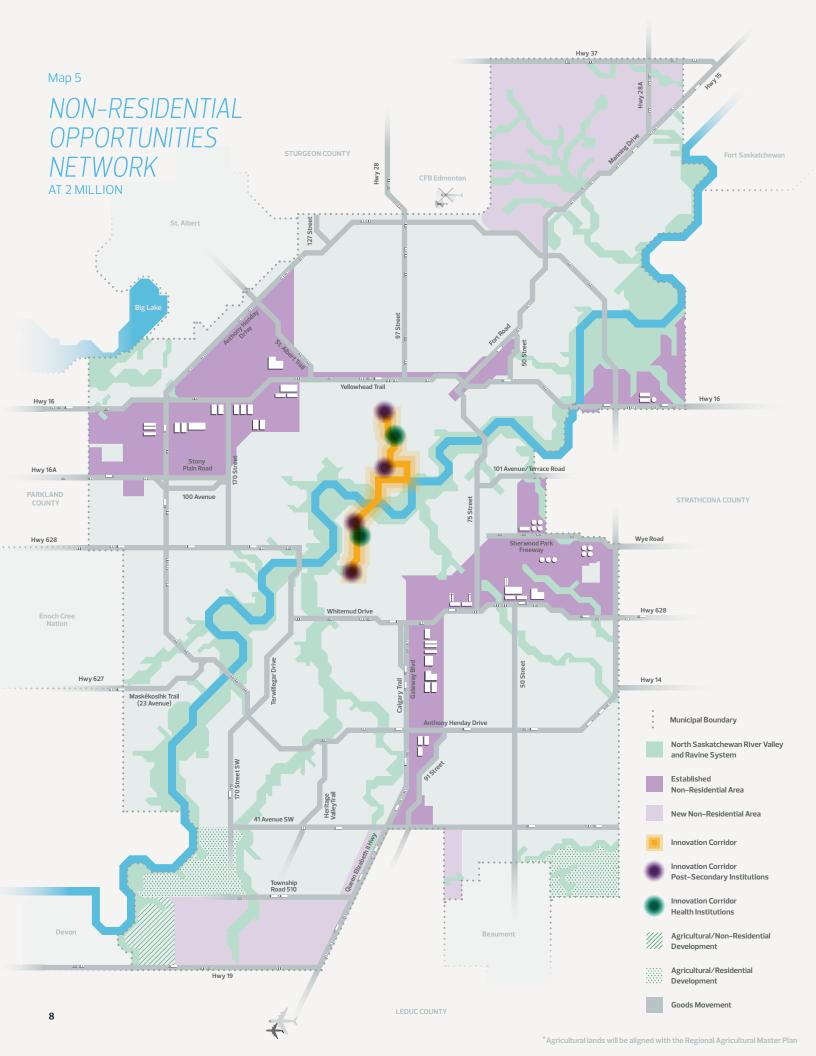


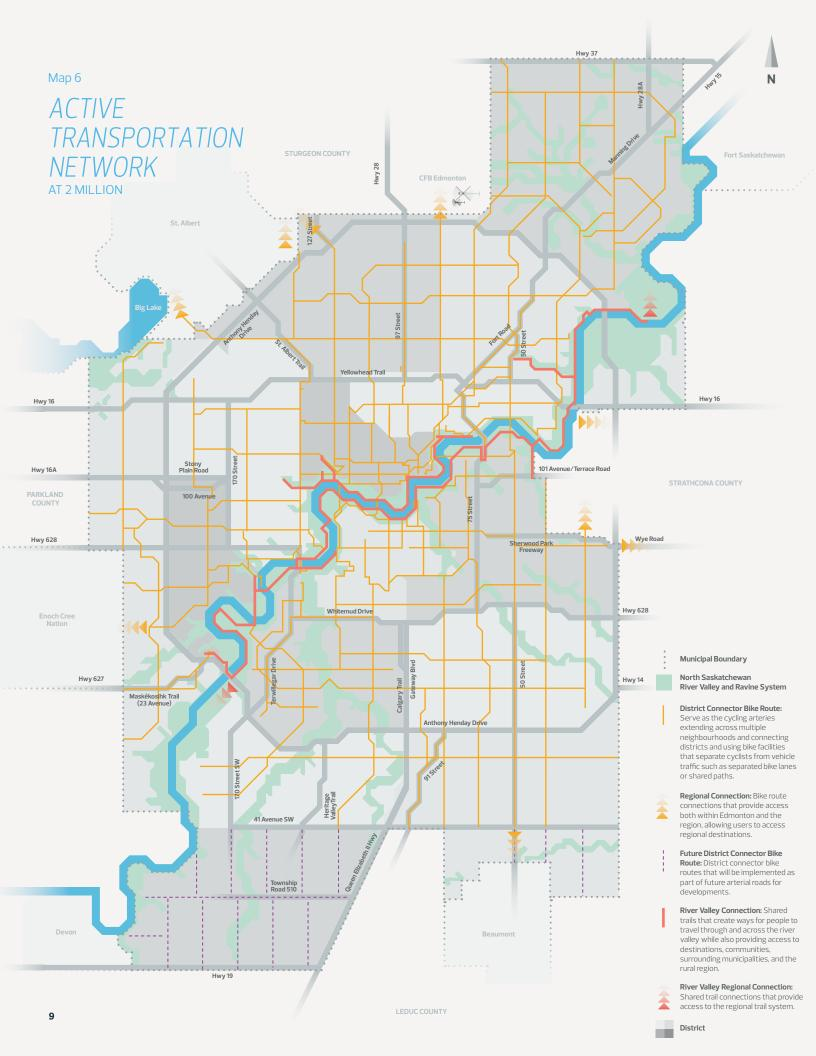


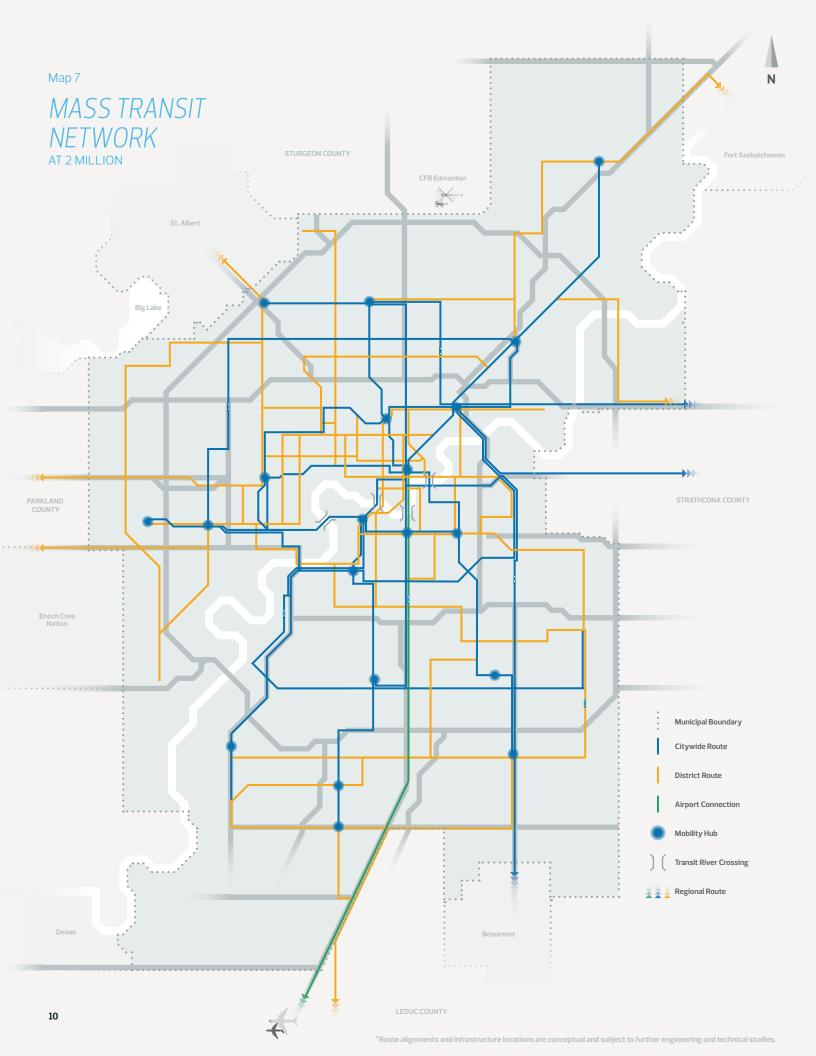
5 LEDUC COUNTY



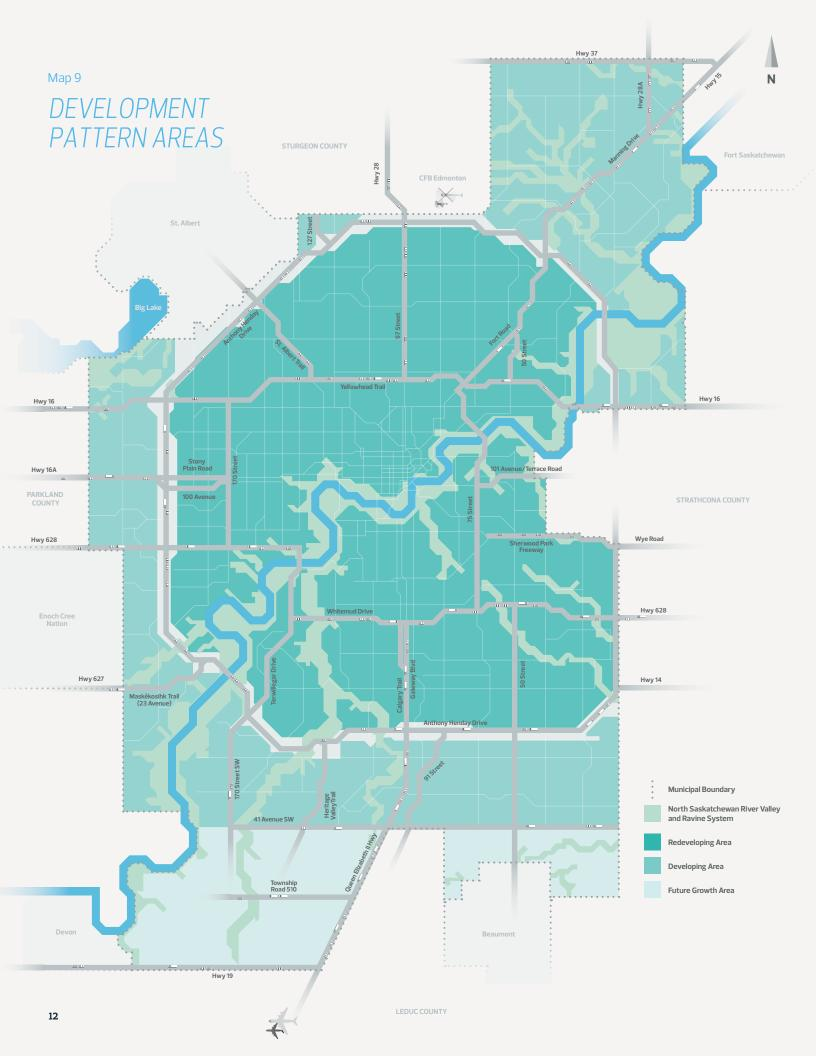


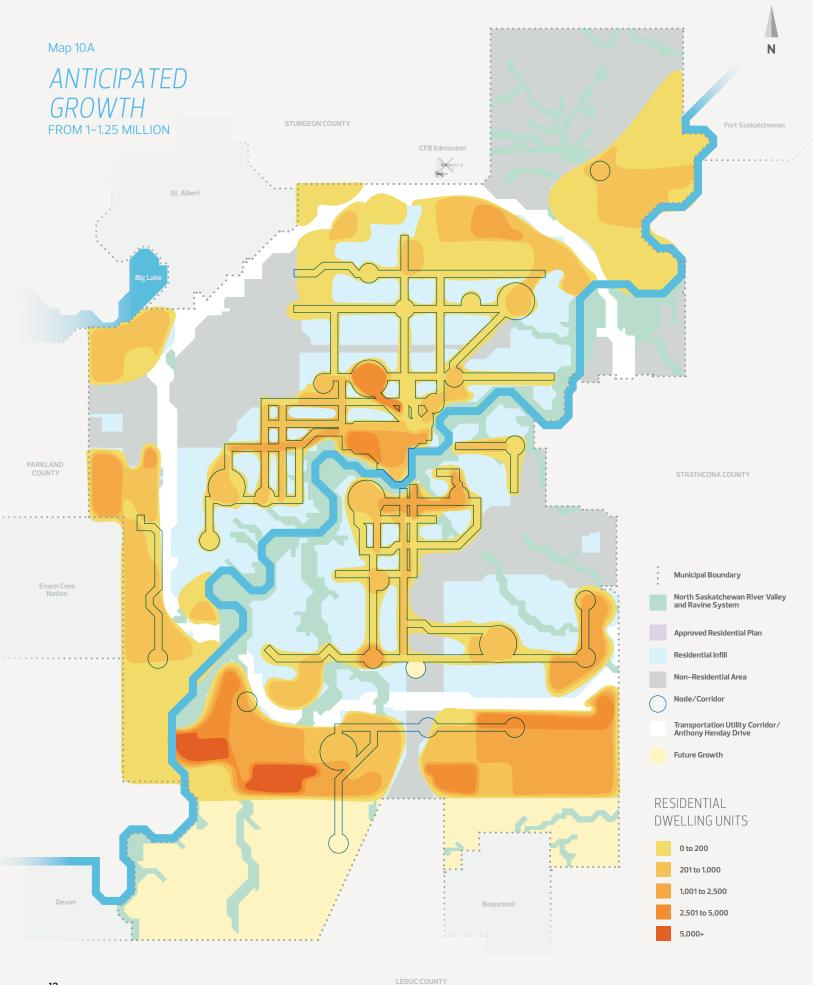




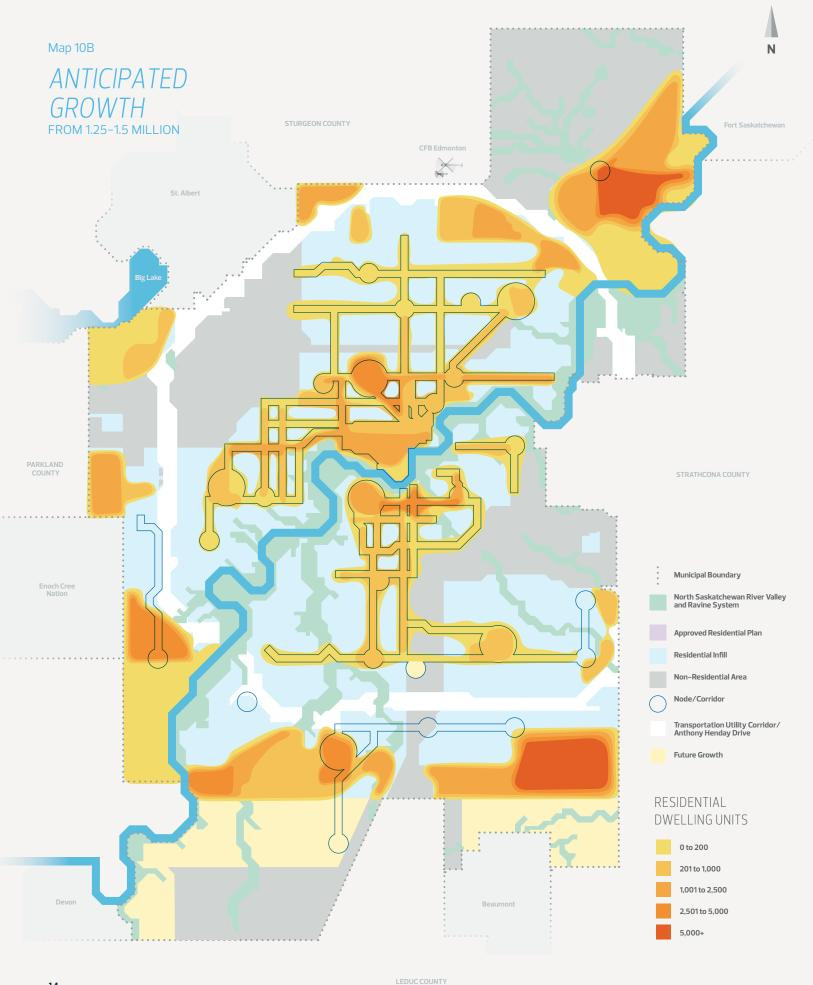




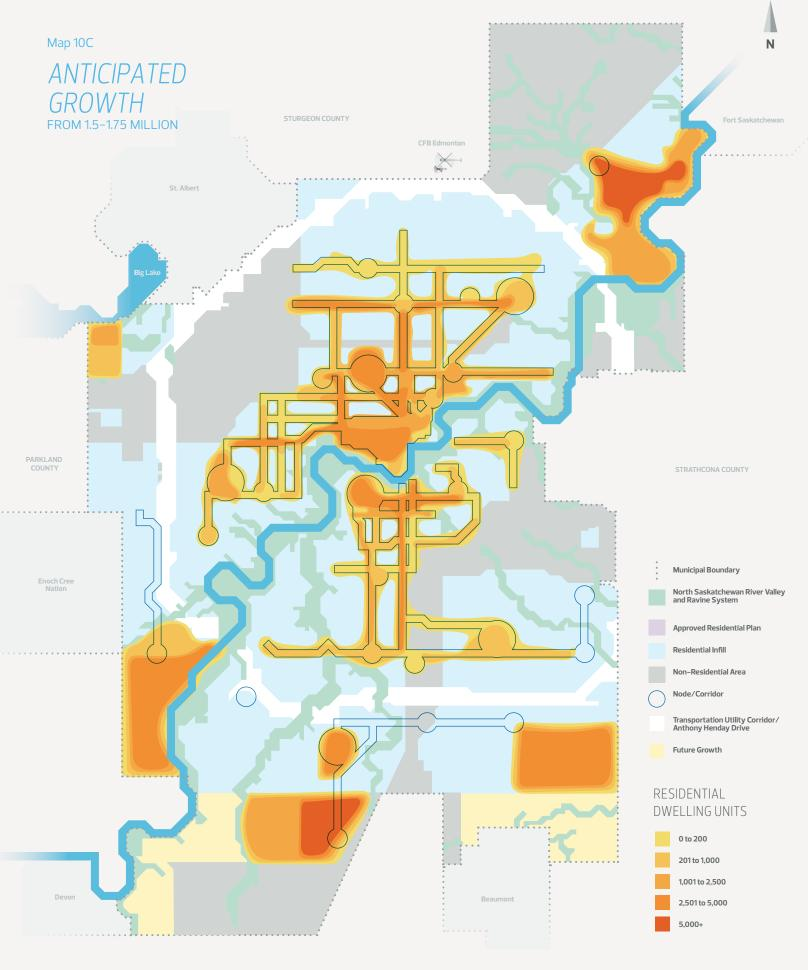




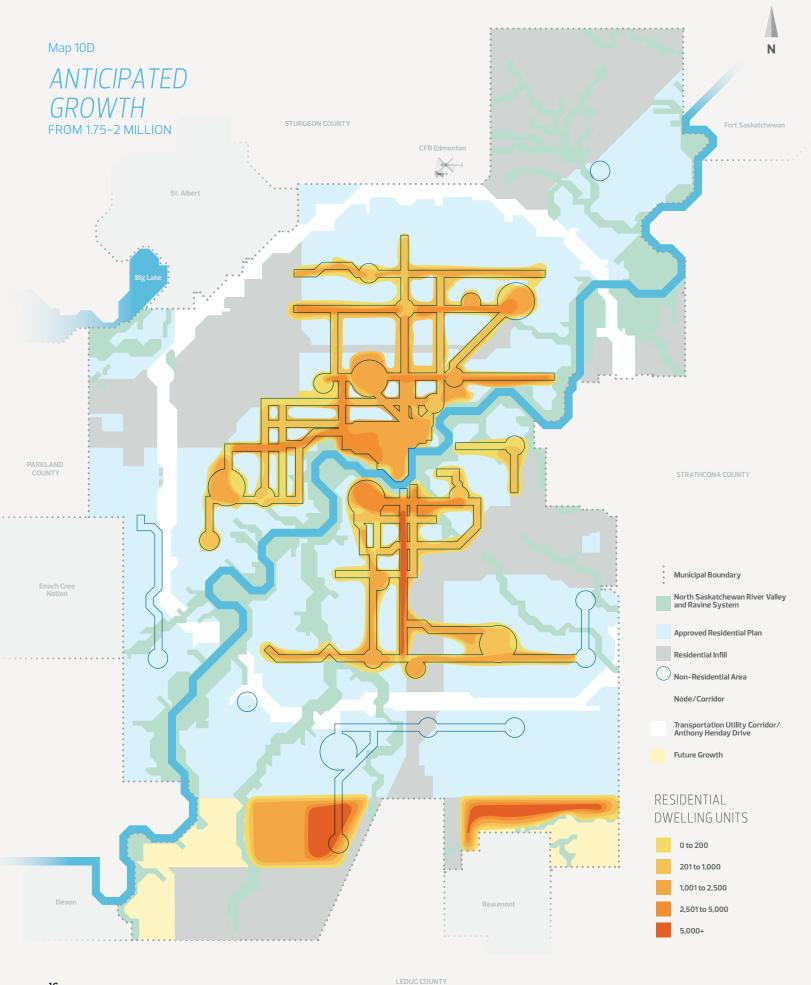
13 LEDUC COUNT



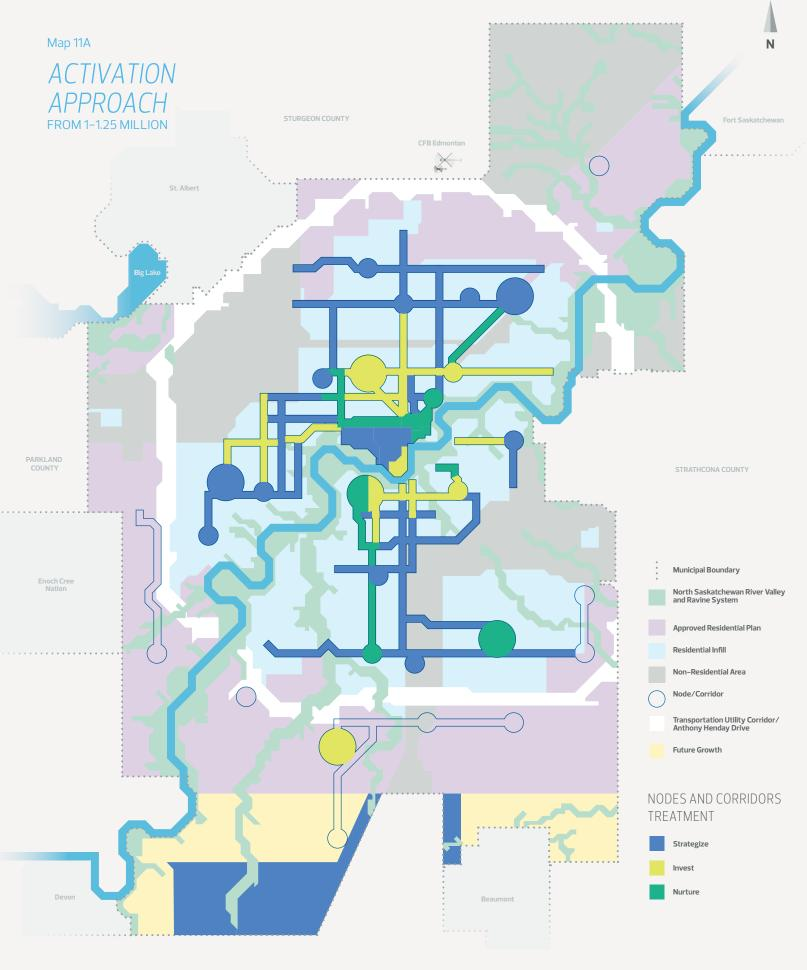
14 LEDUC COUNT

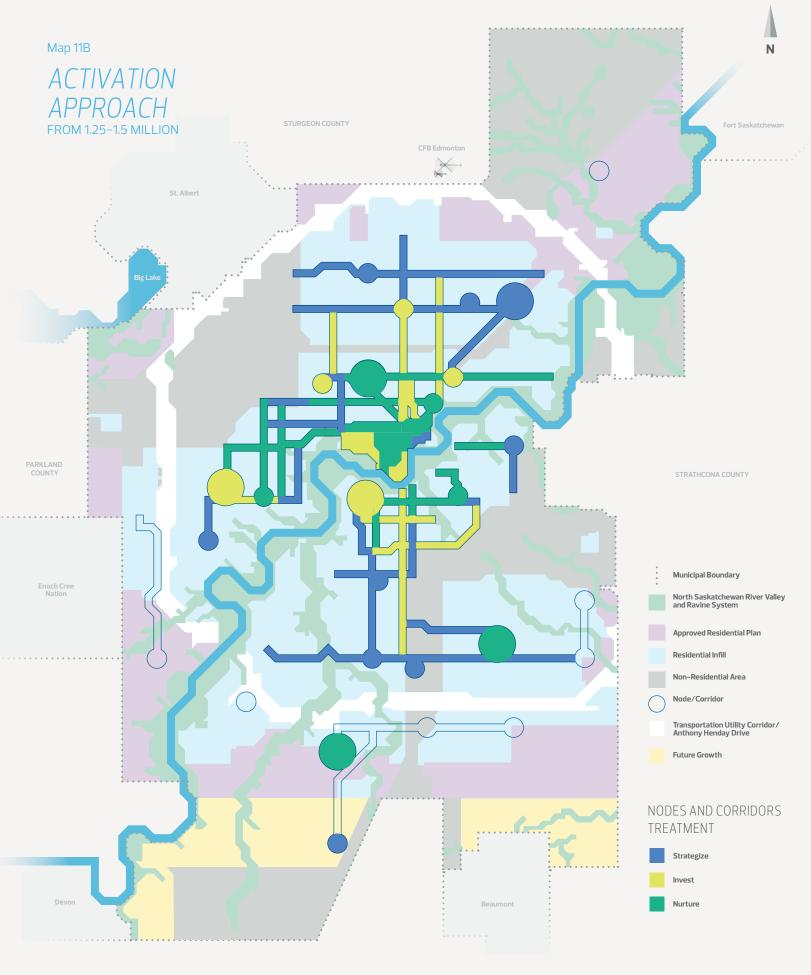


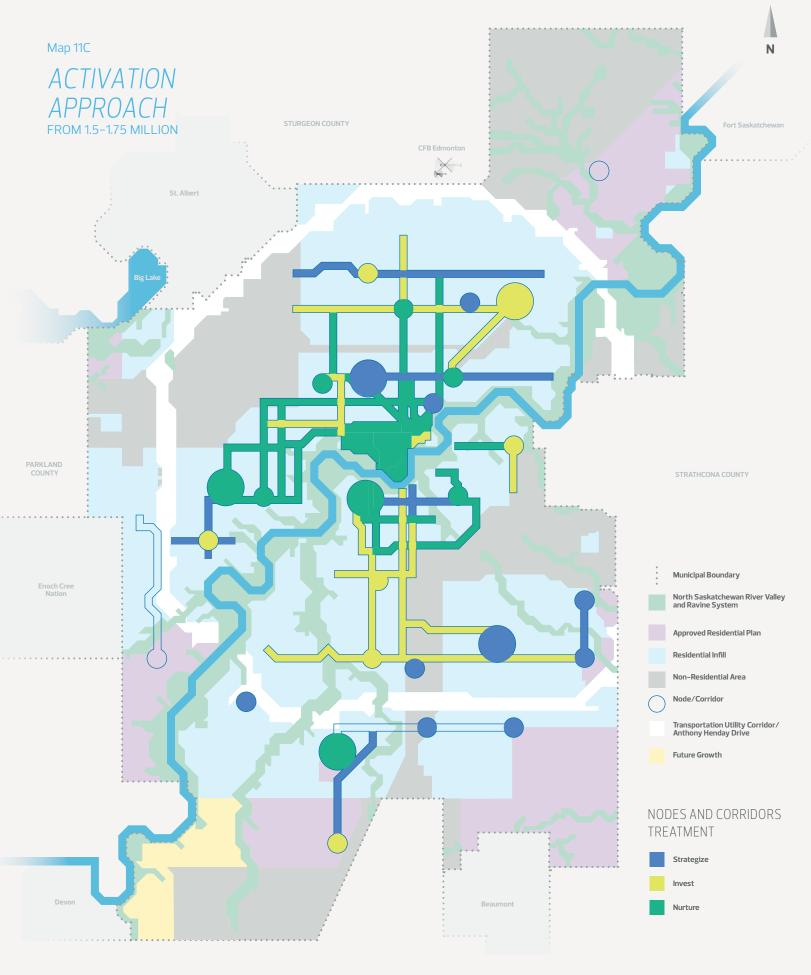
15 LEDUC COUNTY

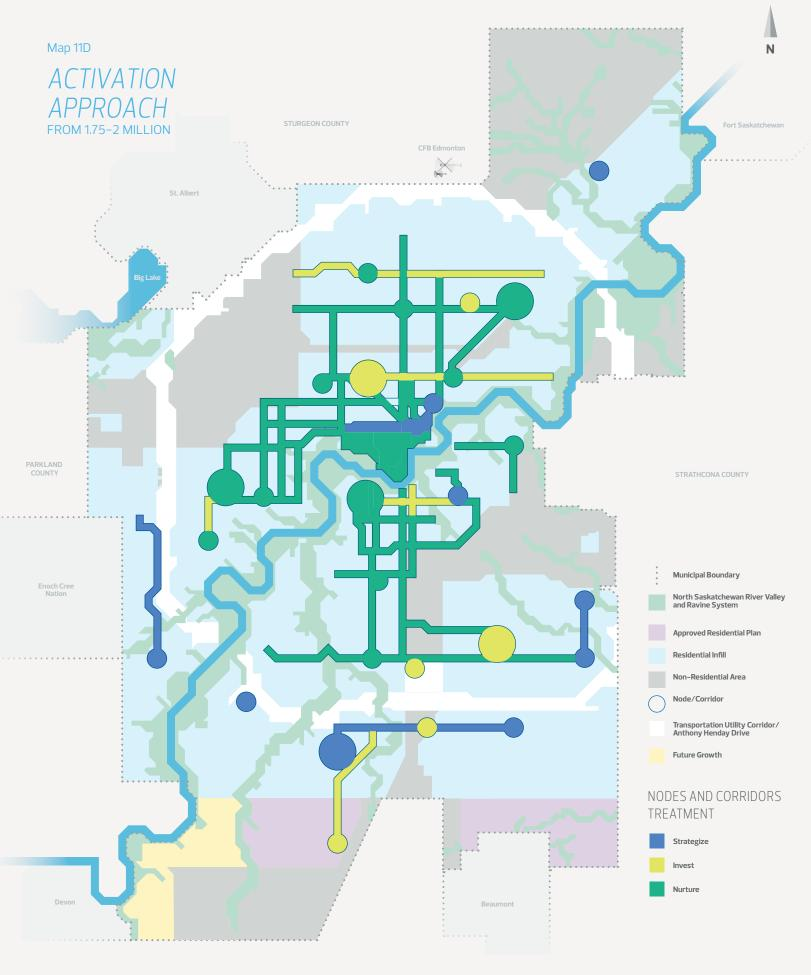


16 LEDUC COUNT









20 LEDUC COUNTY

