Building Great Neighbourhoods

Starting in spring 2020, Grandview Heights will see the replacement of its aging collector and local roadway surfaces, street lights, and sidewalks as part of the City of Edmonton's Neighbourhood Renewal program for mature neighbourhoods. Neighbourhood Renewal also looks at improvements for City-owned areas within the community, including green spaces and parks. Throughout this project, we have identified opportunities to make desired upgrades and enhancements in coordination with the Neighbourhood Renewal program.

Thank you!

This is your city and your neighbourhood. We want to understand how you experience your neighbourhood and ask for your input on what we might do to make it better. Through past events, we have engaged and worked with you on the renewal of roads, sidewalks, streetlights, and park spaces, as well as other community opportunities to enhance how people live and interact in your neighbourhood. We commit to being open and transparent about how your input was used, and will continue to share information with you throughout construction.







Pre-Construction Event

Welcome to the Pre-Construction event

As a follow-up to the Refined Designs event held in November 2019, we would like to share the final designs for Grandview Heights.

The final designs include:

- + Improved residential streets with measures to discourage speeding and improve sight lines
- + Enhancements to neighbourhood parks and open spaces
- Improved walking and biking connections

Information on the construction of neighbourhood renewal and how to prepare your property will be shared, as well as an update on sidewalk reconstruction and decorative street lights. The final design for the Grandview Heights Stairs is available for viewing as well.

Previous engagement

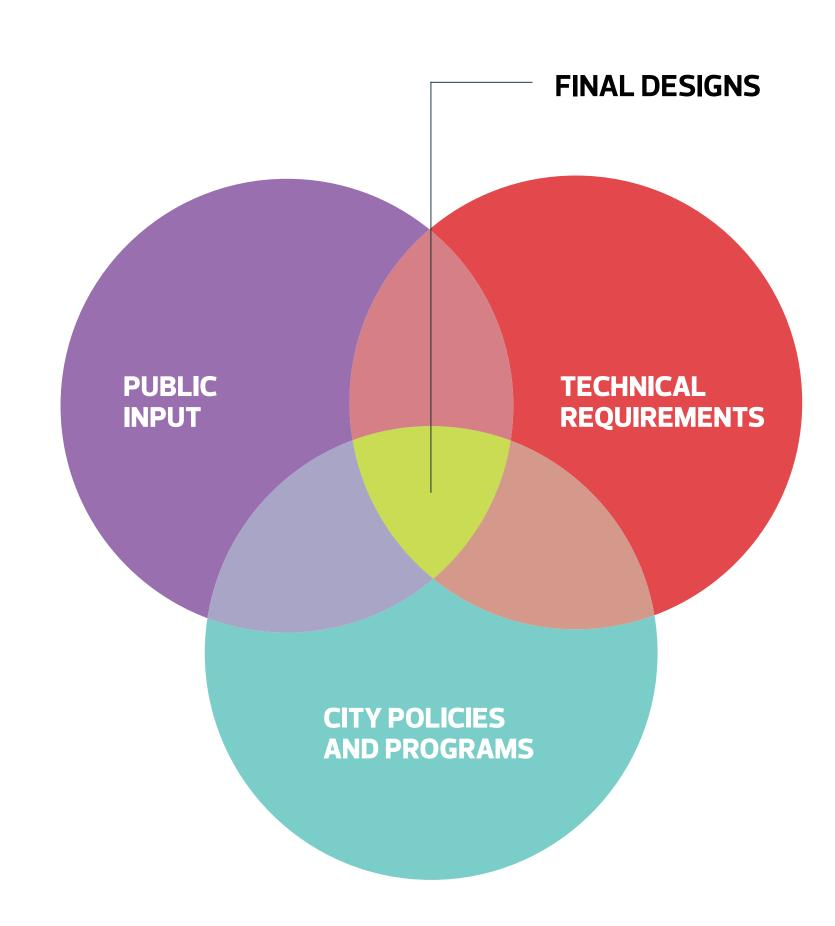
- December 2018 January 2019
 Community Walk, Vision and Guiding Principles Workshop and Online Survey
- February 2019
 Vision Confirmation and Community Options Event
- May 2019
 Draft Concept Designs Event
- November 2019
 Refined Designs Event

Sidewalk Reconstruction

If you are interested in submitting the petition form for sidewalk reconstruction, please proceed to the Sidewalk Reconstruction Station. A Commissioner of Oaths will be present to help you submit your form.

Decision-making process

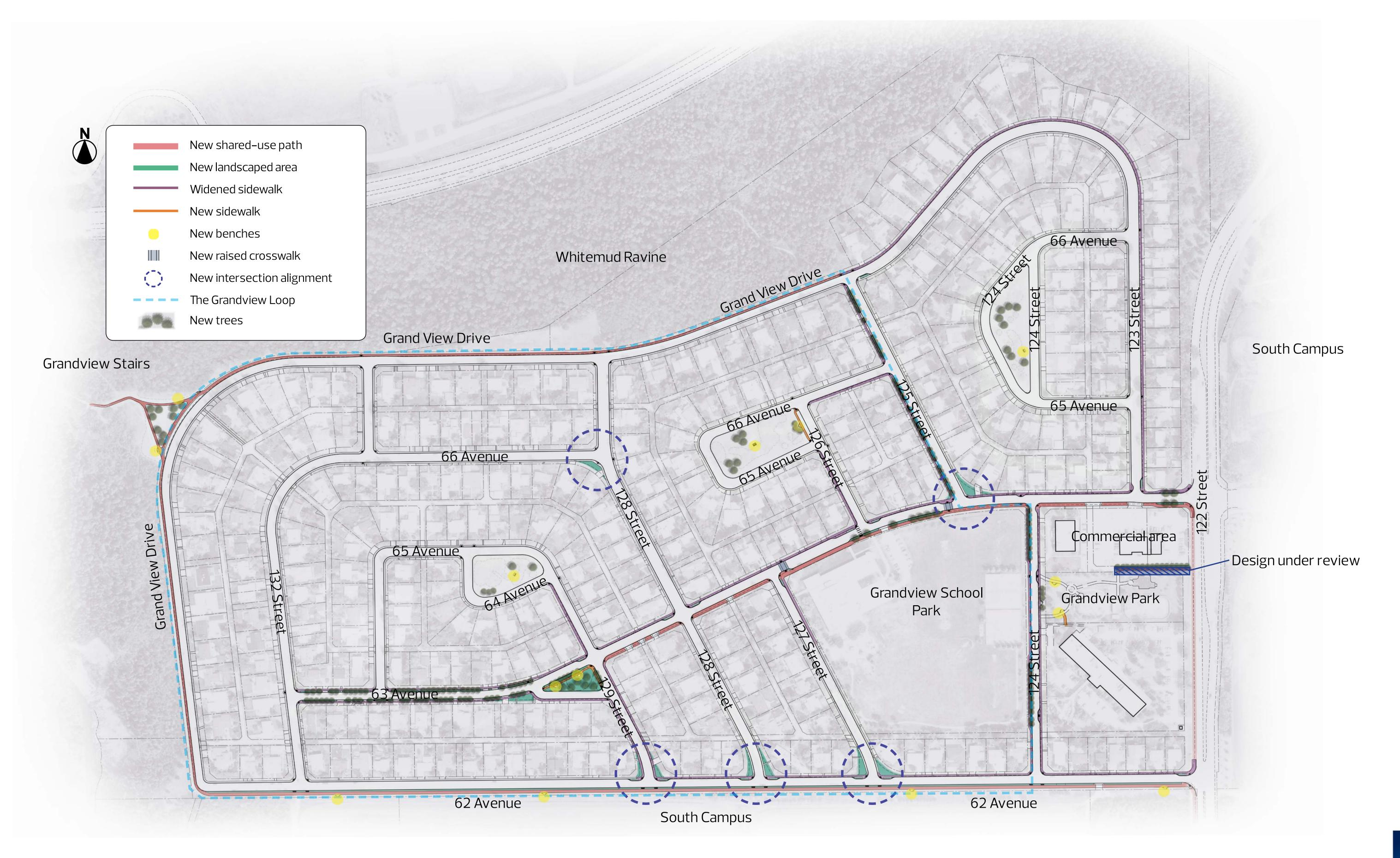
It is important to note, that your feedback was one of the considerations when finalizing the designs. We also looked at **City policies and programs**, **technical requirements**, **and funding** to determine which designs were chosen to be built.







Neighbourhood design improvements





Edmonton

Grandview Heights entrance and park

Final design location

3 New boulevard with trees

Please refer to the

Grandview loop display

for the 124 Street design

New curb extension

and crosswalk

Removal of fence

New trees



New curb extensions

Design element examples

2 New curb extensions

Grandview Heights

Commercial Hub

Design under review

New benches



New shared-use path

Grandview

Arms

New sidewalk

Capital Care

connection from

63 Avenue



3 New boulevard with trees

Section

Grandview

Park

CapitalCare Grandview



Removal of access into

Existing bus stop

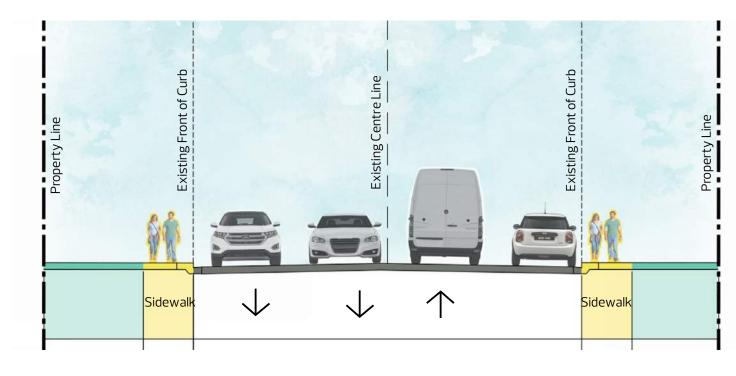
Existing shared use path

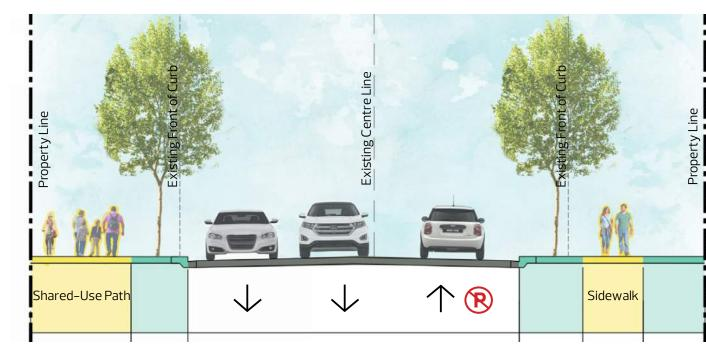
commercial hub



Section

EXISTING



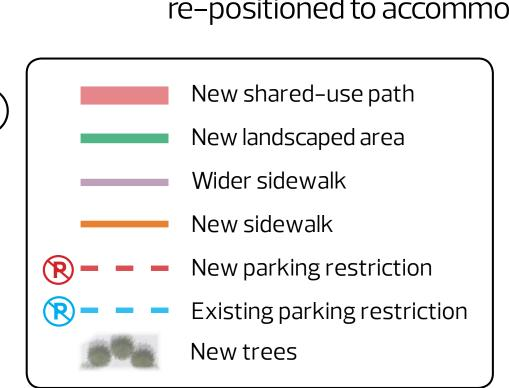


What is included in the design...

- narrowing the road slightly along 63 Avenue to make space for new boulevards with trees near the neighbourhood entrance
- new shared-use paths to improve the connection to the existing shared-use paths and destinations throughout the neighbourhood
- + the closure of a vehicle access/exit from the commercial area along 63 Avenue
- + new curb extensions to discourage speeding and make it easier to cross the street
- + new parking restrictions along 63 Avenue to accomodate the shared-use path and boulevard with trees
- + removal of the fence along 124 Street in Grandview Park to make the park feel more welcoming
- new trees and benches to beautify the park and make it more accessible to all
- new sidewalk connection from CapitalCare Grandview
- new boulevard with trees along 124 Street

Changes from the refined designs...

- + the curb extension and crossing at 124 Street was re-positioned to the west side of the street based on public feedback and technical considerations
- + a portion of the new boulevard with trees was removed and the sidewalk re-positioned to accommodate the existing trees









63 Avenue improvements

Final design location

Whitemud Equestrian Centre Whitemud Park Whitemud Park Grand View Dr. Grand View Dr. Grand View School Park Grandview Park

Design element examples







2 New raised crosswalk

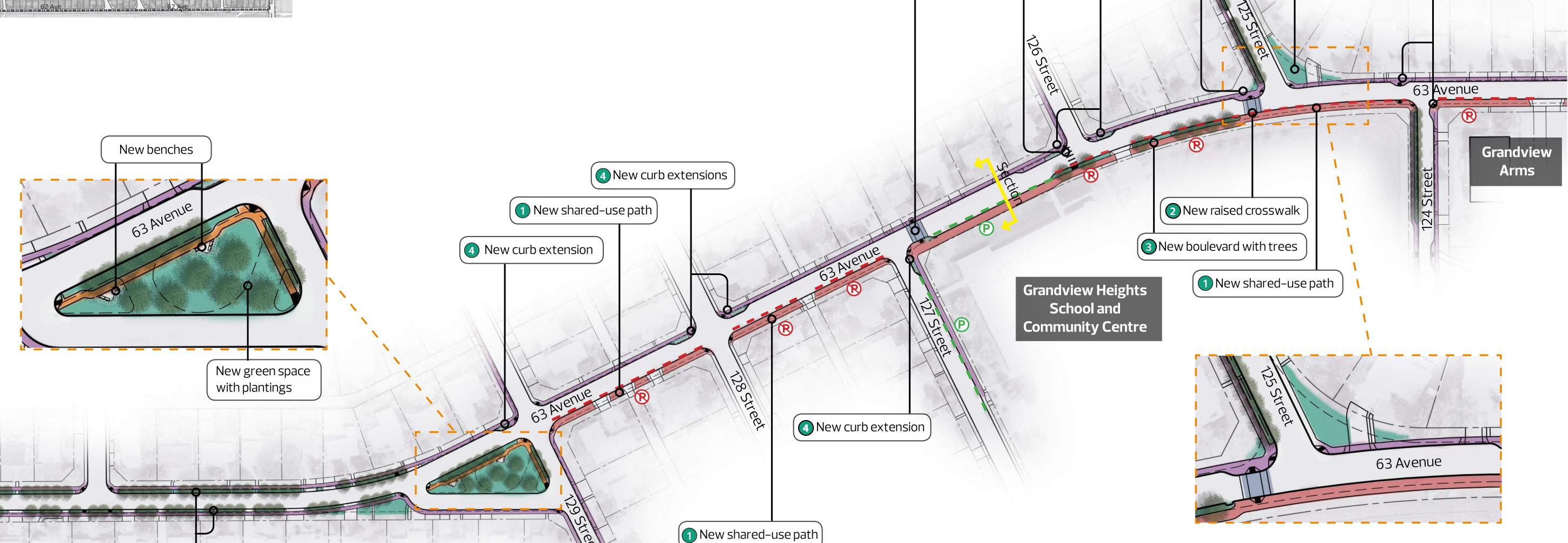


Replace flashing lights



New squared intersection

New curb extensions



New shared-use path

New landscaped area

Wider sidewalk

New sidewalk

New parking restriction

P - Pick-up/Drop-off area (Parking permitted)

New raised crosswalk

New trees

3 New boulevard with trees

- + new curb extensions and raised crosswalks to discourage speeding and make it easier to cross the street
- + new boulevards with trees to beautify the corridor and narrow the road to discourage speeding
- + realigned curb at 125 Street and 63 Avenue to create a right-angle intersection to slow traffic and improve sight lines
- + a shared-use path to improve the connection to destinations in the neighbourhood
- + the removal of the bus loop and redesign of the space to create a small green space with plantings, seating areas and a sidewalk
- + new parking restrictions along 63 Avenue to accomodate the shared-use path and boulevard with trees

Changes from the refined designs...

What is included in the design...

+ the addition of a curb extension on the northwest corner of 63 Avenue and 129 Street based on public feedback to discourage speeding

SHARE YOUR VOICE SHAPE OUR CITY

4 New curb extensions



The Grandview loop

+ a new shared-use path to provide improved recreation and physical activity Final design location Design element examples opportunities for all age and abilities in all seasons new seating areas and plantings to create places for people to rest and enjoy nature + new curb extensions to discourage speeding and make it safer to cross the street + improved connections to nature and the river valley preservation of the existing vegetation and natural area by accommodating most of the shared-use path along Grand View Drive within the existing roadway + removal of the existing parking along the ravine between 125 Street and 131 Street to accommodate the shared-use path, minimize impacts to trees and existing natural area and provide an unobstructed view of the ravine New curb extension + realigning the curb by creating right-angle intersections along 62 Avenue to 1 New shared-use path improve visibility and reduce crossing distances Changes from the refined designs... 3 New boulevard with trees + the curb extension and crossing at 124 Street and 63 Avenue was re-positioned to the **Grandview Stairs** west side of the street based on public feedback and technical considerations Whitemud Ravine *Please see the Grandview Stairs display New shared-use path + a portion of the new boulevard with trees was removed along 124 Street and the for more information on this project. sidewalk re-positioned to accommodate the existing trees the location of the seating areas was adjusted 1 New shared-use path *The Mature Neighbourhood Overlay (MNO) is a land use zoning regulation that applies to properties in mature neighbourhoods. Introduction of a new treed boulevard on City road right of way would not change how the MNO is applied to properties next to the road. **The squared intersection designs were with trees* refined based on public input from adjacent Squared intersection** 66 Avenue property owners. Direct conversations will continue to finalize detailed design elements. New curb extension Squared intersection New curb extensions 1 New shared-use path 3 New boulevard with trees 2 New benches and trees **Grandview Park** New shared-use path New landscaped area Wider sidewalk New curb extensions 62 Avenue 62 Avenue 62 Avenue **R** - - New parking restriction and crosswalks Existing parking restriction New trees CapitalCare Squared intersection Grandview New shared-use path 1 New shared-use path 62 Avenue 62 Avenue SHARE YOUR VOICE SHAPE OUR CITY 2 New benches New curb extensions New curb extensions New benches 2 New benches New curb extensions 2 New benches

What is included in the design...

Edmonton

Pocket park improvements

Final design location

Whitemud Equestrian Centre Whitemud Park Whitemud Park Grand View Dr. Grand View Dr. Grand View Park Grand View School Grandview Park Grandview Park Grandview Park Grandview Park Grandview Park Grandview Park

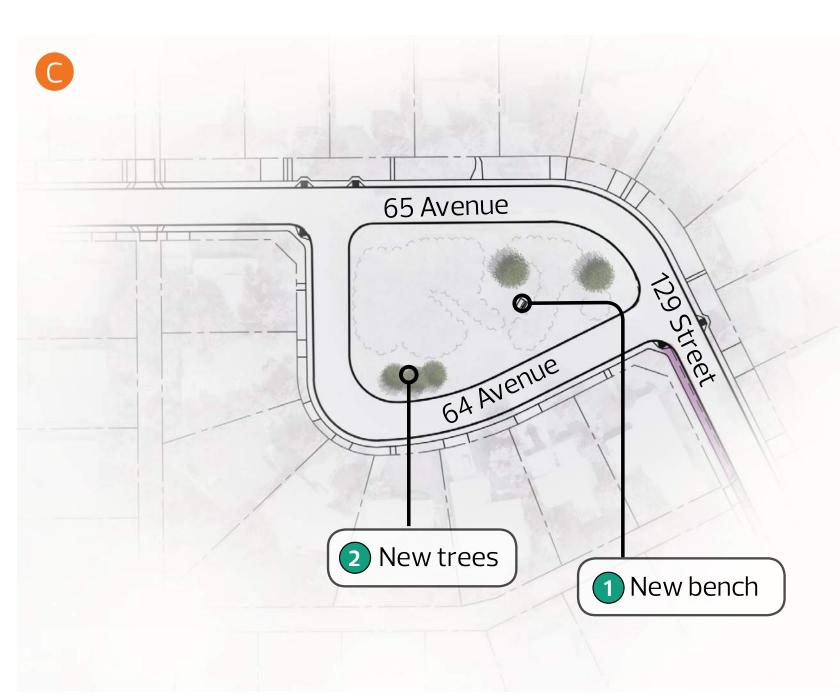
Design element examples












What is included in the design...

- + new trees to improve the health of the park space and make it feel more welcoming
- + a new sidewalk along 126 Street to improve the connections to the park and through the neighbourhood

Changes from the refined designs...

- + the removal of the pathway to the centre of the park at 66 Avenue and 126 Street based on public feedback
- adjustment of planting and seating locations based on public feedback and consideration for existing plants





Alignment with vision and guiding principles

Do the final designs align with the vision and each guiding principles? Please use the stickers and sticky notes provided.

Vision:

Grandview Heights is a family-friendly neighbourhood that is welcoming to all. It has a strong community character where neighbours know each other and enjoy the area's connection with nature. Grandview Heights is a safe place where it's easy to move around and enjoy destinations in and around the neighbourhood.

Yes No Additional Comments?

Guiding Principles:



Walkable neighbourhood that is safe and makes it easy for people to move around



Enhancing green spaces and preserving trees




Maintaining the quietness and peacefulness of the neighbourhood




Highlighting and maintaining the distinctive and unique look of the community





Giving people alternative options to get around other than driving (walking, biking)

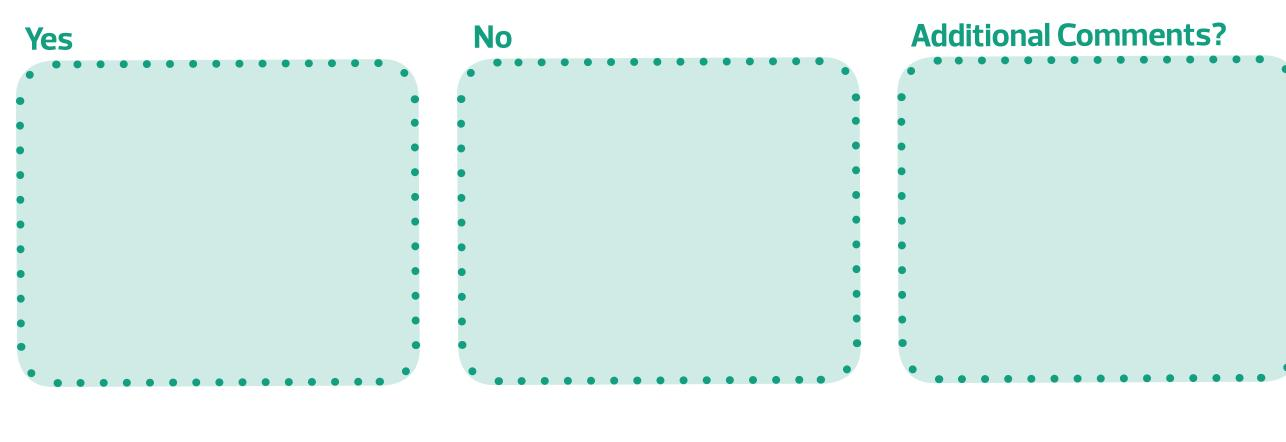



Making the neighbourhood accessible for all ages and abilities











Yes		No		Additional Comments?
			•	•
			•	
			•	
			•	•
	•		•	•
	Yes	Yes	Yes No	Yes No