Thursday, November 23, 2017 10:00 am.



PLACE: ET 6 MR NW 06-127

SUBDIVISION AUTHORITY MINUTES MEETING NO. 47

PRESEN	PRESENT Blair McDowell, Chief Subdivision Officer		
1.	ADOPTION OF AGENDA		
MOVED		Blair McDowell	
		That the Subdivision Authority Agenda for the Novembe adopted.	ber 23, 2017 meeting
FOR THE	EMOTION	Blair McDowell	CARRIED
2.	ADOPTION OF MINUTES		
MOVED		Blair McDowell	
		That the Subdivision Authority Minutes for the Novembe adopted.	nber 16, 2017 meeting
FOR THE MOTION		Blair McDowell	CARRIED
3.	OLD BUSINESS		
4.	NEW BUSINESS		
1.	LDA16-0224 221154761-001	Tentative plan of subdivision to create one (1) additional Lot 1, Block 3, Plan 092 4862, located south of 129 A Fort Road NW; BELVEDERE	
MOVED		Blair McDowell	
		That the application for subdivision be Approved.	
FOR THE MOTION		Blair McDowell	CARRIED
2.	LDA17-0018 239064655-001	Tentative plan of subdivision to create one (1) additional commercial lot from Lot 4, Block 3, Plan 152 0533 located south of Windermere Boulevard and east of Allan Drive NW; AMBLESIDE	
MOVED		Blair McDowell	
		That the application for subdivision be Approved.	
FOR THE MOTION		Blair McDowell	CARRIED

3.	LDA17-0287 252008715-001	Tentative plan of subdivision to create one (1) addresidential lot from Lot 30, Block 4, Plan 2630 KS Avenue NW and west of 141 Street NW; PARKVIEW	•	
MOVED		Blair McDowell		
		That the application for subdivision be Approved as A	mandad	
EOD THE	E MOTION	Blair McDowell	CARRIED	
	T			
4.	LDA17-0541 263237982-001	Tentative plan of subdivision to create one (1) address residential lot from Lot 13, Block 32, Plan 4064 KS Avenue NW and east of 153 Street NW; HIGH PARK	•	
MOVED	1	Blair McDowell		
		That the application for subdivision be Approved.		
FOR THE	E MOTION	Blair McDowell	CARRIED	
5.	LDA17-0543			
J.	263690619-001	Tentative plan of subdivision to create two (2) commercial lots, from Lot 13, Block 20, Plan 1325271 and Lot 14, Block 20, Plan 1325272 located south of Mullen Road SW and East of Rabbit Hill Road SW; MACTAGGART		
MOVED		Blair McDowell	Blair McDowell	
		That the application for subdivision be Approved as A	That the application for subdivision be Approved as Amended.	
FOR THE	EMOTION	Blair McDowell	CARRIED	
6.	LDA17-0573 264787970-001	Tentative plan of subdivision to create one (1) additional single detached residential lot from Lot 17, Block 25, Plan 3875 P, located north of 107 Avenue NW and east of 128 Street NW; WESTMOUNT		
MOVED		Blair McDowell		
		That the application for subdivision be Approved.		
FOR THE	E MOTION	Blair McDowell	CARRIED	
7.	LDA17-0576 264861513-001	Tentative plan of subdivision to create separate titles for a semi-detached dwelling from Lots 8 and 9, Block C, Plan 893 AF, north of 92 Avenue NW and west of 90 Street NW; BONNIE DOON		
MOVED		Blair McDowell		
		That the application for subdivision be Approved as Amended.		
FOR THE	E MOTION	Blair McDowell	CARRIED	
8.	LDA17-0578 264896081-001	Tentative plan of subdivision to create one (1) additional single detached residential lot from Lot 14, Block 23, Plan RN46, located north of 114 Avenue NW and east of 123 Street NW; INGLEWOOD		
MOVED		Blair McDowell		
		That the application for subdivision be Approved.		
FOR THE MOTION		Blair McDowell	CARRIED	

9.	LDA17-0583 265168661-001	Tentative plan of subdivision to create separate titles f dwelling from Lot T, Block 19, Plan 426 HW, located NW and east of 96 Street NW; RITCHIE	
MOVED		Blair McDowell	
		That the application for subdivision be Approved.	
FOR THE MOTION		Blair McDowell	CARRIED
10.	LDA17-0595 265421023-001	Tentative plan of subdivision to create one (1) additional single detached residential lot from Lots 18 - 20, Block 36, Plan 8119 AH located north of 122 Avenue NW and east of 46 Street NW; BERGMAN	
MOVED		Blair McDowell That the application for subdivision be Approved.	
FOR THE MOTION		Blair McDowell	CARRIER
FOR THE MOTION		Bian McDowen	CARRIED
5.	ADJOURNMENT		
ı	The meeting adjourned at 10:05 a.m.		



7th Floor, Edmonton Tower 10111 – 104 Avenue NW Edmonton, Alberta T5J 0J4

November 23, 2017

File No. LDA16-0224

Northland Surveys 100, 18103 - 105 Avenue NW Edmonton, AB T5S 2L5

ATTENTION: Chad Finner

RE: Tentative plan of subdivision to create one (1) additional multi-family lot from Lot 1, Block 3, Plan 092 4862, located south of 129 Avenue NW and east of Fort Road NW; **BELVEDERE**

The application has revised the boundary of proposed Lot 2. The requirement for a cross lot access easement is no longer required.

The Subdivision by Plan is APPROVED on November 23, 2017, subject to the following conditions:

1. that the owner pay all outstanding property taxes prior to the endorsement of the plan of survey.

Enclosure I is an attachment of the major advisements throughout the subdivision process. Enclosure II is a map of the subdivision and identifies major conditions and advisements of this approval.

Please be advised that the approval is valid for one (1) year from the date on which the subdivision approval is given to the application. An extension beyond that time may be granted by the City of Edmonton.

Please be advised that an appeal may be lodged in accordance to Section 678 of the Municipal Government Act with the Subdivision and Development Appeal Board, 10019 – 103 Avenue NW, Edmonton Alberta, T5J 0G9, within 14 days from the date of the receipt of this decision. The date of receipt of the decision is deemed to be five (5) days from the date the decision is mailed.

If you have further questions, please contact Stuart Carlyle at stuart.carlyle@edmonton.ca or 780-780-496-6068.

Regards,

Blair McDowell
Subdivision Authority

BM/sc/Posse #221154761-001

Next Steps for Subdivision Approval

- The next step in the subdivision process is to have a legal instrument prepared (ie. Plan of Survey) in order to register the approved subdivision. The legal instrument is then forwarded to the City for endorsement along with the endorsement fee (\$xxxx.x - 2017 Fees Schedule) and subsequently released to the applicant for registration at the Land Titles Office.
- That the Subdivision Authority will not endorse the plan of subdivision or other instrument until the appeal period as prescribed by the Municipal Government Act, 2000 has lapsed.

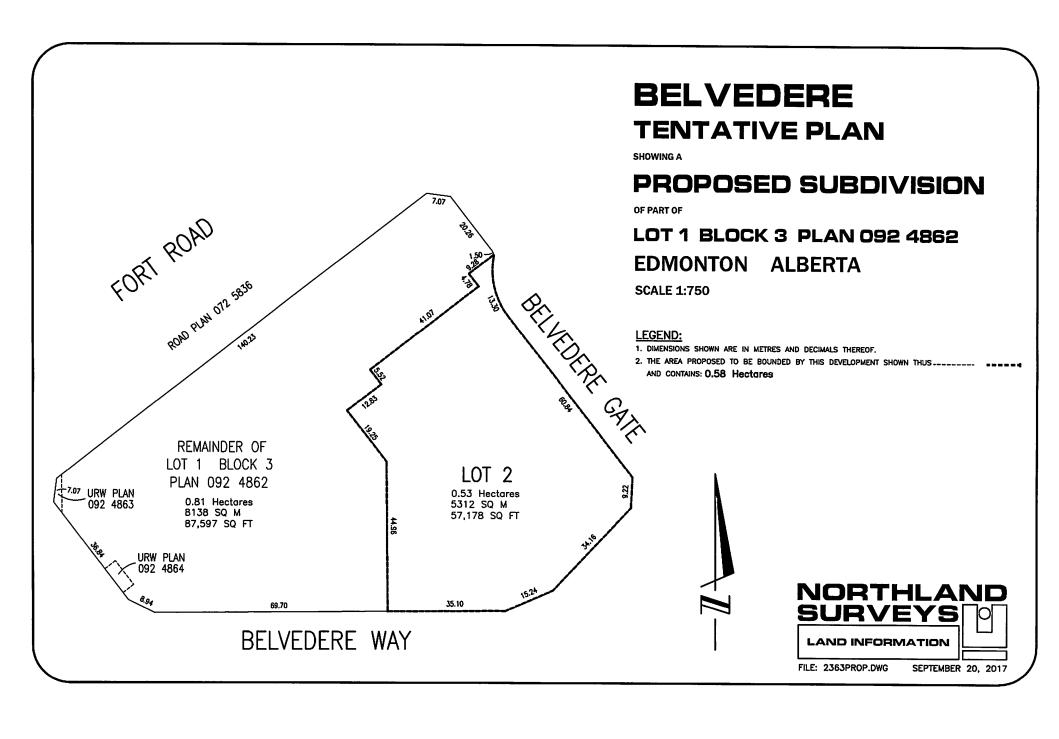
Transportation

 Subdivision Planning recommends that the owner register an agreement to allow shared access between the proposed lots.

Building / Site

 The owner shall ensure that any change in property boundaries does not cause any structures on site to become non-compliant with the Safety Codes Act and Alberta Building Code. Permits may be required for such changes. Please contact 311 for more information.

- The owner is required to make satisfactory arrangements for, and pay all costs associated with separate servicing to each lot, as well as the modification, relocation and/or removal of existing services. For further information, please contact: EPCOR Distribution & Transmission Inc. (780-412-4000), TELUS Communications (Edmonton) Inc. (Real Estate Division [Rights of Way] 780-508-2456), ATCO Gas (780-424-5222) and Drainage Planning and Engineering (water and sewer 780-496-5444).
- If power service crosses the proposed property line the owner may be required to provide a
 blanket easement in favour of EPCOR Distribution & Transmission Inc. If required, said easement
 shall be registered prior to or concurrent with the final plan (contact EPCOR Land and
 Administration Group at 780-412-3252).





7th Floor, Edmonton Tower 10111 – 104 Avenue NW Edmonton, Alberta T5J 0J4

November 23, 2017

File No. LDA17-0018

Pals Geomatics Corp 10704 - 176 Street NW Edmonton, AB T5S 1G7

ATTENTION: Ben de Jong

RE: Tentative plan of subdivision to create one (1) additional commercial lot from Lot 4, Block 3, Plan

152 0533 located south of Windermere Boulevard and east of Allan Drive NW; AMBLESIDE

This application revises the original approval by adjusting the proposed property line.

The Subdivision by Plan is APPROVED on November 23, 2017, subject to the following conditions:

- 1. that the owner register an easement for cross lot access as shown on Enclosure I. The City shall be a party to the easement; and
- 2. that the owner pay all outstanding property taxes prior to the endorsement of the plan of survey.

Enclosure I is an attachment of the major advisements throughout the subdivision process. Enclosure II is a map of the subdivision and identifies major conditions and advisements of this approval.

Please be advised that the approval is valid for one (1) year from the date on which the subdivision approval is given to the application. An extension beyond that time may be granted by the City of Edmonton.

Please be advised that an appeal may be lodged in accordance to Section 678 of the Municipal Government Act with the Subdivision and Development Appeal Board, 10019 – 103 Avenue NW, Edmonton Alberta, T5J 0G9, within 14 days from the date of the receipt of this decision. The date of receipt of the decision is deemed to be five (5) days from the date the decision is mailed.

If you have further questions, please contact Gilbert Quashie-Sam at gilbert.quashie-sam@edmonton.ca or 780-496-6295.

Regards,

Blair McDowell Subdivision Authority

BM/gq/Posse #239064655-001

Next Steps for Subdivision Approval

- The next step in the subdivision process is to have a legal instrument prepared (ie. Plan of Survey) in order to register the approved subdivision. The legal instrument is then forwarded to the City for endorsement along with the endorsement fee (\$2013.00 - 2017 Fees Schedule) and subsequently released to the applicant for registration at the Land Titles Office.
- That the Subdivision Authority will not endorse the plan of subdivision or other instrument until the appeal period as prescribed by the Municipal Government Act, 2000 has lapsed.

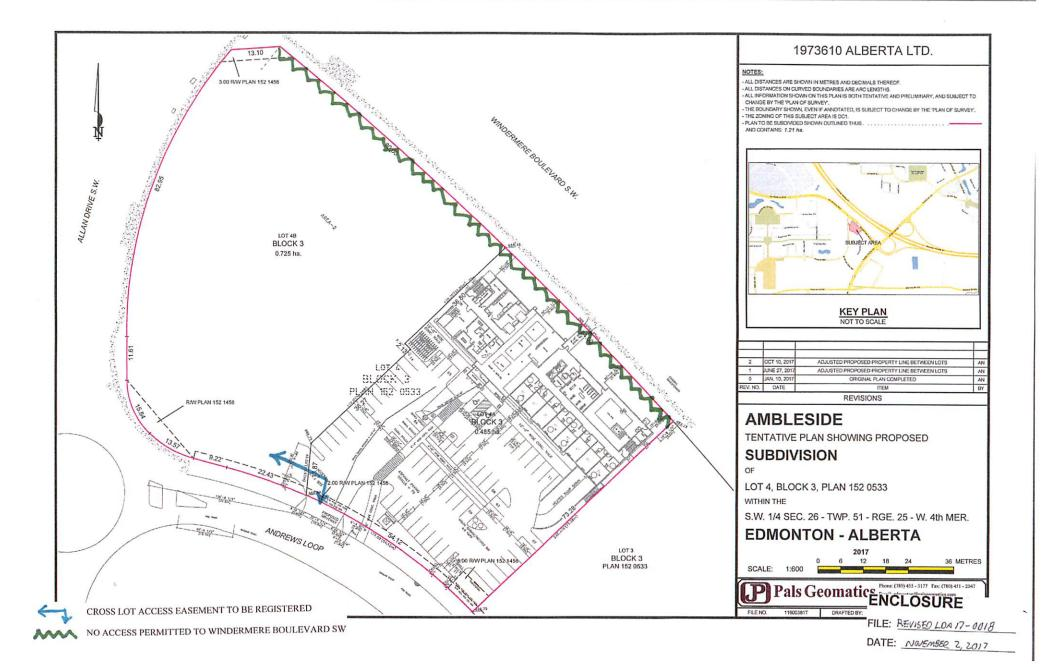
Transportation

• Access will not be permitted to Windermere Boulevard SW as it is an arterial roadway as shown on the enclosure.

Building / Site

• The owner shall ensure that any change in property boundaries does not cause any structures on site to become non-compliant with the Safety Codes Act and Alberta Building Code. Permits may be required for such changes. Please contact 311 for more information.

- The owner is required to make satisfactory arrangements for, and pay all costs associated with separate servicing to each lot, as well as the modification, relocation and/or removal of existing services. For further information, please contact: EPCOR Distribution & Transmission Inc. (780-412-4000), TELUS Communications (Edmonton) Inc. (Real Estate Division [Rights of Way] 780-508-2456), ATCO Gas (780-424-5222) and Drainage Planning and Engineering (water and sewer 780-496-5444).
- If power service crosses the proposed property line the owner may be required to provide a blanket easement in favour of EPCOR Distribution & Transmission Inc. If required, said easement shall be registered prior to or concurrent with the final plan (contact EPCOR Land and Administration Group at 780-412-3252).





7th Floor, Edmonton Tower 10111 – 104 Avenue NW Edmonton, Alberta T5J 0J4

November 23, 2017

File No. LDA17-0287

Pals Geomatics Corp 10704 - 176 Street NW Edmonton, AB T5S 1G7

ATTENTION: Ben de Jong

RE:

Tentative plan of subdivision to create one (1) additional single detached residential lot from Lot

30, Block 4, Plan 2630 KS located south of 91A Avenue NW and west of 141 Street NW;

PARKVIEW

The Subdivision by Plan is APPROVED on November 23, 2017, subject to the following conditions:

- 1. that the final plan of survey shall conform to the attached revised tentative plan; and
- 2. that the owner pay all outstanding property taxes prior to the endorsement of the plan of survey.

Enclosure I is an attachment of the major advisements throughout the subdivision process. Enclosure II is a map of the subdivision and identifies major conditions and advisements of this approval.

Please be advised that the approval is valid for one (1) year from the date on which the subdivision approval is given to the application. An extension beyond that time may be granted by the City of Edmonton.

Please be advised that an appeal may be lodged in accordance to Section 678 of the Municipal Government Act with the Subdivision and Development Appeal Board, 10019 – 103 Avenue NW, Edmonton Alberta, T5J 0G9, within 14 days from the date of the receipt of this decision. The date of receipt of the decision is deemed to be five (5) days from the date the decision is mailed.

If you have further questions, please contact Gilbert Quashie-Sam at gilbert.quashie-sam@edmonton.ca or 780-496-6295.

Regards,

Blair McDowell Subdivision Authority

BM/gq/Posse #252008715-001

Next Steps for Subdivision Approval

- The next step in the subdivision process is to have a legal instrument prepared (ie. Plan of Survey) in order to register the approved subdivision. The legal instrument is then forwarded to the City for endorsement along with the endorsement fee (\$649.00 - 2017 Fees Schedule) and subsequently released to the applicant for registration at the Land Titles Office.
- That the Subdivision Authority will not endorse the plan of subdivision or other instrument until the appeal period as prescribed by the Municipal Government Act, 2000 has lapsed.

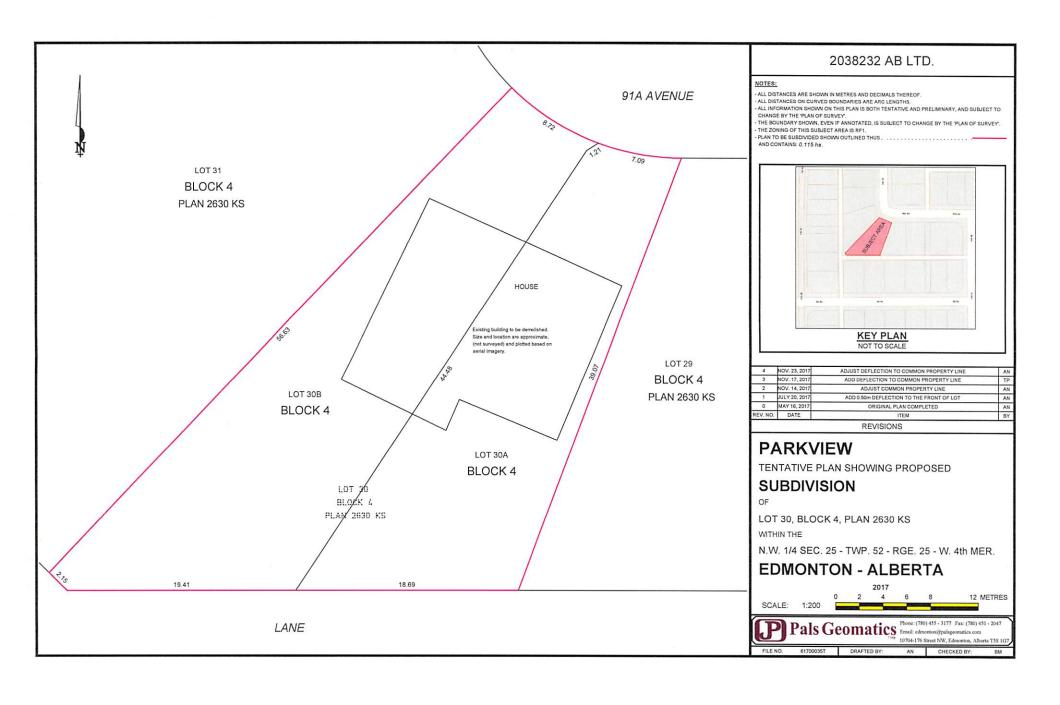
Transportation

- Subdivision of the subject lot will result in the creation of two parcels less than 15.5 m in width and as such, access for future development must be to the adjacent alley in conformance with the Mature Neighbourhood Overlay Sec. 814.3(17) of Zoning Bylaw #12800. There are no boulevard trees adjacent to the site on 91A Avenue.
- There is an existing access to 91A Avenue. Upon redevelopment of proposed Lot 30B, the
 existing residential access to 91A Avenue may require removal. The owner/applicant will be
 required to obtain a Permit to remove the access, available from Development & Zoning
 Services, 2nd Floor, 10111 104 Avenue. Further access details will be reviewed upon
 submission of a detailed site plan or Development Permit application.
- Further details of access will be reviewed upon submission of a detailed site plan or development permit application.

Building / Site

 The owner shall ensure that any change in property boundaries does not cause any structures on site to become non-compliant with the Safety Codes Act and Alberta Building Code. Permits may be required for such changes. Please contact 311 for more information.

- The owner is required to make satisfactory arrangements for, and pay all costs associated with separate servicing to each lot, as well as the modification, relocation and/or removal of existing services. For further information, please contact: EPCOR Distribution & Transmission Inc. (780-412-4000), TELUS Communications (Edmonton) Inc. (Real Estate Division [Rights of Way] 780-508-2456), ATCO Gas (780-424-5222) and Drainage Planning and Engineering (water and sewer 780-496-5444).
- The existing services (water and sanitary) enter the proposed subdivision approximately 26.21 m east of the east property line of the lane east of 142 Street NW. The existing storm service enters the proposed subdivision approximately 7.92 m west of the east property line of Lot 30. As per the Sewers and Waterworks Bylaws, these services cannot cross the proposed property line.
- If power service crosses the proposed property line the owner may be required to provide a
 blanket easement in favour of EPCOR Distribution & Transmission Inc. If required, said easement
 shall be registered prior to or concurrent with the final plan (contact EPCOR Land and
 Administration Group at 780-412-3252).





7th Floor, Edmonton Tower 10111 – 104 Avenue NW Edmonton, Alberta T5J 0J4

November 23, 2017

File No. LDA17-0541

Pals Geomatics Corp. 10704 - 176 Street NW Edmonton, AB T5S 1G7

ATTENTION: Ryan Smith

RE: Tentative plan of subdivision to create one (1) additional single detached residential lot from Lot 13, Block 32, Plan 4064 KS located south of 109 Avenue NW and east of 153 Street NW; **HIGH**

PARK

The Subdivision by Plan is APPROVED on November 23, 2017, subject to the following conditions:

- 1. that the owner obtain a permit to demolish the existing dwelling and garage prior to endorsement of the final plan. Demolition permits can be obtained from Development Services located on the 2nd floor of Edmonton Tower at 10111 104 Avenue NW; and
- 2. that the owner pay all outstanding property taxes prior to the endorsement of the plan of survey.

Enclosure I is an attachment of the major advisements throughout the subdivision process. Enclosure II is a map of the subdivision and identifies major conditions and advisements of this approval.

Please be advised that the approval is valid for one (1) year from the date on which the subdivision approval is given to the application. An extension beyond that time may be granted by the City of Edmonton.

Please be advised that an appeal may be lodged in accordance to Section 678 of the Municipal Government Act with the Subdivision and Development Appeal Board, 10019 – 103 Avenue NW, Edmonton Alberta, T5J 0G9, within 14 days from the date of the receipt of this decision. The date of receipt of the decision is deemed to be five (5) days from the date the decision is mailed.

If you have further questions, please contact Stuart Carlyle at stuart.carlyle@edmonton.ca or 780-496-6068.

Regards,

Blair McDowell
Subdivision Authority

BM/at/Posse #263237982-001 Enclosure(s)

Next Steps for Subdivision Approval

- The next step in the subdivision process is to have a legal instrument prepared (ie. Plan of Survey) in order to register the approved subdivision. The legal instrument is then forwarded to the City for endorsement along with the endorsement fee (\$649.00 2017 Fees Schedule) and subsequently released to the applicant for registration at the Land Titles Office.
- That the Subdivision Authority will not endorse the plan of subdivision or other instrument until the appeal period as prescribed by the Municipal Government Act, 2000 has lapsed.

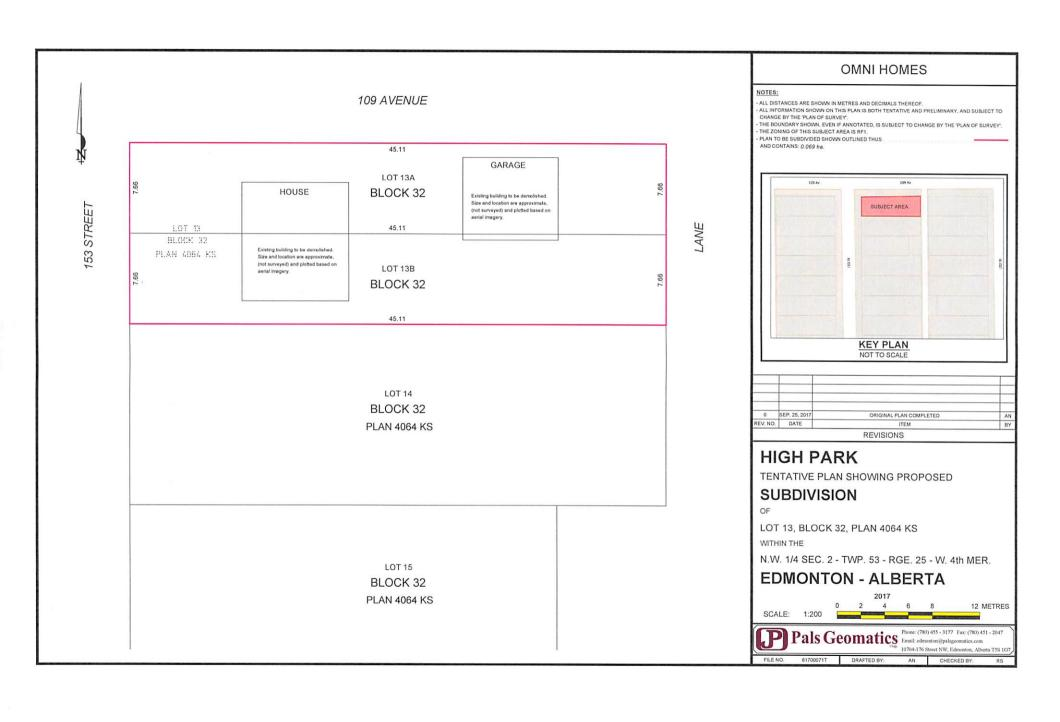
Transportation

- Subdivision of the subject lot will result in the creation of two parcels less than 15.5 m in width and as such, access for future development must be to the adjacent alley in conformance with the Mature Neighbourhood Overlay Sec. 814.3(17) of Zoning Bylaw #12800. There are no boulevard trees adjacent to the site on 153 Street and 109 Avenue.
- There is an existing access to 109 Avenue. Upon redevelopment of proposed Lot 13A, the
 existing residential access to 109 Avenue may require removal. The owner/applicant will be
 required to obtain a Permit to remove the access, available from Development & Zoning
 Services, 2nd Floor, 10111 104 Avenue. Further access details will be reviewed upon
 submission of a detailed site plan or Development Permit application.

Building / Site

 The owner shall ensure that any change in property boundaries does not cause any structures on site to become non-compliant with the Safety Codes Act and Alberta Building Code. Permits may be required for such changes. Please contact 311 for more information.

- The owner is required to make satisfactory arrangements for, and pay all costs associated with separate servicing to each lot, as well as the modification, relocation and/or removal of existing services. For further information, please contact: EPCOR Distribution & Transmission Inc. (780-412-4000), TELUS Communications (Edmonton) Inc. (Real Estate Division [Rights of Way] 780-508-2456), ATCO Gas (780-424-5222) and Drainage Planning and Engineering (water and sewer 780-496-5444).
- The existing services (water and sanitary) enter the proposed subdivision approximately 5.5 m north of the south property line of Lot 13. As per the Sewers and Waterworks Bylaws, these services cannot cross the proposed property line.
- If power service crosses the proposed property line the owner may be required to provide a
 blanket easement in favour of EPCOR Distribution & Transmission Inc. If required, said easement
 shall be registered prior to or concurrent with the final plan (contact EPCOR Land and
 Administration Group at 780-412-3252).





7th Floor, Edmonton Tower 10111 – 104 Avenue NW Edmonton, Alberta T5J 0J4

November 23, 2017

File No. LDA17-0543

Stantec Consulting Ltd. 10160 - 112 Street NW Edmonton, AB T5K 2L6

ATTENTION: Nick Dyjack

RE: Tentative plan of subdivision to create two (2) commercial lots, from Lot 13, Block 20, Plan 132 5271 and Lot 14, Block 20, Plan 132 5272 located south of Mullen Road SW and East of Rabbit Hill Road SW; MACTAGGART

I The Subdivision by Plan is APPROVED on November 23, 2017, subject to the following conditions:

- 1. that the owner register an easement for mutual access as shown on the "Conditions of Approval" map, Enclosure I. The City shall be a party to the easement; and
- 2. that the owner pay all outstanding property taxes prior to the endorsement of the plan of survey.

Enclosure I is a map of the subdivision identifying major conditions of this approval.

Municipal Reserve (MR) for Lot 13, Block 20, Plan 1325271 was addressed by Deferred Reserve Caveat (DRC) with LDA06-0063. The DRC on the parent parcel (the NE 26-51-25-W4M) was subsequently discharged. MR for Lot 14, Block 20, Plan 1325272 was addressed by money in place with LDA11-0376.

Please be advised that the approval is valid for one (1) year from the date on which the subdivision approval is given to the application. An extension beyond that time may be granted by the City of Edmonton.

Please be advised that an appeal may be lodged in accordance to Section 678 of the Municipal Government Act with the Subdivision and Development Appeal Board, 10019 - 103 Avenue NW, Edmonton Alberta, TSJ 0G9, within 14 days from the date of the receipt of this decision. The date of receipt of the decision is deemed to be five (5) days from the date the decision is mailed.

If you have further questions, please contact Kyle Witiw at kyle.witiw@edmonton.ca or 780-442-4308.

Blair McDowell

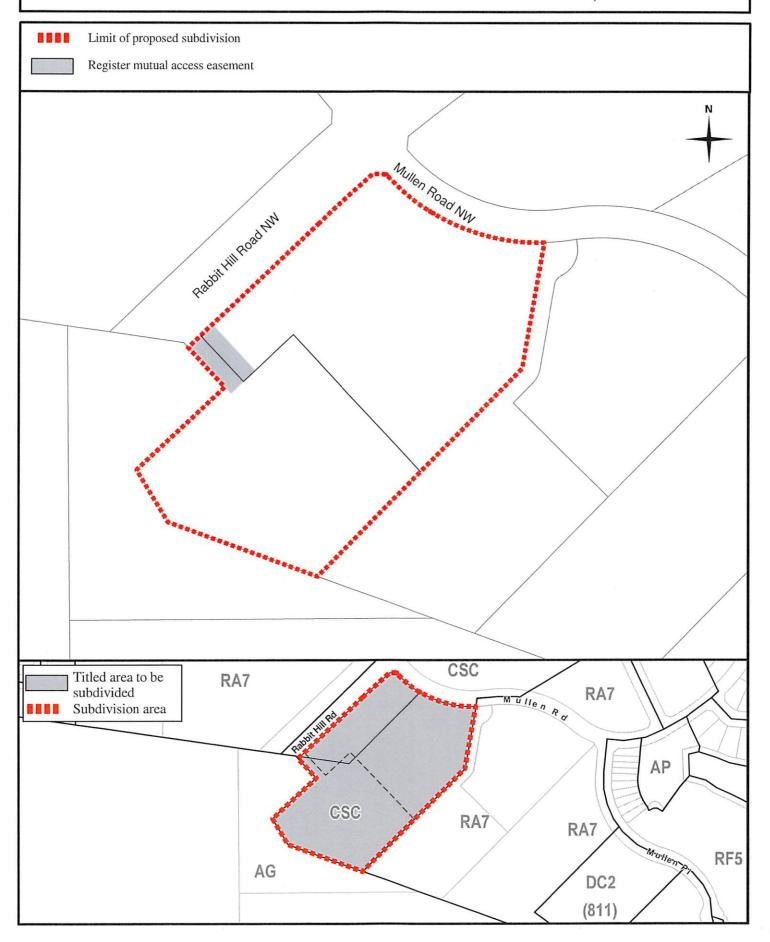
Subdivision Authority

BM/kw/Posse #263690619-001

Enclosure

Regards,

LDA17-0543





7th Floor, Edmonton Tower 10111 – 104 Avenue NW Edmonton, Alberta T5J 0J4

November 23, 2017

File No. LDA17-0573

Hagen Surveys Ltd. 8929 - 20 Street NW Edmonton, AB T6P 1K8

ATTENTION: Roy Maxwell

RE: Tentative plan of subdivision to create one (1) additional single detached residential lot from Lot

17, Block 25, Plan 3875 P, located north of 107 Avenue NW and east of 128 Street NW;

WESTMOUNT

The Subdivision by Plan is APPROVED on November 23, 2017, subject to the following conditions:

- 1. that the final plan of survey shall conform to the attached revised tentative plan; and
- 2. that the owner pay all outstanding property taxes prior to the endorsement of the plan of survey.

Enclosure I is an attachment of the major advisements throughout the subdivision process. Enclosure II is a map of the subdivision and identifies major conditions and advisements of this approval.

Please be advised that the approval is valid for one (1) year from the date on which the subdivision approval is given to the application. An extension beyond that time may be granted by the City of Edmonton.

Please be advised that an appeal may be lodged in accordance to Section 678 of the Municipal Government Act with the Subdivision and Development Appeal Board, 10019 - 103 Avenue NW, Edmonton Alberta, T5J 0G9, within 14 days from the date of the receipt of this decision. The date of receipt of the decision is deemed to be five (5) days from the date the decision is mailed.

If you have further questions, please contact Adam Todd at geraldadam.todd@edmonton.ca or 780-496-8080.

Regards,

Blair McDowell Subdivision Authority

BM/at/Posse #264787970-001

Next Steps for Subdivision Approval

- The next step in the subdivision process is to have a legal instrument prepared (ie. Plan of Survey) in order to register the approved subdivision. The legal instrument is then forwarded to the City for endorsement along with the endorsement fee (\$649.00 - 2017 Fees Schedule) and subsequently released to the applicant for registration at the Land Titles Office.
- That the Subdivision Authority will not endorse the plan of subdivision or other instrument until the appeal period as prescribed by the Municipal Government Act, 2000 has lapsed.

Transportation

- Subdivision of the subject lot will result in the creation of two parcels less than 15.5 m in width
 and as such, access for future development must be to the adjacent alley in conformance with
 the Mature Neighbourhood Overlay Sec. 814.3(17) of Zoning Bylaw #12800. There are boulevard
 trees adjacent to the site on 128 Street.
- Further details of access will be reviewed upon submission of a detailed site plan or development permit application.

- The owner is required to make satisfactory arrangements for, and pay all costs associated with separate servicing to each lot, as well as the modification, relocation and/or removal of existing services. For further information, please contact: EPCOR Distribution & Transmission Inc. (780-412-4000), TELUS Communications (Edmonton) Inc. (Real Estate Division [Rights of Way] 780-508-2456), ATCO Gas (780-424-5222) and Drainage Planning and Engineering (water and sewer 780-496-5444).
- the existing services (water and sanitary) enter the proposed subdivision approximately 7.4 m south of the north property line of Lot 17. As per the Sewers and Waterworks Bylaws, these services cannot cross the proposed property line.
- If power service crosses the proposed property line the owner may be required to provide a blanket easement in favour of EPCOR Distribution & Transmission Inc. If required, said easement shall be registered prior to or concurrent with the final plan (contact EPCOR Land and Administration Group at 780-412-3252).

TENTATIVE PLAN

SHOWING SUBDIVISION OF

LOT 17, BLOCK 25, PLAN 3875 P. RIVER LOT 2, EDMONTON SETTLEMENT

IN THE

THEO. 53-25-4

EDMONTON ALBERTA


SCALE 1:200 2017 N.R. RONSKO, A.L.S. 0 10 5m 5 15

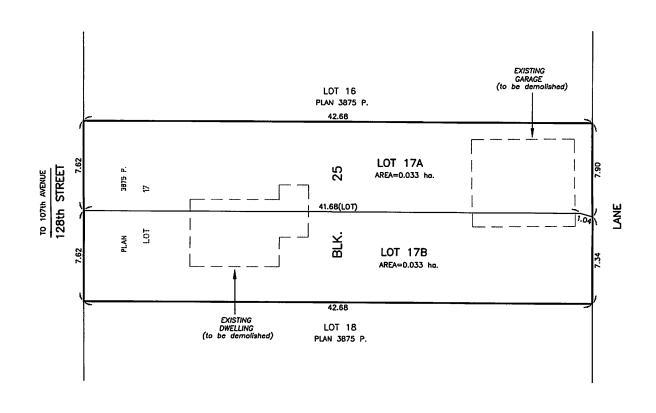


NOTE:

- DISTANCES ARE APPROXIMATE AND ARE IN METRES AND DECIMALS THEREOF.

- AREA DEALT WITH BOUNDED THUS.







7th Floor, Edmonton Tower 10111 – 104 Avenue NW Edmonton, Alberta T5J 0J4

November 23, 2017

File No. LDA17-0576

Hagen Surveys Ltd. 8929 20 Street NW Edmonton, AB T6P 1K8

ATTENTION: Roy Maxwell

RE: Tentative plan of subdivision to create separate titles for a semi-detached dwelling from Lots 8 and 9, Block C, Plan 893 AF, north of 92 Avenue NW and west of 90 Street NW; **BONNIE DOON**

The Subdivision by Plan is APPROVED on November 23, 2017, subject to the following conditions:

- 1. that the owner make satisfactory arrangements with Drainage Planning and Engineering for the provision of separate services (water and sanitary) to the proposed northern lot; and
- 2. that the owner pay all outstanding property taxes prior to the endorsement of the plan of survey.

Enclosure I is an attachment of the major advisements throughout the subdivision process. Enclosure II is a map of the subdivision and identifies major conditions and advisements of this approval.

Please be advised that the approval is valid for one (1) year from the date on which the subdivision approval is given to the application. An extension beyond that time may be granted by the City of Edmonton.

Please be advised that an appeal may be lodged in accordance to Section 678 of the Municipal Government Act with the Subdivision and Development Appeal Board, 10019 – 103 Avenue NW, Edmonton Alberta, T5J 0G9, within 14 days from the date of the receipt of this decision. The date of receipt of the decision is deemed to be five (5) days from the date the decision is mailed.

If you have further questions, please contact Tina Lee at tina.lee@edmonton.ca or 780-496-1758.

Regards,

Blair McDowell

Subdivision Authority

BM/tl/Posse #264861513-001

Next Steps for Subdivision Approval

- The next step in the subdivision process is to have a legal instrument prepared (ie. Plan of Survey) in order to register the approved subdivision. The legal instrument is then forwarded to the City for endorsement along with the endorsement fee (\$649.00 2017 Fees Schedule) and subsequently released to the applicant for registration at the Land Titles Office.
- That the Subdivision Authority will not endorse the plan of subdivision or other instrument until the appeal period as prescribed by the Municipal Government Act, 2000 has lapsed.

- The owner is required to make satisfactory arrangements for, and pay all costs associated with separate servicing to each lot, as well as the modification, relocation and/or removal of existing services. For further information, please contact: EPCOR Distribution & Transmission Inc. (780-412-4000), TELUS Communications (Edmonton) Inc. (Real Estate Division [Rights of Way] 780-508-2456), ATCO Gas (780-424-5222) and Drainage Planning and Engineering (water and sewer 780-496-5444).
- The existing services (water and sanitary) enter the proposed subdivision approximately 7.99 m south of the north property line of Lot 8. As per the Sewers and Waterworks Bylaws, these services cannot cross the proposed property line.
- If power service crosses the proposed property line the owner may be required to provide a
 blanket easement in favour of EPCOR Distribution & Transmission Inc. If required, said easement
 shall be registered prior to or concurrent with the final plan (contact EPCOR Land and
 Administration Group at 780-412-3252).

TENTATIVE PLAN

SHOWING SUBDIVISION OF

LOT 8 & THE NORTH HALF OF LOT 9
BLOCK C, PLAN 893 A.F.

IN THE

S.W.1/4 SEC.34-52-24-4

EDMONTON ALBERTA

SCALE 1:200 2017 N.R. RONSKO, A.L.S.

0 10

m 5 15r

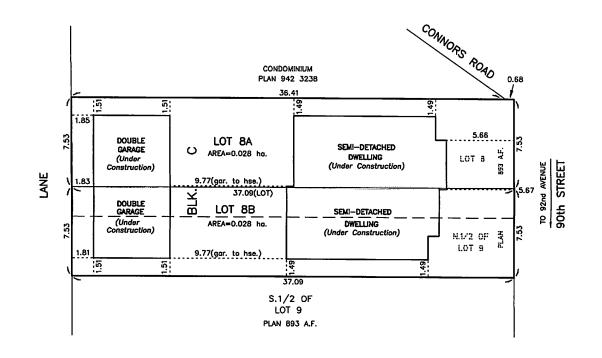


NOTE:

— DISTANCES ARE APPROXIMATE AND ARE IN METRES AND DECIMALS THEREOF.

— AREA DEALT WITH BOUNDED THUS.

HAGEN SURVEYS (1982) LTD. 8929-20 STREET, EDMONTON. Ph: 464-5506		
SURVEYOR'S STAMP	DRAWN BY: S.C.	
P 052 HAGEN SURVEYS (1982) LTD.	CALC'D. BY: S.C.	
	DATE: OCTOBER 17, 2017 REVISED: -	
	FILE NO. 17S0980	
	DWG.NO. 17S0980T	





7th Floor, Edmonton Tower 10111 – 104 Avenue NW Edmonton, Alberta T5J 0J4

November 23, 2017

File No. LDA17-0578

Hagen Surveys Ltd. 8929 20 Street NW Edmonton, AB T6P 1K8

ATTENTION: Roy Maxwell

RE:

Tentative plan of subdivision to create one (1) additional single detached residential lot from Lot 14. Block 23, Plan RN46, located north of 114 Avenue NW and east of 123 Street NW;

INGLEWOOD

The Subdivision by Plan is APPROVED on November 23, 2017, subject to the following conditions:

- 1. that the owner obtain a permit to demolish the existing dwelling and garage prior to endorsement of the final plan. Demolition permits can be obtained from Development Services located on the 2nd floor of Edmonton Tower at 10111 104 Avenue NW; and
- 2. that the owner pay all outstanding property taxes prior to the endorsement of the plan of survey.

Enclosure I is an attachment of the major advisements throughout the subdivision process. Enclosure II is a map of the subdivision and identifies major conditions and advisements of this approval.

Please be advised that the approval is valid for one (1) year from the date on which the subdivision approval is given to the application. An extension beyond that time may be granted by the City of Edmonton.

Please be advised that an appeal may be lodged in accordance to Section 678 of the Municipal Government Act with the Subdivision and Development Appeal Board, 10019 – 103 Avenue NW, Edmonton Alberta, T5J 0G9, within 14 days from the date of the receipt of this decision. The date of receipt of the decision is deemed to be five (5) days from the date the decision is mailed.

If you have further questions, please contact Tina Lee at tina.lee@edmonton.ca or 780-496-1758.

Regards,

Blair McDowell
Subdivision Authority

BM/tl/Posse #264896081-001

Next Steps for Subdivision Approval

- The next step in the subdivision process is to have a legal instrument prepared (ie. Plan of Survey) in order to register the approved subdivision. The legal instrument is then forwarded to the City for endorsement along with the endorsement fee (\$649.00 - 2017 Fees Schedule) and subsequently released to the applicant for registration at the Land Titles Office.
- That the Subdivision Authority will not endorse the plan of subdivision or other instrument until the appeal period as prescribed by the Municipal Government Act, 2000 has lapsed.

Transportation

- Subdivision of the subject lot will result in the creation of two parcels less than 15.5 m in width
 and as such, access for future development must be to the adjacent alley in conformance with
 the Mature Neighbourhood Overlay Sec. 814.3(17) of Zoning Bylaw #12800. There are boulevard
 trees adjacent to the site on 123 Street.
- Further details of access will be reviewed upon submission of a detailed site plan or development permit application.

- The owner is required to make satisfactory arrangements for, and pay all costs associated with separate servicing to each lot, as well as the modification, relocation and/or removal of existing services. For further information, please contact: EPCOR Distribution & Transmission Inc. (780-412-4000), TELUS Communications (Edmonton) Inc. (Real Estate Division [Rights of Way] 780-508-2456), ATCO Gas (780-424-5222) and Drainage Planning and Engineering (water and sewer 780-496-5444).
- The existing services (water and sanitary) enter the proposed subdivision approximately 2.4 m south of the north property line of Lot 14. As per the Sewers and Waterworks Bylaws, these services cannot cross the proposed property line.
- If power service crosses the proposed property line the owner may be required to provide a blanket easement in favour of EPCOR Distribution & Transmission Inc. If required, said easement shall be registered prior to or concurrent with the final plan (contact EPCOR Land and Administration Group at 780-412-3252).

TENTATIVE PLAN

SHOWING SUBDIVISION OF

LOT 14, BLOCK 23, PLAN RN46

IN THE

S.W.1/4 SEC.7-53-24-4

EDMONTON ALBERTA

SCALE 1:200 2017 N.R. RONSKO, A.L.S.


0 10
5 15

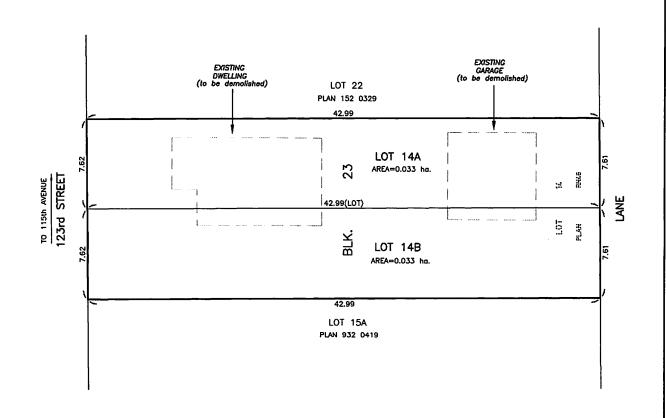


NOTE:

— DISTANCES ARE APPROXIMATE AND ARE IN METRES AND DECIMALS THEREOF.

— AREA DEALT WITH BOUNDED THUS.







7th Floor, Edmonton Tower 10111 – 104 Avenue NW Edmonton, Alberta T5J 0J4

November 23, 2017

File No. LDA17-0583

Hagen Surveys Ltd. 8929 - 20 Street NW Edmonton, AB T6P 1K8

ATTENTION: Roy Maxwell

RE: Tentative plan of subdivision to create separate titles for a semi-detached dwelling from Lot T, Block 19, Plan 426 HW, located north of 73 Avenue NW and east of 96 Street NW; **RITCHIE**

The Subdivision by Plan is APPROVED on November 23, 2017, subject to the following conditions:

- 1. that the owner enter into a Servicing Agreement with the City of Edmonton for the payment of the applicable Permanent Area Contributions, pursuant to Section 655 of the Municipal Government Act (Susana Maki (780) 423-6889);
- 2. that the owner make satisfactory arrangements with Drainage Planning and Engineering for the provision of separate services (water and sanitary) to the proposed western lot;
- 3. that the owner pay all outstanding property taxes prior to the endorsement of the plan of survey.

Enclosure I is an attachment of the major advisements throughout the subdivision process. Enclosure II is a map of the subdivision and identifies major conditions and advisements of this approval.

Please be advised that the approval is valid for one (1) year from the date on which the subdivision approval is given to the application. An extension beyond that time may be granted by the City of Edmonton.

Please be advised that an appeal may be lodged in accordance to Section 678 of the Municipal Government Act with the Subdivision and Development Appeal Board, 10019 – 103 Avenue NW, Edmonton Alberta, T5J 0G9, within 14 days from the date of the receipt of this decision. The date of receipt of the decision is deemed to be five (5) days from the date the decision is mailed.

If you have further questions, please contact Marco Beraldo at marco.beraldo@edmonton.ca or 780-496-6092.

Regards,

Blair McDowell
Subdivision Authority

BM/mb/Posse #265168661-001

Next Steps for Subdivision Approval

- The next step in the subdivision process is to have a legal instrument prepared (ie. Plan of Survey) in order to register the approved subdivision. The legal instrument is then forwarded to the City for endorsement along with the endorsement fee (\$649.00 - 2017 Fees Schedule) and subsequently released to the applicant for registration at the Land Titles Office.
- That the Subdivision Authority will not endorse the plan of subdivision or other instrument until the appeal period as prescribed by the Municipal Government Act, 2000 has lapsed.

Building / Site

• The owner shall ensure that any change in property boundaries does not cause any structures on site to become non-compliant with the Safety Codes Act and Alberta Building Code. Permits may be required for such changes. Please contact 311 for more information.

- The owner is required to make satisfactory arrangements for, and pay all costs associated with separate servicing to each lot, as well as the modification, relocation and/or removal of existing services. For further information, please contact: EPCOR Distribution & Transmission Inc. (780-412-4000), TELUS Communications (Edmonton) Inc. (Real Estate Division [Rights of Way] 780-508-2456), ATCO Gas (780-424-5222) and Drainage Planning and Engineering (water and sewer 780-496-5444).
- The existing services (water and sanitary) enter the proposed subdivision approximately 8.0 m east of the west property line of Lot T. As per the Sewers and Waterworks Bylaws, these services cannot cross the proposed property line.
- If power service crosses the proposed property line the owner may be required to provide a
 blanket easement in favour of EPCOR Distribution & Transmission Inc. If required, said easement
 shall be registered prior to or concurrent with the final plan (contact EPCOR Land and
 Administration Group at 780-412-3252).

TENTATIVE PLAN


SHOWING SUBDIVISION OF

LOT T, BLOCK 19, PLAN 426 H.W.

IN THE

N.E.1/4 SEC.21-52-24-4

EDMONTON ALBERTA

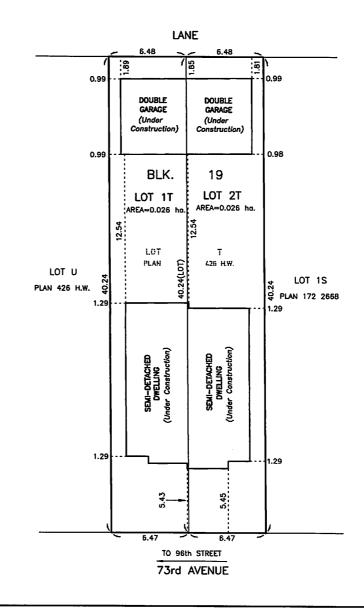


NOTE:

- DISTANCES ARE APPROXIMATE AND ARE IN METRES AND DECIMALS THEREOF.

- AREA DEALT WITH BOUNDED THUS.

HAGEN SURVEYS (1982) LTD. 8929-20 STREET, EDMONTON. Ph: 464-5508		
SURVEYOR'S STAMP SURVEYOR'S P 052 HAGEN SURVEYS	DRAWN BY: S.C.	
	CALC'D. BY: S.C.	
	DATE: OCTOBER 20, 2017 REVISED: —	
(1982) LTD.	FILE NO. 16C0784	
	DWG.NO. 16C0784T	





7th Floor, Edmonton Tower 10111 – 104 Avenue NW Edmonton, Alberta T5J 0J4

November 23, 2017

File No. LDA17-0595

Hagen Surveys Ltd. 8929 - 20 Street NW Edmonton, AB T6P 1K8

ATTENTION: Roy Maxwell

RE:

Tentative plan of subdivision to create one (1) additional single detached residential lot from Lots 18 - 20, Block 36, Plan 8119 AH located north of 122 Avenue NW and east of 46 Street NW; BERGMAN

The Subdivision by Plan is APPROVED on November 23, 2017, subject to the following conditions:

- 1. that the owner enter into a Servicing Agreement with the City of Edmonton for the payment of the applicable Permanent Area Contributions, pursuant to Section 655 of the Municipal Government Act (contact Alannah Webb at 780-442-2503); and
- 2. that the owner pay all outstanding property taxes prior to the endorsement of the plan of survey.

Enclosure I is an attachment of the major advisements throughout the subdivision process. Enclosure II is a map of the subdivision and identifies major conditions and advisements of this approval.

Please be advised that the approval is valid for one (1) year from the date on which the subdivision approval is given to the application. An extension beyond that time may be granted by the City of Edmonton.

Please be advised that an appeal may be lodged in accordance to Section 678 of the Municipal Government Act with the Subdivision and Development Appeal Board, 10019 - 103 Avenue NW, Edmonton Alberta, TSJ 0G9, within 14 days from the date of the receipt of this decision. The date of receipt of the decision is deemed to be five (5) days from the date the decision is mailed.

If you have further questions, please contact Adam Todd at geraldadam.todd@edmonton.ca or 780-496-8080.

Regards,

Blair McDowell Subdivision Authority

BM/at/Posse #265421023-001

Next Steps for Subdivision Approval

- The next step in the subdivision process is to have a legal instrument prepared (ie. Plan of Survey) in order to register the approved subdivision. The legal instrument is then forwarded to the City for endorsement along with the endorsement fee (\$649.00 - 2017 Fees Schedule) and subsequently released to the applicant for registration at the Land Titles Office.
- That the Subdivision Authority will not endorse the plan of subdivision or other instrument until the appeal period as prescribed by the Municipal Government Act, 2000 has lapsed.

Transportation

- Subdivision of the subject lot will result in the creation of two parcels less than 15.5 m in width
 and as such, access for future development must be to the adjacent alley in conformance with
 the Mature Neighbourhood Overlay Sec. 814.3(17) of Zoning Bylaw #12800. There are boulevard
 trees adjacent to the site on 46 Street.
- Further details of access will be reviewed upon submission of a detailed site plan or development permit application.

- The owner is required to make satisfactory arrangements for, and pay all costs associated with separate servicing to each lot, as well as the modification, relocation and/or removal of existing services. For further information, please contact: EPCOR Distribution & Transmission Inc. (780-412-4000), TELUS Communications (Edmonton) Inc. (Real Estate Division [Rights of Way] 780-508-2456), ATCO Gas (780-424-5222) and Drainage Planning and Engineering (water and sewer 780-496-5444).
- The existing services (water and sanitary) enter the proposed subdivision approximately 4.6 m south of the north property line of Lot 19. As per the Sewers and Waterworks Bylaws, these services cannot cross the proposed property line.
- If power service crosses the proposed property line the owner may be required to provide a blanket easement in favour of EPCOR Distribution & Transmission Inc. If required, said easement shall be registered prior to or concurrent with the final plan (contact EPCOR Land and Administration Group at 780-412-3252).

TENTATIVE PLAN

SHOWING SUBDIVISION OF

LOT 18, LOT 19 & LOT 20 BLOCK 36, PLAN 8119 A.H.

IN THE

S.W.1/4 SEC.13-53-24-4

EDMONTON ALBERTA





NOTE:

- DISTANCES ARE APPROXIMATE AND ARE IN METRES AND DECIMALS THEREOF.

- AREA DEALT WITH BOUNDED THUS.

HAGEN SURVEYS (1982) LTD. 8929-20 STREET, EDMONTON. Ph: 464-5506		
SURVEYOR'S STAMP	DRAWN BY: S.C.	
LIND SURVEYORS TO PERMIT MARCH	CALC'D. BY: S.C.	
P 052 HAGEN SURVEYS (1882) LTD.	DATE: OCTOBER 24, 2017 REVISED: —	
	FILE NO. 17S0998	
	DWG.NO. 17S0998T	

