Thursday, November 2, 2017 10:00 am.



**PLACE: ET 6 MR NW 06-127** 

# SUBDIVISION AUTHORITY MINUTES MEETING NO. 44

PRESEN	NT Blair McDowe	ll, Chief Subdivision Officer		
1.	ADOPTION OF AGEN	DA		
MOVED		Blair McDowell		
		That the Subdivision Authority Agenda for the Novembe adopted.	nber 2, 2017 meeting	
FOR THE MOTION		Blair McDowell	CARRIED	
2.	ADOPTION OF MINU	TES		
MOVED		Blair McDowell		
		That the Subdivision Authority Minutes for the October 26, 2017 meeting be adopted.		
FOR THE MOTION		Blair McDowell	CARRIED	
3.	OLD BUSINESS			
4.	NEW BUSINESS			
1.	LDA16-0556	Tentative plan of subdivision to create 53 single detached residential lots and 12 semi-detached residential lots, from the NE 21-51-25-W4M located south of Hiller Road SW and west of 170 Street SW; <b>KESWICK</b>		
	236344644-001			
MOVED		Blair McDowell		
		That the application for subdivision be Approved.		
FOR THE MOTION		Blair McDowell	CARRIED	
2.	LDA15-0450	REVISION of conditionally approved plan of subdivision to create 24 single		
	179367600-001	detached residential lots and 34 semi-detached residential Block 1, Plan 172 1102, located north of 151 Avenue N Trail NW; <b>FRASER</b>		
MOVED		Blair McDowell	Ÿ	
		That the application for subdivision be Approved as Amended.		
FOR THE MOTION		Blair McDowell	CARRIED	

	T T			
3.	LDA15-0449 179364313-001	REVISION of conditionally approved plan of subdivision to create 52 single family residential lots from Lot 1, Block 1, Plan 162 2160, located north of 151 Avenue NW and west of Victoria Trail NW; <b>KIRKNESS</b>		
MOVED	*	Blair McDowell		
		That the application for subdivision be Approved as Amended.		
FOR THE MOTION		Blair McDowell	CARRIED	
4.	LDA15-0036 166839754-001	REVISION of conditionally approved plan of subdivision to create 11 single family residential lots from Lot 1, Block 1, Plan 162 2160, located north of 151 Avenue NW and west of Victoria Trail NW; <b>KIRKNESS</b>		
MOVED		Blair McDowell		
		That the application for subdivision be Approved as Amended.		
FOR THE MOTION		Blair McDowell	CARRIED	
5.	LDA17-0488 261058195-001	Tentative plan of subdivision to create one (1) additional single detached residential lot from Lot 13, Block 50, Plan 3769 HW, located east of 152 Street NW and north of 92 Avenue NW; <b>SHERWOOD</b>		
MOVED		Blair McDowell		
		That the application for subdivision be Approved.		
FOR THE MOTION		Blair McDowell	CARRIED	
6.	LDA17-0505 261710760-001	Tentative plan of subdivision to create one (1) addit residential lot from Lot 5, Block 9, Plan 3543 HW Avenue NW and east of 105A Street NW; ALLENDA	located south of 66	
MOVED		Blair McDowell		
		That the application for subdivision be Approved.		
FOR THE MOTION		Blair McDowell	CARRIED	
7.	LDA17-0517 262592162-001	Tentative plan of subdivision to create one (1) additional single detached residential lot from Lot 20, Block 11, Plan 4629 KS located south of Valleyview Crescent NW and west of 138 Street NW; <b>PARKVIEW</b>		
MOVED		Blair McDowell		
		That the application for subdivision be Approved.		
FOR THE MOTION		Blair McDowell	CARRIED	
8.	LDA17-0528 259142318-001	Tentative plan of subdivision to create one (1) additional single detached residential lot from Lot 20, Block 38, Plan RN 46 located south of 118 Avenue NW and east of 123 Street NW; <b>INGLEWOOD</b>		
MOVED		Blair McDowell		
		That the application for subdivision be Approved.		

FOR THE MOTION		Blair McDowell	CARRIED			
9.	LDA17-0531 263103290-001	Tentative plan of subdivision to create one (1) additional single detached residential lot from Lot 6, Block 4, Plan 2874 P, located north of 88 Avenue and east of 94 Street; <b>BONNIE DOON</b>				
MOVED		Blair McDowell				
		That the application for subdivision be Approved.				
FOR THE MOTION		Blair McDowell	CARRIED			
10.	LDA17-0537 263219352-001	Tentative plan of subdivision to create one (1) additional single detached residential lot from Lot 3, Block 26, Plan 3875 P, located north of 107 Avenue NW and west of 128 Street NW; <b>WESTMOUNT</b>				
MOVED		Blair McDowell				
		That the application for subdivision be Approved.				
FOR THE MOTION		Blair McDowell	CARRIED			
11.	LDA17-0539 259193888-001	Tentative plan of subdivision to create separate titles for a semi-detached dwelling from Lots 22 and 23, Block 48, Plan 6800 AK, located south of 104 Avenue NW and west of 82 Street NW; <b>FOREST HEIGHTS</b>				
MOVED		Blair McDowell				
		That the application for subdivision be Approved.				
FOR THE MOTION		Blair McDowell	CARRIED			
12.	LDA17-0546 262999328-001	Tentative plan of subdivision to create one (1) additional single detached residential lot from Lot 3, Block 14A, Plan 264 RS, located south of 78 Avenue NW and west of 154A Street NW; RIO TERRACE				
MOVED		Blair McDowell				
		That the application for subdivision be Approved.				
FOR THE MOTION		Blair McDowell	CARRIED			
13.	LDA17-0547 263179157-001	Tentative plan of subdivision to create one (1) additional single detached residential lot from Lot 27, Block 41, Plan 5782 NY, located north of 150 Avenue NW and east of 60 Street NW; <b>MCLEOD</b>				
MOVED		Blair McDowell				
		That the application for subdivision be Approved.				
FOR THE MOTION		Blair McDowell	CARRIED			
5.	ADJOURMENT	1				
			The meeting adjourned at 10:30 a.m.			



7th Floor, Edmonton Tower 10111 – 104 Avenue NW Edmonton, Alberta T5J 0J4

November 2, 2017

File No. LDA16-0556

IBI Group 300, 10830 Jasper Avenue NW Edmonton, AB T5J 2B3

ATTENTION: Mark Michniak

RE: Tentative plan of subdivision to create 53 single detached residential lots and 12 semi-detached residential lots, from the NE 21-51-25-W4M located south of Hiller Road SW and west of 170 Street SW; **KESWICK** 

## I The Subdivision by Plan is APPROVED on November 2, 2017, subject to the following conditions:

- that the owner provide Municipal Reserve (MR) in the amount of 0.635 ha by a Deferred Reserve Caveat registered against the Lot 2, Block 1, Plan 152 2487 pursuant to Section 669 of the Municipal Government Act;
- 2. that the owner enter into a Servicing Agreement with the City of Edmonton pursuant to Section 655 of the Municipal Government Act;
- 3. that the owner prepare the necessary plans and documentation to grant new or carry forward existing easements and restrictive covenants in favour of the City of Edmonton, EPCOR Distribution & Transmission Inc., EPCOR Water Services Inc. and Epcor Drainage Services Inc., as required by the aforementioned agencies or shown on the engineering drawings that are deemed to be part of the Servicing Agreement; and
- 4. that the owner pay all outstanding property taxes prior to the endorsement of the plan of survey.

## II That the Servicing Agreement required in Clause I (2) contain, among other things, the following:

- that the owner pay all servicing costs, assessments, roadway modification costs (including but not limited to sidewalk, shared use path and/or transit infrastructure), construction costs and inspection costs required by this subdivision;
- 2. that the owner pay all costs specified in the Servicing Agreement prior to endorsement of the plan of survey;
- 3. that the owner pay the Drainage Assessments applicable to this subdivision;
- 4. that the owner pay the Arterial Roadway Assessments applicable to this subdivision;

- 5. that the owner submits an Erosion and Sediment Control (ESC) Plan specific for this development and for implementation during and after construction in accordance with the City of Edmonton ESC Guidelines and Field Manual;
- 6. that the owner submits detailed engineering drawings and technical studies in accordance with the City of Edmonton Design and Construction Standards and to the satisfaction of the City Departments and affected utility agencies;
- 7. that the owner constructs Kelly Circle SW to an approved Complete Streets cross-section, including a sidewalk to one side, to the satisfaction of Subdivision and Development Coordination, as shown on the "Conditions of Approval" map, Enclosure I;
- 8. that the owner constructs a 1.5 m concrete sidewalk with lighting, and bollards, within the walkway with connections to adjacent paths, to the satisfaction of Subdivision and Development Coordination, as shown on the "Conditions of Approval" map, Enclosure I;
- 9. that the owner pay for the installation of traffic signals, as shown on the "Conditions of Approval" map, Enclosure I. The City of Edmonton shall complete the signal design, and the City's Electrical Services Contractor must install the signals as per the agreement between the City of Edmonton and the Electrical Services Contractor. The timing of the traffic signals installation will be at the direction of Transportation Operations. If traffic signals are not deemed warranted by Transportation Operations within 5 years of signing the Servicing Agreement, the owner will be required to provide payment to the City of Edmonton for the installation of traffic signals at that time to fulfill this obligation;
- 10. that the engineering drawings include identification of the abandoned well site, demonstrating that a 4 m drive aisle will be available should the 10 m x 15 m working area be occupied due to well repairs, as shown on the "Conditions of Approval" map, Enclosure I;
- 11. that the owner construct a 1.8 m noise attenuation fence contained wholly within private property, in conformance with the submitted noise study, for all lots backing onto Hiller Road SW, to the satisfaction of Subdivision and Development Coordination, as shown on the "Conditions of Approval" map, Enclosure I;
- 12. that the owner construct all fences wholly on privately-owned lands, to the satisfaction of Subdivision and Development Coordination, as shown on the "Conditions of Approval" map, Enclosure I; and
- 13. that the owner is responsible for the landscape design and construction within the road rights of way and walkway, to the satisfaction of City Departments and affected utility agencies.

Enclosure I is a map of the subdivision identifying major conditions of this approval.

Municipal Reserve for the NE 21-51-25-W4M in the amount of 0.635 ha DRC 172 076 299 will be transferred to Lot 2, Block 1, Plan 152 2487.

Please be advised that the approval is valid for one (1) year from the date on which the subdivision approval is given to the application. An extension beyond that time may be granted by the City of Edmonton.

File No. LDA16-0556 2 of 3

Please be advised that an appeal may be lodged in accordance to Section 678 of the Municipal Government Act with the Subdivision and Development Appeal Board, 10019 - 103 Avenue NW, Edmonton Alberta, T5J 0G9, within 14 days from the date of the receipt of this decision. The date of receipt of the decision is deemed to be five (5) days from the date the decision is mailed.

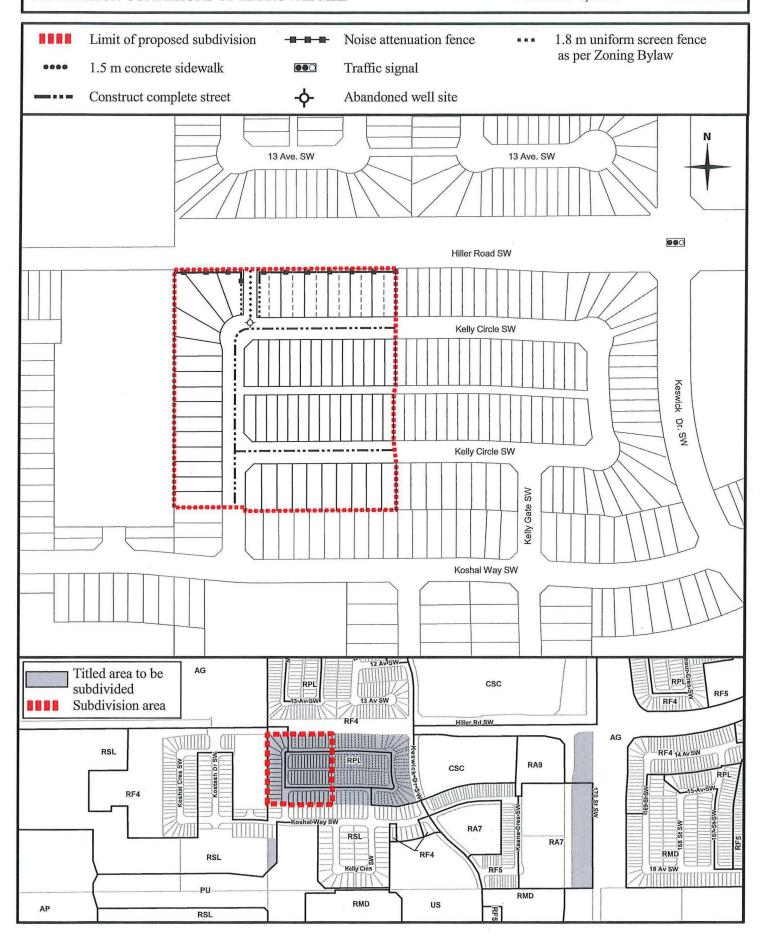
If you have further questions, please contact Marco Beraldo at marco.beraldo@edmonton.ca or 780-496-6092.

Regards,

Blair McDowell Subdivision Authority

BM/mb/Posse #236344644-001

**Enclosure** 





7th Floor, Edmonton Tower 10111 – 104 Avenue NW Edmonton, Alberta T5J 0J4

November 2, 2017

File No. LDA15-0450

Scheffer Andrew Limited 12204 - 145 Street NW Edmonton, AB T5L 4V7

ATTENTION: Aime Stewart

RE: REVISION of conditionally approved plan of subdivision to create 24 single detached residential lots and 34 semi-detached residential lots, from Lot 2, Block 1, Plan 172 1102, located north of 151 Avenue NW and east of Victoria Trail NW; FRASER

The application has revised the number of single detached residential lots by increasing them from 22 to 24 lots.

## I The Subdivision by Plan is APPROVED on November 2, 2017, subject to the following conditions:

- 1. that the owner provide Municipal Reserve (MR) in the amount of 2.9 ha by a Deferred Reserve Caveat registered against the remainder of Block Y, Plan 7733 AM pursuant to Section 669 of the Municipal Government Act;
- 2. that the owner enter into a Servicing Agreement with the City of Edmonton pursuant to Section 655 of the Municipal Government Act;
- 3. that the owner prepare the necessary plans and documentation to grant new or carry forward existing easements and restrictive covenants in favour of the City of Edmonton, EPCOR Distribution & Transmission Inc., and EPCOR Water Services Inc., as required by the aforementioned agencies or shown on the engineering drawings that are deemed to be part of the Servicing Agreement;
- 4. that the approved subdivisions LDA15-0449 be registered prior to or concurrent with this application for necessary underground utilities;
- 5. that LDA17-0483 to amend the Edmonton Zoning Bylaw shall be approved prior to the endorsement of the plan of survey;
- 6. that the owner register a berm and fence restrictive covenant and easement in favour of the City of Edmonton against the lots backing onto 153 Avenue NW and the Victoria Trail intersection, to protect the integrity of the bern, as shown on the "Conditions of Approval" map, Enclosure I; and
- 7. that the owner pay all outstanding property taxes prior to the endorsement of the plan of survey.

## II That the Servicing Agreement required in Clause I (2) contain, among other things, the following:

- 1. that the owner pay all servicing costs, assessments, roadway modification costs (including but not limited to sidewalk, shared use path and/or transit infrastructure), construction costs and inspection costs required by this subdivision;
- 2. that the owner pay all costs specified in the Servicing Agreement prior to endorsement of the plan of survey;
- 3. that the owner pay the Drainage Assessments applicable to this subdivision;
- 4. that the owner submits an Erosion and Sediment Control (ESC) Plan specific for this development and for implementation during and after construction in accordance with the City of Edmonton ESC Guidelines and Field Manual;
- 5. that the owner submits detailed engineering drawings and technical studies in accordance with the City of Edmonton Design and Construction Standards and to the satisfaction of the City Departments and affected utility agencies;
- 6. that the owner shall resubmit engineering drawings, subject to the extent of the proposed revisions, to the satisfaction of Development Servicing Agreements;
- 7. that the engineering drawings include the local roadway to an urban local standard, to the satisfaction of Subdivision and Development Coordination, as shown on the "Conditions of Approval" map, Enclosure I;
- 8. that the owner constructs a 1.5 m concrete sidewalk with lighting, and bollards, within the walkway, to the satisfaction of Subdivision and Development Coordination, as shown on the "Conditions of Approval" map, Enclosure I;
- 9. that the owner constructs an offsite watermain extension, to the satisfaction of EPCOR Water Services Inc., as shown on the "Conditions of Approval" map, Enclosure I;
- 10. that the owner construct a 1 m berm centered on property line and 1.8 m noise attenuation fence contained wholly within private property, as per the City of Edmonton Roadway Design Standard Drawing #5205, for all lots backing onto 153 AVenue NW and the Victoria Trail NW intersection, to the satisfaction of Subdivision and Development Coordination, as shown on the "Conditions of Approval" map, Enclosure I;
- 11. that the owner construct 1.8 m noise attenuation fence contained wholly within private property, as per the City of Edmonton Roadway Design Standard Drawing #5205, for all lots backing onto Victoria Trail NW, to the satisfaction of Subdivision and Development Coordination, as shown on the "Conditions of Approval" map, Enclosure I;
- 12. that the owner construct all fences wholly on privately-owned lands, to the satisfaction of Subdivision and Development Coordination, as shown on the "Conditions of Approval" map, Enclosure I; and

File No. LDA15-0450 2 of 3

13. that the owner is responsible for the landscape design and construction within road rights of way and walkways to the satisfaction of City Departments and affected utility agencies.

Enclosure I is a map of the subdivision identifying major conditions of this approval.

MR for Block Y, Plan 7733 AM in the amount of 2.9 ha is being provided by a Deferred Reserve Caveat with this subdivision or LDA15-0449, whichever comes first.

Please be advised that this revision is not an extension of the approval and is valid for one (1) year from the date on which the subdivision approval was given to the original application. An extension beyond that time may be granted by the City of Edmonton.

Please be advised that an appeal may be lodged in accordance to Section 678 of the Municipal Government Act with the Subdivision and Development Appeal Board, 10019 – 103 Avenue NW, Edmonton Alberta, T5J 0G9, within 14 days from the date of the receipt of this decision. The date of receipt of the decision is deemed to be five (5) days from the date the decision is mailed.

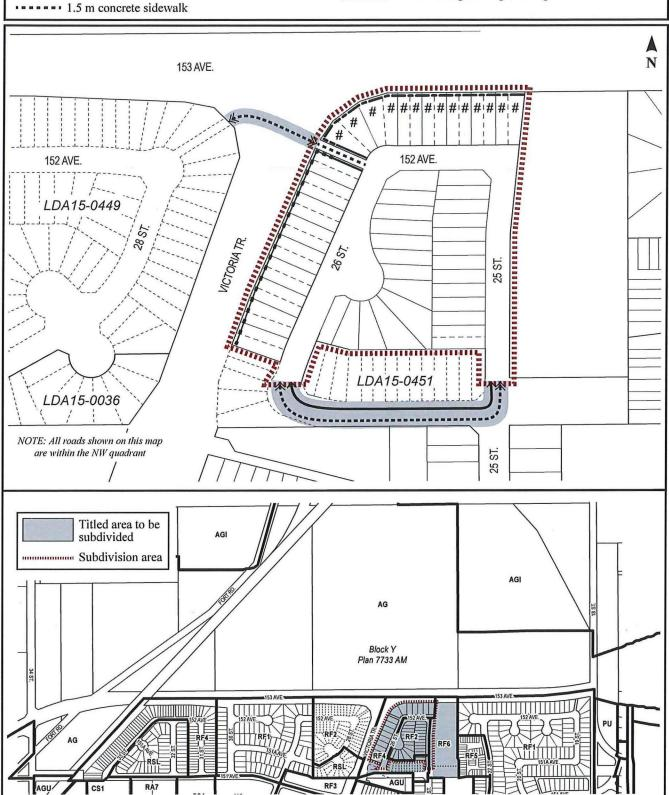
If you have further questions, please contact Stephanie Mah at stephanie.mah@edmonton.ca or 780-442-5387.

Regards,

Blair McDowell
Subdivision Authority

BM/sm/Posse #179367600-001

Enclosure





7th Floor, Edmonton Tower 10111 – 104 Avenue NW Edmonton, Alberta T5J 0J4

November 2, 2017

File No. LDA15-0449

Scheffer Andrew Limited 12204 - 145 Street NW Edmonton, AB T5L 4V7

ATTENTION: Aime Stewart

RE: REVISION of conditionally approved plan of subdivision to create 52 single family residential lots from Lot 1, Block 1, Plan 162 2160, located north of 151 Avenue NW and west of Victoria Trail NW; KIRKNESS

The application has revised the number of single detached residential lots by increasing them from 50 to 52 lots.

#### I The Subdivision by Plan is APPROVED on November 2, 2017, subject to the following conditions:

- 1. that the owner provide Municipal Reserve (MR) in the amount of 2.9 ha by a Deferred Reserve Caveat registered against the remainder of Block Y, Plan 7733 AM pursuant to Section 669 of the Municipal Government Act;
- 2. that the owner enter into a Servicing Agreement with the City of Edmonton pursuant to Section 655 of the Municipal Government Act;
- 3. that the owner prepare the necessary plans and documentation to grant new or carry forward existing easements and restrictive covenants in favour of the City of Edmonton, EPCOR Distribution & Transmission Inc., and EPCOR Water Services Inc., as required by the aforementioned agencies or shown on the engineering drawings that are deemed to be part of the Servicing Agreement;
- 4. that the approved subdivisions LDA15-0450 be registered prior to or concurrent with this application for necessary underground utilities;
- 5. that LDA17-0483 to amend the Edmonton Zoning Bylaw shall be approved prior to the endorsement of the plan of survey;
- 6. that the owner register a berm and fence restrictive covenant and easement in favour of the City of Edmonton against the lots backing onto 153 Avenue NW and the Victoria Trail intersection, to protect the integrity of the bern, as shown on the "Conditions of Approval" map, Enclosure I; and
- 7. that the owner pay all outstanding property taxes prior to the endorsement of the plan of survey.

## II That the Servicing Agreement required in Clause I (2) contain, among other things, the following:

- 1. that the owner pay all servicing costs, assessments, roadway modification costs (including but not limited to sidewalk, shared use path and/or transit infrastructure), construction costs and inspection costs required by this subdivision;
- 2. that the owner pay all costs specified in the Servicing Agreement prior to endorsement of the plan of survey;
- 3. that the owner pay the Drainage Assessments applicable to this subdivision;
- 4. that the owner submits an Erosion and Sediment Control (ESC) Plan specific for this development and for implementation during and after construction in accordance with the City of Edmonton ESC Guidelines and Field Manual;
- 5. that the owner submits detailed engineering drawings and technical studies in accordance with the City of Edmonton Design and Construction Standards and to the satisfaction of the City Departments and affected utility agencies;
- 6. that the owner shall resubmit engineering drawings, subject to the extent of the proposed revisions, to the satisfaction of Development Servicing Agreements;
- 7. that the owner constructs a 1.5 m concrete sidewalk with lighting, and bollards, within the walkway, to the satisfaction of Subdivision and Development Coordination, as shown on the "Conditions of Approval" map, Enclosure I;
- 8. that the owner construct a 1 m berm centered on property line and 1.8 m noise attenuation fence contained wholly within private property, as per the City of Edmonton Roadway Design Standard Drawing #5205, for all lots backing onto 153 AVenue NW and the Victoria Trail NW intersection, to the satisfaction of Subdivision and Development Coordination, as shown on the "Conditions of Approval" map, Enclosure I;
- 9. that the owner construct 1.8 m noise attenuation fence contained wholly within private property, as per the City of Edmonton Roadway Design Standard Drawing #5205, for all lots backing onto Victoria Trail NW, to the satisfaction of Subdivision and Development Coordination, as shown on the "Conditions of Approval" map, Enclosure I;
- 10. that the owner construct all fences wholly on privately-owned lands, to the satisfaction of Subdivision and Development Coordination, as shown on the "Conditions of Approval" map, Enclosure I: and
- 11. that the owner is responsible for the landscape design and construction within road rights of way and walkways to the satisfaction of City Departments and affected utility agencies.

Enclosure I is a map of the subdivision identifying major conditions of this approval.

MR for Block Y, Plan 7733 AM in the amount of 2.9 ha is being provided by a Deferred Reserve Caveat with this subdivision or LDA15-0450, whichever comes first.

File No. LDA15-0449 2 of 3

Please be advised that this revision is not an extension of the approval and is valid for one (1) year from the date on which the subdivision approval was given to the original application. An extension beyond that time may be granted by the City of Edmonton.

Please be advised that an appeal may be lodged in accordance to Section 678 of the Municipal Government Act with the Subdivision and Development Appeal Board, 10019 – 103 Avenue NW, Edmonton Alberta, T5J 0G9, within 14 days from the date of the receipt of this decision. The date of receipt of the decision is deemed to be five (5) days from the date the decision is mailed.

If you have further questions, please contact Stephanie Mah at stephanie.mah@edmonton.ca or 780-442-5387.

Regards,

Blair McDowell
Subdivision Authority

BM/sm/Posse #179364313-001

**Enclosure** 

## SUBDIVISION CONDITIONS OF APPROVAL MAP

November 2, 2017

LDA15-0449

 Berm and noise attenuation fence Limit of proposed subdivision 1.8 m uniform screen fence as per Zoning Bylaw -- 1.5 m concrete sidewalk





7th Floor, Edmonton Tower 10111 – 104 Avenue NW Edmonton, Alberta T5J 0J4

November 2, 2017

File No. LDA15-0036

Scheffer Andrew Limited 12204 - 145 Street NW Edmonton, AB T5L 4V7

ATTENTION: Aime Stewart

RE: REVISION of conditionally approved plan of subdivision to create 11 single family residential lots

from Lot 1, Block 1, Plan 162 2160, located north of 151 Avenue NW and west of Victoria Trail

NW; KIRKNESS

The application has revised the number of single detached residential lots by increasing them from 10 to 11 lots.

## The Subdivision by Plan is APPROVED on November 2, 2017, subject to the following conditions:

- 1. that the owner provide Municipal Reserve (MR) in the amount of 0.03 ha by a Deferred Reserve Caveat registered against the remainder of Block Y, Plan 7733 AM pursuant to Section 669 of the Municipal Government Act;
- 2. that the owner enter into a Servicing Agreement with the City of Edmonton pursuant to Section 655 of the Municipal Government Act;
- 3. that the owner prepare the necessary plans and documentation to grant new or carry forward existing easements and restrictive covenants in favour of the City of Edmonton, EPCOR Distribution & Transmission Inc., and EPCOR Water Services Inc., as required by the aforementioned agencies or shown on the engineering drawings that are deemed to be part of the Servicing Agreement;
- 4. that the approved subdivisions LDA15-0449 be registered prior to or concurrent with this application for necessary underground utilities and Municipal Reserve;
- 5. that LDA17-0483 to amend the Edmonton Zoning Bylaw shall be approved prior to the endorsement of the plan of survey; and
- 6. that the owner pay all outstanding property taxes prior to the endorsement of the plan of survey.

#### II That the Servicing Agreement required in Clause I (2) contain, among other things, the following:

- that the owner pay all servicing costs, assessments, roadway modification costs (including but not limited to sidewalk, shared use path and/or transit infrastructure), construction costs and inspection costs required by this subdivision;
- 2. that the owner pay all costs specified in the Servicing Agreement prior to endorsement of the plan of survey;

- 3. that the owner pay the Drainage Assessments applicable to this subdivision;
- 4. that the owner submits an Erosion and Sediment Control (ESC) Plan specific for this development and for implementation during and after construction in accordance with the City of Edmonton ESC Guidelines and Field Manual;
- 5. that the owner submits detailed engineering drawings and technical studies in accordance with the City of Edmonton Design and Construction Standards and to the satisfaction of the City Departments and affected utility agencies;
- 6. that the owner shall resubmit engineering drawings, subject to the extent of the proposed revisions, to the satisfaction of Development Servicing Agreements;
- 7. that the owner construct 1.8 m noise attenuation fence contained wholly within private property, as per the City of Edmonton Roadway Design Standard Drawing #5205, for all lots backing onto Victoria Trail NW, to the satisfaction of Subdivision and Development Coordination, as shown on the "Conditions of Approval" map, Enclosure I;
- 8. that the owner construct all fences wholly on privately-owned lands, to the satisfaction of Subdivision and Development Coordination, as shown on the "Conditions of Approval" map, Enclosure I; and
- 9. that the owner is responsible for the landscape design and construction within road rights of way to the satisfaction of City Departments and affected utility agencies.

Enclosure I is a map of the subdivision identifying major conditions of this approval.

MR for the portion of the road was closed with Bylaw 17561 on March 14, 2016. MR in the amount of 0.03 ha from the road closure will be provided by a DRC with this subdivision. Block Y, Plan 7733 AM will be addressed by Deferred Reserve Caveat through LDA15-0449.

Please be advised that this revision is not an extension of the approval and is valid for one (1) year from the date on which the subdivision approval was given to the original application. An extension beyond that time may be granted by the City of Edmonton.

Please be advised that an appeal may be lodged in accordance to Section 678 of the Municipal Government Act with the Subdivision and Development Appeal Board, 10019 - 103 Avenue NW, Edmonton Alberta, T5J 0G9, within 14 days from the date of the receipt of this decision. The date of receipt of the decision is deemed to be five (5) days from the date the decision is mailed.

If you have further questions, please contact Stephanie Mah at stephanie.mah@edmonton.ca or 780-442-5387.

Regards,

Blair McDowell
Subdivision Authority

BM/sm/Posse #166839754-001

**Enclosure** 

File No. LDA15-0036 2 of 2



7th Floor, Edmonton Tower 10111 – 104 Avenue NW Edmonton, Alberta T5J 0J4

November 2, 2017

File No. LDA17-0488

Pals Geomatics Corp. 10704 - 176 Street NW Edmonton, AB T5S 1G7

ATTENTION: Ryan Smith

RE: Tentative plan of subdivision to create one (1) additional single detached residential lot from Lot 13, Block 50, Plan 3769 HW, located east of 152 Street NW and north of 92 Avenue NW;

**SHERWOOD** 

#### The Subdivision by Plan is APPROVED on November 2, 2017, subject to the following conditions:

1. that the owner pay all outstanding property taxes prior to the endorsement of the plan of survey.

- 1. that the owner is required to make satisfactory arrangements for, and pay all costs associated with separate servicing to each lot, as well as the modification, relocation and/or removal of existing services. For further information, please contact: EPCOR Distribution & Transmission Inc. (780-412-4000), EPCOR Water Services (780-412-3955), TELUS Communications (Edmonton) Inc. (Real Estate Division [Rights of Way] 780-508-2456), ATCO Gas (780-424-5222) and Drainage Planning and Engineering (water and sewer 780-496-5444);
- 2. that the existing services (water and sanitary) enter the proposed subdivision approximately 4.6 m south of the north property line of Lot 13. As per the Sewers and Waterworks Bylaws, these services cannot cross the proposed property line;
- 3. that if power service crosses the proposed property line the owner may be required to provide a blanket easement in favour of EPCOR Distribution & Transmission Inc. If required, said easement shall be registered prior to or concurrent with the final plan (contact EPCOR Land and Administration Group at 780-412-3252);
- 4. that the owner shall ensure that any change in property boundaries does not cause any structures on site to become non-compliant with the *Safety Codes Act* and *Alberta Building Code*. Permits may be required for such changes. Please contact 311 for more information;
- 5. that the next step in the subdivision process is to have a legal instrument prepared (ie. Plan of Survey) in order to register the approved subdivision. The legal instrument is then forwarded to the City for endorsement along with the endorsement fee (\$649.00 2017 fee schedule) and subsequently released to the applicant for registration at the Land Titles Office;

- 6. that the Subdivision Authority will not endorse the plan of subdivision or other instrument until the appeal period as prescribed by the Municipal Government Act, 2000 has lapsed;
- 7. that the approval is valid for one (1) year from the date on which the subdivision approval is given to the application. An extension beyond that time may be granted by the City of Edmonton; and
- 8. that the owner may lodge an appeal in accordance with Section 678 of the Municipal Government Act with the Subdivision and Development Appeal Board, 10019 103 Avenue NW, Edmonton Alberta, T5J 0G9, within 14 days from the date of the receipt of this decision. The date of receipt of the decision is deemed to be five (5) days from the date the decision is mailed.

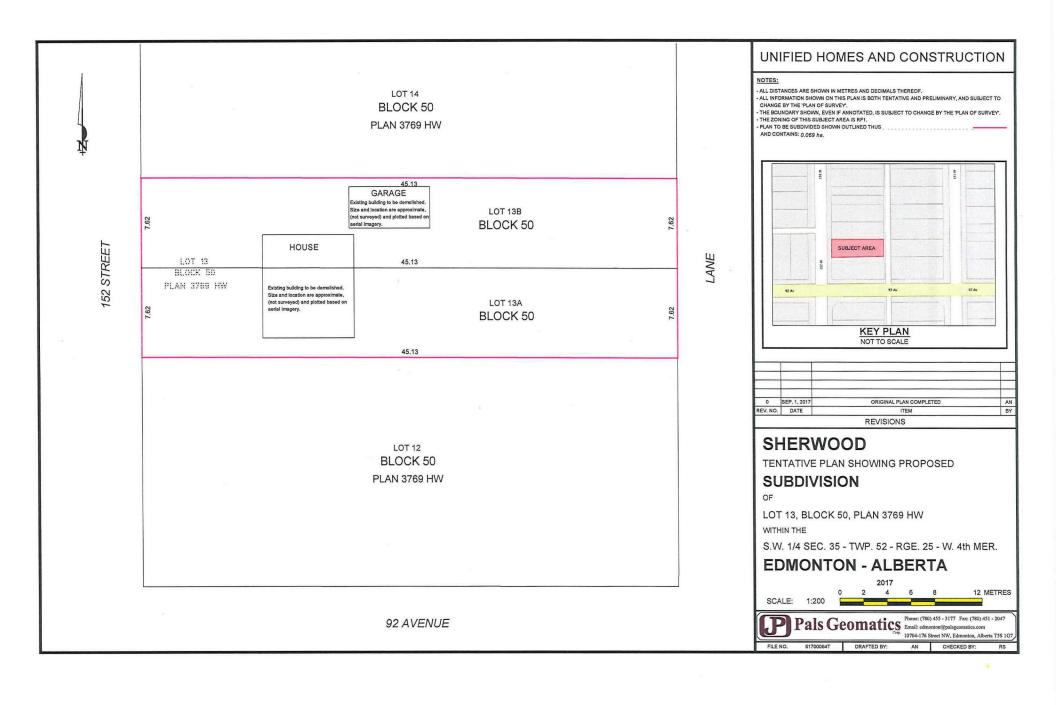
If you have further questions, please contact Steven Ketza at steven.ketza@edmonton.ca or 780-944-0250.

Regards,

Blair McDowell Subdivision Authority

BM/sk/Posse #261058195-001

Enclosure(s)





7th Floor, Edmonton Tower 10111 – 104 Avenue NW Edmonton, Alberta T5J 0J4

November 2, 2017

File No. LDA17-0505

Catherine Ta 201, 10555 - 172 Street NW Edmonton, AB T5P 1P1

ATTENTION: Catherine Ta

RE: Tentative plan of subdivision to create one (1) additional single detached residential lot from Lot 5, Block 9, Plan 3543 HW located south of 66 Avenue NW and east of 105A Street NW;

ALLENDALE

## The Subdivision by Plan is APPROVED on November 2, 2017 subject to the following conditions:

- that the owner obtain a permit to demolish the existing dwelling and garage prior to endorsement of the final plan. Demolition permits can be obtained from Development Services located on the 2nd floor of Edmonton Tower at 10111 - 104 Avenue NW; and
- 2. that the owner pay all outstanding property taxes prior to the endorsement of the plan of survey.

- that the owner is required to make satisfactory arrangements for, and pay all costs associated with separate servicing to each lot, as well as the modification, relocation and/or removal of existing services. For further information, please contact: EPCOR Distribution & Transmission Inc. (780-412-4000), TELUS Communications (Edmonton) Inc. (Real Estate Division [Rights of Way] 780-508-2456), ATCO Gas (780-424-5222) and Drainage Planning and Engineering (water and sewer 780-496-5444);
- 2. that the existing services (water and sanitary) enter the proposed subdivision approximately 9.3 m south of the north property line of Lot 5. As per the Sewers and Waterworks Bylaws, these services cannot cross the proposed property line;
- that if power service crosses the proposed property line the owner may be required to provide a blanket easement in favour of EPCOR Distribution & Transmission Inc. If required, said easement shall be registered prior to or concurrent with the final plan (contact EPCOR Land and Administration Group at 780-412-3252);
- 4. that the owner be aware of an existing power pole in the lane that may interfere with future access to the proposed lots, as shown on the enclosure. Should relocation of the pole be required, all costs associated with the relocation will be borne by the owner. Contact Andy Balding (780-412-3520) of EPCOR Distribution & Transmission for more information;

- 5. that the owner shall ensure that any change in property boundaries does not cause any structures on site to become non-compliant with the *Safety Codes Act* and *Alberta Building Code*. Permits may be required for such changes. Please contact 311 for more information;
- 6. that the next step in the subdivision process is to have a legal instrument prepared (ie. Plan of Survey) in order to register the approved subdivision. The legal instrument is then forwarded to the City for endorsement along with the endorsement fee (\$649.00 2017 fee schedule) and subsequently released to the applicant for registration at the Land Titles Office;
- 7. that the Subdivision Authority will not endorse the plan of subdivision or other instrument until the appeal period as prescribed by the Municipal Government Act, 2000 has lapsed;
- 8. that the approval is valid for one (1) year from the date on which the subdivision approval is given to the application. An extension beyond that time may be granted by the City of Edmonton; and
- 9. that the owner may lodge an appeal in accordance with Section 678 of the Municipal Government Act with the Subdivision and Development Appeal Board, 10019 103 Avenue NW, Edmonton Alberta, T5J 0G9, within 14 days from the date of the receipt of this decision. The date of receipt of the decision is deemed to be five (5) days from the date the decision is mailed.

If you have further questions, please contact Gilbert Quashie-Sam at gilbert.quashie-sam@edmonton.ca or 780-496-6295.

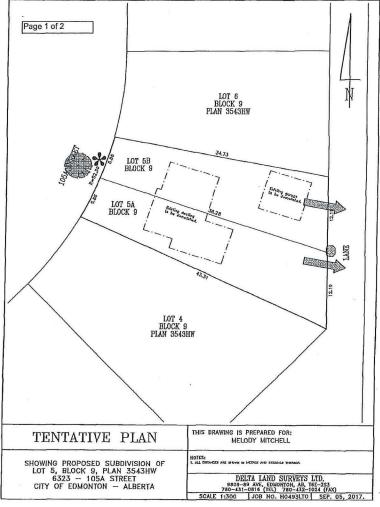
Regards,

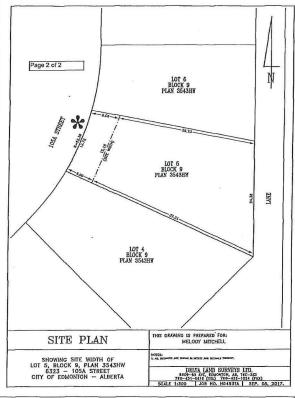
Blair McDowell
Subdivision Authority

BM/gq/Posse #261710760-001

Enclosure(s)

## sounds





## LEGEND:

EXISTING BOULEVARD TREES

EXISTING POWER POLE; CONTACT EPCOR POWER AS SOON AS POSSIBLE TO PREVENT DELAYS AT DEVELOPMENT PERMIT STAGE

FUTURE ACCESS MUST BE TO THE ALLEY; IN CONFORMANCE WITH THE MATURE NEIGHBOURHOOD OVERLAY

EXISTING CONCRETE STAIRS ENCROACHMENT TO BE REMOVED WITH REDEVELOPMENT \*

## **ENCLOSURE I:**

FILE:

LDA17-0505

DATE: OCTOBER 11, 2017



7th Floor, Edmonton Tower 10111 – 104 Avenue NW Edmonton, Alberta T5J 0J4

November 2, 2017

File No. LDA17-0517

Hagen Surveys Ltd. 8929 - 20 Street NW Edmonton, AB T6P 1K8

ATTENTION: Roy Maxwell

RE: Tentative plan of subdivision to create one (1) additional single detached residential lot from Lot 20, Block 11, Plan 4629 KS located south of Valleyview Crescent NW and west of 138 Street NW; PARKVIEW

## The Subdivision by Plan is APPROVED on November 2, 2017, subject to the following conditions:

- 1. that the owner obtain a permit to demolish the existing dwelling and garage prior to endorsement of the final plan. Demolition permits can be obtained from Development Services located on the 2nd floor of Edmonton Tower at 10111 104 Avenue NW; and
- 2. that the owner pay all outstanding property taxes prior to the endorsement of the plan of survey.

- that the owner is required to make satisfactory arrangements for, and pay all costs associated with separate servicing to each lot, as well as the modification, relocation and/or removal of existing services. For further information, please contact: EPCOR Distribution & Transmission Inc. (780-412-4000), EPCOR Water Services (780-412-3955), TELUS Communications (Edmonton) Inc. (Real Estate Division [Rights of Way] 780-508-2456), ATCO Gas (780-424-5222) and Drainage Planning and Engineering (water and sewer 780-496-5444);
- 2. that the existing services (water and sanitary) enter the proposed subdivision approximately 11 m west of the east property line of Lot 20. The existing storm service enters the proposed subdivision approximately 21.5 m south of the north property line property line of Lot 20. As per the Sewers and Waterworks Bylaws, these services cannot cross the proposed property line;
- that if power service crosses the proposed property line the owner may be required to provide a blanket easement in favour of EPCOR Distribution & Transmission Inc. If required, said easement shall be registered prior to or concurrent with the final plan (contact EPCOR Land and Administration Group at 780-412-3252);
- 4. that the owner shall ensure that any change in property boundaries does not cause any structures on site to become non-compliant with the *Safety Codes Act* and *Alberta Building Code*. Permits may be required for such changes. Please contact 311 for more information;

- 5. that the next step in the subdivision process is to have a legal instrument prepared (ie. Plan of Survey) in order to register the approved subdivision. The legal instrument is then forwarded to the City for endorsement along with the endorsement fee (\$649.00 2017 fee schedule) and subsequently released to the applicant for registration at the Land Titles Office;
- 6. that the Subdivision Authority will not endorse the plan of subdivision or other instrument until the appeal period as prescribed by the Municipal Government Act, 2000 has lapsed;
- 7. that the approval is valid for one (1) year from the date on which the subdivision approval is given to the application. An extension beyond that time may be granted by the City of Edmonton; and
- 8. that the owner may lodge an appeal in accordance with Section 678 of the Municipal Government Act with the Subdivision and Development Appeal Board, 10019 103 Avenue NW, Edmonton Alberta, T5J 0G9, within 14 days from the date of the receipt of this decision. The date of receipt of the decision is deemed to be five (5) days from the date the decision is mailed.

If you have further questions, please contact Stuart Carlyle at stuart.carlyle@edmonton.ca or 780-496-6068.

Regards,

Blair McDowell
Subdivision Authority

BM/sc/Posse #262592162-001

Enclosure(s)

## TENTATIVE PLAN

SHOWING SUBDIVISION OF

LOT 20, BLOCK 11, PLAN 4629 K.S.

IN THE

N.W.1/4 SEC.25-52-25-4


EDMONTON ALBERTA

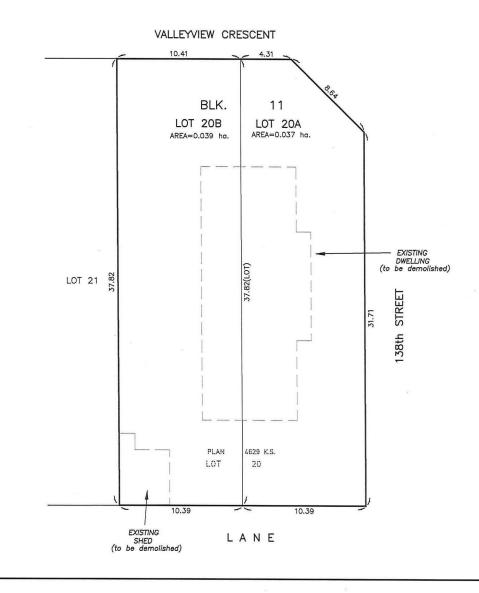
SCALE 1:200 2017 N.R. RONSKO, A.L.S.

0 10
5m 5 15n



NOTE:
— DISTANCES ARE APPROXIMATE AND ARE IN METRES AND DECIMALS THEREOF.
— AREA DEALT WITH BOUNDED THUS.







7th Floor, Edmonton Tower 10111 – 104 Avenue NW Edmonton, Alberta T5J 0J4

November 2, 2017

File No. LDA17-0528

Raed El Kheir 11725 - 123 Street NW Edmonton, AB T5M 0G8

ATTENTION: Raed El Kheir

RE: Tentative plan of subdivision to create one (1) additional single detached residential lot from Lot 20, Block 38, Plan RN 46 located south of 118 Avenue NW and east of 123 Street NW;

**INGLEWOOD** 

## The Subdivision by Plan is APPROVED on November 2, 2017 subject to the following conditions:

- that the owner obtain a permit to demolish the existing dwelling and garage prior to endorsement of the final plan. Demolition permits can be obtained from Development Services located on the 2nd floor of Edmonton Tower at 10111 - 104 Avenue NW; and
- 2. that the owner pay all outstanding property taxes prior to the endorsement of the plan of survey.

- that the owner is required to make satisfactory arrangements for, and pay all costs associated with separate servicing to each lot, as well as the modification, relocation and/or removal of existing services. For further information, please contact: EPCOR Distribution & Transmission Inc. (780-412-4000), TELUS Communications (Edmonton) Inc. (Real Estate Division [Rights of Way] 780-508-2456), ATCO Gas (780-424-5222) and Drainage Planning and Engineering (water and sewer 780-496-5444);
- 2. that the existing services (water and sanitary) enter the proposed subdivision approximately 5.2 m south of the north property line of Lot 20. As per the Sewers and Waterworks Bylaws, these services cannot cross the proposed property line;
- that if power service crosses the proposed property line the owner may be required to provide a blanket easement in favour of EPCOR Distribution & Transmission Inc. If required, said easement shall be registered prior to or concurrent with the final plan (contact EPCOR Land and Administration Group at 780-412-3252);
- 4. that the owner shall ensure that any change in property boundaries does not cause any structures on site to become non-compliant with the *Safety Codes Act* and *Alberta Building Code*. Permits may be required for such changes. Please contact 311 for more information;

- 5. that the next step in the subdivision process is to have a legal instrument prepared (ie. Plan of Survey) in order to register the approved subdivision. The legal instrument is then forwarded to the City for endorsement along with the endorsement fee (\$649.00 2017 fee schedule) and subsequently released to the applicant for registration at the Land Titles Office;
- 6. that the Subdivision Authority will not endorse the plan of subdivision or other instrument until the appeal period as prescribed by the Municipal Government Act, 2000 has lapsed;
- 7. that the approval is valid for one (1) year from the date on which the subdivision approval is given to the application. An extension beyond that time may be granted by the City of Edmonton; and
- 8. that the owner may lodge an appeal in accordance with Section 678 of the Municipal Government Act with the Subdivision and Development Appeal Board, 10019 103 Avenue NW, Edmonton Alberta, T5J 0G9, within 14 days from the date of the receipt of this decision. The date of receipt of the decision is deemed to be five (5) days from the date the decision is mailed.

If you have further questions, please contact Gilbert Quashie-Sam at gilbert.quashie-sam@edmonton.ca or 780-496-6295.

Regards,

Blair McDowell
Subdivision Authority

BM/gq/Posse #259142318-001

Enclosure(s)

SHOWING SUBDIVISION OF

Lot 20, Block 38, Plan RN46

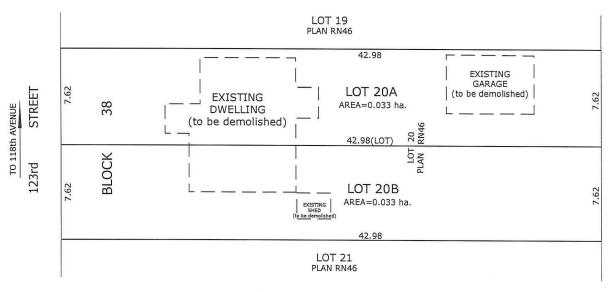
AT ADDRESS

11725 - 123 STREET NW, T5M0G8

EDMONTON, ALBERTA

FILE: 11725123 SCALE 1:200 2017-9-20





LANE



7th Floor, Edmonton Tower 10111 – 104 Avenue NW Edmonton, Alberta T5J 0J4

File No. LDA17-0531

Hagen Surveys Ltd. 8929 - 20 St NW Edmonton, AB T6P 1K8

ATTENTION: Roy Maxwell

RE: Tentative plan of subdivision to create one (1) additional single detached residential lot from Lot 6, Block 4, Plan 2874 P, located north of 88 Avenue and east of 94 Street; **BONNIE DOON** 

## The Subdivision by Plan is APPROVED on November 2, 2017, subject to the following conditions:

- 1. that the owner obtain a permit to demolish the existing dwelling and garage prior to endorsement of the final plan. Demolition permits can be obtained from Development Services located on the 2nd floor of Edmonton Tower at 10111 104 Avenue NW; and
- 2. that the owner pay all outstanding property taxes prior to the endorsement of the plan of survey.

- that the owner is required to make satisfactory arrangements for, and pay all costs associated with separate servicing to each lot, as well as the modification, relocation and/or removal of existing services. For further information, please contact: EPCOR Distribution & Transmission Inc. (780-412-4000), EPCOR Water Services (780-412-3955), TELUS Communications (Edmonton) Inc. (Real Estate Division [Rights of Way] 780-508-2456), ATCO Gas (780-424-5222) and Drainage Planning and Engineering (water and sewer 780-496-5444);
- that the existing services (water and sanitary) enter the proposed subdivision approximately
   3.92 m south of the north property line of Lot 6. As per the Sewers and Waterworks Bylaws,
   these services cannot cross the proposed property line;
- that if power service crosses the proposed property line the owner may be required to provide a blanket easement in favour of EPCOR Distribution & Transmission Inc. If required, said easement shall be registered prior to or concurrent with the final plan (contact EPCOR Land and Administration Group at 780-412-3252);
- 4. that the owner shall ensure that any change in property boundaries does not cause any structures on site to become non-compliant with the *Safety Codes Act* and *Alberta Building Code*. Permits may be required for such changes. Please contact 311 for more information;
- 5. that the next step in the subdivision process is to have a legal instrument prepared (ie. Plan of Survey) in order to register the approved subdivision. The legal instrument is then forwarded to the City for endorsement along with the endorsement fee (\$649.00 2017 fee schedule) and subsequently released to the applicant for registration at the Land Titles Office;

- 6. that the Subdivision Authority will not endorse the plan of subdivision or other instrument until the appeal period as prescribed by the Municipal Government Act, 2000 has lapsed;
- 7. that the approval is valid for one (1) year from the date on which the subdivision approval is given to the application. An extension beyond that time may be granted by the City of Edmonton; and
- 8. that the owner may lodge an appeal in accordance with Section 678 of the Municipal Government Act with the Subdivision and Development Appeal Board, 10019 103 Avenue NW, Edmonton Alberta, T5J 0G9, within 14 days from the date of the receipt of this decision. The date of receipt of the decision is deemed to be five (5) days from the date the decision is mailed.

If you have further questions, please contact Stephen Raitz at stephen.raitz@edmonton.ca or 780-508-9536.

Regards,

Blair McDowell
Subdivision Authority

BM/sr/Posse #263103290-001

Enclosure(s)

File No. LDA17-0531 2 of 2

## TENTATIVE PLAN

SHOWING SUBDIVISION OF

LOT 6, BLOCK 4, PLAN 2874 P.
RIVER LOT 21, EDMONTON SETTLEMENT

IN THE


THEO. 52-24-4

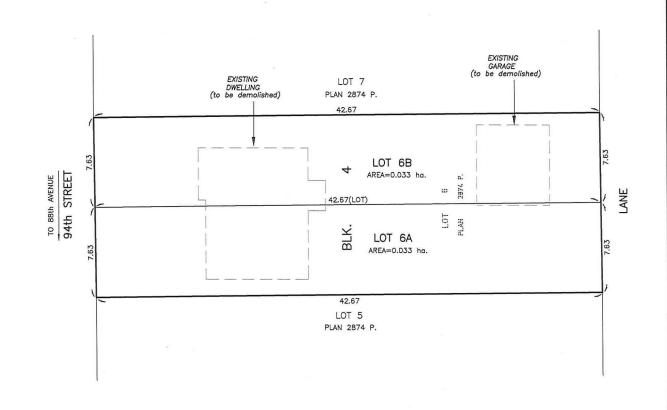
EDMONTON ALBERTA





NOTE:
— DISTANCES ARE APPROXIMATE AND ARE IN METRES AND DECIMALS THEREOF.
— AREA DEALT WITH BOUNDED THUS. \_\_\_\_\_\_







7th Floor, Edmonton Tower 10111 – 104 Avenue NW Edmonton, Alberta T5J 0J4

November 2, 2017

File No. LDA17-0537

Hagen Surveys (1982) Ltd. 8929 - 20 Street NW Edmonton, AB T6P 1K8

ATTENTION: Roy Maxwell .

RE: Tentative plan of subdivision to create one (1) additional single detached residential lot from Lot 3, Block 26, Plan 3875 P, located north of 107 Avenue NW and west of 128 Street NW; WESTMOUNT

## The Subdivision by Plan is APPROVED on November 2, 2017, subject to the following conditions:

- that the owner obtain a permit to demolish the existing dwelling and garage prior to endorsement of the final plan. Demolition permits can be obtained from Development Services located on the 2nd floor of Edmonton Tower at 10111 - 104 Avenue NW; and
- 2. that the owner pay all outstanding property taxes prior to the endorsement of the plan of survey.

- that the owner is required to make satisfactory arrangements for, and pay all costs associated with separate servicing to each lot, as well as the modification, relocation and/or removal of existing services. For further information, please contact: EPCOR Distribution & Transmission Inc. (780-4124000), TELUS Communications (Edmonton) Inc. (Real Estate Division [Rights of Way] 780-5082456), ATCO Gas (780-4245222) and Drainage Planning and Engineering (water and sewer 780-4965444);
- 2. that the existing services (water and sanitary) enter the proposed subdivision approximately 9.7 m north of the south property line of Lot 3. As per the Sewers and Waterworks Bylaws, these services cannot cross the proposed property line;
- that if power service crosses the proposed property line the owner may be required to provide a blanket easement in favour of EPCOR Distribution & Transmission Inc. If required, said easement shall be registered prior to or concurrent with the final plan (contact EPCOR Land and Administration Group at 780-412-3252);
- 4. that the owner shall ensure that any change in property boundaries does not cause any structures on site to become non-compliant with the *Safety Codes Act* and *Alberta Building Code*. Permits may be required for such changes. Please contact 311 for more information;

- 5. that the next step in the subdivision process is to have a legal instrument prepared (ie. Plan of Survey) in order to register the approved subdivision. The legal instrument is then forwarded to the City for endorsement along with the endorsement fee (\$649.00 2017 fee schedule) and subsequently released to the applicant for registration at the Land Titles Office;
- 6. that the Subdivision Authority will not endorse the plan of subdivision or other instrument until the appeal period as prescribed by the Municipal Government Act, 2000 has lapsed;
- 7. that the approval is valid for one (1) year from the date on which the subdivision approval is given to the application. An extension beyond that time may be granted by the City of Edmonton; and
- 8. that the owner may lodge an appeal in accordance with Section 678 of the Municipal Government Act with the Subdivision and Development Appeal Board, 10019 103 Avenue NW, Edmonton Alberta, T5J 0G9, within 14 days from the date of the receipt of this decision. The date of receipt of the decision is deemed to be five (5) days from the date the decision is mailed.

If you have further questions, please contact Marco Beraldo at marco.beraldo@edmonton.ca or 780-496-6092.

Regards,

Blair McDowell Subdivision Authority

BM/mb/Posse #263219352-001

Enclosure

2 of 2

## TENTATIVE PLAN

SHOWING SUBDIVISION OF

LOT 3, BLOCK 26, PLAN 3875 P.

IN

RIVER LOT 2, EDMONTON SETTLEMENT THEO. TWP.53 RGE.25 W.4 M.


**EDMONTON** 

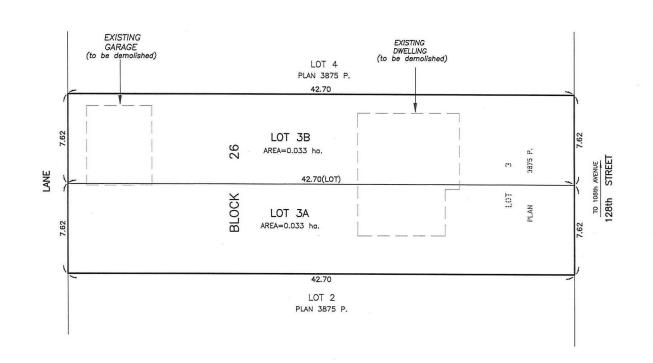
ALBERTA

SCALE 1:200 2017 N.R. RONSKO, A.L.S.

0 10
5m 5 15









7th Floor, Edmonton Tower 10111 – 104 Avenue NW Edmonton, Alberta T5J 0J4

November 2, 2017

File No. LDA17-0539

Dennis Lattimore 10324 - 82 Street NW Edmonton, AB T6A 3M5

ATTENTION: Dennis Lattimore

RE: Tentative plan of subdivision to create separate titles for a semi-detached dwelling from Lots 22 and 23, Block 48, Plan 6800 AK, located south of 104 Avenue NW and west of 82 Street NW; FOREST HEIGHTS

#### The Subdivision by Plan is APPROVED on November 2, 2017, subject to the following conditions:

1. that the owner pay all outstanding property taxes prior to the endorsement of the plan of survey.

- that the owner is required to make satisfactory arrangements for, and pay all costs associated with separate servicing to each lot, as well as the modification, relocation and/or removal of existing services. For further information, please contact: EPCOR Distribution & Transmission Inc. (780-412-4000), EPCOR Water Services (780-412-3955), TELUS Communications (Edmonton) Inc. (Real Estate Division [Rights of Way] 780-508-2456), ATCO Gas (780-424-5222) and Drainage Planning and Engineering (water and sewer 780-496-5444);
- that if power service crosses the proposed property line the owner may be required to provide a blanket easement in favour of EPCOR Distribution & Transmission Inc. If required, said easement shall be registered prior to or concurrent with the final plan (contact EPCOR Land and Administration Group at 780-412-3252);
- 3. that the owner shall ensure that any change in property boundaries does not cause any structures on site to become non-compliant with the *Safety Codes Act* and *Alberta Building Code*. Permits may be required for such changes. Please contact 311 for more information;
- 4. that the next step in the subdivision process is to have a legal instrument prepared (ie. Plan of Survey) in order to register the approved subdivision. The legal instrument is then forwarded to the City for endorsement along with the endorsement fee (\$649.00 2017 fee schedule) and subsequently released to the applicant for registration at the Land Titles Office;
- 5. that the Subdivision Authority will not endorse the plan of subdivision or other instrument until the appeal period as prescribed by the Municipal Government Act, 2000 has lapsed;
- 6. that the approval is valid for one (1) year from the date on which the subdivision approval is given to the application. An extension beyond that time may be granted by the City of Edmonton; and

7. that the owner may lodge an appeal in accordance with Section 678 of the Municipal Government Act with the Subdivision and Development Appeal Board, 10019 – 103 Avenue NW, Edmonton Alberta, T5J 0G9, within 14 days from the date of the receipt of this decision. The date of receipt of the decision is deemed to be five (5) days from the date the decision is mailed.

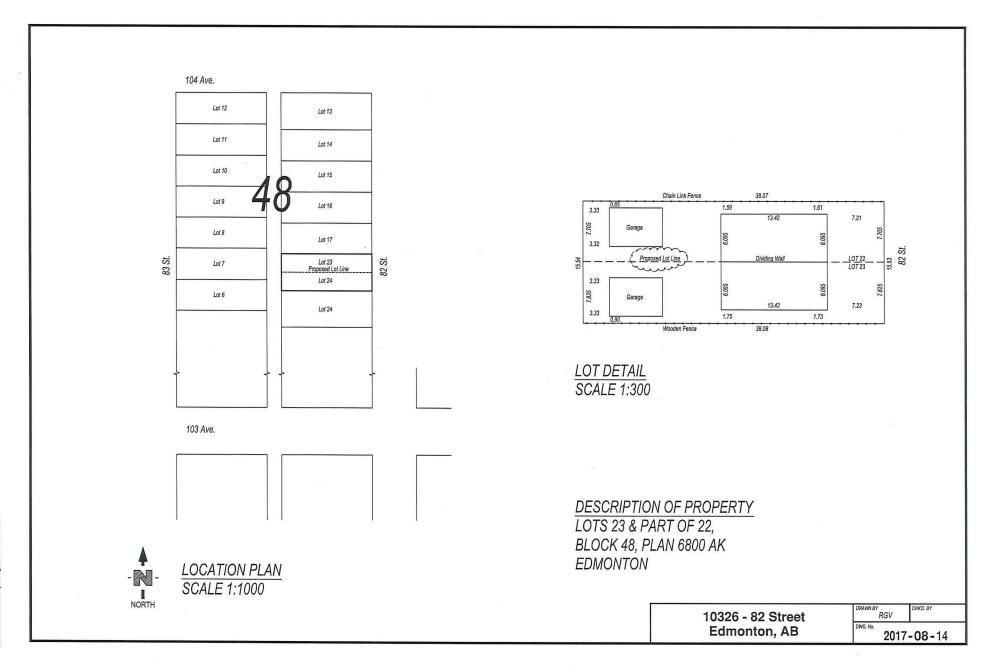
If you have further questions, please contact Adam Todd at geraldadam.todd@edmonton.ca or 780-496-8080.

Regards,

Blair McDowell
Subdivision Authority

BM/at/Posse #259193888-001

Enclosure(s)





7th Floor, Edmonton Tower 10111 – 104 Avenue NW Edmonton, Alberta T5J 0J4

November 2, 2017

File No. LDA17-0546

Chris Rittman 7502 - 149 Street NW Edmonton, AB T5R 1A8

ATTENTION: Chris Rittman

RE: Tentative plan of subdivision to create one (1) additional single detached residential lot from Lot 3, Block 14A, Plan 264 RS, located south of 78 Avenue NW and west of 154A Street NW; RIO TERRACE

#### The Subdivision by Plan is APPROVED on November 2, 2017, subject to the following conditions:

- 1. that the final plan of survey shall conform to the attached revised tentative plan; and
- 2. that the owner pay all outstanding property taxes prior to the endorsement of the plan of survey.

- that the owner is required to make satisfactory arrangements for, and pay all costs associated with separate servicing to each lot, as well as the modification, relocation and/or removal of existing services. For further information, please contact: EPCOR Distribution & Transmission Inc. (780-412-4000), EPCOR Water Services (780-412-3955), TELUS Communications (Edmonton) Inc. (Real Estate Division [Rights of Way] 780-508-2456), ATCO Gas (780-424-5222) and Drainage Planning and Engineering (water and sewer 780-496-5444);
- 2. that the existing services (water and storm) enter the proposed subdivision approximately 10.4 m east of the west property line of Lot 3. The existing sanitary service enter the proposed subdivision approximately 10.06 m east of the west property line of Lot 3. As per the Sewers and Waterworks Bylaws, these services cannot cross the proposed property line;
  - that if power service crosses the proposed property line the owner may be required to provide a blanket easement in favour of EPCOR Distribution & Transmission Inc. If required, said easement shall be registered prior to or concurrent with the final plan (contact EPCOR Land and Administration Group at 780-412-3252);
- 4. that the next step in the subdivision process is to have a legal instrument prepared (ie. Plan of Survey) in order to register the approved subdivision. The legal instrument is then forwarded to the City for endorsement along with the endorsement fee (\$649.00 2017 fee schedule) and subsequently released to the applicant for registration at the Land Titles Office;

- 5. that the Subdivision Authority will not endorse the plan of subdivision or other instrument until the appeal period as prescribed by the Municipal Government Act, 2000 has lapsed;
- 6. that the approval is valid for one (1) year from the date on which the subdivision approval is given to the application. An extension beyond that time may be granted by the City of Edmonton; and
- 7. that the owner may lodge an appeal in accordance with Section 678 of the Municipal Government Act with the Subdivision and Development Appeal Board, 10019 103 Avenue NW, Edmonton Alberta, T5J 0G9, within 14 days from the date of the receipt of this decision. The date of receipt of the decision is deemed to be five (5) days from the date the decision is mailed.

If you have further questions, please contact Adam Todd at geraldadam.todd@edmonton.ca or 780-496-8080.

Regards,

Blair McDowell Subdivision Authority

BM/at/Posse #262999328-001

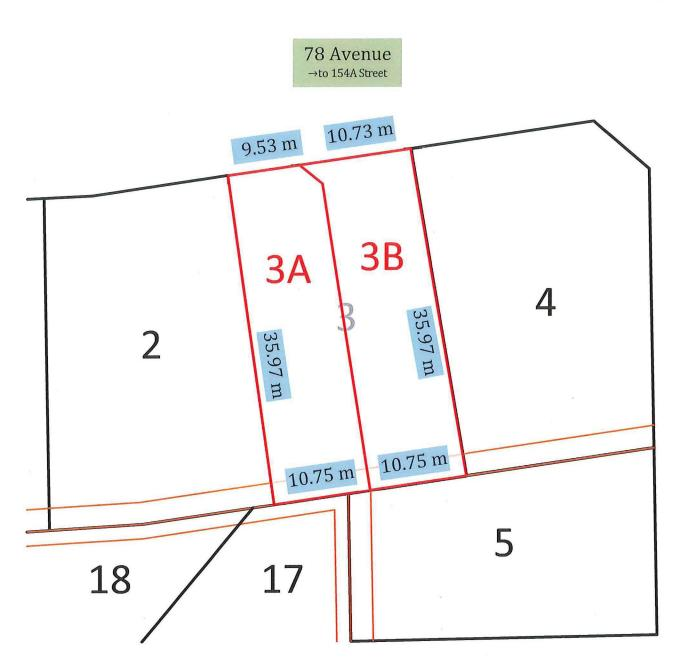
Enclosure(s)

File No. LDA17-0546 2 of 2

## **Tentative Plan of Proposed Subdivision**

Legal Description (264RS;14A;3)







7th Floor, Edmonton Tower 10111 – 104 Avenue NW Edmonton, Alberta T5J 0J4

November 2, 2017

File No. LDA17-0547

Frank Fournier 16003 - 46 Street NW Edmonton, AB T5Y 0G9

ATTENTION: Frank Fournier

RE: Tentative plan of subdivision to create one (1) additional single detached residential lot from Lot 27, Block 41, Plan 5782 NY, located north of 150 Avenue NW and east of 60 Street NW; MCLEOD

## The Subdivision by Plan is APPROVED on November 2, 2017, subject to the following conditions:

- 1. that the owner obtain a permit to demolish the existing dwelling and garage prior to endorsement of the final plan. Demolition permits can be obtained from Development Services located on the 2nd floor of Edmonton Tower at 10111 104 Avenue NW; and
- 2. that the owner pay all outstanding property taxes prior to the endorsement of the plan of survey.

- that the owner is required to make satisfactory arrangements for, and pay all costs associated with separate servicing to each lot, as well as the modification, relocation and/or removal of existing services. For further information, please contact: EPCOR Distribution & Transmission Inc. (780-4124000), TELUS Communications (Edmonton) Inc. (Real Estate Division [Rights of Way] 780-5082456), ATCO Gas (780-4245222) and Drainage Planning and Engineering (water and sewer 780-4965444);
- 2. that the existing services (water and sanitary) enter the proposed subdivision approximately 9.1 m north of the south property line of Lot 27. The existing storm service enters the proposed subdivision approximately 9.1 m north of the south property line of Lot 27. As per the Sewers and Waterworks Bylaws, these services cannot cross the proposed property line;
- that if power service crosses the proposed property line the owner may be required to provide a blanket easement in favour of EPCOR Distribution & Transmission Inc. If required, said easement shall be registered prior to or concurrent with the final plan (contact EPCOR Land and Administration Group at 780-412-3252);
- 4. that the owner shall ensure that any change in property boundaries does not cause any structures on site to become non-compliant with the *Safety Codes Act* and *Alberta Building Code*. Permits may be required for such changes. Please contact 311 for more information;

- 5. that the next step in the subdivision process is to have a legal instrument prepared (ie. Plan of Survey) in order to register the approved subdivision. The legal instrument is then forwarded to the City for endorsement along with the endorsement fee (\$649.00 2017 fee schedule) and subsequently released to the applicant for registration at the Land Titles Office;
- 6. that the Subdivision Authority will not endorse the plan of subdivision or other instrument until the appeal period as prescribed by the Municipal Government Act, 2000 has lapsed;
- 7. that the approval is valid for one (1) year from the date on which the subdivision approval is given to the application. An extension beyond that time may be granted by the City of Edmonton; and
- 8. that the owner may lodge an appeal in accordance with Section 678 of the Municipal Government Act with the Subdivision and Development Appeal Board, 10019 103 Avenue NW, Edmonton Alberta, T5J 0G9, within 14 days from the date of the receipt of this decision. The date of receipt of the decision is deemed to be five (5) days from the date the decision is mailed.

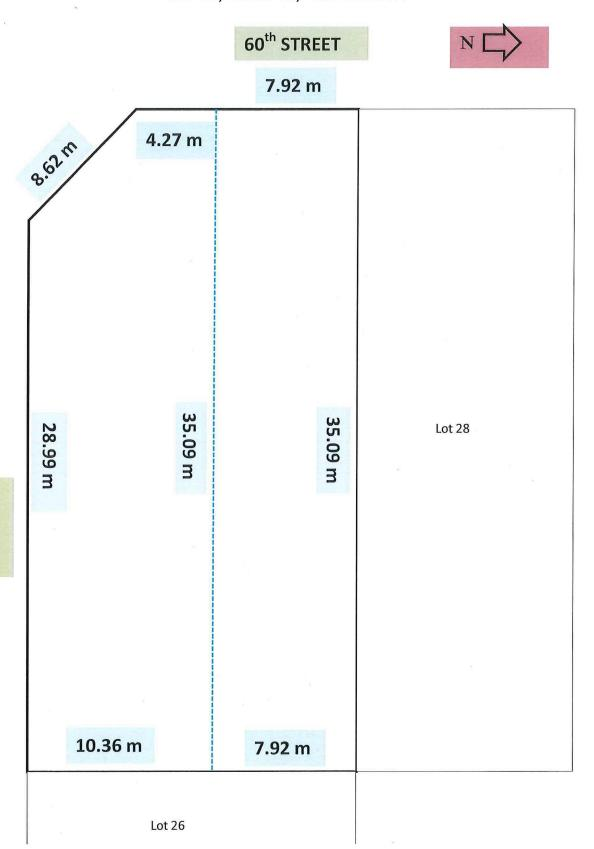
If you have further questions, please contact Marco Beraldo at marco.beraldo@edmonton.ca or 780-496-6092.

Regards,

Blair McDowell
Subdivision Authority

BM/mb/Posse #263179157-001

Enclosure



**150 AVE**