Thursday, August 4, 2016 9:30 a.m.



PLACE: Room 701

SUBDIVISION AUTHORITY AGENDA MEETING NO. 31

1. ADOPTION OF AGENDA

RECOMMENDATION

That the Subdivision Authority Agenda for the August 4, 2016 meeting be adopted.

2. ADOPTION OF MINUTES

RECOMMENDATION

	That the Subdivision Auth	nority Minutes for the July 28, 2016 meeting be adopted.
3.	OLD BUSINESS	
4.	NEW BUSINESS	
1.	LDA14-0456 160938026-001	Tentative plan of subdivision to create 163 single detached residential lots, 66 semi-detached residential lots, two (2) multiple family lots (MFL), one (1) commercial lot, one (1) future Municipal Reserve lot, and one (1) Municipal Reserve lot, from Lot B, Plan 5396 NY; Lot 19, Block 19, Plan 1521541 and the NW 36-52-26W4M located south of Stony Plain Road and east of 231 Street NW; SECORD
2.	LDA15-0502 181073017-001	Tentative plan of subdivision to create one (1) block shell, to be consolidated with the adjacent eastern parcel for the purposes of land transfer, from the NE 31-52-25-W4M (102 200 810 +1), located south of Stony Plain Road NW and west of 199 Street NW; STEWART GREENS
3.	LDA16-0132 187323213-001	Tentative plan of subdivision to create 92 single detached residential lots, 80 semi- detached residential lots, one (1) multiple family lot (MFL), two (2) Public Utility lots, and portion of roadway to be closed, from the SW 14-51-25-W4M located north of 41 Avenue SW and east of 156 Street SW; CHAPPELLE
4.	LDA16-0274 222687251-001	Tentative plan of subdivision to create one (1) industrial lot, from the NW-31-53-23-W4M, located north of 153 Avenue NW and east of Fort Road NW; GORMAN
5.	LDA15-0386 177723977-001	Tentative plan of subdivision to create one (1) additional single detached residential lot from Lot 1, Block 3, Plan 1522 AS, located south of 88 Avenue NW and east of 89 Street NW; BONNIE DOON
6.	LDA16-0139 184079112-001	Tentative plan of subdivision to create one (1) additional residential lot from Lot 48, Block 5, Plan 6675 KS, located north of 80 Avenue NW and east of 161 Street NW; ELMWOOD

5.	OTHER BUSINESS	
9.	LDA16-0268 223677527-001	Tentative plan of subdivision to create separate titles for a semi-detached dwelling on Lot 9, Block 13, Plan 1916 HW, located north of 112 Avenue NW and east of 122 Street NW; INGLEWOOD
8.	LDA16-0265 223581339-001	Tentative plan of subdivision to create one (1) additional residential lot from Lot 22, Block 5, Plan 4068 HW, located north of 122 Avenue NW and east of 128 Street NW; SHERBROOKE
7.	LDA16-0190 219496004-001	Tentative plan of subdivision to create separate titles for a semi-detached dwelling on Lot 10, Block 65, Plan 965 AH, located south of 106 Avenue NW and east of 150 Street NW; CANORA



5th Floor, 10250 - 101 Street NW Edmonton, Alberta T5J 3P4

August 4, 2016

File NO. LDA14-0456

Stantec Consulting Ltd. 10160 – 112 Street NW Edmonton, AB T5K 2L6

ATTENTION: Scott Cole

Dear Mr.Cole:

RE:

Tentative plan of subdivision to create 163 single detached residential lots, 66 semi-detached residential lots, two (2) multiple family lots (MFL), one (1) commercial lot, one (1) future Municipal Reserve lot, and one (1) Municipal Reserve lot, from Lot B, Plan 5396 NY; Lot 19, Block 19, Plan 1521541 and the NW 36-52-26W4M located south of Stony Plain Road and east of 231 Street NW; **SECORD**

I The Subdivision by Plan is APPROVED on August 4, 2016, subject to the following conditions:

- 1. that the owner dedicate Municipal Reserve (MR) as a 3.11 ha lot pursuant to Section 666 of the Municipal Government Act as shown on the "Conditions of Approval" map, Enclosure I;
- 2. that the owner enter into a Servicing Agreement with the City of Edmonton pursuant to Section 655 of the Municipal Government Act;
- that the owner prepare the necessary plans and documentation to grant new or carry forward existing easements and restrictive covenants in favour of the City of Edmonton, EPCOR Distribution & Transmission Inc., and EPCOR Water Services Inc., as required by the aforementioned agencies or shown on the engineering drawings that are deemed to be part of the Servicing Agreement;
- 4. that the proposed Public Utility lot be dedicated as road right of way as shown on the "Conditions of Approval" map, Enclosure I;
- 5. that the subdivision boundary be amended to include the dedication of the north side of the local intersection, as shown on the "Conditions of Approval" map, Enclosure I;
- 6. that the owner register an easement for 229 Street with Stage 2 as shown on the "Conditions of Approval" map, Enclosure I;
- 7. that the owner register an easement for 227 A Street for a portion with Stage 4 and a portion with Stage 1 as shown on the "Conditions of Approval" map, Enclosure I;
- 8. that the owner register a 15 m x 1.2 m easement on the lots north and south of the well site within Stage 7 to restrict the development of permanent structures;

- 9. that the owner be permitted to register this plan of subdivision in stages, at the discretion of the Chief Subdivision Officer, having regard to the provision of roadways, Municipal Reserve (MR), and the logical extension of services, as shown on the "Conditions of Approval" map, Enclosure I;
- 10. that the owner register a noise attenuation berm restrictive covenant in favour of the City of Edmonton against the lot backing onto Stony Plain Road and 231 Street, to protect the integrity of the berm, as shown on the "Conditions of Approval" map, Enclosure I;
- 11. that the owner pay all outstanding property taxes prior to the endorsement of the plan of survey.

II That the Servicing Agreement required in Clause I (2) contain, among other things, the following:

- 1. that the owner pay all servicing costs, assessments, roadway modification costs (including but not limited to sidewalk, shared use path and/or transit infrastructure), construction costs and inspection costs required by this subdivision;
- 2. that the owner pay all costs specified in the Servicing Agreement prior to endorsement of the plan of survey;
- 3. that the owner pay the Drainage Assessments applicable to this subdivision;
- 4. that the owner pay the Arterial Roadway Assessments applicable to this subdivision;
- 5. that the owner submits an Erosion and Sediment Control (ESC) Plan specific for this development and for implementation during and after construction in accordance with the City of Edmonton ESC Guidelines and Field Manual;
- 6. that the owner submits detailed engineering drawings and technical studies in accordance with the City of Edmonton Design and Construction Standards and to the satisfaction of the City Departments and affected utility agencies;
- 7. that the engineering drawings include full site servicing for the MR lot including, but not limited to, 3-phase power, to the satisfaction of all affected Departments and agencies;
- 8. that the owner construct and that the engineering drawings include an 11.5 m collector roadway with Stage 2 for access to the future commercial site adjacent to the MFL site, to the satisfaction of Transportation Planning and Engineering, as shown on Enclosure I;
- 9. that the engineering drawings include a 450 mm offsite water main extension, to the satisfaction of EPCOR Water Services Inc., as shown on the "Conditions of Approval" map, Enclosure I;
- 10. that the engineering drawings include a temporary offset 17 m radius transit turnaround to the satisfaction of Transportation Planning and Engineering, as shown on the "Conditions of Approval" map, Enclosure I. This turnaround will require a paved surface prior to CCC for roads;

- that the engineering drawings include and that the owner construct 2 temporary 6 m gravel surface roadway connections to the satisfaction of Transportation Planning and Engineering, as shown on the "Conditions of Approval" map, Enclosure I. These roadways will be required prior to CCC for roads (or when required by Transportation Planning and Engineering);
- 12. that the owner construct a temporary 4 m gravel surface emergency access with T-bollards, to the satisfaction of Transportation Planning and Engineering as shown on the "Conditions of Approval" map, Enclosure I. This roadway will be required prior to CCC for roads (or when required by Transportation Planning and Engineering);
- that the owner construct a temporary 4 m gravel surface emergency access on 97 Avenue with Stage 1, with T-bollards, to the satisfaction of Transportation Planning and Engineering as shown on the "Conditions of Approval" map, Enclosure I. This roadway will be required prior to CCC for roads (or when required by Transportation Planning and Engineering);
- 14. that the owner construct a temporary 12 m radius gravel surface turnaround with bollards or mini-barriers to the satisfaction of Transportation Planning and Engineering, as shown on the "Conditions of Approval" map, Enclosure I. This turnaround will be required prior to CCC for roads (or when required by Transportation Planning and Engineering);
- 15. that the owner construct a 3 m hard surface shared use path with "Shared Use" signage, lighting, and bollards, within the future MR, to the satisfaction of Transportation Planning and Engineering, and Parks and Biodiversity as shown on the "Conditions of Approval" map, Enclosure I;
- 16. that the owner construct a 2 m mono-walk with straight faced curb and gutter to the satisfaction of Transportation Planning and Engineering, as shown on the "Conditions of Approval" map, Enclosure I;
- 17. that the owner construct a 1.5 m concrete sidewalk with lighting, and bollards, within the walkways, to the satisfaction of Transportation Planning and Engineering, as shown on the "Conditions of Approval" map, Enclosure I;
- 18. that the CCC for the onsite storm sewers will not be issued until such time as the Lewis Farms Storm Outfall is completed and operational, to the satisfaction of Drainage Planning and Engineering;
- 19. that the owner construct a 2.1 m berm centered on property line and a 2.4 m noise attenuation fence contained wholly within private property, as per the City of Edmonton Roadway Design Standards Drawing #5205 and in conformance with the accepted noise study, for all lots backing onto or flanking Stony Plain Road, to the satisfaction of Transportation Planning and Engineering, as shown on the "Condition of Approval" map, Enclosure I;
- 20. that the owner construct a 0.6 m berm centered on property line and 1.8 m noise attenuation fence contained wholly within private property, as per the City of Edmonton Roadway Design Standards Drawing #5205 and in conformance with the accepted noise study, for all lots backing onto or flanking 231 Street, to the satisfaction of Transportation Planning and Engineering, as shown on the "Conditions of Approval" map, Enclosure I;

- 21. that the owner construct all fences wholly on privately-owned lands, to the satisfaction of Transportation Planning and Engineering and Sustainable Development, as shown on the "Conditions of Approval" map, Enclosure I; and
- 22. that the owner is responsible for the landscape design and construction within the Reserve lot, future MR lot, road rights of way, and walkways to the satisfaction of City Departments and affected utility agencies.

Enclosure I is a map of the subdivision identifying major conditions of this approval.

Subsequent to MR dedication the existing DRC for NW 36-52-26W4M will be discharged in full.

Subsequent to MR dedication the existing DRC for Lot B, Plan 5396 NY will be discharged in full.

The City of Edmonton will purchase the 0.82 ha future MR lot.

Please be advised that an appeal may be lodged in accordance to Section 678 of the Municipal Government Act with the Subdivision and Development Appeal Board, 10019 – 103 Avenue NW, Edmonton Alberta, T5J 0G9, within 14 days from the date of the receipt of this decision. The date of receipt of the decision is deemed to be five (5) days from the date the decision is mailed.

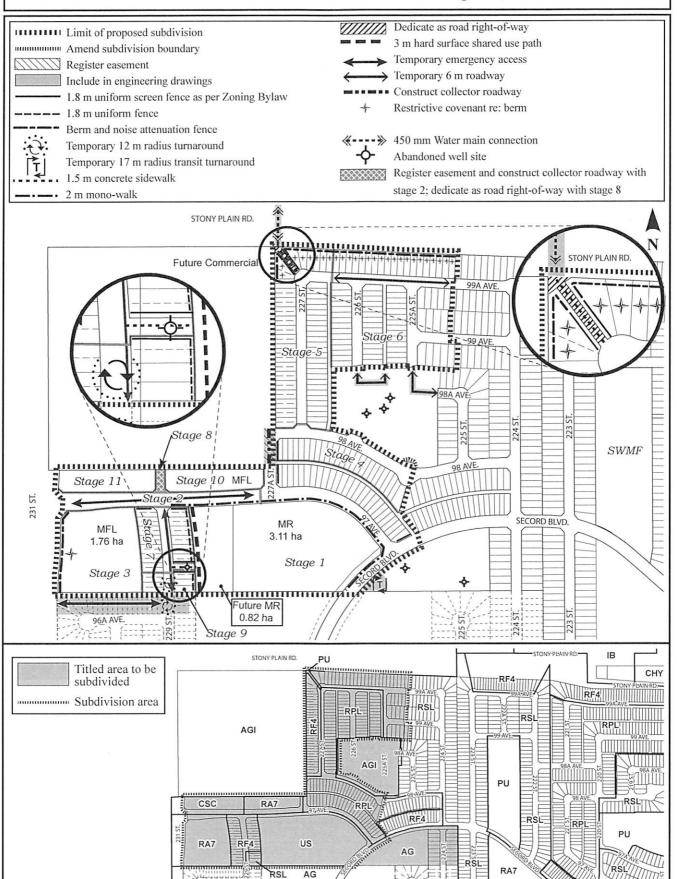
If you have further questions, please contact Kerry Girvan at 780-423-7472 or kerry.girvan@edmonton.ca.

Yours truly,

Blair McDowell Subdivision Authority

BM/kg/Posse #160938026-001

LDA14-0456





5th Floor, 10250 - 101 Street NW Edmonton, Alberta T5J 3P4

August 4, 2016

File NO. LDA15-0502

MMM Group Ltd. 10576 – 113 Street NW Edmonton, AB T5H 3H5

ATTENTION: Shree Shinde

Dear Ms. Shinde:

RE:

Tentative plan of subdivision to create one (1) block shell, to be consolidated with the adjacent eastern parcel for the purposes of land transfer, from the NE 31-52-25-W4M (102 200 810 +1), located south of Stony Plain Road NW and west of 199 Street NW; STEWART GREENS

I The Subdivision by Plan is APPROVED on August 4, 2016, subject to the following conditions:

1. that the owner pay all outstanding property taxes prior to the endorsement of the plan of survey.

Enclosure I is a map of the subdivision identifying major conditions of this approval.

MR will be addressed through future subdivision of the NE 31-52-25-W4M (102 200 810 +1).

Please be advised that an appeal may be lodged in accordance to Section 678 of the Municipal Government Act with the Subdivision and Development Appeal Board, 10019 – 103 Avenue NW, Edmonton Alberta, T5J 0G9, within 14 days from the date of the receipt of this decision. The date of receipt of the decision is deemed to be five (5) days from the date the decision is mailed.

If you have further questions, please contact Stuart Carlyle at 780-496-6068 or stuart.carlyle@edmonton.ca.

Yours truly,

Blair McDowell Subdivision Authority

BM/sc/Posse #181073017-001



5th Floor, 10250 - 101 Street NW Edmonton, Alberta T5J 3P4

August 4, 2016

File NO. LDA16-0132

IBI Group Inc. 300, 10830 Jasper Avenue Edmonton, AB T5J 2B3

ATTENTION: David Symes

Dear Mr. Symes:

RE:

Tentative plan of subdivision to create 92 single detached residential lots, 80 semi-detached residential lots, one (1) multiple family lot (MFL), two (2) Public Utility lots, and portion of roadway to be closed, from the SW 14-51-25-W4M located north of 41 Avenue SW and east of 156 Street SW; **CHAPPELLE**

I The Subdivision by Plan is APPROVED on August 4, 2016, subject to the following conditions:

- 1. that the owner provide Municipal Reserve (MR) in the amount of 2.393 ha by a Deferred Reserve Caveat (DRC) registered against Lot N, Block 99, Plan 152 2816 pursuant to Section 669 of the Municipal Government Act;
- 2. that the owner enter into a Servicing Agreement with the City of Edmonton pursuant to Section 655 of the Municipal Government Act;
- 3. that the owner prepare the necessary plans and documentation to grant new or carry forward existing easements and restrictive covenants in favour of the City of Edmonton, EPCOR Distribution & Transmission Inc., and EPCOR Water Services Inc., as required by the aforementioned agencies or shown on the engineering drawings that are deemed to be part of the Servicing Agreement;
- 4. that the owner be permitted to register this plan of subdivision in stages, at the discretion of the Chief Subdivision Officer, having regard to the provision of roadways, Municipal Reserve (MR) and the logical extension of services, as shown on the "Conditions of Approval" map, Enclosure I;
- 5. that LDA16-0222 to amend the Edmonton Zoning Bylaw shall be approved prior to the endorsement of stage 3 of this subdivision;
- 6. that LDA16-0123 to close a portion of Chappelle Road SW shall be approved prior to the endorsement of stage 2 of this subdivision;
- 7. that the owner register a noise attenuation berm restrictive covenant in favour of the City of Edmonton against the lots backing onto and flanking 41 Avenue SW, to protect the integrity of the berm, as shown on the "Conditions of Approval" map, Enclosure I; and

8. that the owner pay all outstanding property taxes prior to the endorsement of the plan of survey.

II That the Servicing Agreement required in Clause I (2) contain, among other things, the following:

- 1. that the owner pay all servicing costs, assessments, roadway modification costs (including but not limited to sidewalk, shared use path and/or transit infrastructure), construction costs and inspection costs required by this subdivision;
- 2. that the owner pay all costs specified in the Servicing Agreement prior to endorsement of the plan of survey;
- 3. that the owner pay the Drainage Assessments applicable to this subdivision;
- 4. that the owner pay the Arterial Roadway Assessments applicable to this subdivision;
- 5. that the owner submits an Erosion and Sediment Control (ESC) Plan specific for this development and for implementation during and after construction in accordance with the City of Edmonton ESC Guidelines and Field Manual;
- 6. that the owner submits detailed engineering drawings and technical studies in accordance with the City of Edmonton Design and Construction Standards and to the satisfaction of the City Departments and affected utility agencies;
- 7. that the engineering drawings include the first two (2) lanes of 41 Avenue SW to an arterial roadway standard including shared use path, concrete sidewalk, channelization, access, intersections, lighting, landscaping and any transitional improvements, intersection improvements and turn bays, to the satisfaction of Transportation Planning and Engineering, as shown on the "Conditions of Approval" map, Enclosure II. Preliminary plans are required to be approved for 41 Avenue SW prior to the approval of engineering drawings for arterial and subdivision, to the satisfaction of Transportation Planning and Engineering;
- 8. that the engineering drawings include and the owner construct a 3 m hard surface shared use path with "Shared Use" signage and bollards, within the Public Utility lots, to the satisfaction of Transportation Planning and Engineering, as shown on the "Conditions of Approval" map, Enclosure I;
- 9. that the owner construct a 1.5 m concrete sidewalk with lighting, and bollards, within the walkway, to the satisfaction of Transportation Planning and Engineering, as shown on the "Conditions of Approval" map, Enclosure I;
- that the owner construct a 1 m berm centered on property line and 1.8 m noise attenuation fence contained wholly within private property, as per the City of Edmonton Roadway Design Standards Drawing #5205 and in conformance with the accepted noise study, for all lots backing onto and flanking 41 Avenue SW, to the satisfaction of Transportation Planning and Engineering, as shown on the "Conditions of Approval" map, Enclosure I;
- that the owner construct all fences wholly on privately-owned lands, to the satisfaction of Transportation Planning and Engineering and Parks and Biodiversity, as shown on the "Conditions of Approval" map, Enclosure I; and

12. that the owner is responsible for the landscape design and construction within the Public Utility lot, road rights of way and walkways, to the satisfaction of City Departments and affected utility agencies.

Enclosures I and II are maps of the subdivision identifying major conditions of this approval.

MR for the SW 14-51-25-W4M in the amount of 2.393 ha was addressed by DRC through LDA14-0160. The DRC amount will be transferred to Lot N, Block 99, Plan 152 2816.

Please be advised that an appeal may be lodged in accordance to Section 678 of the Municipal Government Act with the Subdivision and Development Appeal Board, 10019 – 103 Avenue NW, Edmonton Alberta, T5J 0G9, within 14 days from the date of the receipt of this decision. The date of receipt of the decision is deemed to be five (5) days from the date the decision is mailed.

If you have further questions, please contact Marco Beraldo at 780-496-6092 or marco.beraldo@edmonton.ca.

Yours truly,

Blair McDowell Subdivision Authority

BM/mb/Posse #187323213-001

LDA16-0132

Limit of proposed subdivision

1.8 m uniform screen fence as per Zoning Bylaw

1.2 m uniform fence

Berm and noise attenuation fence

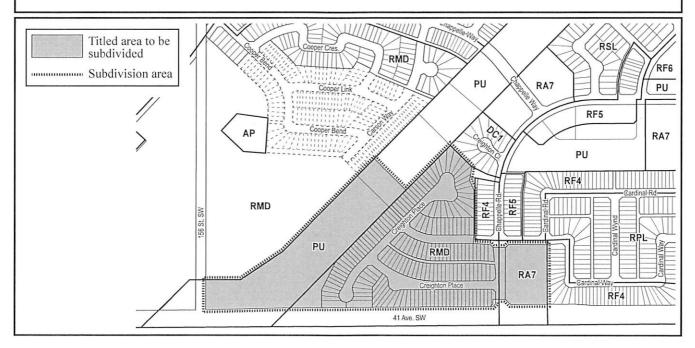
1.5 m concrete sidewalk

3 m hard surface shared use path

Restrictive Covenant re: Berm

Include in engineering drawings





NOTE: All roads shown on this map are within the SW quadrant



5th Floor, 10250 - 101 Street NW Edmonton, Alberta T5J 3P4

August 4, 2016

File NO. LDA16-0274

Hagen Surveys Ltd. 8929 – 20 Street NW Edmonton, AB T6P 1K8

ATTENTION: Roy Maxwell

Dear Mr. Maxwell:

RE: Tentative plan of subdivision to create one (1) industrial lot, from the NW-31-53-23-W4M, located north of 153 Avenue NW and east of Fort Road NW; **GORMAN**

I The Subdivision by Plan is APPROVED on August 4, 2016, subject to the following conditions:

- 1. that the owner enter into a Servicing Agreement with the City of Edmonton pursuant to Section 655 of the Municipal Government Act;
- 2. that the owner prepare the necessary plans and documentation to grant new or carry forward existing easements and restrictive covenants in favour of the City of Edmonton, EPCOR Distribution & Transmission Inc., and EPCOR Water Services Inc., as required by the aforementioned agencies or shown on the engineering drawings that are deemed to be part of the Servicing Agreement;
- 3. that the owner obtain a permit to demolish the existing structure on the property line prior to endorsement of the final plan. Demolition permits can be obtained from Sustainable Development;
- 4. that the gravel accesses be replaced with a hard surface to the satisfaction of Transportaion Planning and Engineering; and
- 5. that the owner pay all outstanding property taxes prior to the endorsement of the plan of survey.

II That the Servicing Agreement required in Clause I (1) contain, among other things, the following:

- 1. that the owner pay all servicing costs, assessments, roadway modification costs (including but not limited to sidewalk, shared use path and/or transit infrastructure), construction costs and inspection costs required by this subdivision;
- 2. that the owner pay all costs specified in the Servicing Agreement prior to endorsement of the plan of survey;

- 3. that the owner pay the Arterial Roadway Assessments applicable to this subdivision;
- 4. that the owner submits an Erosion and Sediment Control (ESC) Plan specific for this development and for implementation during and after construction in accordance with the City of Edmonton ESC Guidelines and Field Manual;
- 5. that the owner submits detailed engineering drawings and technical studies in accordance with the City of Edmonton Design and Construction Standards and to the satisfaction of the City Departments and affected utility agencies; and
- 6. that the owner construct a 1.83 m chain link fence contained wholly within private property, as per the City of Edmonton Roadway Design Standards Drawing #5205, for all lots backing onto the CNR railway right-of-way, to the satisfaction of Transportation Planning and Engineering, as shown on the "Conditions of Approval" map, Enclosure I.

Enclosure I is a map of the subdivision identifying major conditions of this approval.

Municipal Reserve for NW-31-53-23-W4M was addressed by providing money in place through SUB03-0011.

Please be advised that, as per the Sewers and Waterworks Bylaws, existing and future services cannot cross the proposed property line.

Please be advised that if power service crosses the proposed property line the owner may be required to provide a blanket easement in favour of EPCOR Distribution & Transmission Inc. If required, said easement shall be registered prior to or concurrent with the final plan (contact EPCOR Land and Administration Group at 780-412-3252).

Please be advised that the owner shall ensure that any change in property boundaries does not cause any structures on site to become non-compliant with the Safety Codes Act and Alberta Building Code. Permits may be required for such changes. Please contact 311 for more information.

Please be advised that an appeal may be lodged in accordance to Section 678 of the Municipal Government Act with the Subdivision and Development Appeal Board, 10019 – 103 Avenue NW, Edmonton Alberta, T5J 0G9, within 14 days from the date of the receipt of this decision. The date of receipt of the decision is deemed to be five (5) days from the date the decision is mailed.

If you have further questions, please contact Luke Cormier at 780-496-7370 or luke.cormier@edmonton.ca.

Yours truly,

Blair McDowell Subdivision Authority

BM/lc/Posse #222687251-001

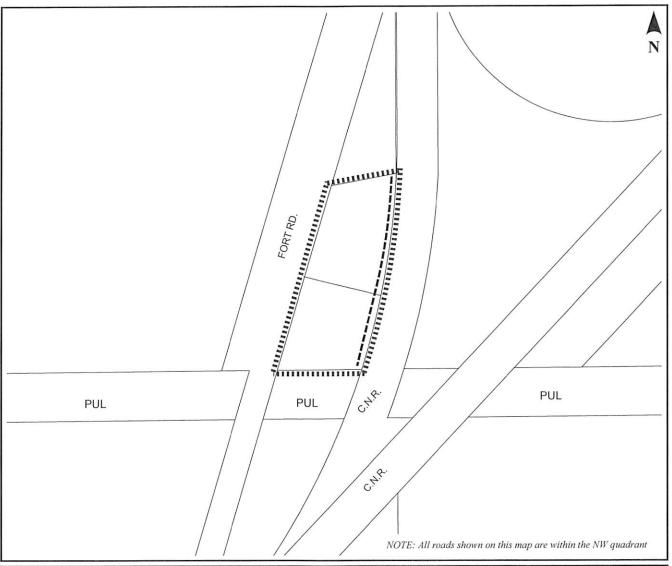
SUBDIVISION CONDITIONS OF APPROVAL MAP

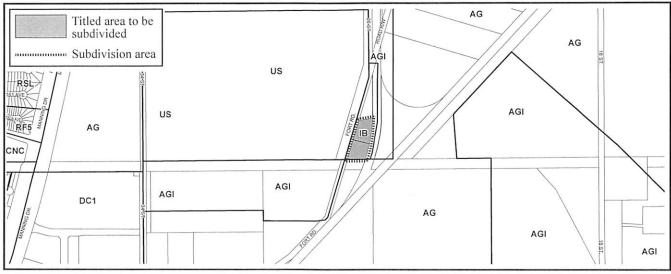
August 4, 2016

LDA16-0274

Limit of proposed subdivision

---- 1.8 m uniform screen fence







5th Floor, 10250 - 101 Street NW Edmonton, Alberta T5J 3P4

August 4, 2016

File NO. LDA15-0386

Hagen Surveys Ltd. 8929 – 20 Street NW Edmonton, AB T6P 1K8

ATTENTION: Roy Maxwell

Dear Mr. Maxwell:

RE:

Tentative plan of subdivision to create one (1) additional single detached residential lot from Lot 1, Block 3, Plan 1522 AS, located south of 88 Avenue NW and east of 89 Street NW; **BONNIE DOON**

The Subdivision by Plan is APPROVED on August 4, 2016, subject to the following conditions:

- 1. that the owner obtain a permit to demolish the existing dwelling and garage prior to endorsement of the final plan. Demolition permits can be obtained from Development Services; and
- 2. that the owner pay all outstanding property taxes prior to the endorsement of the plan of survey.

Please be advised of the following:

- that the owner is required to make satisfactory arrangements for, and pay all costs associated with separate servicing to each lot, as well as the modification, relocation and/or removal of existing services. For further information, please contact: EPCOR Distribution & Transmission Inc. (780-412-4000), TELUS Communications (Edmonton) Inc. (Residential and Business 780-423-2500), ATCO Gas (780-424-5222) and Drainage Planning and Engineering (water and sewer 780-496-5444);
- 2. that the existing services (water and sanitary) enter the proposed subdivision approximately 4.7 m west of the east property line to service proposed Lot 26 (see attached comments from Drainage Planning and Engineering). As per the Sewers and Waterworks Bylaws, these services cannot cross the proposed property line;
- 3. that if power service crosses the proposed property line the owner may be required to provide a blanket easement in favour of EPCOR Distribution & Transmission Inc. If required, said easement shall be registered prior to or concurrent with the final plan (contact EPCOR Land and Administration Group at 780-412-3252);
- 4. that the owner shall ensure that any change in property boundaries does not cause any structures on site to become non-compliant with the *Safety Codes Act* and *Alberta Building Code*. Permits may be required for such changes. Please contact 311 for more information:

- 5. that the next step in the subdivision process is to have a legal instrument prepared (ie. Plan of Survey) in order to register the approved subdivision. The legal instrument is then forwarded to the City for endorsement along with the endorsement fee (\$636.00) and subsequently released to the applicant for registration at the Land Titles Office;
- 6. that the Subdivision Authority will not endorse the plan of subdivision or other instrument until the appeal period as prescribed by the Municipal Government Act, 2000 has lapsed;
- 7. that the approval is valid for one (1) year from the date on which the subdivision approval is given to the application. An extension beyond that time may be granted by the City of Edmonton; and
- 8. that the owner may lodge an appeal in accordance with Section 678 of the Municipal Government Act with the Subdivision and Development Appeal Board, 10019 103 Avenue NW, Edmonton Alberta, T5J 0G9, within 14 days from the date of the receipt of this decision. The date of receipt of the decision is deemed to be five (5) days from the date the decision is mailed.

If you have further questions, please contact Stuart Carlyle at 780-496-6068 or stuart.carlyle@edmonton.ca.

Yours truly,

Blair McDowell Subdivision Authority

BM/sc/Posse #177723977-001

WASS ATTACHMENT FOR CIRCULATION RESPONSE

DATE: July 21, 2016 SUSTAINABLE DEVELOPMENT

DEPT. FILE NO.: LDA/15 - 0386(SUB)

CADASTRAL NO.: 931+36-11 CONTACT: Stuart Carlyle

SUBDIVISION: Bonnie Doon OUR FILE NO.: 51-014-011-009

PREPARED BY: Greg Derkach

Water and Sewer Servicing Section

Drainage Services

The Water and Sewer Servicing Section of Drainage Services has reviewed the proposal and have the following comments.

Water and Sewer Service Information

Plan 1522AS, Blk 3, Lot 1 / 8827 – 88 Avenue

Proposed Lot 26, Blk 3 (0.036ha parcel)

• 1-20mm water service and 1-150mm sanitary service exists off 88 Avenue at 4.7m West of the East Property Line of Lot 1.

Proposed Lot 25, Blk 3 (0.036ha parcel)

• Our records indicate that no water and/or sewer services exist directly off city mains.

Water and Sewer Servicing Conditions

- 1. It is required under the City's Drainage Bylaw and EPCOR Water Standards that <u>each</u> separately titled parcel <u>must</u> be independently serviced with water and sewer services directly off public mains. A private water and sewer system cannot cross one separately titled parcel to service another and cannot be used to service more than one separately titled parcel.
- 2. As per the Drainage Bylaw, no owner shall drain their property in such a manner as to cause or have potential to cause a nuisance, hazard, or damage to their property or to adjacent parcels. Drainage Services will determine and specify the location of release of storm water and subsurface drainage to a sewer service, an overland route, or a specific overflow point on or from the parcel. Each separately titled parcel must drain the storm water and subsurface drainage entirely to its own private drainage system.
- 3. New water and sewer services will be required for proposed Lot 25 directly off city mains prior to subdivision approval.
- 4. Construction charges will apply for any new water, sanitary and/or storm services required which will be constructed by the City from the main to the Property Line.

General

- 1. Refer to comments from other sections of Drainage Services regarding sewer main locations, capacities and/or mainline extensions.
- 2. Also, refer to comments from Water Engineering regarding water main locations, capacities and/or mainline extensions.
- c. Epcor Water Services ecirc-water@epcor.ca

TENTATIVE PLAN

SHOWING SUBDIVISION OF

LOT 1, BLK. 3, PLAN 1522 A.S.

N.W.1/4 SEC.27-52-24-4

EDMONTON ALBERTA


SCALE 1:200 2015 N.R. RONSKO, A.L.S.

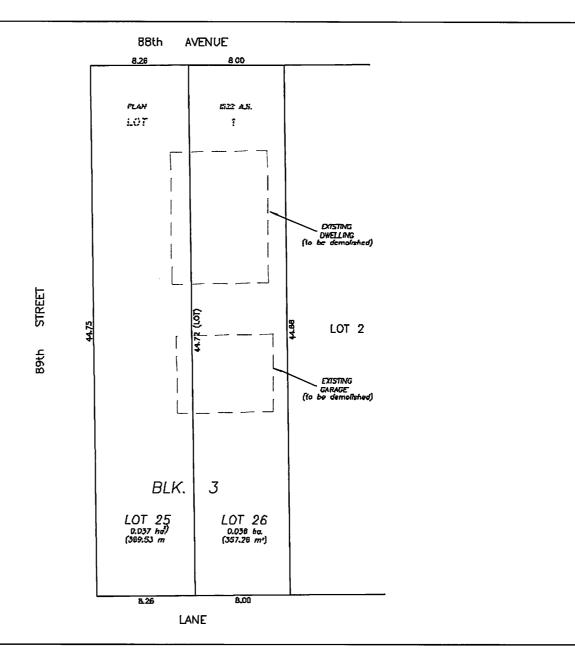


NOTE:

- DISTANCES ARE APPROXIMATE AND ARE IN METRES AND DECIMALS THEREOF

- AREA DEALT WITH BOUNDED THUS







5th Floor, 10250 - 101 Street NW Edmonton, Alberta T5J 3P4

August 4, 2016

File NO. LDA16-0139

Brian Pelechytik 8923 – 148 Street NW Edmonton, AB T5R 0Z8

Dear Mr. Pelechytik:

RE:

Tentative plan of subdivision to create one (1) additional residential lot from Lot 48, Block 5, Plan 6675 KS, located north of 80 Avenue NW and east of 161 Street NW; **ELMWOOD**

The Subdivision by Plan is APPROVED on August 4, 2016, subject to the following conditions:

1. that the owner pay all outstanding property taxes prior to the endorsement of the plan of survey.

Please be advised of the following:

- that the owner is required to make satisfactory arrangements for, and pay all costs associated with separate servicing to each lot, as well as the modification, relocation and/or removal of existing services. For further information, please contact: EPCOR Distribution & Transmission Inc. (780-412-4000), TELUS Communications (Edmonton) Inc. (Residential and Business 780-423-2500), ATCO Gas (780-424-5222) and Drainage Planning and Engineering (water and sewer 780-496-5444);
- 2. that the existing services (water and sanitary) enter the proposed subdivision approximately 11.3 m north of the south property line off of 161 Street NW to service the proposed north lot (see attached comments from Drainage Planning and Engineering). As per the Sewers and Waterworks Bylaws, these services cannot cross the proposed property line;
- 3. that if power service crosses the proposed property line the owner may be required to provide a blanket easement in favour of EPCOR Distribution & Transmission Inc. If required, said easement shall be registered prior to or concurrent with the final plan (contact EPCOR Land and Administration Group at 780-412-3252);
- 4. that the next step in the subdivision process is to have a legal instrument prepared (ie. Plan of Survey) in order to register the approved subdivision. The legal instrument is then forwarded to the City for endorsement along with the endorsement fee (\$636.00) and subsequently released to the applicant for registration at the Land Titles Office;
- 5. that the Subdivision Authority will not endorse the plan of subdivision or other instrument until the appeal period as prescribed by the Municipal Government Act, 2000 has lapsed;
- 6. that the approval is valid for one (1) year from the date on which the subdivision approval is given to the application. An extension beyond that time may be granted by the City of Edmonton; and

7. that the owner may lodge an appeal in accordance with Section 678 of the Municipal Government Act with the Subdivision and Development Appeal Board, 10019 – 103 Avenue NW, Edmonton Alberta, T5J 0G9, within 14 days from the date of the receipt of this decision. The date of receipt of the decision is deemed to be five (5) days from the date the decision is mailed.

If you have further questions, please contact Stuart Carlyle at 780-496-6068 or stuart.carlyle@edmonton.ca.

Yours truly,

Blair McDowell Subdivision Authority

BM/sc/Posse #184079112-001

WASS ATTACHMENT FOR CIRCULATION RESPONSE

DATE: July 7, 2016 SUSTAINABLE DEVELOPMENT

DEPT. FILE NO.: LDA/16 - 0139(SUB)

CADASTRAL NO.: 931+28-02 CONTACT: Stuart Carlyle

SUBDIVISION: Elmwood OUR FILE NO.: 51-014-011-009

PREPARED BY: Greg Derkach

Water and Sewer Servicing Section

Drainage Services

The Water and Sewer Servicing Section of Drainage Services has reviewed the proposal and have the following comments.

Water and Sewer Service Information

Plan 6675KS, Blk 5, Lot 48 / 8017 – 161 Street

Proposed North Lot

• 1-20mm water service, 1-150mm sanitary service and 1-150mm storm service exist off 161 Street at 11.3m North of the South Property Line of Lot 48.

Proposed South Lot

• Our records indicate that no water and/or sewer services exist directly off city mains.

Water and Sewer Servicing Conditions

- 1. It is required under the City's Drainage Bylaw and EPCOR Water Standards that <u>each</u> separately titled parcel <u>must</u> be independently serviced with water and sewer services directly off public mains. A private water and sewer system cannot cross one separately titled parcel to service another and cannot be used to service more than one separately titled parcel.
- 2. As per the Drainage Bylaw, no owner shall drain their property in such a manner as to cause or have potential to cause a nuisance, hazard, or damage to their property or to adjacent parcels. Drainage Services will determine and specify the location of release of storm water and subsurface drainage to a sewer service, an overland route, or a specific overflow point on or from the parcel. Each separately titled parcel must drain the storm water and subsurface drainage entirely to its own private drainage system.
- 3. New water, sanitary and storm services will be required for the proposed South Lot directly off city mains prior to subdivision approval.
- 4. Construction charges will apply for any new water, sanitary and/or storm services required which will be constructed by the City from the main to the Property Line.

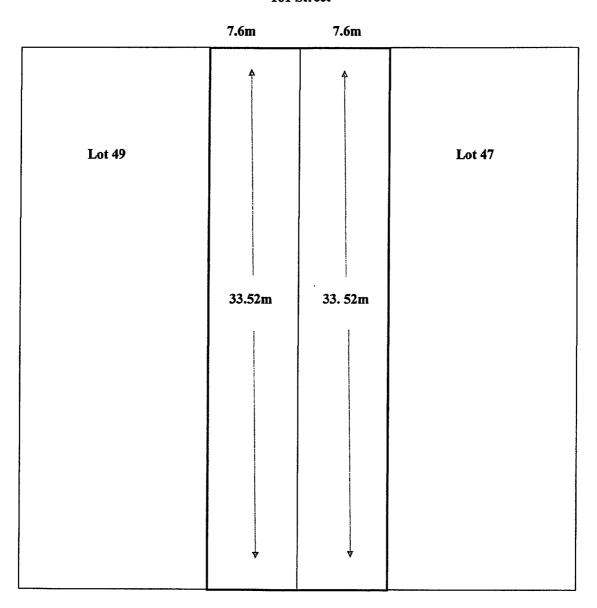
General

- 1. Refer to comments from other sections of Drainage Services regarding sewer main locations, capacities and/or mainline extensions.
- 2. Also, refer to comments from Water Engineering regarding water main locations, capacities and/or mainline extensions.
- c. Epcor Water Services ecirc-water@epcor.ca

Tentative Plan of Proposed Subdivision Legal Description (Lot 48, Block 5, Plan 6675ks)

81 Avenue →

161 Street



Lane



5th Floor, 10250 - 101 Street NW Edmonton, Alberta T5J 3P4

August 4, 2016

File NO. LDA16-0190

Pals Geomatics Corp. 10704 176 Street NW Edmonton, AB T5S 1G7

ATTENTION: David McArthur

Dear Mr. McAthur:

RE:

Tentative plan of subdivision to create separate titles for a semi-detached dwelling on Lot 10, Block 65, Plan 965 AH, located south of 106 Avenue NW and east of 150 Street NW; CANORA

The Subdivision by Plan is APPROVED on August 4, 2016, subject to the following conditions:

- 1. that the owner obtain a permit to demolish the existing dwelling and garage prior to endorsement of the final plan. Demolition permits can be obtained from Development Services;
- 2. that the owner make satisfactory arrangements with Drainage Planning and Engineering for the provision of separate services (water and sanitary) to the proposed Lot 10B; and
- 3. that the owner pay all outstanding property taxes prior to the endorsement of the plan of survey.

Please be advised of the following:

- that the owner is required to make satisfactory arrangements for, and pay all costs associated with separate servicing to each lot, as well as the modification, relocation and/or removal of existing services. For further information, please contact: EPCOR Distribution & Transmission Inc. (780-412-4000), TELUS Communications (Edmonton) Inc. (Residential and Business 780-423-2500), ATCO Gas (780-424-5222) and Drainage Planning and Engineering (water and sewer 780-496-5444);
- 2. that the existing services (water and sanitary) enter the proposed subdivision approximately 8.9 m south of the north property line off of the lane to service proposed Lot 10A (see attached comments from Drainage Planning and Engineering). As per the Sewers and Waterworks Bylaws, these services cannot cross the proposed property line;
- 3. that if power service crosses the proposed property line the owner may be required to provide a blanket easement in favour of EPCOR Distribution & Transmission Inc. If required, said easement shall be registered prior to or concurrent with the final plan (contact EPCOR Land and Administration Group at 780-412-3252);

- 4. that the owner shall ensure that any change in property boundaries does not cause any structures on site to become non-compliant with the Safety Codes Act and Alberta Building Code. Permits may be required for such changes. Please contact 311 for more information;
- 5. that the next step in the subdivision process is to have a legal instrument prepared (ie. Plan of Survey) in order to register the approved subdivision. The legal instrument is then forwarded to the City for endorsement along with the endorsement fee (\$636.00) and subsequently released to the applicant for registration at the Land Titles Office;
- 6. that the Subdivision Authority will not endorse the plan of subdivision or other instrument until the appeal period as prescribed by the Municipal Government Act, 2000 has lapsed;
- 7. that the approval is valid for one (1) year from the date on which the subdivision approval is given to the application. An extension beyond that time may be granted by the City of Edmonton; and
- 8. that the owner may lodge an appeal in accordance with Section 678 of the Municipal Government Act with the Subdivision and Development Appeal Board, 10019 103 Avenue NW, Edmonton Alberta, T5J 0G9, within 14 days from the date of the receipt of this decision. The date of receipt of the decision is deemed to be five (5) days from the date the decision is mailed.

If you have further questions, please contact Stuart Carlyle at 780-496-6068 or stuart.carlyle@edmonton.ca.

Yours truly,

Blair McDowell Subdivision Authority

BM/sc/Posse #219496004-001

WASS ATTACHMENT FOR CIRCULATION RESPONSE

DATE: May 26, 2016 SUSTAINABLE DEVELOPMENT

DEPT. FILE NO.: LDA/16 - 0190(SUB)

CADASTRAL NO.: 934+28-11 CONTACT: Gilbert Quashie-Sam

SUBDIVISION: Canora OUR FILE NO.: 51-014-011-009

PREPARED BY: Greg Derkach

Water and Sewer Servicing Section

Drainage Services

The Water and Sewer Servicing Section of Drainage Services has reviewed the proposal and have the following comments.

Water and Sewer Service Information

Plan 965AH, Blk 65, Lot 10 / 10535 – 150 Street

Proposed Lot 10A, Blk 65

• 1-20mm water service and 1-150mm sanitary service exists off the Lane East of 150 Street at 8.9m South of the North Property Line of Lot 10.

Proposed Lot 10B, Blk 65

• Our records indicate that no water and/or sewer services exist directly off city mains.

Water and Sewer Servicing Conditions

- 1. It is required under the City's Drainage Bylaw and EPCOR Water Standards that <u>each</u> separately titled parcel <u>must</u> be independently serviced with water and sewer services directly off public mains. A private water and sewer system cannot cross one separately titled parcel to service another and cannot be used to service more than one separately titled parcel.
- 2. As per the Drainage Bylaw, no owner shall drain their property in such a manner as to cause or have potential to cause a nuisance, hazard, or damage to their property or to adjacent parcels. Drainage Services will determine and specify the location of release of storm water and subsurface drainage to a sewer service, an overland route, or a specific overflow point on or from the parcel. Each separately titled parcel must drain the storm water and subsurface drainage entirely to its own private drainage system.
- 3. New water and sewer services will be required for proposed Lot 10B directly off city mains prior to subdivision approval.
- 4. Construction charges will apply for any new water, sanitary and/or storm services required which will be constructed by the City from the main to the Property Line.

General

- 1. Refer to comments from other sections of Drainage Services regarding sewer main locations, capacities and/or mainline extensions.
- 2. Also, refer to comments from Water Engineering regarding water main locations, capacities and/or mainline extensions.
- c. Epcor Water Services ecirc-water@epcor.ca





		LOT 11B	65	
		LOT 11A	BLOCK	
		44.56		
7.62	10 65 AH	LOT 10B	65	7.62
		44.56		
7.62	LOT BLOCK PLAN	LOT 10A	BLOCK	7.62
		44.56		
		LOT D BLOCK 65 PLAN 1565 HW		

J AND P CONSTRUCTION

NOTES:

- ALL DISTANCES ARE SHOWN IN METRES AND DECIMALS THEREOF.
- ALL INFORMATION SHOWN ON THIS PLAN IS BOTH TENTATIVE AND PRELIMINARY, AND SUBJECT TO CHANGE BY THE 'PLAN OF SURVEY'.
- THE BOUNDARY SHOWN, EVEN IF ANNOTATED, IS SUBJECT TO CHANGE BY THE 'PLAN OF SURVEY'.
- THE ZONING OF THIS SUBJECT AREA IS RF2.



0	APR.12/16	ORIGINAL PLAN COMPLETED	JF	
REV. NO.	DATE	ITEM	BY	
	REVISIONS			

CANORA

TENTATIVE PLAN SHOWING PROPOSED

SUBDIVISION

OF

LOT 10, BLOCK 65, PLAN 965 AH

WITHIN THE

N.W. 1/4 SEC. 2 - TWP. 53 - RGE. 25 - W. 4TH MER.

EDMONTON - ALBERTA

2016 0 2.5 5 7.5 10 15 METRES SCALE: 1:250



Phone: (780) 455 - 3177 Fax: (780) 451 - 2047 Email: edmonton@palsgeomatics.com 10704-176 Street NW, Edmonton, Alberta T5S 1G7

LE NO. 61600012T

DRAFTED BY:

CHECKED BY:



5th Floor, 10250 - 101 Street NW Edmonton, Alberta T5J 3P4

August 4, 2016

File NO. LDA16-0265

Geodetic Surveys and Engeneering Ltd. 9538 – 87 Street NW Edmonton, AB T6C 3J1

ATTENTION: Paul Chan

Dear Mr. Chan:

RE: Tentative plan of subdivision to create one (1) additional residential lot from Lot 22, Block 5, Plan 4068 HW, located north of 122 Avenue NW and east of 128 Street NW; **SHERBROOKE**

The Subdivision by Plan is APPROVED on August 4, 2016, subject to the following conditions:

- that the owner obtain a permit to demolish the existing dwelling and garage prior to endorsement of the final plan. Demolition permits can be obtained from Development Services; and
- 2. that the owner pay all outstanding property taxes prior to the endorsement of the plan of survey.

Please be advised of the following:

- that the owner is required to make satisfactory arrangements for, and pay all costs associated with separate servicing to each lot, as well as the modification, relocation and/or removal of existing services. For further information, please contact: EPCOR Distribution & Transmission Inc. (780-412-4000), TELUS Communications (Edmonton) Inc. (Residential and Business 780-423-2500), ATCO Gas (780-424-5222) and Drainage Planning and Engineering (water and sewer 780-496-5444);
- 2. that the existing services (water and sanitary) enter the proposed subdivision approximately 7.8 m south of the north property line off of the lane to service proposed Lot 22A (see attached comments from Drainage Planning and Engineering). As per the Sewers and Waterworks Bylaws, these services cannot cross the proposed property line;
- 3. that if power service crosses the proposed property line the owner may be required to provide a blanket easement in favour of EPCOR Distribution & Transmission Inc. If required, said easement shall be registered prior to or concurrent with the final plan (contact EPCOR Land and Administration Group at 780-412-3252);
- 4. that the owner shall ensure that any change in property boundaries does not cause any structures on site to become non-compliant with the *Safety Codes Act* and *Alberta Building Code*. Permits may be required for such changes. Please contact 311 for more information;

- 5. that the next step in the subdivision process is to have a legal instrument prepared (ie. Plan of Survey) in order to register the approved subdivision. The legal instrument is then forwarded to the City for endorsement along with the endorsement fee (\$636.00) and subsequently released to the applicant for registration at the Land Titles Office;
- 6. that the Subdivision Authority will not endorse the plan of subdivision or other instrument until the appeal period as prescribed by the Municipal Government Act, 2000 has lapsed;
- 7. that the approval is valid for one (1) year from the date on which the subdivision approval is given to the application. An extension beyond that time may be granted by the City of Edmonton; and
- 8. that the owner may lodge an appeal in accordance with Section 678 of the Municipal Government Act with the Subdivision and Development Appeal Board, 10019 103 Avenue NW, Edmonton Alberta, T5J 0G9, within 14 days from the date of the receipt of this decision. The date of receipt of the decision is deemed to be five (5) days from the date the decision is mailed.

If you have further questions, please contact Stuart Carlyle at 780-496-6068 or stuart.carlyle@edmonton.ca.

Yours truly,

Blair McDowell Subdivision Authority

BM/sc/Posse #223581339-001

WASS ATTACHMENT FOR CIRCULATION RESPONSE

DATE: July 7th, 2016 SUSTAINABLE DEVELOPMENT

DEPT. FILE NO.: LDA/16-0265(SUB)

CADASTRAL NO.: 937+32-13 CONTACT: Gilbert Quashie-Sam

SUBDIVISION: Sherbrooke OUR FILE NO.: 51-014-011-009

PREPARED BY: Joern Seemann

Water and Sewer Servicing Section

Drainage Services

The Water and Sewer Servicing Section of Drainage Services has reviewed the proposal and have the following comments:

Water and Sewer Service Information

Following is the water and sewer servicing information for the proposed re-subdivision parcel(s):

Proposed Lot 22A, Block 5

• 1-20mm water service and 1-150mm sanitary service exist in common trench on the lane east of 128th St at 7.8m south of the north property line of lot 22.

Proposed Lot 22B, Block 5

Our records indicate that no water and/or sewer services exist to the proposed subdivision parcel directly off city mains.

Water and Sewer Servicing Conditions

- 1. It is required under the City's Drainage Bylaw and EPCOR Water Standards that <u>each</u> separately titled parcel <u>must</u> be independently serviced with water and sewer services directly off public mains. A private water and sewer system cannot cross one separately titled parcel to service another and cannot be used to service more than one separately titled parcel.
- 2. As per the Drainage Bylaw, no owner shall drain their property in such a manner as to cause or have potential to cause a nuisance, hazard, or damage to their property or to adjacent parcels. Drainage Services will determine and specify the location of release of storm water and subsurface drainage to a sewer service, an overland route, or a specific overflow point on or from the parcel. Each separately titled parcel must drain the storm water and subsurface drainage entirely to its own private drainage system.
- 3. New water and sanitary services will be required for proposed Lot 22B directly off city mains prior to subdivision approval.
- 4. Construction charges will apply for any new water, sanitary and storm services required which will be constructed by the City.

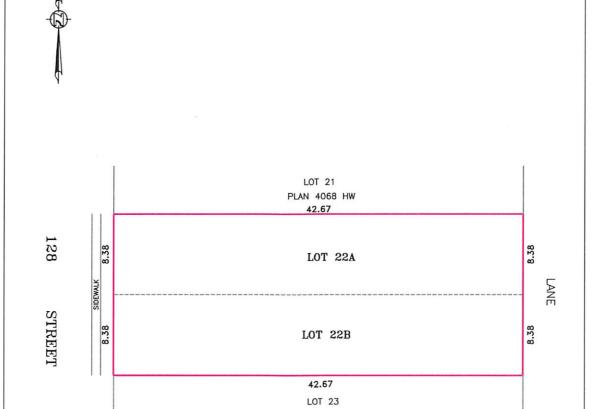
General

- 1. Refer to comments from other sections of Drainage Services regarding sewer main locations, capacities and/or mainline extensions.
- 2. Also, refer to comments from Water Engineering regarding watermain locations, capacities and/or mainline extensions.
- c. Epcor Water Services ecirc-water@epcor.ca

TENTATIVE PLAN SHOWING PROPOSED SUBDIVISION

LOT 22, BLOCK 5, PLAN 4068 HW SE. 1/4 SEC. 13, TWP. 53, RGE. 25, W.4M EDMONTON - ALBERTA

- AND CONTAINS 0.071 ha.



PLAN 4068 HW

GEODETIC	SURVEYS &	ENGINEERING LTD.	
9538	87th STREET, EDMONTON	, ALBERTA. T6C 3J1	
Ph. (780) 465-3389	Fax. (780) 465-5400	email: geodetic@telusplanet.net	
DC			٠

DRAWN BY:	P.S.	COME 4 700	10D N 446007
DATE :	JUNE 9th, 2016.	SCALE 1 : 300	JOB No. 116823



5th Floor. 10250 - 101 Street NW Edmonton, Alberta T5J 3P4

August 4, 2016

File NO. LDA16-0268

Geodetic Surveys and Engineering Ltd. 9538 - 87 Street NW Edmonton, AB T6C 3J1

ATTENTION: Paul Chan

Dear Mr. Chan:

RE:

Tentative plan of subdivision to create separate titles for a semi-detached dwelling on Lot 9, Block 13, Plan 1916 HW, located north of 112 Avenue NW and east of 122 Street NW;

INGLEWOOD

The Subdivision by Plan is APPROVED on August 4, 2016, subject to the following conditions:

1. that the owner pay all outstanding property taxes prior to the endorsement of the plan of survey.

Please be advised of the following:

- 1. that the owner is required to make satisfactory arrangements for, and pay all costs associated with separate servicing to each lot, as well as the modification, relocation and/or removal of For further information, please contact: EPCOR Distribution & Transmission Inc. (780-412-4000), TELUS Communications (Edmonton) Inc. (Residential and Business 780-423-2500), ATCO Gas (780-424-5222) and Drainage Planning and Engineering (water and sewer 780-496-5444);
- 2. that if power service crosses the proposed property line the owner may be required to provide a blanket easement in favour of EPCOR Distribution & Transmission Inc. If required, said easement shall be registered prior to or concurrent with the final plan (contact EPCOR Land and Administration Group at 780-412-3252);
- 3. that the next step in the subdivision process is to have a legal instrument prepared (ie. Plan of Survey) in order to register the approved subdivision. The legal instrument is then forwarded to the City for endorsement along with the endorsement fee (\$636.00) and subsequently released to the applicant for registration at the Land Titles Office;
- 4. that the Subdivision Authority will not endorse the plan of subdivision or other instrument until the appeal period as prescribed by the Municipal Government Act, 2000 has lapsed;
- 5. that the approval is valid for one (1) year from the date on which the subdivision approval is given to the application. An extension beyond that time may be granted by the City of Edmonton; and

6. that the owner may lodge an appeal in accordance with Section 678 of the Municipal Government Act with the Subdivision and Development Appeal Board, 10019 – 103 Avenue NW, Edmonton Alberta, T5J 0G9, within 14 days from the date of the receipt of this decision. The date of receipt of the decision is deemed to be five (5) days from the date the decision is mailed.

If you have further questions, please contact Stuart Carlyle at 780-496-6068 or stuart.carlyle@edmonton.ca.

Yours truly,

Blair McDowell Subdivision Authority

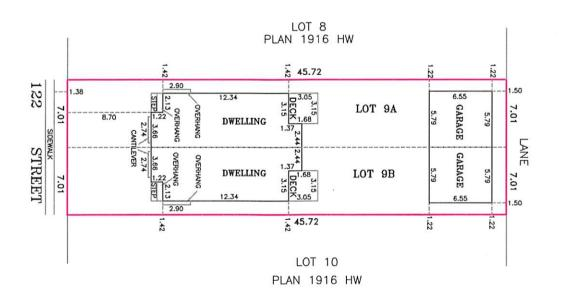
BM/sc/Posse #223677527-001

TENTATIVE PLAN SHOWING PROPOSED SUBDIVISION

LOT 9, BLOCK 13, PLAN 1916 HW W. 1/4 SEC. 7, TWP. 53, RGE. 24, W. 4 M. EDMONTON - ALBERTA

AND CONTAINS 0.055 ha.





REVISED: JUNE 14, 2016.

PROPOSED LOTS SIZE CORRECTED

GEODETIC	SURVEYS &	ENGINEERING	LTD.
9538	87th STREET, EDMONTON,	ALBERTA. T6C 3J1	
01 (700) 405 7700	F (700) 405 5400		

	3330	O/III SINCELI,	LUMUNTON,	ALDERIA.	100 331
Ph. (780) 465-3389	Fax. (78	80) 465-5400	email:	geodetic@telusplanet.r

DRAWN BY: P.S.	SCALE 1 . 700	JOB No. 1142656
DATE: JUNE 10th, 2016.	SCALE 1 : 300	JOB No. 1142656

Thursday, July 28, 2016 9:30 a.m.



PLACE: Room 701

SUBDIVISION AUTHORITY MINUTES MEETING NO. 30

PRESENT April Gallays, A		April Gallays	s, Acting Chief Subdivision Officer	
1.	ADOP	ADOPTION OF AGENDA		
MOVED			April Gallays That the Subdivision Authority Agenda for the July 28	3, 2016 meeting be
			adopted.	
FOR TH	E MOTIC)N	April Gallays	CARRIED
2.	ADOP'	TION OF MIN	NUTES	
MOVED			April Gallays	
			That the Subdivision Authority Minutes for the July 23 adopted.	1, 2016 meeting be
FOR TH	E MOTIC	N	April Gallays	CARRIED
3.	OLD B	USINESS	****	
4.	NEW I	BUSINESS		
1.	LDA15 172345	-0213 777-001	Tentative plan of subdivision to create one (1) commultiple family lot from Lot 1, Block 2, Plan 932 073 W4M located south of Anthony Henday Drive as MCCONACHIE	4 and the NW 2-54-2-
MOVED	•		April Gallays	
			That the application for subdivision be Approved.	
FOR TH	E MOTIC	N	April Gallays	CARRIED
2. LDA16-0176 219066434-001 Tentative plan of subdivision to create one (1) multiple family lot from the NW 14-51-25-W4M located south of 28 Avenue SW and 156 Street SW; CHAPPELLE				
MOVED	•		April Gallays	
			That the application for subdivision be Approved.	
FOR TH	E MOTIC	N	April Gallays	CARRIED

3.	LDA16-0146 189250535-001	Tentative plan of subdivision to create one (1) addition Lot 3A, Block A, Plan 1601 KS, located south of 95 A 142 Street NW; CRESTWOOD	
MOVED)	April Gallays	
		That the application for subdivision be Approved.	
FOR TH	E MOTION	April Gallays	CARRIED
4.	LDA16-0250 222333275-001	Tentative plan of subdivision to revise conditionally app adding one (1) industrial lot, from the NE-11-54-24-W4 Avenue NW and west of 50 Street NW; EDMONT TECHNOLOGY PARK	M located south of 195
MOVED		April Gallays	
		That the application for subdivision be Approved.	
FOR TH	E MOTION	April Gallays	CARRIED
5.	LDA16-0267 223629262-001	Tentative plan of subdivision to create one (1) addiresidential lot from Lot 6, Block 94, Plan 3875 P locate NW and west of 136 Street NW; GLENORA	
MOVED		April Gallays	
		That the application for subdivision be Approved.	
FOR TH	E MOTION	April Gallays	CARRIED
6.	LDA16-0276 224273470-001	Tentative plan of subdivision to create one (1) addiresidential lot from Lot 12, Block 25, Plan 1815 AV Avenue NW and east of 154 Street NW; WEST JASPE	W located north of 97
MOVED		April Gallays	
		That the application for subdivision be Approved.	
FOR TH	E MOTION	April Gallays	CARRIED
5.	ADJOURMENT		
	The meeting adjourned	d at 9:40 a.m.	