Thursday, January 12, 2023 10:00 am.



SUBDIVISION AUTHORITY MINUTES MEETING NO. 02

PRESENT		Blair McDowell,	Chief Subdivision Officer			
1.	ADOPT	ION OF AGENE	OA .			
MOVED			Blair McDowell			
			That the Subdivision Authority Agenda for the January 12, 2023 meeting be adopted.			
FOR THE MOTION			Blair McDowell	CARRIED		
2. ADOPTION OF MINUT			ES	<u> </u>		
MOVED			Blair McDowell			
			That the Subdivision Authority Minutes for the January 5, 2023 meeting be adopted.			
FOR THE MOTION		1	Blair McDowell	CARRIED		
3.	OLD BU	LD BUSINESS				
4.	NEW B	W BUSINESS				
1.	LDA22-0 4459763		Tentative plan of subdivision to create 58 single detached residential lots, from Lot A, Block 1, Plan 182 1095 located north of 41 Avenue SW and west of 66 Street SW; THE ORCHARDS AT ELLERSLIE			
MOVED			Blair McDowell			
			That the application for subdivision be Approved.			
FOR THE MOTION		J	Blair McDowell	CARRIED		
2.	LDA22-0544 451393586-001		Tentative plan of subdivision to create 56 single detached residential lots, from the SW-25-52-26-W4M, located north of Whitemud Drive NW and east of 231 Street NW; ROSENTHAL			
MOVED			Blair McDowell			
			That the application for subdivision be Approved.			
FOR THE MOTION			Blair McDowell	CARRIED		
3. LDA22-0241 432071039-001			Tentative plan of subdivision to create two (2) bare land condominium units from Lot 200, Block 16, Plan 1922 728, located south of Charlesworth Drive SW and west of 34 Street SW; CHARLESWORTH			

MOVED		Blair McDowell			
		That the application for subdivision be Approved.			
FOR TH	E MOTION	Blair McDowell	CARRIED		
4.	LDA22-0566 455403785-001	Tentative plan of subdivision to create separate titles for a semi-detached dwelling from Lot 9, Block 9, Plan RN76, located east of 89 Street and north of 120 Avenue; EASTWOOD			
MOVED		Blair McDowell			
		That the application for subdivision be Approved.			
FOR THE MOTION		Blair McDowell	CARRIED		
5.	ADJOURNMENT				
	The meeting adjourned at 10:10 a.m.				



7th Floor, Edmonton Tower 10111 – 104 Avenue NW Edmonton, Alberta T5J 0J4

January 12, 2023

File No. LDA22-0505

Stantec Consulting Ltd. 400 - 10220 103 Avenue NW Edmonton, AB T5J 0K4

ATTENTION: Rod Heinricks

RE: Tentative plan of subdivision to create 58 single detached residential lots, from Lot A, Block 1, Plan 182 1095 located north of 41 Avenue SW and west of 66 Street SW; THE ORCHARDS AT ELLERSLIE

The Subdivision by Plan is APPROVED on January 12, 2023, subject to the following conditions:

- 1. that the owner enter into a Servicing Agreement with the City of Edmonton pursuant to Section 655 of the Municipal Government Act;
- 2. that the owner prepare the necessary plans and documentation to grant new or carry forward existing easements and restrictive covenants in favour of the City of Edmonton, EPCOR Distribution & Transmission Inc., EPCOR Water Services Inc., and EPCOR Drainage Services, as required by the aforementioned agencies or shown on the engineering drawings that are deemed to be part of the Servicing Agreement;
- 3. that the owner dedicate, clear and level 66 Street SW as required for road right of way, and said dedication shall conform to an approved Concept Plan or to the satisfaction of Subdivision and Development Coordination, as shown on the "Conditions of Approval" map, Enclosure II;
- 4. that the approved subdivisions LDA21-0523 be registered prior to or concurrent with this application to provide for the logical extension of roadways and utilities; and
- 5. that the owner pay all outstanding property taxes prior to the endorsement of the plan of survey.

II The Servicing Agreement required in Clause I (1) shall contain, among other things, the following conditions:

- that the owner pay all servicing costs, assessments, roadway modification costs (including but not limited to sidewalk, shared use path and/or transit infrastructure), construction costs and inspection costs required by this subdivision;
- 2. that the owner pay all costs specified in the Servicing Agreement prior to endorsement of the plan of survey;
- 3. that the owner pay the Drainage Assessments applicable to this subdivision;
- 4. that the owner pay the Arterial Roadway Assessments applicable to this subdivision;

- 5. that the owner pay the Fire hall Offsite Levy applicable to this subdivision;
- 6. that the owner submits an Erosion and Sediment Control (ESC) Plan specific for this development and for implementation during and after construction in accordance with the City of Edmonton ESC Guidelines and Field Manual;
- 7. that the owner submits detailed engineering drawings and technical studies in accordance with the City of Edmonton Design and Construction Standards and to the satisfaction of the City Departments and affected utility agencies;
- 8. that all roadway construction shall be approved cross-sections, to the satisfaction of Subdivision and Development Coordination, designed in consideration of Complete Streets Guidelines, and address emergency access, safety, as well as operational and maintenance considerations. The engineering drawings must include a detailed swept path analysis for Fire Rescue vehicles, waste management vehicles and typical commercial truck traffic for all roadways and alleys;
- 9. that the owner construct a temporary 12 m radius gravel surface turnaround with bollards or mini-barriers to the satisfaction of Subdivision and Development Coordination, as shown on the "Conditions of Approval" map, Enclosure I. This turnaround will be required prior to Construction Completion Certificate (CCC) for roads (or when required by Subdivision and Development Coordination);
- 10. that the owner construct a 1.8 m concrete sidewalk with lighting and bollards within the walkways, with connections to adjacent paths, to the satisfaction of Subdivision and Development Coordination, as shown on the "Conditions of Approval" map, Enclosure I;
- 11. that the owner construct a 3 m hard surface shared use path with "Shared Use" signage, lighting, and bollards, within the pipeline corridor, and with connections to adjacent paths, to the satisfaction of Subdivision and Development Coordination, as shown on the "Conditions of Approval" map, Enclosure I;
- 12. that the owner construct all fences wholly on privately-owned land, to the satisfaction of Subdivision and Development Coordination, as shown on the "Conditions of Approval" map, Enclosure I; and
- 13. that the owner is responsible for the landscape design and construction within the road right of way and walkways to the satisfaction of City Departments and affected utility agencies.

Enclosure I and II are maps of the subdivision identifying major conditions of this approval.

Municipal Reserve (MR) for Lot A, Block 1, Plan 1821095 was addressed by Deferred Reserve Caveat (DRC 202 281 190) with LDA17-0589. A new DRC was created to account for the closure of 30 avenue SW. This DRC will carry forward on the remainder of the title.

Please be advised that the approval is valid for one (1) year from the date on which the subdivision approval is given to the application. An extension beyond that time may be granted by the City of Edmonton.

Please be advised that an appeal may be lodged in accordance to Section 678 of the Municipal Government Act with the Subdivision and Development Appeal Board, 10019 - 103 Avenue NW,

File No. LDA22-0505 2 of 3

Edmonton Alberta, T5J 0G9, within 14 days from the date of the receipt of this decision. The date of receipt of the decision is deemed to be seven (7) days from the date the decision is mailed.

If you have further questions, please contact subdivisions@edmonton.ca.

Regards,

Blair McDowell
Subdivision Authority

BM/cp/Posse #445976390-001

Enclosure(s)

File No. LDA22-0505 3 of 3

Limit of proposed subdivision

----- 1.2 m uniform fence

---- 1.8 m uniform fence

EIM

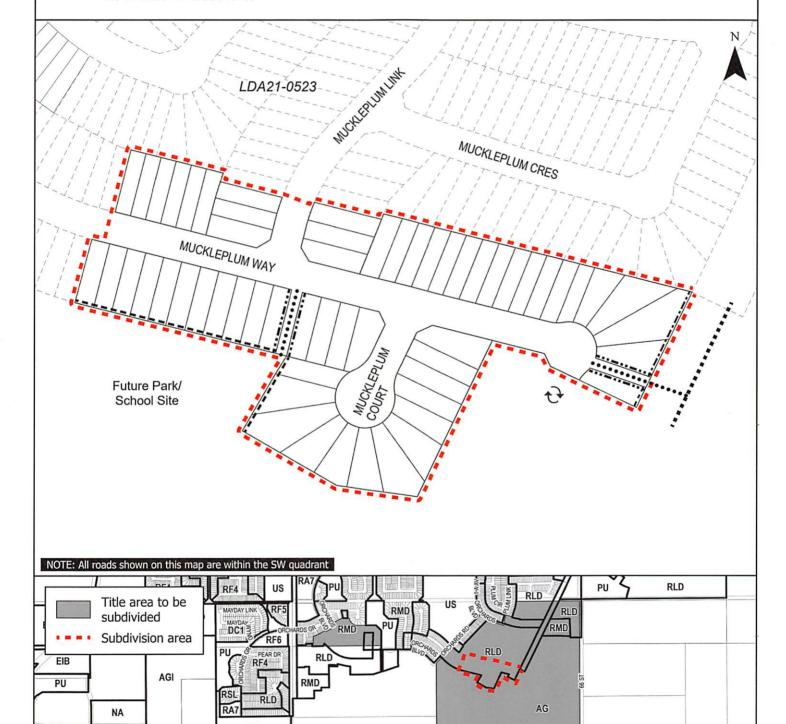
---- 1.8 m uniform screen fence

•••••• 1.8 m concrete sidewalk

3 m hard surface shared use path

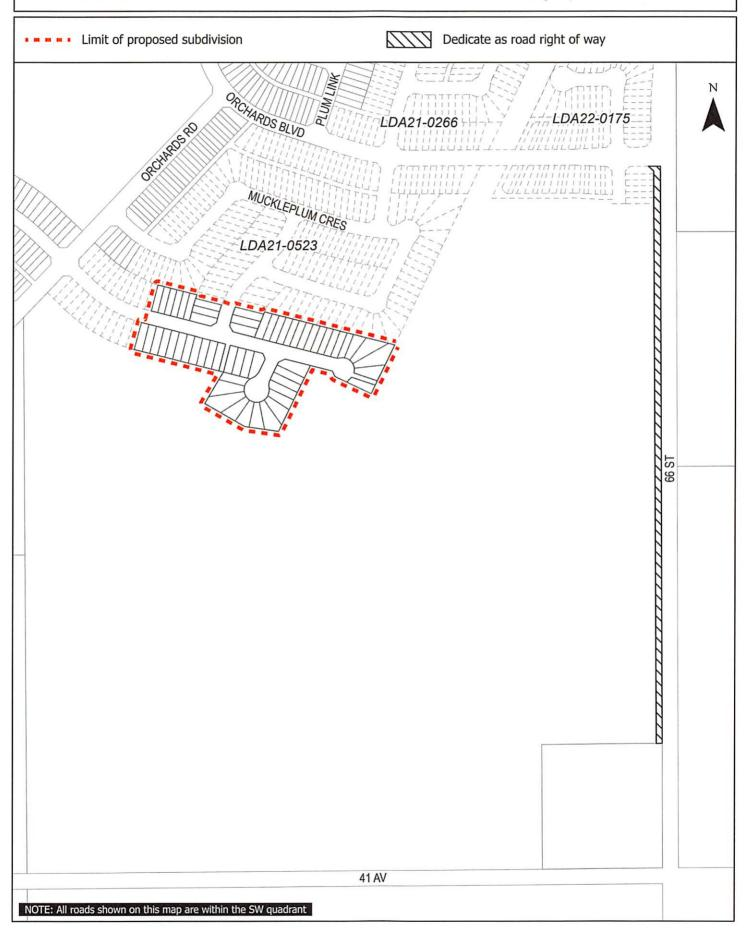
AES

Temporary 12 m radius turnaround



January 12, 2023

LDA22-0505





7th Floor, Edmonton Tower 10111 – 104 Avenue NW Edmonton, Alberta T5J 0J4

January 12, 2023

File No. LDA22-0544

IBI Group 300 - 10120 103 Avenue NW Edmonton, AB T5J 3R6

ATTENTION: Gage Sparks

RE: Tentative plan of subdivision to create 56 single detached residential lots, from the SW-25-52-26-W4M, located north of Whitemud Drive NW and east of 231 Street NW; ROSENTHAL

The Subdivision by Plan is APPROVED on January 12, 2023, subject to the following conditions:

- 1. that the owner enter into a Servicing Agreement with the City of Edmonton pursuant to Section 655 of the Municipal Government Act;
- 2. that the owner prepare the necessary plans and documentation to grant new or carry forward existing easements and restrictive covenants in favour of the City of Edmonton, EPCOR Distribution & Transmission Inc., EPCOR Water Services Inc., and EPCOR Drainage Services, as required by the aforementioned agencies or shown on the engineering drawings that are deemed to be part of the Servicing Agreement;
- 3. that LDA22-0515 to amend the Edmonton Zoning Bylaw shall be approved prior to the endorsement of the plan of survey;
- 4. that the owner register a berm and fence restrictive covenant and easement in favour of the City of Edmonton against the lots backing onto Whitemud Drive NW/231 Street NW, as shown on the "Conditions of Approval" map, Enclosure I;
- 5. that the owner register a disturbed soil restrictive covenant in favour of EPCOR Water Services Inc. and EPCOR Drainage Services, against the lots flanking alley, as shown on the "Conditions of Approval" map, Enclosure I; and
- 6. that the owner pay all outstanding property taxes prior to the endorsement of the plan of survey.
- II The Servicing Agreement required in Clause I (1) shall contain, among other things, the following conditions:
 - that the owner pay all servicing costs, assessments, roadway modification costs (including but not limited to sidewalk, shared use path and/or transit infrastructure), construction costs and inspection costs required by this subdivision;
 - 2. that the owner pay all costs specified in the Servicing Agreement prior to endorsement of the plan of survey;

- 3. that the owner pay the Drainage Assessments applicable to this subdivision;
- 4. that the owner pay the Arterial Roadway Assessments applicable to this subdivision;
- 5. that the owner submits an Erosion and Sediment Control (ESC) Plan specific for this development and for implementation during and after construction in accordance with the City of Edmonton ESC Guidelines and Field Manual;
- 6. that the owner submits detailed engineering drawings and technical studies in accordance with the City of Edmonton Design and Construction Standards and to the satisfaction of the City Departments and affected utility agencies;
- 7. that the owner construct the local roadways to an approved Complete Streets design and cross-section. The Complete Streets design and cross-section details for the local roadway will be reviewed and finalized through the engineering drawing review and approval process;
- 8. that the owner construct a 2.8 m berm centred on property line and 1.83 m noise attenuation fence contained wholly within private property, or combination thereof, in conformance with the Approved Engineering Drawings for Rosenthal Stage 23B (LDA 21-0011), for all lots backing onto Whitemud Drive NW, to the satisfaction of Subdivision and Development Coordination, as shown on the "Conditions of Approval" map, Enclosure I; and
- 9. that the owner is responsible for the landscape design and construction within the road right of way to the satisfaction of City Departments and affected utility agencies.

Enclosure I is a map of the subdivision identifying major conditions of this approval.

Municipal Reserve (MR) for SW ¼ 25-52-26-W4M was addressed by dedication of a 1.94 ha parcel and registration of a 4.45 ha Deferred Reserve Caveat (DRC) with LDA17-0452. The DRC will carry forward on the remainder of the title and will be adjusted with future subdivisions to account for arterial road and pipeline right of way dedication.

Please be advised that the approval is valid for one (1) year from the date on which the subdivision approval is given to the application. An extension beyond that time may be granted by the City of Edmonton.

Please be advised that an appeal may be lodged in accordance to Section 678 of the Municipal Government Act with the Subdivision and Development Appeal Board, 10019 - 103 Avenue NW, Edmonton Alberta, T5J 0G9, within 14 days from the date of the receipt of this decision. The date of receipt of the decision is deemed to be seven (7) days from the date the decision is mailed.

If you have further questions, please contact subdivisions@edmonton.ca.

Regards,

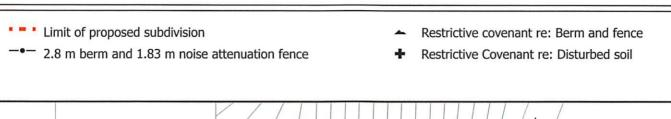
Blair McDowell Subdivision Authority

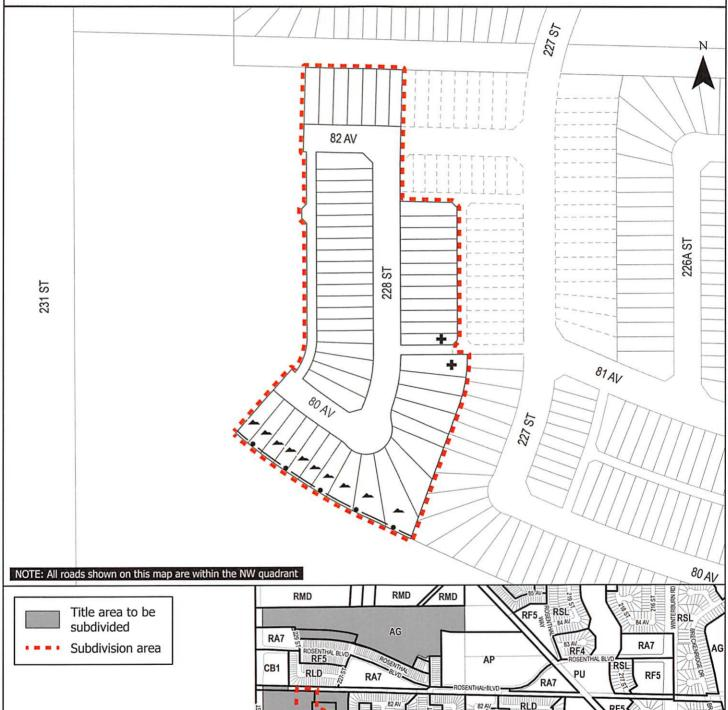
BM/cp/Posse #451393586-001 Enclosure

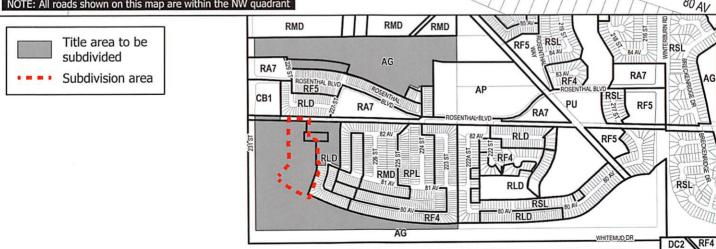
File No. LDA22-0544 2 of 2

January 12, 2023

LDA22-0544









7th Floor, Edmonton Tower 10111 – 104 Avenue NW Edmonton, Alberta T5J 0J4

January 12, 2023

File No. LDA22-0241

Hagen Surveys (1982) Ltd. 8929 20 Street NW Edmonton, AB T6P 1K8

ATTENTION: Jordan Widmer

RE: Tentative plan of subdivision to create two (2) bare land condominium units from Lot 200, Block 16, Plan 1922 728, located south of Charlesworth Drive SW and west of 34 Street SW; CHARLESWORTH

The Bare Land Condominium Subdivision is APPROVED on January 12, 2023, subject to the following conditions:

1. that the owner pay all outstanding property taxes prior to the endorsement of the plan of survey.

Enclosure I is a map of the subdivision and identifies major conditions of this approval.

Please be advised that the approval is valid for one (1) year from the date on which the subdivision approval is given to the application. An extension beyond that time may be granted by the City of Edmonton.

Please be advised that an appeal may be lodged in accordance to Section 678 of the Municipal Government Act with the Subdivision and Development Appeal Board, 10019 - 103 Avenue NW, Edmonton Alberta, T5J 0G9, within 14 days from the date of the receipt of this decision. The date of receipt of the decision is deemed to be seven (7) days from the date the decision is mailed.

If you have further questions, please contact subdivisions@edmonton.ca.

Regards,

Blair McDowell
Subdivision Authority

BM/jv/Posse #432071039-001

Enclosure(s)

TENTATIVE PLAN

SHOWING PROPOSED

BARELAND CONDOMINIUM SUBDIVISION OF

LOT 200, BLK.16, PLAN 192 2728

IN THE S.E.1/4 SEC.25-51-24-4

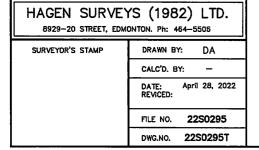
EDMONTON ALBERTA

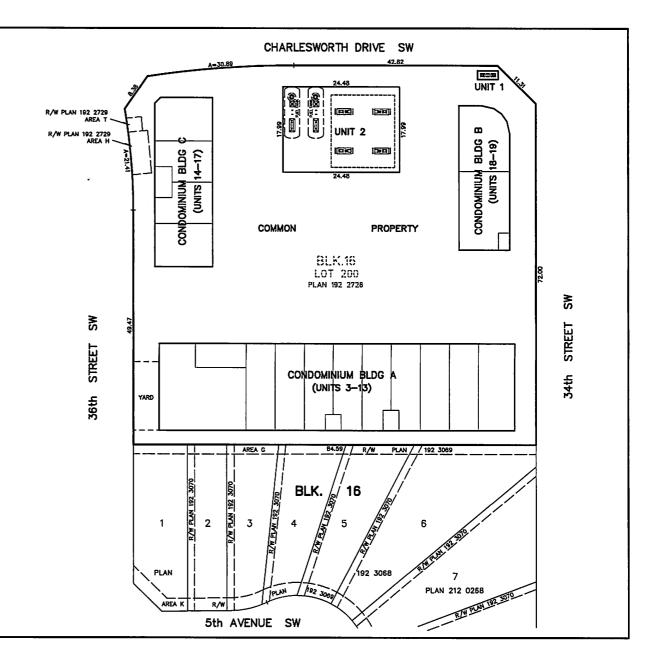
SCALE 1:500 2022 N.R. RONSKO, A.L.S.



LEGEND:

- DISTANCES ARE IN METRES AND DECIMALS THEREOF.
- DISTANCES SHOWN AT CURVE LINES ARE ARC DISTANCES
- AREA DEALT WITH BOUNDED THUS:







7th Floor, Edmonton Tower 10111 – 104 Avenue NW Edmonton, Alberta T5J 0J4

January 12, 2023

File No. LDA22-0566

Pals Geomatics Corp. 10704 176 Street NW Edmonton, AB T5S 1G7

ATTENTION: Samuel A. McDougall

RE: Tentative plan of subdivision to create separate titles for a semi-detached dwelling from Lot 9, Block 9, Plan RN76, located east of 89 Street and north of 120 Avenue; **EASTWOOD**

The Subdivision by Plan is APPROVED on January 12, 2023, subject to the following conditions:

- that the owner make satisfactory arrangements with EPCOR Water Services Inc. and EPCOR
 Drainage Services for the provision of separate services (water and sewer) to the proposed
 northern lot; and
- 2. that the owner pay all outstanding property taxes prior to the endorsement of the plan of survey.

Enclosure I is an attachment of the major advisements throughout the subdivision process. Enclosure II is a map of the subdivision and identifies major conditions and advisements of this approval.

Please be advised that the approval is valid for one (1) year from the date on which the subdivision approval is given to the application. An extension beyond that time may be granted by the City of Edmonton.

Please be advised that an appeal may be lodged in accordance to Section 678 of the Municipal Government Act with the Subdivision and Development Appeal Board, 10019 - 103 Avenue NW, Edmonton Alberta, T5J 0G9, within 14 days from the date of the receipt of this decision. The date of receipt of the decision is deemed to be seven (7) days from the date the decision is mailed.

The Subdivision Authority did not receive comments from adjacent landowners. The application complies with the regulations set out in the Edmonton Zoning Bylaw, the land is serviceable, and the proposal advances a more compact urban form. The Subdivision Authority is of the opinion, after considering factors set out in Section 7 of the Subdivision and Development Regulation, that the land is suitable for the purpose for which the subdivision is intended.

If you have further questions, please contact subdivisions@edmonton.ca.

Regards,

Blair McDowell
Subdivision Authority

BM/jm/Posse #455403785-001

Enclosure(s)

File No. LDA22-0566 2 of 2

Please be advised of the following:

Next Steps for Subdivision Approval

 The next step in the subdivision process is to have a legal instrument prepared (ie. Plan of Survey) in order to register the approved subdivision. The legal instrument is then forwarded to the City for endorsement along with the endorsement fee (\$700.00 - 2023 Fees Schedule) and subsequently released to the applicant for registration at the Land Titles Office.

Transportation

- There are existing boulevard trees adjacent to the site on 89 Street NW that must be protected during construction. For information about tree protection please refer to the City of Edmonton's website (search "Trees and Construction").
- Any and all costs associated with tree work requests (removal, pruning or other) and/or remediation from damages are borne on to the proponent as per the Corporate Tree Management Policy (C456C). All work is to be carried out by Urban Forestry who can be contacted at citytrees@edmonton.ca. Removal of City of Edmonton trees must follow the Live Tree Removal Guidelines which include community notice and value compensation.
- Access for future development must be to the adjacent alley in conformance with Mature Neighbourhood Overlay Section 814.3(17) of the Zoning Bylaw #12800.

Building / Site

• The owner shall ensure that any change in property boundaries does not cause any structures on site to become non-compliant with the Safety Codes Act and the Alberta Building Code. Permits may be required for such changes. Please contact 311 for more information.

Servicing

- The owner is required to make satisfactory arrangements for, and pay all costs associated with separate servicing to each lot, as well as the modification, relocation and/or removal of existing services. For further information, please contact: EPCOR Distribution & Transmission Inc. (780-412-4000), TELUS Communications (Edmonton) Inc. (Real Estate Division [Rights of Way] 780-508-2456), ATCO Gas (780-424-5222), and EPCOR Drainage Services (Water and Sewer Servicing 780-496-5444).
- The existing services (water and sanitary) enter the proposed subdivision approximately 3.53 m north of the south property line of Lot 9 off the lane. As per the EPCOR Drainage Services Bylaw and the EPCOR Water Services and Wastewater Treatment Bylaw, these services cannot cross the proposed property line.
- If power service crosses the proposed property line the owner may be required to provide a
 blanket easement in favour of EPCOR Distribution & Transmission Inc. If required, said easement
 shall be registered prior to or concurrent with the final plan of survey (contact EPCOR Land
 Administration Group at 780-412-3252).

