

Zoning Bylaw No. 12800

Last revised May 2017

Please note that this format of Zoning Bylaw No. 12800 is only updated periodically and is provided for convenience and information purposes only and is not to be relied upon or represented as the official version of the Bylaw.

Table of Contents

- 1. Title and Contents
- 2. Repeal, Enactment and Transition Procedures
- 3. Other Provisions
- 4. The Zoning Map
- 5. Approval Required For Development
- 6. Definitions General
 - 6.2 General Sign Definitions

7. Use Class Definitions

- 7.1 General
- 7.2 Residential Use Classes
- 7.3 Residential-Related Use Classes
- 7.4 Commercial Use Classes
- 7.5 Industrial Use Classes
- 7.6 Agricultural and Natural Resource Development Use Classes
- 7.7 Basic Service Use Classes
- 7.8 Community, Educational, Recreational and Cultural Service Use Classes
- 7.9 Sign Use Classes

11. Authority and Responsibility of the Development Officer

- 11.1 Establishment and Appointment
- 11.2 Duties with Respect to Development Applications
- 11.3 Variance to Regulations
- 11.4 Limitation of Variance
- 11.5 Maintenance and Inspection of Bylaw

12. Development Classes

- 12.1 General
- 12.2 No Development Permit Required
- 12.3 Class A Permitted Developments
- 12.4 Class B Discretionary Developments

13 Development Application Submissions

- 13.1 General Conditions
- 13.2 Class A Development Excluding Signs
- 13.3 Class B Developments Excluding Signs
- 13.4 Sign Developments

14. Special Information Requirements

- 14.1 Slope and Soil Information
- 14.2 Wind Impact Statement and Study
- 14.3 Sun Shadow Impact Study
- 14.4 Floodplain Information
- 14.5 Environmental Nuisance and Health Impacts Assessment
- 14.6 Assessment of Risk for Industrial Activities
- 14.7
- 15. Conditions Attached to Development Permit
- 16. Decisions on Development Applications
- 17. Validity and Cancellation of a Development Permit
 - 17.1 Validity of a Development Permit
- 18. Resubmission Interval

19. Development Permit and Agreement Fees

- 19.1 Development Application Fees
- 19.2 Development Agreement Fees
- 20. Notification of Issuance of Development Permits

20.1 Class B Development

- 21. Appeals
- 22. Expiry of Permit

23. Enforcement and Penalties

- 23.1 General
- 23.2 Offences
- 23.3 Enforcement
- 23.4 Order
- 23.5 Cancellation of Permit

Section 23A - Specified Penalties for Offences

24. Amendments

- 24.1 Text Amendments
- 24.2 Rezoning Amendments
- 24.3 Review and Processing of Amendments
- 24.4 Notification of Rezoning Amendments
- 25. Zoning Bylaw Compliance Certificate and Certificate Fees
- 40. Applicability

- 41. Lot Dimensions and Areas
 - 41.1 Subdivision
 - 41.2 Minimum Site Area Exceptions for Single Detached, Semi-detached and Duplex Housing
- 42. General Regulations for Separation Space, Amenity Area and Setbacks
- 43. Yards on Corner Sites and Double Fronting Sites in Residential Zones
- 44. Projection into Setbacks and Separation Spaces
- 45. Objects Prohibited or Restricted in Residential Zones
- 46. Amenity Area
- 47. Private Outdoor Amenity Area
- 48. Separation Space
 - 48.1 Separation Space: General
 - 48.2 Principal Living Room Window
 - 48.3 Habitable Room Window
 - 48.4 Non-habitable Room Windows, Non-required Habitable Room Windows, Entries and Blank Walls
- 49. Fences in Residential Zones
- 50. Accessory Uses and Buildings
 - 50.1 Accessory Uses and Buildings: General
 - 50.2 Accessory Buildings in Non-residential Zones
 - 50.3 Accessory Buildings in Residential Zones
 - 50.4 Satellite Signal Receiving Antenna
 - 50.5 Amateur Radio Antenna and Support Structure
- 51. Lighting of Sites
- 52. Height
- 53. Access to Sites
- 54. Parking, Loading and Passenger Drop-Off
 - 54.1 Off-street Parking and Loading Regulations
 - 54.2 Required Off-street Vehicular Accessory Parking
 - 54.2 Schedule 1 Vehicular Parking Requirement
 - 54.3 Bicycle Parking Facilities
 - 54.3 Schedule 2 Bicycle Parking Requirement
 - 54.4 Off-street Vehicular Loading Facilities
 - 54.4 Schedule 3 Loading Spaces Requirement

- 54.5 Passenger Drop-off Spaces for Public and Private Elementary, Junior High and High Schools
- 54.5 Schedule 4 Passenger Drop-off Spaces for Public and Private Elementary, Junior High School and High Schools
- 54.6 Hardsurfacing and Curbing of Parking and Loading Spaces
- 54.7 Parking Garages

55. Landscaping

- 55.1 General Purpose
- 55.2 Applicability
- 55.3 Landscape Plan and Content
- 55.4 General Requirements
- 55.5 Additional Landscaping Regulations for Specific Land Uses
- 55.6 Letters of Credit
- 55.7 Inspections
- 55.8 Specifications for Plant Materials

56. Excavation, Stripping and Grading

57. General Performance Standards

- 57.1 General Performance Standards for Industrial Developments
- 57.2 General Performance Standards for Non-industrial Developments
- 58. General Performance Standards for a Safe Physical Environment

59. Sign Regulations

- 59.1 Applicability
- 59.2 General Provisions
- 59.3 Comprehensive Sign Design Plan

Schedule 59A

- 59A.1 Regulations for Permitted Signs
- 59A.2 Regulations for Discretionary Signs

Schedule 59B

59B.1 Regulations for Permitted Signs

59B.2 Regulations for Discretionary Signs Schedule 59C

59C.1 Regulations for Permitted Signs

59C.2 Regulations for Discretionary Signs Schedule 59D

59D.1 Regulations for Permitted Signs

59D.2 Regulations for Discretionary Signs

Schedule 59E

59E.1 Regulations for Permitted Signs

Edmonton Zoning Bylaw 12800

59E.2 Regulations for Discretionary SignsSchedule 59F59F.1 Regulations for Permitted Signs

59F.2 Regulations for Discretionary Signs Schedule 59G

59G.1 Regulations for Permitted Signs

59G.2 Regulations for Discretionary Signs Schedule 59H

59H.1 Regulations for Discretionary Signs Schedule 59I

591.1 Regulations for Permitted Signs

591.2 Regulations for Discretionary Signs Schedule 59J

59J.1 Regulations for Permitted Signs

70. Special Land Use Provisions

70.1 Applicability

71. Religious Assembly

72. Vehicular - Oriented Uses

- 72.1 Applicability
- 72.2 Development Regulations

73. Carnivals

- 73.1 Applicability
- 73.2 Development Regulations
- 74. Minor Home Based Business
- 75. Major Home Based Business
- 76. Lodging House
- 77. Conversion of Single Detached, Semi-detached, or Duplex Dwellings to Professional, Financial and Office Support Services
- 78. Mobile Homes
- 79. Group Homes and Limited Group Homes
- 80. Child Care Services
- 81. Fraternity and Sorority Housing
- 82. Residential Sales Centres
- 83. Adult Mini-Theatre

- 84. Recycled Materials Drop-off Centres
- 85. Major and Minor Alcohol Sales
- 86. Secondary Suites
- 87. Garage and Garden Suites
- 88. Uses With Special Siting, Access and Traffic Impact Requirements
- 89. Food and Beverage, Hotel and Entertainment Uses
- 90. Outdoor Seating Associated With Specialty Food Services, Restaurants, Bars and Neighbourhood Pubs, and Nightclubs
- 91. Flea Markets
- 92. Live Work Units
- 93. Inclusive Design
- 94. Supportive Community Provisions
- 95. General Industrial Uses
- 96. Fraternity and Sorority Housing, Limited Group Homes, Group Homes, and Lodging Houses Thresholds
- 97. Body Rub Centres
- 98. Urban Outdoor Farms, Urban Gardens and Urban Indoor Farms
- 110. (RF1) Single Detached Residential Zone
 - 1. General Purpose
 - 2. Permitted Uses
 - 3. Discretionary Uses
 - 4. Development Regulations for Permitted and Discretionary Uses
 - 5. Additional Development Regulations for Discretionary Uses

115. (RSL) Residential Small Lot Zone

- 1. General Purpose
- 2. Permitted Uses
- 3 Discretionary
- 4. Development Regulations for Permitted and Discretionary Uses
- 5. Additional Development Regulations for Discretionary Uses

120 (RF2) Low Density Infill Zone

- 1. General Purpose
- 2. Permitted Uses

- 3. Discretionary
- 4. Development Regulations for Permitted and Discretionary Uses
- 5. Additional Development Regulations for Discretionary Uses

130 (RPL) Planned Lot Residential Zone

- 1. General Purpose
- 2. Permitted Uses
- 3. Discretionary
- 4. Development Regulations for Permitted and Discretionary Uses

140 (RF3) Small Scale Infill Development Zone

- 1. General Purpose
- 2. Permitted Uses
- 3. Discretionary
- 4. Development Regulations for Permitted and Discretionary Uses
- 5. Additional Development Regulations for Discretionary Uses

150 (RF4) Semi-detached Residential Zone

- 1. General Purpose
- 2. Permitted Uses
- 3. Discretionary
- 4. Development Regulations for Permitted and Discretionary Uses

155 (RMD) Residential Mixed Dwelling Zone

- 1. General Purpose
- 2. Permitted Uses
- 3. Discretionary
- 4. Development Regulations for Permitted and Discretionary Uses

160 (RF5) Row Housing Zone

- 1. General Purpose
- 2. Permitted Uses
- 3. Discretionary
- 4. Development Regulations for Permitted and Discretionary Uses
- 5. Additional Development Regulations for Discretionary Uses

165 (UCRH) Urban Character Row Housing

- 1. General Purpose
- 2. Permitted Uses
- 3. Discretionary
- 4. Development Regulations for Permitted and Discretionary Uses
- 5. Multi-Unit Project Development Regulations
- 6. Additional Regulations for Specific Uses

170 (RF6) Medium Density Multiple Family Zone

- 1. General Purpose
- 2. Permitted Uses
- 3. Discretionary
- 4. Development Regulations for Permitted and Discretionary Uses
- 5. Additional Development Regulations for Discretionary Uses

210 (RA7) Low Rise Apartment Zone

- 1. General Purpose
- 2. Permitted Uses
- 3. Discretionary
- 4. Development Regulations for Permitted and Discretionary Uses
- 5. Additional Development Regulations for Discretionary Uses

220 (RA8) Medium Rise Apartment Zone

- 1. General Purpose
- 2. Permitted Uses
- 3. Discretionary
- 4. Development Regulations for Permitted and Discretionary Uses
- 5. Special Height
- 6. Additional Development Regulations for Discretionary Uses

230 (RA9) High Rise Apartment Zone

- 1. General Purpose
- 2. Permitted Uses
- 3. Discretionary Uses
- 4. Development Regulations for Permitted and Discretionary Uses
- 5. Additional Development Regulations for Discretionary Uses

240 (RR) Rural Residential Zone

- 1. General Purpose
- 2. Permitted Uses
- 3. Discretionary Uses
- 4. Development Regulations for Permitted and Discretionary Uses
- 5. Additional Development Regulations for Discretionary Uses

250 (RMH) Mobile Home Zone

- 1. General Purpose
- 2. Permitted Uses
- 3. Discretionary
- 4. Development Regulations for Permitted and Discretionary Uses
- 5. Additional Development Regulations for Discretionary Uses

310 (CNC) Neighbourhood Convenience Commercial Zone

- 1. General Purpose
- 2. Permitted Uses
- 3. Discretionary Uses
- 4. Development Regulations for Permitted and Discretionary Uses
- 5. Additional Development Regulations for Discretionary Uses

320 (CSC) Shopping Centre Zone

- 1. General Purpose
- 2. Permitted Uses
- 3. Discretionary Uses
- 4. Development Regulations for Permitted and Discretionary Uses
- 5. Additional Development Regulations for Discretionary Uses

330 (CB1) Low Intensity Business Zone

- 1. General Purpose
- 2. Permitted Uses
- 3. Discretionary Uses
- 4. Development Regulations for Permitted and Discretionary Uses
- 5. Additional Development Regulations for Discretionary Uses

340 (CB2) General Business Zone

- 1. General Purpose
- 2. Permitted Uses
- 3. Discretionary
- 4. Development Regulations for Permitted and Discretionary Uses
- 5. Additional Development Regulations for Discretionary Uses

350 (CHY) Highway Corridor Zone

- 1. General Purpose
- 2. Permitted Uses
- 3. Discretionary
- 4. Development Regulations for Permitted and Discretionary Uses
- 5. Additional Development Regulations for Permitted and Discretionary Uses

360 (CO) Commercial Office Zone

- 1. General Purpose
- 2. Permitted Uses
- 3. Discretionary Uses
- 4. Development Regulations for Permitted and Discretionary Uses
- 5. Additional Development Regulations for Discretionary Uses

370 (CB3) Commercial Mixed Business Zone

1. General Purpose

- 2. Permitted Uses
- 3. Discretionary Uses
- 4. Development Regulations(UI)
- 5. Urban Design Regulations

400 (IB) Industrial Business Zone

- 1. General Purpose
- 2. Permitted Uses
- 3. Discretionary Uses
- 4. Development Regulations for Permitted and Discretionary Uses
- 5. Additional Development Regulations for Permitted and Discretionary Uses

410 (IL) Light Industrial Zone

- 1. General Purpose
- 2. Permitted Uses
- 3. Discretionary Uses
- 4. Development Regulations for Permitted and Discretionary Uses

420 (IM) Medium Industrial Zone

- 1. General Purpose
- 2. Permitted Uses
- 3. Discretionary Uses
- 4. Development Regulations for Permitted and Discretionary Uses

430 (IH) Heavy Industrial Zone

- 1. General Purpose
- 2. Permitted Uses
- 3. Discretionary Uses
- 4. Development Regulations for Permitted and Discretionary Uses

510 (US) Urban Services Zone

- 1. General Purpose
- 2. Permitted Uses
- 3. Discretionary Uses
- 4. Development Regulations for Permitted and Discretionary Uses
- 5. Additional Development Regulations for Discretionary Uses

520 (PU) Public Utility Zone

- 1. General Purpose
- 2. Permitted Uses
- 3. Discretionary Uses
- 4. Development Regulations for Permitted and Discretionary Uses
- 5. Additional Development Regulations for Discretionary Uses

530 (AP) Public Parks Zone

- 1. General Purpose
- 2. Permitted Uses
- 3. Discretionary Uses
- 4. Development Regulations for Permitted and Discretionary Uses

540 (A) Metropolitan Recreation Zone

- 1. General Purpose
- 2 Permitted Uses
- 3. Discretionary
- 4. Development Regulations for Permitted and Discretionary Uses

541 (AN) River Valley Activity Node Zone

- 1. General Purpose
- 2. Permitted Uses
- 3. Discretionary Uses
- 4. Development Regulations for Permitted and Discretionary Uses
- 5. Development Regulations for Discretionary Uses

Appendix I - Fort Edmonton Park

- 1. Area of Application
- 2. Discretionary Uses
- 3. Additional Development Regulations for Discretionary Uses

Appendix II - Muttart Conservatory

- 1. Area of Application
- 2. Discretionary Uses
- 3. Additional Development Regulations for Discretionary Uses

Appendix III – Louise McKinney Riverfront

- 1. Area of Application
- 2. Discretionary Uses
- 3. Additional Development Regulations for Discretionary Uses

Appendix IV – The Edmonton Valley Zoo

550 (MA) Municipal Airport Zone

- 1. General Purpose
- 2. Permitted Uses
- 3. Discretionary Uses
- 4. Development Regulations for Permitted and Discretionary Uses
- 5. Additional Development Regulations for Discretionary Uses

551 (MA1) Municipal Airport Airfield Zone

- 1. General Purpose
- 2. Permitted Uses
- 3. Discretionary Uses

Edmonton Zoning Bylaw 12800

- 4. Development Regulations for Permitted and Discretionary Uses
- 5. Additional Development Regulations for Discretionary Uses

552 (MA2) Municipal Airport Business Industrial Zone

- 1. General Purpose
- 2. Permitted Uses
- 3. Discretionary Uses
- 4. Development Regulations for Permitted and Discretionary Uses
- 5. Additional Development Regulations for Discretionary Uses

553 (MA3) Municipal Airport General Business Zone

- 1. General Purpose
- 2. Permitted Uses
- 3. Discretionary Uses
- 4. Development Regulations for Permitted and Discretionary Uses
- 5. Additional Development Regulations for Discretionary Uses Schedule 553

560 (AJ) Alternative Jurisdiction Zone

- 1. General Purpose
- 2. Permitted Uses
- 3. Discretionary Uses
- 4. Development Regulations for Permitted and Discretionary Uses

570 (CS1) Community Services 1 Zone

- 1. General Purpose
- 2. Uses
- 2.1 Permitted Uses
- 2.2 Discretionary Uses
- 2.3 Permitted Uses
- 2.4 Discretionary Uses
- 3.1 Development Regulations for Uses Listed under Sections 570.2.1 and 570.2.2
- 3.2 Development Regulations for Uses Listed under Section 570.2.2
- 4.1 Development Regulations for Uses Listed under Sections 570.2.3 and 570.2.4
- 4.2 Additional Development Regulations for all Uses Listed in this Zone

571 (CS2) Community Services 2 Zone

- 1. General Purpose
- 2. Uses
- 2.1 Permitted Uses
- 2.2 Discretionary Uses
- 2.3 Permitted Uses
- 2.4 Discretionary Uses

Edmonton Zoning Bylaw 12800

- 3.1 Development Regulations for Uses Listed under Sections 571.2.1 and 571.2.2
- 4.1 Development Regulations for Uses Listed under Sections 571.2.3 and 571.2.4
- 4.2 Additional Regulations for all Uses Listed in this Zone

572 (CS3) Community Services 3 Zone

- 1. General Purpose
- 2. Uses
- 2.1 Permitted Uses
- 2.2 Discretionary Uses
- 2.3 Permitted Uses
- 2.4 Discretionary Uses
- 3.1 Development Regulations for Uses Listed Under Sections 572.2.1 and 572.2.2
- 3.2 Development Regulations for Uses Listed Under Section 572.2.2
- 4.1 Development Regulations for Uses Listed under Sections 572.2.3 and 572.2.4
- 4.2 Additional Development Regulations for all Uses Listed in this Zone

573 (CS4) Community Services 4 Zone

- 1. General Purpose
- 2. Uses
- 2.1 Permitted Uses
- 2.2 Discretionary Uses
- 2.3 Permitted Uses
- 2.4 Discretionary Uses
- 3.1 Development Regulations for Uses Listed Under Sections 573.2.1 and 573.2.2
- 4.1 Development Regulations for Uses Listed Under Sections 573.2.3 and 573.2.4
- 4.2 Additional Development Regulations for all Uses Listed in this Zone

574 (UI) Urban Institutional Zone

- 1. General Purpose
- 2. Permitted Uses
- 3. Discretionary Uses
- 4. Development Regulations for Permitted and Discretionary Uses
- 5. Urban Design Regulations

Appendix I – MacEwan University – Downtown Campus

- 1. Area of Application
- 2. Discretionary Uses
- 3. Site Specific Development Regulations for Permitted and Discretionary Uses

Appendix II – Concordia University College

- 1. Area of Application
- 2. Discretionary Uses
- 3. Site Specific Development Regulations for Permitted and Discretionary Uses

610 (AG) Agricultural Zone

- 1. General Purpose
- 2. Permitted Uses
- 3. Discretionary Uses
- 4. Development Regulations for Permitted and Discretionary Uses

620 (AGU) Urban Reserve Zone

- 1. General Purpose
- 2. Permitted Uses
- 3. Discretionary Uses
- 4. Development Regulations for Permitted and Discretionary Uses
- 5. Additional Development Regulations for Discretionary Uses

630 (AGI) Industrial Reserve Zone

- 1. General Purpose
- 2. Permitted Uses
- 3. Discretionary Uses
- 4. Development Regulations for Permitted and Discretionary Uses
- 5. Additional Development Regulations for Discretionary Uses

710 (DC1) Direct Development Control Provision

- 1. General Purpose
- 2. Application
- 3. Uses
- 4. Development Regulations
- 5. Information Requirements

720 (DC2) Site Specific Development Control Provision

- 1. General Purpose
- 2. Application
- 3. Contents
- 4. Information Requirements

800 Overlays

800 City-Wide Master Overlay

- 1 General Purpose
- 2 Application
- 3 Uses
- 4. Development Regulations

811 North Saskatchewan River Valley and Ravine System Protection Overlay

- 1 General Purpose
- 2 Application

3. Development Regulations

812 FPO - Floodplain Protection Overlay

- 1. General Purpose
- 2 Application
- 3. Development Regulations and Submission Requirements

813 Major Commercial Corridors Overlay

- 1. General Purpose
- 2. Application
- 3. Definitions
- 4 Development Regulations

814. Mature Neighbourhood Overlay

- 1. General Purpose
- 2. Area of Application
- 3. Development Regulations

815. Medium Density Residential Overlay

- 1. General Purpose
- 2. Application
- 3. Development Regulations for Stacked Row Housing and Apartment Housing
- 4. Development Regulations for Permitted and Discretionary Uses, Except Stacked Row Housing and Apartment Housing

816. High Rise Residential Overlay

- 1. General Purpose
- 2. Application
- 3. Development Regulations

Bylaw 17831 November 28, 2017

818 Secondhand Stores and Pawn Stores Overlay

- 1. General Purpose
- 2. Application
- 3. Development Regulations

819. Pedestrian Commercial Shopping Street Overlay

- 1. General Purpose
- 2. Application
- 3. Development Regulations

820 Whyte Avenue Commercial Overlay

1. General Purpose

- 2. Application
- 3. Development Regulations

Appendix I – White Avenue Commercial Overlay

821 Alberta Avenue Pedestrian Commercial Shopping Street Overlay

- 1. General Purpose
- 2. Application
- 3. Development Regulations

Appendix I – Alberta Avenue Pedestrian Commercial Shopping Centre Overlay

822 Edmonton-Strathcona County Joint Planning Study Area – Secondary, Garage and Garden Suites Overlay

- 1. General Purpose
- 2. Application
- 3. Development Regulations

Appendix I - Edmonton-Strathcona County Joint Planning Study Area – Secondary, Garage and Garden Suites Overlay

823 Medium Scale Residential Infill Overlay

- 1. General Purpose
- 2. Application
- 3. Development Regulations
- 4. Development Regulations for Permitted and Discretionary Uses, Except Stacked Row Housing and Apartment Housing
- 5. Additional Development Regulations for Specific Areas

Appendix I – Medium Scale Residential Infill Overlay

Appendix 2 – 109 Street Corridor

Appendix 3 – Mixed Low and Medium Density Residential Area Strathcona

Appendix 4 – Walk Up Apartment Area Strathcona

850 Industrial Plan Overlays

- 1. General Purpose
- 2. Application
- 3. Development Regulations

860. The Quarters Overlay

- 1. General Purpose
- 2. Area of Application
- 3. Variance and Interpretation
- 4. Development Regulations
- 5. Urban Design Regulations

900 Special Areas

Edmonton Zoning Bylaw 12800

900 Special Areas General Provisions

- 1. General Purpose
- 2 Application
- 3. Permitted and Discretionary Uses
- 4. Development Regulations

910 Downtown Special Area Zoning Regulations

- 1. General Purpose
- 2. Application
- 3. Zones Created by Special Area Provisions
- 4. Downtown Wide Regulations

910.5 (CCA) Core Commercial Arts Zone

- 1 General Purpose
- 2 Permitted Uses
- 3. Discretionary Uses
- 4. Development Regulations for Permitted and Discretionary Uses
- 5. Urban Design Regulations
- 6. Additional Development Regulations for Specific Uses and Streets

910.6 (CMU) Commercial Mixed Use Zone

- 1. General Purpose
- 2. Permitted Uses
- 3. Discretionary Uses
- 4. Development Regulations for Permitted and Discretionary Uses
- 5. Urban Design Regulations
- 6. Additional Development Regulations for Specific Uses and Streets

910.7 (HA) Heritage Area Zone

- 1. General Purpose
- 2. Permitted Uses
- 3. Discretionary Uses
- 4. Development Regulations
- 5. Urban Design Regulations
- 6. Additional Development Regulations for Specific Uses and Streets

910.8 (HDR) High Density Residential Zone

- 1. General Purpose
- 2. Permitted Uses
- 3. Discretionary Uses
- 4. Development Regulations
- 5. Urban Design Regulations
- 6. Additional Development Regulations for Specific Uses and Streets

910.9 (JAMSC) Jasper Avenue Main Street Commercial Zone

- 1. General Purpose
- 2. Permitted Uses
- 3. Discretionary Uses
- 4. Development Regulations
- 5. Urban Design Regulations
- 6. Additional Development Regulations for Specific Uses and Streets

910.10 (RMU) Residential Mixed Use Zone

- 1. General Purpose
- 2. Permitted Uses
- 3. Discretionary Uses
- 4. Development Regulations
- 5. Urban Design Regulations
- 6. Additional Development Regulations for Specific Uses and Streets

910.11 (UW) Urban Warehouse Zone

- 1. General Purpose
- 2. Permitted Uses
- 3. Discretionary Uses
- 4. Development Regulations
- 5. Urban Design Regulations
- 6. Additional Development Regulations for Specific Uses and Streets

910.12 (AED) Arena & Entertainment District Zone

- 1. General Purpose
- 2. Permitted Uses
- 3. Discretionary Uses
- 4. Development Regulations for Permitted and Discretionary Uses
- 5. Urban Design Regulations
- 6. Additional Development Regulations for Specific Uses and Streets

Appendix 1 – Downtown Zoning Map

Appendix 2 – Downtown Maximum Floor Area Ratio Map

Appendix 3 – Downtown Maximum Height Map

920 Special Area Terwillegar

- 1. General Purpose
- 2. Application
- 3. Regulations of Conventional Zones Altered by Special Area Provisions

920.4 (RPLt) Terwillegar Planned Lot Residential Zone

920.5 (RF4t) Terwillegar Semi-detached Residential Zone

920.6 (RF5t) Terwillegar Row Housing Zone

920.7 Zones Created By Special Area Provision

920.8 (TSDR) Terwillegar Single Detached Residential Zone

- 1. General Purpose
- 2. Permitted Uses
- 3. Discretionary Uses
- 4. Development Regulations for Permitted and Discretionary Uses
- 5. Additional Development Regulations for Discretionary Uses

920.9 (TSLR) Terwillegar Small Lot Residential Zone

- 1. General Purpose
- 2. Permitted Uses
- 3. Discretionary Uses
- 4. Development Regulations for Permitted and Discretionary Uses
- 5. Additional Development Regulations for Discretionary Uses

920.10 (TMU) Terwillegar Mixed Use Zone

- 1. General Purpose
- 2. Discretionary Uses
- 3. Development Regulations for Discretionary Uses

Appendix 1 Special Area Terwillegar

930 Special Area Ellerslie Industrial

- 1. General Purpose
- 2. Application
- 3. Land Use Zones Created by Special Area Provisions

930.4 (EIB) Ellerslie Industrial Business Zone

- 1. General Purpose
- 2. Permitted Uses
- 3. Discretionary Uses
- 4. Development Regulations for Permitted and Discretionary Uses
- 5. Additional Development Regulations for Discretionary Uses

930.5 (EIM) Ellerslie Medium Industrial Zone

- 1. General Purpose
- 2. Permitted Uses
- 3. Discretionary Uses
- 4. Development Regulations for Permitted and Discretionary Uses

Appendix 1 - Special Area Ellerslie Industrial

940 Special Area Griesbach

- 1. General Purpose
- 2. Application
- 3. Zones Created by Special Area Provisions
- 4. Regulations of Conventional Zones Altered by Special Area Provisions

940.5 (GLD) Griesbach Low Density Residential Zone

- 1. General Purpose
- 2. Area of Application
- 3. Permitted Uses
- 4. Discretionary Uses
- 5. Development Regulations

940.6 (GVC) Griesbach Village Centre Zone

- 1. General Purpose
- 2. Area of Application
- 3. Permitted Uses
- 4. Discretionary Uses
- 5. Development Regulations for Uses

940.7 (RF5g) Griesbach Row Housing Zone

940.8 (RA7g) Griesbach Low Rise Apartment Zone

940.9 (GLG) Low Density Residential with Garage Suites Zone

- 1. General Purpose
- 2. Area of Application
- 3. Permitted Uses
- 4. Discretionary Uses
- 5. Development Regulations
- 6. Additional Development Regulations for Garage Suites

Appendix 1 - Special Area Griesbach

950 Special Area Clareview Campus

- 1. General Purpose
- 2. Application
- 3. Zones Created by Special Area Provisions

950.4 (CCHD) Clareview Campus High Density Residential Zone

- 1. General Purpose
- 2. Permitted Uses
- 3. Development Regulations
- 4. Development Guidelines
- 5. Open Space Amenity Area and Pedestrian Corridors

950.5 (CCMD) Clareview Campus Medium Density Residential Zone

- 1. General Purpose
- 2. Permitted Uses
- 3. Development Regulations
- 4. Development Guidelines
- 5. Open Space Amenity Area and Pedestrian Corridors

950.6 (CCLD) Clareview Campus Low Density Residential Zone

- 1. General Purpose
- 2. Permitted Uses
- 3. Development Regulations
- 4. Open Space Amenity Area and Pedestrian Corridor

950.7 (CCSF) Clareview Campus Single Family Residential Zone

- 1. General Purpose
- 2. Permitted Uses
- 3. Development Regulations

950.8 (CCNC) Clareview Campus Neighbourhood Commercial Zone

- 1. General Purpose
- 2. Permitted Uses
- 3. Development Regulations
- 4. Development Guidelines

Appendix I – Special Area Clareview Campus

960 Special Area Ambleside

- 1. General Purpose
- 2. Application
- 3. Zones Created by Special Area Provisions

960.4 (RA7a) Ambleside Low-Rise Apartment Zone

- 1. General Purpose
- 2. Permitted Uses
- 3. Discretionary Uses
- 4. Development Regulations for Permitted and Discretionary Uses
- 5. Design Guidelines

960.5 (CSCa) Ambleside Shopping Centre Zone

- 1. General Purpose
- 2. Permitted Uses
- 3. Discretionary Uses
- 4. Development Regulations for Permitted and Discretionary Uses
- 5. Design Guidelines

960.6 (UVCa) Ambleside Urban Village Commercial Zone

- 1. General Purpose
- 2. Permitted Uses
- 3. Discretionary Uses
- 4. Development Regulations for Permitted and Discretionary Uses
- 5. Design Guidelines

Appendix I – Special Area Ambleside

Appendix II - Graphic examples of the design principles

970 Special Area Edmonton Energy and Technology Park

- 1. General Purpose
- 2. Application
- 3. Land Use Zones Created by Special Area Provisions
- 4. Land Use Classes
- 5. Edmonton Energy and Technology Regulations and Information Requirements

970.6 (EETB) Edmonton Energy and Technology Park Business Park Zone

- 1. General Purpose
- 2. Permitted Uses
- 3. Discretionary Uses
- 4. Development Regulations
- 5. Design

970.7 (EETC) Edmonton Energy and Technology Park Chemical Cluster Zone

- 1. General Purpose
- 2. Permitted Uses
- 3. Discretionary Uses
- 4. Development Regulations

970.8 (EETL) Edmonton Energy and Technology Park Logistics Zone

- 1. General Purpose
- 2. Permitted Uses
- 3. Discretionary Uses
- 4. Development Regulations
- 5. Design

970.9 (EETM) Edmonton Energy and Technology Park Manufacturing Zone

- 1. General Purpose
- 2. Permitted Uses
- 3. Discretionary Uses
- 4. Development Regulations
- 5. Design

970.10 (EETR) Edmonton Energy and Technology Park Industrial Reserve Zone

- 1. General Purpose
- 2. Permitted Uses
- 3. Discretionary Uses
- 4. Development Regulations

Appendix I – Special Area Edmonton Energy and Technology Park

980 Special Area Heritage Valley Low Density Zone

- 1. General Purpose
- 2. Area of Location
- 3. Permitted Uses
- 4. Discretionary Uses
- 5. Development Regulation
- 6. Additional Development Regulations for Discretionary Uses

Appendix I – Special Area Heritage Valley Low Density

990 Special Area Heritage Valley Town Centre Zone

- 1. General Purpose
- 2. Area of Location
- 3. Zones Created by Special Area Provisions

990.4. (TC-C) Heritage Valley Town Centre Commercial Zone

- 1. General Purpose
- 2. Permitted Uses
- 3. Development Regulations

Appendix I – Special Area Heritage Valley Town Centre

Appendix II – Concept Plan

995 Special Area Graydon Hill Low Density Residential Zone

- 1. General Purpose
- 2. Area of Application
- 3. Permitted Uses
- 4. Discretionary Uses
- 5. Development Regulations

Appendix I – Special Area Graydon Hill

997 Special Area Blatchford

- 1. General Purpose
- 2. Area of Application
- 3. Zones Created by Special Area Provisions
- 4. Blatchford Street Classification
- 5. Blatchford Specific Use Classed
- 6. Special Land Use Provisions for Blatchford Specific Use Classes

997.7 Blatchford Parks Zone

- 1. General Purpose
- 2. Permitted Uses
- 3. Discretionary Uses
- 4. Development Regulations

997.8 Blatchford Row Housing Zone

- 1. General Purpose
- 2. Permitted Uses
- 3. Discretionary Uses
- 4. Development Regulations

997.9 Blatchford Low to Medium Rise Residential Zone

- 1. General Purpose
- 2. Permitted Uses
- 3. Discretionary Uses
- 4. Development Regulations
- 5. Urban Design Regulations

997.10 Blatchford Medium Rise Residential Zone

- 1. General Purpose
- 2. Permitted Uses
- 3. Discretionary Uses
- 4. Development Regulations
- 5. Urban Design Regulations

997.11 Blatchford Environmental Overlay

- 1. General Purpose
- 2. Application
- 3. Development Regulations

998 Special Area Stillwater

- 1. General Purpose
- 2. Area of Application
- 3. Zones Created by Special Area Provisions

998.4 Stillwater Low Density Residential

- 1. General Purpose
- 2. Permitted Uses
- 3. Discretionary Uses
- 4. Development Regulations for Permitted and Discretionary Uses

998.5 Stillwater Row Housing Zone

- 1. General Purpose
- 2. Permitted Uses
- 3. Discretionary Uses
- 4. Development Regulations for Permitted and Discretionary Uses

998.6 Stillwater Rear Attached Row Housing Zone

- 1. General Purpose
- 2. Permitted Uses
- 3. Discretionary Uses
- 4. Development Regulations for Permitted and Discretionary Uses

Interpretive Clauses

Bylaw 17831 November 28, 2016

1. Title and Contents

1.1 Title

- 1. Zoning Bylaw 12800 may be cited as the Zoning Bylaw.
- 2. Unless otherwise referenced in a Direct Control Provision or Agreement, references to "this Bylaw" shall be interpreted to be references to Zoning Bylaw 12800.

1.2 Contents of Bylaw

- 1. The contents of this Bylaw shall include:
 - a. Part I, General Administrative and Regulatory Clauses, as set out in Sections 1 to 109 inclusive;
 - b. Part II, Zones, Direct Control Provisions, Overlays and Special Areas, as set out in Sections 110 to 999 inclusive;
 - c. Part III, Zoning Map; and
 - d. Part IV, Direct Control Provisions adopted by City Council pursuant to the provisions of Sections 710 and 720 of this Bylaw and Development Agreements.

2. Repeal, Enactment and Transition Procedures

Bylaw 17831 November 28, 2016

- 1. No provisions of any other Bylaw with respect to zoning, development control, development schemes and Uses shall hereafter apply to any parts of the City described in this Bylaw.
- 2. Edmonton Land Use Bylaw 5996, as amended is repealed.
- 3. The provisions of this Bylaw come into effect 90 days after the date of its enactment (the "effective date").

Bylaw 12807 April 18, 2001

> 4. Subject only to the provisions in the Municipal Government Act respecting non-conforming Uses and notwithstanding the effect it may have on rights, vested or otherwise, the provisions of this Bylaw govern from the effective date onward. In particular, no Development Permit Application shall be evaluated under the procedural or substantive provisions of a previous land use bylaw after the effective date, even if the application was received before the effective date.

Bylaw 12809 May 30, 2001

- 5. Part III of this Bylaw is hereby amended to incorporate all changes to the Edmonton Land Use Bylaw 5996 that took place between November 15, 2000 and the effective date
- 6. Any Direct Control Districts that were in effect immediately prior to the Effective date are hereby deemed to continue in full force and effect and are hereby incorporated into Part IV of this Bylaw.
- 7. Unless there is an explicit statement to the contrary in a Direct Control District or Provision, any specific reference in a Direct Control District or Direct Control Provision to a land use bylaw shall be deemed to be a reference to the land use bylaw that was in effect at the time of the creation of the Direct Control District or Provision.

Bylaw 17831 November 28, 2016

3. General Interpretation

3.1 Community and Neighbourhood Improvement Plans

1. Wherever the regulations of this Bylaw require reference to the policies or provisions of a Statutory Plan, the Development Officer shall in the case of Calder, Groat Estate and Norwood also refer, for that purpose, to the policies and provisions of the applicable Community Plan or Neighbourhood Improvement Plan adopted prior to July 3, 1980. Where the provisions of plans refer to Zones of Zoning Bylaw 2135 or the Land Use Classification Guide, the Development Officer shall have regard to them, insofar as they are applicable, with respect to the closest equivalent Zone of this Bylaw.

3.2 Provisions for existing Development Permits and Direct Control Provisions

- 1. For the purpose of any Development Permit or Direct Control Provision:
 - a. Funeral Services or Cremation and Interment Services is deemed to be Funeral, Cremation and Interment Services;
 - b. Minor Home Occupation or Office-in-the-Home is deemed to be Minor Home Based Business;
 - c. Major Home Occupation or Homecraft is deemed to be Major Home Based Business;
 - d. Linked Housing is deemed to be Row Housing;
 - e. Major Eating and Drinking Establishments is deemed to be Specialty Food Services, Restaurants, Bars and Neighbourhood Pubs and Nightclubs;
 - f. Minor Eating and Drinking Establishments is deemed to be:
 - i. Specialty Food Services;
 - ii. Restaurants; and

- iii. Bars and Neighbourhood Pubs for less than 100 Occupants;
- g. Greenhouses, Plant Nurseries and Market Gardens is deemed to be Urban Outdoor Farms, and Greenhouses, Plant Nurseries and Garden Centres; and
- h. Farms is deemed to be Rural Farms.
- 2. Daytime Child Care Services is deemed to be Child Care Services and shall be developed in accordance with Section 80.
- 3. For all Direct Control Provisions created prior to the passage of Bylaw 11844, which contain Single Detached Housing, Semi-detached Housing, Duplex Housing or Secondary Suite as a listed Use, the maximum number of Single Detached Housing Dwellings per Lot shall be one, the maximum number of Semi-detached Housing or Duplex Housing Dwellings per Site shall be two, and the maximum number of Secondary Suites per Lot, in addition to the principal Single Detached Housing Dwelling, shall be one, unless specifically noted otherwise in the Direct Control Provision.

3.3 Transitional and Interpretive

- 1. In the case of any conflict between the text of this Bylaw and any maps or drawings used to illustrate any aspect of this Bylaw (including Part III, Zoning Map) the text shall govern.
- 2. In the case of any conflict between a number written in numerals and a number written in letters, the number written in numerals shall govern.
- 3. In the case of any conflict between information expressed in metric units and in imperial units, the metric shall govern.

3.4 Headings and Titles

1. Notwithstanding any other provision of this Bylaw or any other Bylaw passed by City Council to the contrary, headings and titles within this Bylaw shall be deemed to form a part of the text of this Bylaw.

3.5 Reference Aids

- 1. Words that are capitalized in this Bylaw denote:
 - a. General Definitions in subsection 6.1;
 - b. General Sign Definitions in subsection 6.2;
 - c. Uses in Section 7;
 - d. titles of Zones, Direct Control Provisions, Overlays and Special Areas; and
 - e. headings and titles within this Bylaw.
- 2 Words that are not capitalized should be given their plain and ordinary meaning as the context requires.
- 3. When a word or expression is defined in this Bylaw, other parts of speech and grammatical forms of the same word or expression have corresponding meanings.
- 4. Zone is to be interpreted as the same as District and a Rezoning

Amendment is to be interpreted as the same as a Redistricting Amendment.

Bylaw 17831 November 38, 2016

4. The Zoning Map

4.1 Part III, the Zoning Map divides the city into Zones and specifies the Zones that apply to particular lands.

4.2 Zoning and Overlay Boundaries

1. Should uncertainty or dispute arise relative to the precise location of any Zone boundary, as depicted on the Zoning Map, or Overlay boundary, as depicted on the Zoning Map, the location shall be determined by applying the following rules:

- a. where a Zone or Overlay boundary is shown as approximately following the centre of streets, Lanes or other public thoroughfares, it shall be deemed to follow the centre line thereof;
- b. where a Zone or Overlay boundary is shown as approximately following the boundary of a Site, the Site boundary shall be deemed to be the boundary of the Zone or Overlay;
- c. where a Zone or Overlay boundary is shown as approximately following city limits, it shall be deemed to be following city limits;
- d. where a Zone or Overlay boundary is shown as approximately following the centre of pipelines, railway lines, or utility easements, it shall be deemed to follow the centre line of the right-of-way thereof;
- e. where a Zone or Overlay boundary is shown as approximately following the edge or shore lines of the North Saskatchewan River, or other bodies of water, it shall be deemed to follow such lines, and in the event of change in such edge or shorelines, it shall be deemed as moving with the same;
- f. where a Zone or Overlay boundary is shown as being parallel to or as an extension of features noted above, it shall be so construed;
- g. where a Zone or Overlay boundary is shown as approximately following a topographic contour line or a top of bank line, it shall be deemed to follow such line, and in the event of change in such line, it shall be deemed as moving with that line;
- where features on the ground are at variance with those shown on the Zoning Map or map appended to an Overlay, or in other circumstances not mentioned above, the Development Officer shall interpret the Zone or Overlay boundaries. Any such decision shall be a Class B Discretionary Development; and

i. where a Zone or Overlay boundary is not located in conformity to the provisions of subsections 4.2(1)(a) to (h), and in effect divides or splits a registered parcel of land, the disposition of such boundary shall be determined by dimensions indicated on the Zoning Map or map appended to an Overlay, or by measurements directly scaled from that Map.

4.3 Street and Highway Boundaries

- 1. Notwithstanding anything contained in this Bylaw, no Zone shall be deemed to apply to any public roadway and any public roadway may be designed, constructed, widened, altered, redesigned and maintained in such manner as may be determined by Transportation Services.
- 2. Where any public roadway is closed pursuant to the provisions of the Municipal Government Act, the land contained therein shall thereupon be deemed to carry the same Zone as the Abutting land, even where the Abutting land is designated as a Direct Control Provision.
- 3. Where such Abutting lands are governed by different Zones, the centre line of the public roadway shall be deemed to be the Zone boundary.
- 4. Where through the operation of subsection 4.3(2) the boundaries of a Direct Control Provision are extended to include a closed portion of public roadway, the Area of Application for the Direct Control Provision, as set out in the regulations governing that Zone boundary, which are within Part IV of this Bylaw, shall be automatically amended by the Development Officer to include, as part of the Area of Application, reference to the closed portion of public roadway which becomes part of the Direct Control Provision.

Bylaw 17831 November 28, 2016

5. Approval Required For Development

5.1 Requirement for a Development Permit

- 1. No person shall commence, or cause or allow to be commenced, a development without a Development Permit issued in accordance with Section 12 of this Bylaw.
- 2. No person shall carry on, or cause or allow to be carried on a development without a Development Permit issued in accordance with Section 12 of this Bylaw.

5.2 Other Requirements

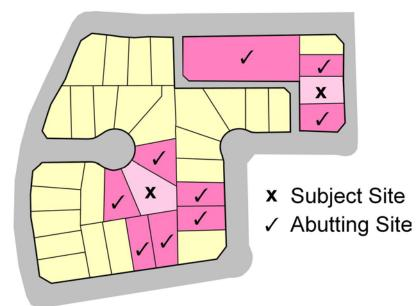
1. An approved Development Permit means that the proposed development has been reviewed against the provisions of this Bylaw. It does not remove obligations to conform with other legislation, bylaws or land title instruments including, but not limited to, the Municipal Government Act, the Safety Codes Act or any caveats, restrictive covenants or easements that might be attached to the Site.

6. General Definitions

Terms and words in this Bylaw which are defined in the Municipal Government Act, 1994, have the meaning expressed in that Act. Other terms and words, unless the context requires otherwise, are defined as follows:

1. **Abut** or **abutting** means immediately contiguous to or physically touching, and when used with respect to a lot or Site, means that the lot or Site physically touches upon another lot, Site, or piece of land, and shares a property line or boundary line with it;

Bylaw 15414 May 25, 2010



Bylaw 16945 September 22, 2014

2. **Accessory** means, when used to describe a Use or building, a Use or building naturally or normally incidental, subordinate, and devoted to the principal Use or building, and located on the same lot or Site;

Bylaw 16488 July 2, 2013

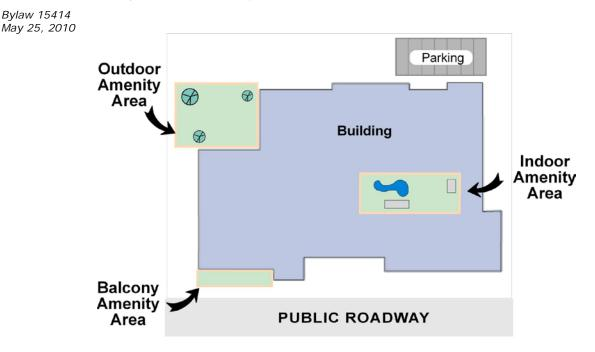
- 3. Act or Municipal Government Act, means the Municipal Government Act, R.S.A. 2000, c. M-26, as amended. References in this Bylaw to other Acts shall have the following meanings:
 - a. Condominium Property Act, shall mean the Condominium Property Act, R.S.A. 2000, c. C 22, as amended;
 - b. Environmental Protection and Enhancement Act, shall mean the Environmental Protection and Enhancement Act, R.S.A. 2000 c. E-12, as amended;
 - c. Traffic Safety Act, shall mean the Traffic Safety Act, R.S.A. 2000, c. T-6, as amended;

- d. Historical Resources Act, shall mean the Historical Resources Act, R.S.A. 2000, c. H-9, as amended;
- e. Railway (Alberta) Act, shall mean the Railway Act, R.S.A. 2000, c. R-4, as amended;
- f. Safety Codes Act, shall mean the Safety Codes Act, S.A. 2000, c. S-1, as amended; and
- g. Post-secondary Learning Act, shall mean the Post-secondary Learning Act, SA 2003, c. P-19.5, as amended;
- 4. Amateur Radio Antenna and Support Structure means an installation consisting of an antenna or antenna array, mounted on a metal tower or support structure, designed for the purpose of the reception and transmission of radio signals by private, federally licensed amateur radio operators;

Bylaw 17831 November 28, 2016

5. Amenity Area means:

- a. with respect to Residential Uses, space provided for the active or passive recreation and enjoyment of the occupants of a residential development, which may be for private or communal use and owned individually or in common, subject to the regulations of this Bylaw; and
- with respect to non-Residential Uses, space provided for the active or passive recreation and enjoyment of the public, during the hours which the development is open to the public, which shall be owned and maintained by the owners of the development, subject to the regulations of this Bylaw;



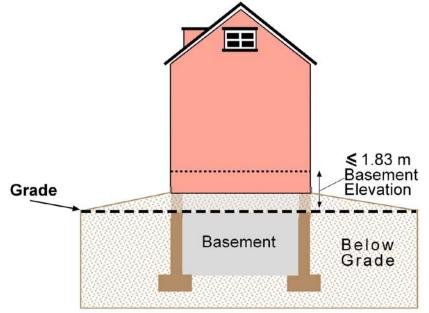
- 6. **Animal Unit** means the number of animals of a particular category of livestock that shall excrete 73 kg of total nitrogen in a 12 month period;
- 7. **Bachelor Suite** and **Bed Sitting Room** means a Dwelling in which the sleeping and living areas are combined and which is not reasonably capable of being developed as a Dwelling containing one or more bedrooms;

Bylaw 14241 February 7, 2007

- 8. **Bare Land Condominium** means a condominium development containing Bare Land Condominium Units, created specifically through subdivision and registered as a condominium plan in accordance with the Condominium Property Act, RSA 2000, c. C-22.
- 9. **Bare Land Condominium Unit** means a bare land unit as defined in the Condominium Property Act, RSA 2000, c. C-22.

Bylaw 15414 May 25, 2010 Bylaw 16733 July 6, 2015

10. **Basement** means the portion of a building or structure which is wholly or partially below Grade, having above Grade no more than 1.83 m of its clear Height which lies below the finished level of the floor directly above;



- 11. **Bed** and **Breakfast Operation** means a Dwelling where temporary sleeping accommodations, with or without meals, are provided for remuneration to members of the public;
- 12. **Bicycle Parking** means a rack, railing, locker, or other structurally sound device which is designed for the securing of one or more bicycles in an orderly fashion;
- 13. Blank Walls means exterior walls containing no windows, doors or other

similar openings;

Bylaw 16370 March 18, 2013

14. **Body Rub Centre** means a Personal Service Shop development where services are provided that involve the physical external manipulation of the soft tissues of the human body that are performed, offered or solicited for a fee in a manner that appeals to or is designed to appeal to erotic or sexual appetites or inclinations. This includes but is not limited to a body rub advertised by any means as "sensual", "sexy" or by any other word or any depiction having like meaning or implication;

Bylaw 17832

November 28, 2016

15. **Bylaw Enforcement Officer** means an individual appointed as a bylaw enforcement officer, pursuant to the Enforcement Bylaw, Bylaw 16368;

Bylaw 17672 June 27, 2016

16. **Caliper** means the trunk diameter of a tree measured at a point 300.0 mm above the top of the root ball;

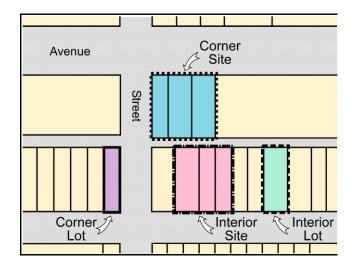
Bylaw 15953 November 13, 2012

- 17. **Congregate Living** means four or more individuals occupying Sleeping Units in a building where the occupants share access to facilities such as cooking, dining, laundry, or sanitary facilities. Typical Uses where Congregate Living is found include Fraternity and Sorority Housing, Group Homes, Limited Group Homes, and Lodging Houses.
- 18. **Conversion** means a change in Use of land or a building or an act done in relation to land or a building that results, or is likely to result, in a change in the Use of such land or building with or without involving major structural alterations;

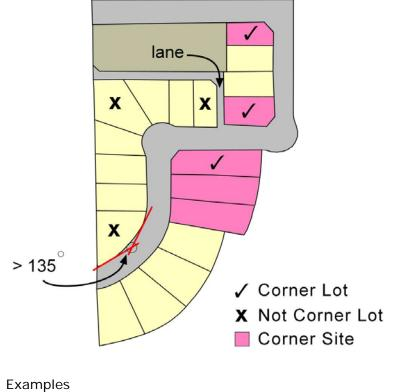
Bylaw 14934 June 16, 2008

- 19. Corner Lot means:
 - a. a Lot located at the intersection of two public roadways, other than Lanes; or
 - b. a Lot located abutting a public roadway, other than a Lane, which changes direction at any point where it abuts the Lot;

provided that in both cases the Lot shall not be considered a Corner Lot where the contained angle formed by the intersection or change of direction is an angle of more than 135 degrees. In the case of a curved corner, the angle shall be determined by the lines tangent to the property line abutting the public roadways, provided the roadway is not a Lane, at the point which is the extremity of that property line. In the case of a curved corner, the point which is the actual corner of the Lot shall be that point on the property line abutting the public roadway, provided the roadway is not a Lane, which is nearest to the point of intersection of the tangent lines.



Bylaw 15414 May 25, 2010



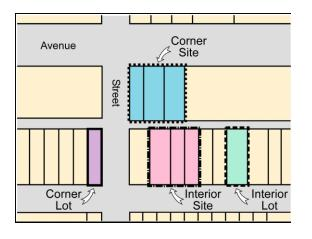
Bylaw 14934

June 16, 2008

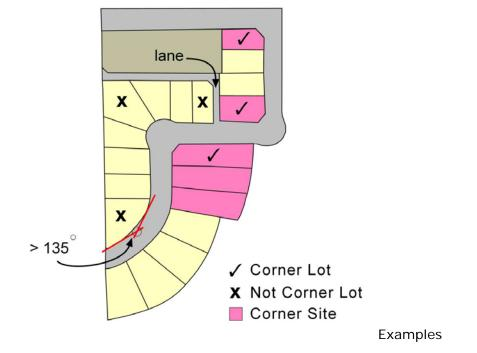
20. Corner Site means an area of land consisting of one or more adjacent Lots where at least one Lot is:

- a. located at the intersection of two public roadways, other than Lanes; or
- b. abuts a public roadway, other than a Lane, which changes direction at any point where it abuts the Site;

provided that in both cases the Site shall not be considered a Corner Site where the contained angle formed by the intersection or change of direction is an angle of more than 135 degrees. In the case of a curved corner, the angle shall be determined by the lines tangent to the property line abutting the public roadways, provided the roadway is not a Lane, at the point which is the extremity of that property line. In the case of a curved corner, the point which is the actual corner of the Site shall be that point on the property line abutting the public roadway, provided the roadway is not a Lane, which is nearest to the point of intersection of the tangent lines.







- 21. **Council** means the Council of the Municipal Corporation of the City of Edmonton;
- 22. **Curb Cutting** means the cutting or lowering of a curb, sidewalk or boulevard, or any of them, to provide a driveway for vehicular and pedestrian access to a Site;

Bylaw 15643 May 2, 2011

- 23. **Dangerous Goods** means Dangerous Goods as defined in the Alberta Fire Code, as may be amended from time to time, and are produced, processed, handled, stored, used or disposed of on any site.
- 24. **Density** means, when used in reference to Residential and Residential-Related development, the number of Dwellings on a Site expressed as Dwellings per hectare;

Bylaw 17831 November 28, 2016

25. **Development Officer** shall be the development authority, pursuant to the City Administration Bylaw, Bylaw 16620;

Bylaw 17831 November 28, 2016

- 26. **Development Permit** means a document authorizing a development, issued by a Development Officer pursuant to this Bylaw or any previous Bylaw governing land use within the City, and includes the plans and conditions of approval;
- 27. **Discretionary Uses** means those uses of land, buildings or structures for which Permits may be issued only at the discretion of the Development Officer;
- 28. **Double Fronting Site** means a Site which abuts two public roadways, not including Lanes as defined in the Highway Traffic Act, which are parallel or nearly parallel in the vicinity of the Site;

Bylaw 15634 September 26, 2011 Bylaw 17973 April 24, 2017

29. **Driveway** means an area that provides access for vehicles from a public or private roadway to a Garage or Parking Area and does not include a Walkway.

Bylaw 15953 November 13, 2012

30. **Dwelling** means a self contained unit comprised of one or more rooms accommodating sitting, sleeping, sanitary facilities, and a principal kitchen for food preparation, cooking, and serving. A Dwelling is used permanently or semi-permanently as a residence for a single Household;

Bylaw 15643 May 2, 2011

31. **Eco-Industrial Development** means a community of manufacturing and service businesses seeking enhanced environmental and economic performance through collaboration in managing environmental and resources issues including energy, water and materials. By working together, the community of businesses seeks a collective benefit which is greater than the sum of the individual benefits each company would realize if it optimized its individual performance only.

Bylaw 15643 May 2, 2011

- 32. **Eco-Industrial Networking** (EIN) means embraces a systems approach and lessons from nature. In practice, EIN creates collaborative relationships (networks) between businesses, governments, and communities to more efficiently and effectively use resources, such as materials and energy, but also including land, infrastructure, and people. Possible benefits are:
 - a. More efficient land use planning
 - b. Greater returns for capital investment
 - c. Leveraged partnerships between public and private organizations
 - d. Integral consideration of ecological, social, and economic impacts
 - e. Multi-objective infrastructure systems (utilities / services)
 - f. Sustainable economic development
 - g. Green buildings, technologies & practices
 - h. "Waste = food" synergies
- 33. Edmonton Zoning Bylaw means a land use bylaw, as that term is used in the Municipal Government Act;
- 34. **Enclosed Front Porch** means an entrance structure typically located at the front or side of a Dwelling at the ground floor entry level, consisting of a roof and floor, where the front and sides of the structure have been enclosed by solid walls or windows;

Bylaw 15201 December 13, 2010

- 35. **Façade** means the exterior outward face of a building. Typically, the façade of interest is that surface that serves as the front of that building and faces a building's primary street. Buildings on the corner of two streets or a street and an alley present two public façades;
- 36. **Family Oriented Dwelling** means a Dwelling suitable as a residence for a Household with children and meeting the following criteria:
 - a. the lowest Storey of the Dwelling is no higher than the third Storey of the building;
 - b. the Dwelling has two bedrooms or more, and the average number of bedrooms per Dwelling is not less than 2.25 for all such Dwellings in a development;

Bylaw 16733 July 6, 2015

c. the Dwelling has individual and private access to Grade, except that in

the case of Stacked Row Housing access to Dwellings above the first Storey may be shared by two Dwellings; and in the case of Apartment Housing, access to Dwellings above the first Storey may be shared, provided that entrances to not more than six Dwellings are located on any one Storey or landing; and

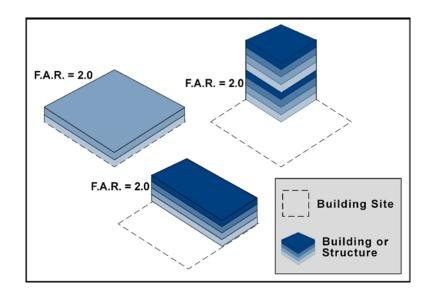
d. the Dwelling has direct access to a Private Outdoor Amenity Area;

Bylaw 17727 August 22, 2016

- 37. **Fence** means a structure constructed at ground level, used to prevent or restrict passage, provide visual screening, noise attenuation, Landscaping, or to mark a boundary;
- 38. **Floor Area** means the total Floor Area of the building or structure, contained within the outside surface of the exterior and Basement walls, provided that in the case of a wall containing windows, the glazing line of windows may be used;

Bylaw 15414 May 25, 2010 Bylaw 16733 July 6, 2015

39. Floor Area Ratio means the numerical value of the Floor Area of the building or structure relative to the Site upon which it is located, excluding:
(a) Basement areas used exclusively for storage or service to the building;
(b) parking areas below Grade;
(c) walkways required by the Development Officer; and (d) Floor Areas devoted exclusively to mechanical or electrical equipment servicing the development, divided by the area of the Site;



Bylaw 15201 December 13, 2010

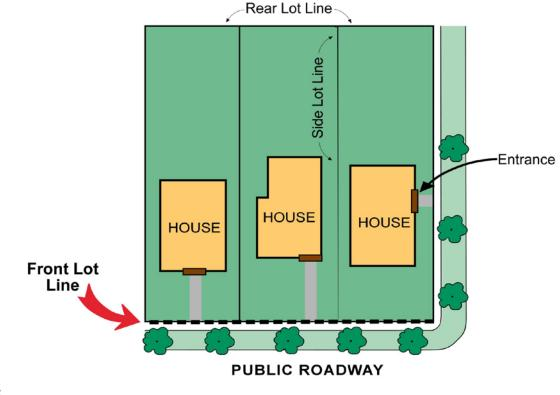
40. **Floor Plate** means the total floor area of a Storey within a building or structure contained within the outside surface of the exterior walls, provided that in the case of a wall containing windows, the glazing line of windows may be used.

Bylaw 15414 May 25, 2010

41. **Frontage** means, where used with reference to residential development, the lineal distance measured along the Front Lot Line; and where used with reference to non-residential development, the length of the property line of any side of a separate development which is parallel to, and abuts, a public roadway, not including a Lane, which is directly accessible from the development. The Frontage of an individual premises in a multiple occupancy development shall be considered as the total width of the bays occupied by that premises which have exposure parallel to any Frontage of the multiple occupancy development;

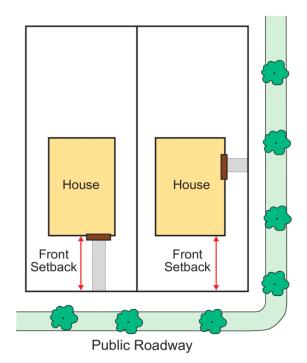
Bylaw 15414 May 25, 2010

42. **Front Lot Line** means the property line separating a lot from an abutting public roadway other than a Lane. In the case of a Corner Lot, the Front Line is the shorter of the property lines abutting a public roadway, other than a Lane. In the case of a Corner Lot formed by a curved corner, the Front Lot Line shall be the shorter of the two segments of the property line lying between the point determined to be the actual corner and the two points at the extremities of that property line;



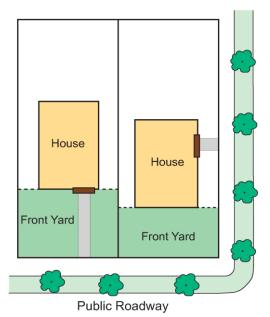
Bylaw 15735 June 20, 2011

43. **Front Setback** means the distance that a development or a specified portion of it, must be set back from a Front Lot Line. A Front Setback is not a Front Yard, Amenity Space or Separation Space;



Bylaw 15735 June 20, 2011

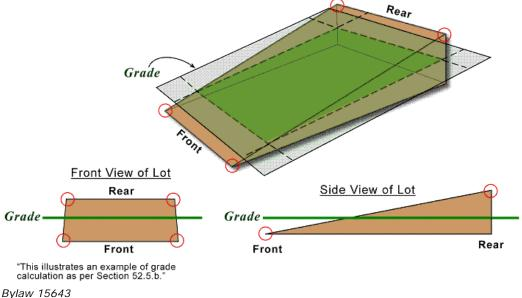
> 44. **Front Yard** means the portion of a Site abutting the Front Lot Line extending across means the portion of a Site abutting the Front Lot Line extending across the full width of the Site, situated between the Front Lot Line and the nearest wall of the principal building, not including projections;



45. **Garage** means an Accessory building, or part of a principal building designed and used primarily for the storage of motor vehicles and includes a carport;

Bylaw 15414 May 25, 2010 Bylaw 16052 July 6, 2015

46. **Grade** means a geodetic elevation from which the Height of a structure is measured, calculated in accordance with Section 52.



May 2, 2011

47. **Green Buildings** refers to buildings that strive to balance environmental, economic, and social considerations in design, construction and operation. Energy, water and resource efficiency; occupant comfort and well-being; site development and community context; and the economics of building construction and operation are key considerations. In comparison to conventional buildings, green buildings take advantage of natural processes to generate less waste, less pollution, and reduce their overall environmental footprint;

Bylaw 15643 May 2, 2011 Bylaw 17973 April 24, 2017

> 48. **Green Parking Lots** refer to surface parking lots with limited Impermeable Material, substantial tree cover and plant material, and direct surface runoff toward landscaped basins, thus encouraging on-site stormwater management and eliminating or reducing the need for mechanical drainage connections. Environmental performance targets include measures for reducing the urban heat island effect, improving pedestrian infrastructure, comfort and safety, using energy efficient fixtures and recycled materials, managing stormwater run-off on-site, and preserving and enhancing the environment;

Bylaw 15643 May 2, 2011

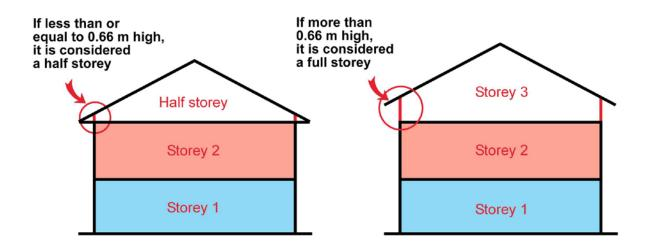
49. **Green Roof** means the installation of vegetated roofs and site/building systems that either reduce the amount of storm water runoff and/or reuse storm water on-site or within buildings. Also known as green roof tops,

vegetated roofs, planted roofs, rooftop gardens, or eco-roofs which utilize a variety of techniques for growing vegetation on a building rooftop. "Extensive" green roofs are usually lightweight green roof retrofits on existing building roofs, and cannot usually accommodate foot traffic. "Intensive" green roofs usually involve a deeper soil layer, and are easier to incorporate into new building designs;

50. **Habitable Room** means any room in a Dwelling other than a Non-habitable Room;

Bylaw 15414 May 25, 2010

51. **Half Storey** means a Storey under a gable, hip, or gambrel roof, the wall plates of which, on at least two opposite walls, are not more than 0.66 m above the floor of such Storey;



Bylaw 16312 January 21, 2013 Bylaw 17973 April 24, 2017

52. **Hardsurfaced** means the ground is covered with a durable, dust-free material constructed of impermeable or permeable concrete, asphalt, pavers, or similar material.

Bylaw 17062 July 6, 2015

53. **Height** means a vertical distance between 2 points.

Bylaw 17901 May 6, 2017

54. **Hen Enclosure** means an enclosure designed for hen keeping and may include a hen coop consisting of an enclosed covered shelter for hens, and/or hen run consisting of an enclosed area used to protect hens and allow for free movement.

Bylaw 15953 November 13, 2012

55. Household means:

- i. one or more persons related by blood, adoption, foster care, marriage relationship; or
- ii. a maximum of three unrelated persons;

all living together as a single social and economic housekeeping group and using cooking facilities shared in common.

For the purposes of this definition, two people living together in an adult interdependence relationship shall be deemed to be in a marriage relationship and each of the relatives of the parties to an adult interdependence relationship shall be considered to be related to the partners and to the other relatives thereof. One domestic worker or one boarder may be deemed the equivalent of a blood relative.

Bylaw 17973 April 24, 2017

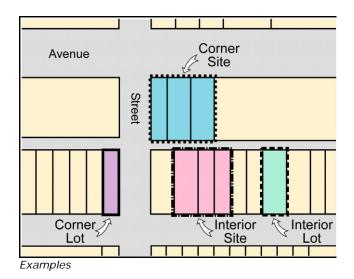
56. **Impermeable Material** means material that is impenetrable by water and includes building coverage, asphalt, concrete, and brick, stone, and wood that do not have permeable spacing. Impermeable Material does not include gravel, river rock, wood chips, bark mulch, permeable pavers, permeable concrete, permeable asphalt, soil pavement, wood decking with spaced boards, and other materials which have permeable characteristics when in place and are not placed on a layer of material that is impenetrable by water such as plastic sheeting.

Bylaw 15998 August 27, 2012

- 57. **Inclusive Design**, when used in respect to a Dwelling or Sleeping Unit, is a design approach that allows the unit to be used as a primary residence for any resident, regardless of that person's age, or existing or potential physical limitations.
 - Avenue
- 58. Interior Lot means any Lot other than a Corner Lot;

Bylaw 14934 June 16, 2008

59. Interior Site means any Site other than a Corner Site;



- 60. **Isolation** means, when used with reference to a Site, that the Site is so situated with respect to a proposed development, and abutting existing development, proposed development for which a Development Permit has been issued, public roadways and natural features, that such Site would not comply with the minimum requirements of this Bylaw. Isolate has a similar meaning;
- 61. **Landscaping** means the preservation or modification of the natural features of a Site through the placement or addition of any or a combination of the following:
 - a. soft landscaping elements such as trees, shrubs, plants, lawns and ornamental plantings;
 - b. decorative hardsurfacing elements such as bricks, pavers, shale, crushed rock or other suitable materials, excluding monolithic concrete and asphalt, in the form of patios, walkways and paths; and

Bylaw 17727 August 22, 2016

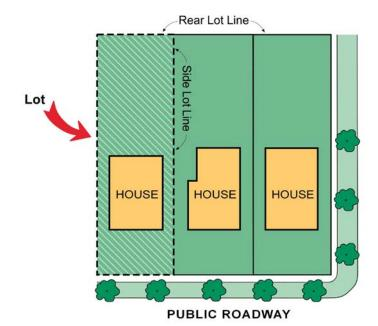
c. architectural elements such as decorative Fencing, walls and sculpture;

Bylaw 16488 July 2, 2013

- 62. Lane means an alley as defined in the Traffic Safety Act;
- 63. **Living Room** means any room in a Dwelling used for the common social activities of the occupants, and designed for general living, whether or not combined with specific activities such as dining, food preparation, or sleeping. Unless provided in such combination, a kitchen or dining room is not a Living Room;

Bylaw 14934 June 16, 2008 Bylaw 15414 May 25, 2010

64. Lot means "lot" as defined under Part 17 of the Municipal Government Act;



- 65. **Mobile Home Lot** means the space allotted for the installation of one Mobile Home in any Mobile Home Park or Mobile Home Subdivision;
- 66. **Mobile Home Park** means a parcel of land under one title which has been divided into Mobile Home Lots;
- 67. **Mobile Home Subdivision** means an area designated RMH Zone under this Bylaw and subdivided by a registered plan into individual lots of Mobile Homes;

Bylaw 15359 March 23, 2010

68. **Multi-unit Project Developments** are developments of three or more Dwellings, Commercial or Industrial uses developed on a Site that includes common property, such as, but not limited to, communal parking areas, driveways, private roadways, amenity areas, or maintenance areas that are shared. Typical Multi-unit Project Developments include rental projects and conventional Condominium developments, developed in accordance with the Condominium Property Act, RSA 2000, c. C-22.

Bylaw 14679 August 28, 2007

- 69. **Natural Area Management Plan** means a document formulated to ensure that all responsibilities and actions necessary to support the conservation, preservation or restoration of a Natural Area.
- 70. **Non-habitable Room** means a space in a Dwelling providing a service function and not intended primarily for human occupancy, including

Edmonton Zoning Bylaw 12800

bathrooms, entry ways, corridors, or storage areas;

71. **Non-required Habitable Room Windows** includes any windows, in any Habitable Room, not required to meet the ventilation and natural light requirements of the regulations of the Safety Codes Act;

Bylaw 15643 May 2, 2011

- 72. **Nuisance** means anything that is obnoxious, offensive or interferes with the use or enjoyment of property, endangers personal health or safety, or is offensive to the senses. This could include that which creates or is liable to create a nuisance through emission of noise, smoke, dust, odour, heat, light, fumes, fire or explosive hazard; results in the unsightly or unsafe storage of goods, salvage, junk, waste or other materials; poses a hazard to health and safety; or adversely affects the amenities of the neighbourhood or interferes with the rights of neighbours to the normal enjoyment of any land or building;
- 73. **Occupants** means, when referring to Specialty Food Services, Restaurants, Bars and Neighbourhood Pubs and Nightclubs, people that may occupy Public Space within any of these Uses, to be calculated at 1 Occupant per 1.2 m² of Public Space;
- 74. **Overlay** means additional development regulations superimposed on specific areas of the Zoning Map, which supersede or add to the development regulations of the underlying Zone;
- 75. **Parking Area** means an area that is used for the parking of vehicles. A Parking Area is comprised of one or more parking spaces, and includes a parking pad, but does not include a Driveway.

Bylaw 16733 July 6, 2015

- 76. **Parking Garage** means an Accessory building or structure, or any portion of a principal building or structure, containing communal parking spaces used for vehicular parking or storage;
- 77. Party Wall means either:
 - a. a wall erected at, or upon, a line separating two parcels of land, each of which is, or is capable of being, a separate legal parcel subdivided under the Municipal Government Act; or
 - b. a wall separating two Dwellings, each of which is, or is capable of being, a separate legal parcel divided under the Condominium Property Act;

Bylaw 17973 April 24, 2017

78. **Permitted Uses** means those uses of land, buildings or structures for which Permits must be issued by the Development Officer, if the development meets all applicable regulations;

Bylaw 14898 April 14, 2008 Bylaw 17727 August 22, 2016

79. **Platform Structures** means a raised structure on which people can stand, that projects from the wall of a building, may be surrounded by guardrails,

parapet walls or similar features, and is intended for use as an Amenity Area. Common examples include: balconies, raised terraces and decks. This definition does not include a Rooftop Terrace;

Bylaw 15643 May 2, 2011

- 80. **Preferential Parking** means a conveniently located parking space set aside exclusively for use by a specified type of vehicle or class of users;
- 81. **Principal Living Room Windows** means the main or largest glazed area of a Living Room;

Bylaw 17727 August 22, 2017

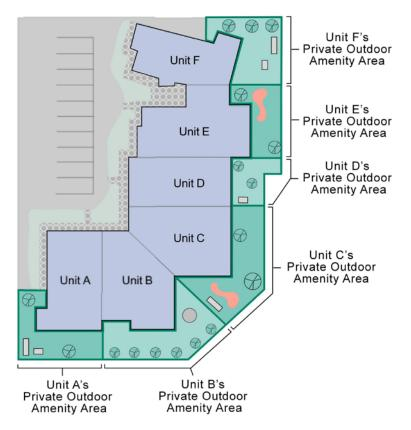
> 82. **Privacy Screening** means a feature that obscures direct and otherwise unimpeded sightlines. Common examples include: vegetative screening, such as shrubs and trees, lattice, masonry or wooden walls, parapet walls, translucent glass or any combination of these or like features. Privacy Screening does not include a balustrade railing or similar railing system;

Bylaw 14934 June 16, 2008

83. **Privacy Zone** means an area within the minimum Separation Space which shall be free of buildings, public roadways, walkways, on-site roadways, communal parking areas and communal Amenity Areas;

Bylaw 15414 May 25, 2010

84. **Private Outdoor Amenity Area** means required open space provided and designed for the active or passive recreation and enjoyment of the residents of a particular Dwelling and which is immediately adjacent to and directly accessible from the Dwelling it is to serve;

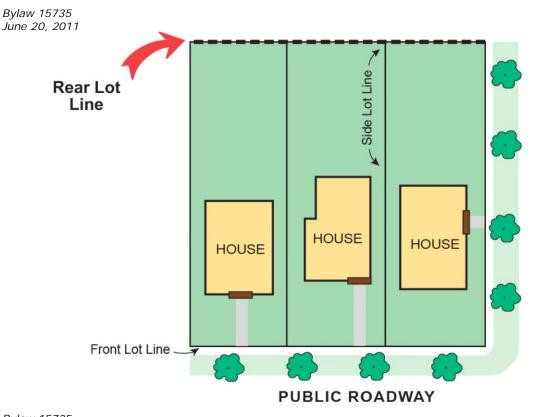


Bylaw 15201 December 13, 2010 Bylaw 16733 July 6, 2015

85. **Public Amenity Space** means a space in the form of such things as an open space, park, plaza furnishings and includes locations of art, seating areas and other amenities at Grade that are complementary to the adjacent streetscape and are visually and physically accessible to the public.

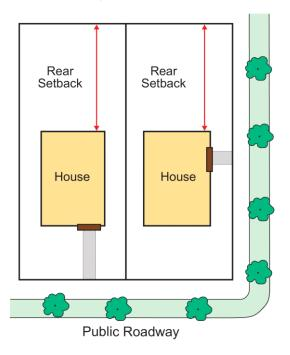
Bylaw 17422 November 16, 2015 Effective Date: December 1, 2015

- 86. **Public Space** means space that is part of an establishment, which is open to the public and not restricted to employees only. This definition does not include kitchens, administrative offices, food or drink preparation areas;
- 87. **Rear Lot Line** means either the property line of a lot which is furthest from and opposite the Front Lot Line, or, where there is no such property line, the point of intersection of any property lines other than a Front Lot Line which is furthest from and opposite the Front Lot Line;



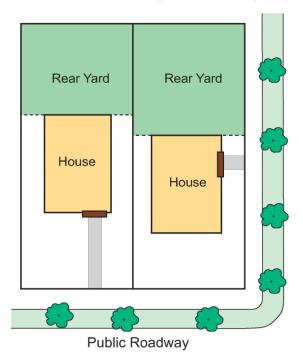
Bylaw 15735 June 20, 2011

88. **Rear Setback** means the distance that a development or a specified portion of it, must be set back from a Rear Lot Line. A Rear Setback is not a Rear Yard, Amenity Space or Separation Space;



Bylaw 15414 May 25, 2010 Bylaw 15735 June 20, 2011

89. **Rear Yard** means the portion of a Site abutting the Rear Lot Line extending across the full width of the Site, situated between the Rear Lot Line and the nearest wall of the principal building, not including projections;



Bylaw 15643 May 2, 2011

- 90. **Renewable Energy Device** also known as Alternative Energy System or Power Generation Device means a device where energy is derived from sources that are not depleted by using them, these include:
 - a. **Co-generation** production of electricity and thermal energy from the same source, rejected heat from industrial processes can be used to power an electric generator surplus heat from electric generator can be used for industrial processes or for heating purposes (also referred to as combined heat and power – chp).
 - b. **District Energy** refers to a group of buildings sharing one energy supply for both heating and cooling (does not produce electricity).
 - c. **Solar-electrical (PV)** Photovoltaic solar panels/modules use the sun's energy to produce electricity. That electricity can be used immediately, stored in batteries for later use or fed back to the electricity grid for use by others.
 - d. **Solar Thermal** uses the sun's energy to produce solar hot water. There are two main types of solar hot water systems to choose from: flat plate and tube collectors.
 - e. **Geothermal/ Earth Energy** refers to tapping the heat of the earth itself kilometers deep into the earth's crust. This type of energy is also referred to as geo-thermal energy, though geo-thermal usually refers to the energy derived from areas much deeper beneath the earth's surface.

f. **Wind Energy Conversion System** commonly known as Wind Turbines refers to wind power that is produced by the wind turning rotors mounted to a turbine. This energy is converted to electricity which can be used immediately, stored in batteries or fed back onto the power grid.

Bylaw 17767 September 19, 2016

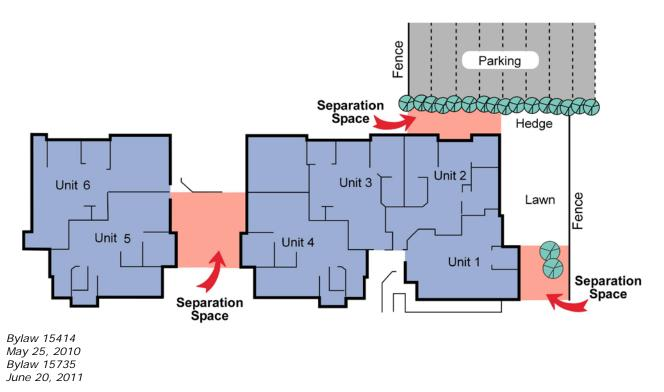
91. **Retaining Wall** means a structure constructed to support and resist lateral pressure in order to retain earth, rocks, water or similar materials.

Bylaw 17556 March 14, 2016

- 92. **Rooftop Terrace** means a raised surface on which people can stand, that is located on top of a roof or partially recessed within the roof structure of a building, does not project beyond any Façade of the Storey below, is surrounded by guardrails, parapet walls or similar feature, and is intended for use as an Amenity Area.
- 93. **Satellite Signal Receiving Antenna** means an antenna used for the purpose of receiving television and radio broadcasts transmitted by satellite. Such an antenna (also referred to as a "satellite dish") is usually circular in shape, concave on the receiving side, and may be fixed or rotatable so that it is capable of tracking more than one satellite. This definition does not include an amateur radio, citizens' band, or any other type of antenna, and does not include dishes under 1.0 m in diameter;
- 94. **Seasonal Bedding Sites** means an overwintering area where mature breeding animals and their unweaned young are fed and sheltered;

Bylaw 15414 May 25, 2010

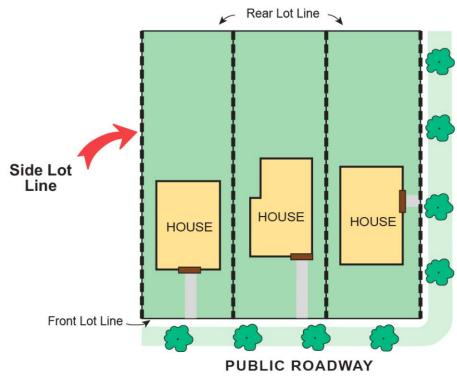
95. **Separation Space** means open space around Dwellings separating them from adjacent buildings or activities, and providing daylight, ventilation, and privacy. Separation Space is not a Yard;



96. **Setback** means the distance that a development or a specified portion of it, must be set back from a property line. A Setback is not a Yard, Amenity Space, or Separation Space;

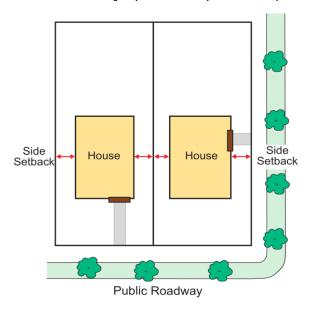
Bylaw 15735 June 20, 2011

97. **Side Lot Line** means the property line of a lot other than a Front Lot Line or Rear Lot Line;



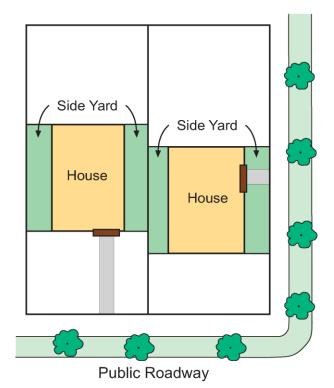
Bylaw 15735 June 20, 2011

98. **Side Setback** means the distance that a development or a specified portion of it, must be set back from a Side Lot Line. A Side Setback is not a Side Yard, Amenity Space or Separation Space.



Bylaw 15414 May 25, 2010 Bylaw 15735 June 20, 2011

99. **Side Yard** means that portion of a Site abutting a Side Lot Line extending from the Front Yard to the Rear Yard. The Side Yard is situated between the Side Lot Line and the nearest wall of principal building, not including projections;



Bylaw 14934 June 16 2008

100. Site means an area of land consisting of one or more abutting Lots;

Bylaw 16733 July 6, 2015

- 101. **Site Coverage** means the total horizontal area of all buildings or structures on a Site which are located at or higher than 1.0 m above Grade, including Accessory buildings or Structures, calculated by perpendicular projection onto a horizontal plane from one point located at an infinite distance above all buildings and structures on the Site. This definition shall not include:
 - a. steps, eaves, cornices, and similar projections;
 - b. driveways, aisles and parking lots unless they are part of a Parking Garage which extends 1.0 m or more above Grade; or
 - c. unenclosed inner and outer courts, terraces and patios where these are less than 1.0 m above Grade;

Bylaw 17617 April 18, 2016

102. **Site Side Setback** means the distance that a development or a specified portion of it, must be set back from the outermost Side Lot Line of the Site. A Site Side Setback is not a Side Yard, Amenity Space or Separation Space.

Bylaw 15735 June 20, 2011

103. **Site Width** means the horizontal distance between the side boundaries of the Site measured at a distance from the Front Lot Line equal to the required Front Setback for the Zone;

Bylaw 15953 November 13, 2012

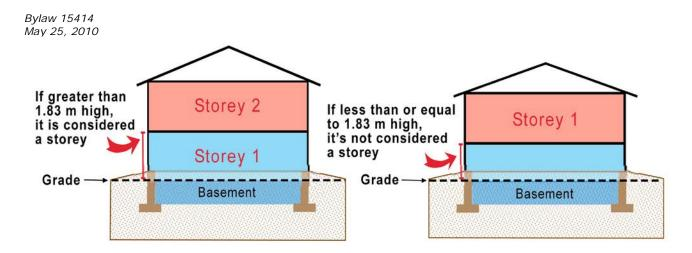
- 104. **Sleeping Unit** means a Habitable Room in a building used for Congregate Living in which the room is occupied by a person under any form of accommodation agreement providing remuneration for the room, and the room:
 - a. does not include provision for cooking or food preparation except as provided for in Section 76 and 79 of this Bylaw;
 - b. may or may not be equipped with sanitary facilities; and
 - c. provides accommodation for a maximum of two persons.
- 105. **Statutory Plan** means for the purpose of this Bylaw only, any plan defined as a Statutory Plan by the Municipal Government Act, or any planning policy document approved by City Council by resolution having specific impact on a defined geographic area such as a neighbourhood.

Bylaw 15414 May 25, 2010 Bylaw 15038 April 15, 2009

106. **Stepback** means the horizontal distance a building façade is stepped back, on a horizontal plane, from the building façade immediately below it.

Bylaw 16733 July 6, 2015

> 107. **Storey** means that portion of a building, which is situated between the top of any floor and the top of the floor next above it. If there is no floor above, the Storey is the portion of the building, which is situated between the top of any floor and the ceiling above it. If the top of the floor directly above a Basement is more than 1.83 m above Grade, such Basement shall be considered a Storey for the purpose of this Bylaw;



Bylaw 15201 December 13, 2010

- 108. **Street Wall** means a series of continuous building façades that are typically parallel to the road right-of-way.
- 109. **Tandem Parking** means two parking spaces, one behind the other, with a common or shared point of access to the manoeuvring aisle;
- 110. **Temporary Development** means a development for which a Development Permit has been issued for a limited time only;

Bylaw 15201 December 13, 2010 Bylaw 16945 September 22, 2014

- 111. **Tower** means a high-rise building with special design constraints applying to life/safety measures, structural support, wind, sunlight, and skyline impacts;
- 112. **Traffic Generation** means the volume of vehicular traffic generated over a prescribed area within a prescribed time frame, which can be directly attributed to a particular development or geographic area;

Bylaw 15785 June 20, 2011

> 113. **Transit Avenue** means a transportation corridor, served by one or more bus routes that provide service throughout the day, seven days a week, as shown in Appendix I to Section 54.2. The bus routes serving these areas operate with at least 15 minute frequency during weekday peak, weekday midday periods, Saturday midday periods, and Sunday midday periods and may connect major trip generators, LRT stations and Transit Centres. The land uses along these corridors are oriented toward the street.

Bylaw 15785 June 20, 2011

114. **Transit Centre** means a connection point where multiple buses are able to stop simultaneously to allow cross route transfers between other buses or, where an LRT station exists, a transfer to an LRT vehicle. Transit Centres typically include bus shelters, benches or other amenities located adjacent to one or more roadways where multiple bus stops are accommodated.

115. **Treed Landscaped Boulevard** means that portion of public road right-ofway which has been landscaped with trees planted at intervals;

Bylaw 17422 November 16, 2015 Effective Date: December 1, 2015

116. **Unenclosed Front Porch** means an entrance structure typically located at the front or sides of a residential Dwelling at the ground floor entry level, consisting of a roof and floor, where the front and sides of the structure remain open to the outside elements. This structure is commonly referred to as a veranda;

Bylaw 17831 November 28, 2016

- 117. **Use** means the purposes or activities for which a piece of land or its buildings are designed, arranged, developed or intended, or for which it is
 - occupied or maintained;
 118. Violation Notice means the document issued by the City to a person who has committed an offence under Section 23 of this Bylaw;

Bylaw 17973 April 24, 2017

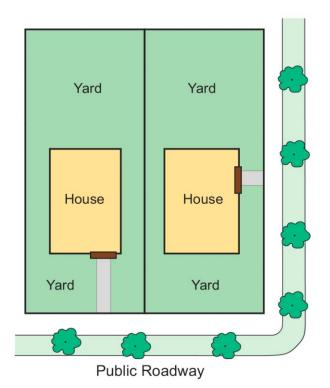
119. **Walkway** means a path for pedestrian circulation that cannot be used for vehicular parking.

Bylaw 17767 September 19, 2016

120. Water Retention Structures means a structure designed to retain a large volume of water, a minimum of 0.378 cubic meters. This definition includes structures commonly referred to as swimming pools, skating rinks, ornamental ponds, hot tubs, whirlpools and spas, provided the minimum volume of water is met.

Bylaw 15735 June 20, 2011 Bylaw 16733 July 6, 2015

121. **Yard** means the part of a Site unoccupied by any portion of a building or structure 1.0 m or more above Grade, unless otherwise permitted in this Bylaw. A Yard is not a Setback, Amenity Area or Separation Space;



Bylaw 17617 April 18, 2016

122. **Zero Lot Line Development** means a development on a Site where one Site Side Setback is reduced to 0 m and each Dwelling is developed on its own Lot.

Bylaw 17831 November 28, 2016

123. **Zone** means a specific group of listed Uses and Development Regulations which regulate the Use and development of land within specific geographic areas of the city. The Uses and Development Regulations are contained in Parts II and IV of this Bylaw, and may be subject to the regulations contained in Part I of this Bylaw, while the geographic areas to which they apply are shown on the Zoning Map, comprising Part III of the Bylaw;

Bylaw 15735 June 20, 2011

> 124. **Zoning Bylaw Compliance Certificate** ("Compliance Certificate") means a document which may be issued by a Development Officer, upon request and upon payment of the required fees, indicating that a building(s) located on a Site is (are) located in accordance with the Setback regulations of this Bylaw and the Setbacks specified in Development Permits which may have been issued for the Site. A Compliance Certificate shall not operate as a Development Permit nor shall it approve any variance to the Setback regulations of this Bylaw not previously approved.

6.2 General Sign Definitions

Terms and words used in this Bylaw regarding the regulations of signs, unless the context otherwise requires, are defined as follows:

1. **Abandoned Signs** means any On-premises or Off-premises Sign that, have either intentionally or unintentionally been allowed to fall into a state of disrepair, or any Sign which is not in a readable state;

Bylaw 15892 October 11, 2011

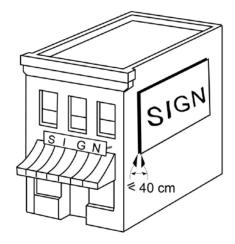
- 2. **Changeable Copy** means that portion of a Sign on which Copy can be readily changed manually through the utilization of attachable characters, or automatically through the electronic switching of lamp banks or illuminated tubes. Changeable Copy includes mechanically controlled time and temperature displays;
- 3. **Copy** means the letters, graphics or characters that make up the message on the Sign face;
- 4. **Copy Area** means the total area within one or more rectangles which enclose the entire limits of the Copy;

Bylaw 15892 October 11, 2011

- 5. **Digital Signs** means any Sign that is remotely changed on or off Site and incorporates a technology or method allowing the Sign to change Copy without having to physically or mechanically replace the Sign face or its components;
- 6. **Directional Signs** means an On-premises Sign providing direction to pedestrian or vehicular traffic that may include advertising Copy, such as business Logograms. Directional Signs include such Signs as exit and parking Signs;

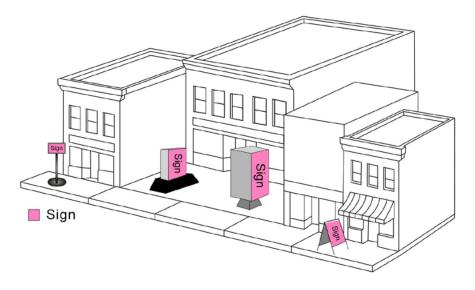
Bylaw 15414 May 25, 2010

> 7. **Fascia Signs** means any Sign painted on or attached to an exterior building wall, or any other permitted structure, on which a two dimensional representation may be placed, so that the Sign does not extend more than 40 cm out from the wall or structure nor beyond the horizontal limits of the wall. Fascia Signs may or may not be permanent. This definition includes banners or any other two dimensional medium;



Bylaw 15414 May 25, 2010

> 8. **Freestanding Signs** means any On-premises or Off-premises Sign supported independently of a building. The Sign may take the form of single or multiple icons, product or corporate symbol, may involve a three dimensional or volumetric representation, may have single or multiple faces and may or may not be permanently fixed to the ground;



- 9. **Frontage Signs** means the Site perimeter boundaries abutting a public road right-of-way other than a Lane;
- 10. **Height Signs** means the vertical distance measured from the finished ground surface directly under the Sign to the highest point of the Sign;
- 11. **Identification Signs** means a Sign which contains only the name and addresses of a building, Site, premises or occupants and the activity carried on in the building, Site or premises, but does not include any other advertising Copy;
- 12. Illuminated Signs means any Sign having lighting directed on the Sign

face or from a light source located within the Sign which is transmitted through a transparent or translucent Sign face;

- 13. Local Advertising Signs means a Sign or portion of a Sign on which the Copy refers only to products or merchandise produced, offered for sale or obtainable at the premises on which the Sign is displayed and which are related to the principal function of such premises;
- 14. **Logogram** means a readily identifiable symbolic representation used exclusively by an individual company or person to simplify product or business recognition which contains no additional advertising message;

Bylaw 15892

October 11, 2011

15. **Mechanical Signs** means a Sign or part of a Sign which revolves or has mechanically moving parts;

Bylaw 15892 October 11, 2011

- 16. **Message Duration** means the period of time Copy is fixed or displayed on a Digital Sign face. Message Duration is measured in seconds and rounded to the nearest second;
- 17. **Official Signs** means a Sign required by, or erected pursuant to, the provisions of federal, provincial or municipal legislation;

Bylaw 15892 October 11, 2011

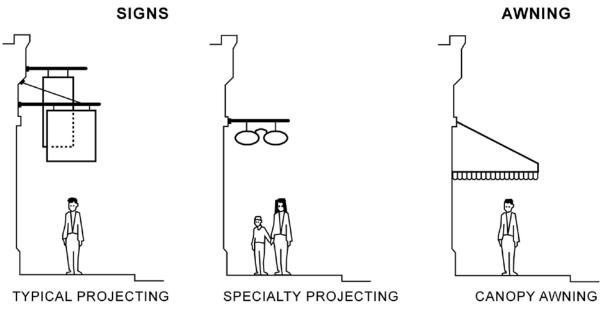
18. **Off-Premise Sign** means any Sign displaying Copy that directs attention to a business, activity, product, service or entertainment that cannot be considered as the principal products sold nor a principal business, activity, service or entertainment provided on the premises or Site where the Sign is displayed;

Bylaw 16733 July 6, 2015

19. **Permanent Signs** means any Sign that is anchored to a footing extending below Grade or affixed to, or painted on, a building or other structure in which the Copy has been painted or affixed in a durable manner. The Copy on the Sign shall relate to an activity, Use or event of indefinite time duration;

Bylaw 15414 May 25, 2010

20. **Projecting Signs** means any Sign that is supported by an exterior building wall and projects outward from the building wall by more than 40 cm. Projecting Signs may or may not be permanent. Such Signs may have either a flexible or rigid structure which extends outward from a building's exterior wall; may include icon, symbolic representations or Volumetric Signs, and includes Signs suspended below the ceiling or roof of a building canopy. Typical Signs include canopies and awnings;



Bylaw 15414 May 25, 2010

21. **Roof Signs** means any Sign erected upon, against, or above a roof, or on top of or above, the parapet of a building;

Bylaw 15892 October 11, 2011

- 22. **Seasonal** or **Holiday Decorations** means temporary ornaments and displays erected in conjunction with seasonal or holiday activities such as Christmas or Canada Day where such ornaments and displays contain no local or general advertising of specific commercial services, merchandise or entertainment;
- 23. **Signs** means any visual medium, including its structure and other component parts, illuminated or not illuminated, which is used or capable of being used, on a permanent or temporary basis, to identify or convey information, or to advertise or attract attention to a product, service, place, activity, person, institution or business. Without limiting the generality of the foregoing Signs include banners, placards, and painted messages, and Signs attached to or painted on a vehicle (or trailer) that is parked on a property and being used for advertising purposes. Signs shall not include national flags, interior window displays of merchandise, or Signs painted on or attached to a motor vehicle on a public roadway;
- 24. **Sign Area** means the entire area of the Sign on which Copy is intended to be placed. In the case of double-faced or multi-faced Sign, only half of the area of each face of the Sign used to display advertising Copy shall be used in calculating the total Sign Area;
- 25. **Sign Structure** means any structure which supports a Sign, including materials used to conceal or improve the visual appearance of the structural parts;

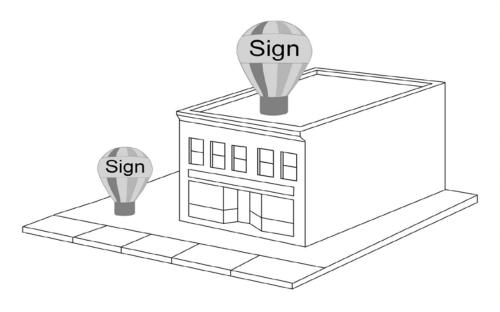
26. **Site Signs** means single or cumulative collection of properties forming a developable parcel that share accesses or traffic circulation that is not a public road right-of-way. This includes multiple occupancy business developments under a bare land condominium;

Bylaw 13117 July 8, 2002

27. **Temporary Signs** means any On-premises or Off-premises Sign that is relocatable or removeable from a Site and used for advertising of a limited duration.

Bylaw 15414 May 25, 2010

28. **Volumetric Signs** means a Sign that is a three-dimensional representation of an object for either on-premises or off-premises advertising purposes. The Sign may have a rigid frame structure or be inflatable and may or may not be permanent;



29. **Warning Signs** means an On-premises Sign providing a warning to the public, including such Signs as "no trespassing" or "private driveway" Signs; and

Bylaw 15892 October 11, 2011

- 30. **Width** means that horizontal distance measured across the face of the Sign perpendicular to the Height of the Sign;
- 31. **Window Signs** means any Sign painted on, or affixed to, the inside or outside of a window, or installed inside a window and intended to be viewed from outside the premises. Window Sign does not include merchandise on display.

Bylaw 17831 November 28, 2016

7. Use Definitions

Bylaw 14127 January 11, 2006 Bylaw 17832 November 28, 2016

7.1 General

- 1. Uses, as set out in subsections 7.2 through 7.9 inclusive, are grouped according to common functional or physical impact characteristics.
- 2. Use definitions are used to define the range of Uses, which are Permitted Uses or Discretionary Uses, within the various Zones of this Bylaw.
- 3. The following guidelines shall be applied in interpreting the Use definitions:
 - a. the typical purposes or activities, which may be listed in the definitions, are not intended to be exclusive or restrictive;
 - b. where specific purposes or activities do not conform to any Use definition or generally conform to the wording of two or more Use definitions, the Development Officer may, at their discretion, deem that the purposes or activities conform to and are included in that Use which they consider to be the most appropriate. In such a case, the Use shall be considered a Discretionary Use, whether or not the Use is listed as a Permitted Use or Discretionary Use within the applicable Zone; and
 - c. the headings such as Residential Uses or Commercial Uses do not mean that the Uses listed under these headings are permitted only in Residential or Commercial Zones of this Bylaw. Reference must be made to the lists of Permitted Uses and Discretionary Uses within each Zone.

Bylaw 17831 November 28, 2016

7.2 Residential Uses

Bylaw 17831 November 28, 2016

> 1. **Apartment Housing** means development consisting of one or more Dwellings contained within a building in which the Dwellings are arranged in any horizontal or vertical configuration, which does not conform to the definition of any other Residential Use.

Bylaw 16271 March 18, 2013 Bylaw 17831 November 28, 2016

2. **Duplex Housing** means development consisting of a building containing only two Dwellings, with one Dwelling placed over the other in whole or in part. Each Dwelling has separate and individual access, not necessarily directly to Grade. This type of development is designed and constructed as two Dwellings at the time of initial construction of the building. This Use does not include Secondary Suites or Semi-detached Housing. Bylaw 14750 December 12, 2007 Bylaw 15036 February 2, 2009 Bylaw 17247 June 22, 2015 Bylaw 17831 November 28, 2016

> 3. **Garage Suite** means an Accessory Dwelling located above a detached Garage (above Grade); or a single-storey Accessory Dwelling attached to the side or rear of, a detached Garage (at Grade). A Garage Suite is Accessory to a building in which the principal Use is Single Detached Housing. A Garage Suite has cooking facilities, food preparation, sleeping and sanitary facilities which are separate from those of the principal Dwelling located on the Site. A Garage Suite has an entrance separate from the vehicle entrance to the detached Garage, either from a common indoor landing or directly from the exterior of the structure. This Use does not include Garden Suites, Secondary Suites, Blatchford Lane Suites, or Blatchford Accessory Suites.

Bylaw 15036 February 2, 2009 Bylaw 17831 November 28, 2016

- 4. **Garden Suite** means a single-storey Accessory Dwelling, which is located in a building separate from the principal Use which is Single Detached Housing. A Garden Suite has cooking facilities, food preparation, sleeping and sanitary facilities which are separate from those of the principal Dwelling located on the Site. This Use does not include Secondary Suites or Garage Suites.
- 5. **Mobile Home** means development consisting of transportable Single Detached Housing which is suitable for permanent occupancy, designed to be transported on its own wheels, and which is, upon its arrival at the Site where it is to be located, ready for occupancy except for incidental building operations such as placement on foundation supports and connection to utilities.

Bylaw 16271 March 18, 2013 Bylaw 17247 June 22, 2015 Bylaw 17831 November 28, 2016

6. **Row Housing** means development consisting of a building containing a row of two or means development consisting of a building containing a row of three or more Dwellings joined in whole or in part at the side only with no Dwelling being placed over another in whole or in part. Individual Dwellings are separated from one another by a Party Wall. Each Dwelling has separate, individual, and direct access to Grade. This Use does not include Stacked Row Housing or Blatchford Townhousing.

- Bylaw 14750 December 12, 2007 Bylaw 15036 February 2, 2009 Bylaw 15953 November 13, 2012 Bylaw 17247 June 22, 2015 Bylaw 16733 July 6, 2015 Bylaw 17831 November 28, 2016 Bylaw 17831 November 28, 2016
 - 7. **Secondary Suite** means development consisting of a Dwelling located within, and Accessory to, a structure in which the principal Use is Single Detached Housing. A Secondary Suite has cooking facilities, food preparation, sleeping and sanitary facilities which are physically separate from those of the principal Dwelling within the structure. A Secondary Suite also has an entrance separate from the entrance to the principal Dwelling, either from a common indoor landing or directly from the side or rear of the structure. This Use includes the development or Conversion of Basement space or above Grade space to a separate Dwelling, or the addition of new floor space for a Secondary Suite to an existing Single Detached Dwelling. This Use does not include Apartment Housing, Duplex Housing, Garage Suites, Garden Suites, Semi-detached Housing, Lodging Houses, Blatchford Lane Suites, Blatchford Accessory Suites, or Blatchford Townhousing.

Bylaw 16271 March 18, 2013 Bylaw 17831 November 28, 2016

> 8. **Semi-detached Housing** Dwellings joined in whole or in part at the side or rear with no Dwelling being placed over another in whole or in part. Each Dwelling has separate, individual, and direct access to Grade. This type of development is designed and constructed as two Dwellings at the time of initial construction of the building. This Use does not include Secondary Suites or Duplexes.

Bylaw 17831 November 28, 2016

9. **Single Detached Housing** means development consisting of a building containing only one Dwelling, which is separate from any other Dwelling or building. Where a Secondary Suite is a Permitted or Discretionary Use Class in a Zone, a building which contains Single Detached Housing may also contain a Secondary Suite. This Use includes Mobile Homes which conform to Section 78 of this Bylaw.

Bylaw 17247 June 22, 2015

10. **Publicly Accessible Private Park** means development of private land specifically designed for and reserved for use by the general public for active or passive recreational Use and includes all natural and man-made Landscaping, facilities, playing fields, buildings and other structures that are consistent with the general purposes of public parkland, but owned and operated by a private organization, non-profit organization, institution, or similar body. Typical Uses include tot lots, band shells, picnic grounds,

pedestrian trails and paths, landscaped buffers, playgrounds and water features.

Bylaw 16271 March 18, 2013 Bylaw 16733 July 6, 2015Bylaw 17831 November 28, 2016

11. **Stacked Row Housing** means development consisting of a building containing three or more Dwellings arranged two deep, either vertically so that Dwellings are placed over others, or horizontally so that Dwellings are attached at the rear as well as at the side. Each Dwelling shall have separate and individual access, not necessarily directly to Grade, provided that no more than two Dwellings may share access to Grade. This Use does not include Duplex Housing, Row Housing, or Apartment Housing.

Bylaw 17831 November 28, 2016

7.3 Residential-Related Uses

- 1. **Apartment Hotels** means development consisting of Dwellings contained within a building or a part of a building having a principal common entrance, in which the Dwellings are not available for daily lease and there are cooking facilities within each Dwelling, the Dwellings are furnished including dishes and linen, and either maid service, telephone service, or desk service is provided. Apartment Hotels shall not contain Commercial Uses, unless such Uses are a Permitted or Discretionary Use in the Zone where the Apartment Hotel is located.
- 2. **Fraternity and Sorority Housing** means development consisting of a building used for social or cultural purposes, which may include Sleeping Units all provided and maintained by a national or local student society formed chiefly for social or cultural purposes.

Bylaw 15953 November 13, 2012 Bylaw 17831 November 28, 2016

> 3. **Group Home** means a building or part of a building used for Congregate Living for residents who have moderate and non-severe physical, cognitive or behavioral health issues and who require daily or frequent professional care and supervision to perform daily living tasks, improve wellness, achieve stable and harmonious tenancy, or to exit safely in case of an emergency event. This Use does not include Extended Medical Treatment Services, Detention and Correction Facilities, Fraternity and Sorority Housing, Limited Group Homes, and Lodging Houses.

Bylaw 15953 November 13, 2012 Bylaw 17831 November 28, 2016

4. **Limited Group Home** means a building used for Congregate Living with not more than six residents, excluding staff, who have moderate and non-severe physical, cognitive or behavioral health issues and who require on-site professional care and supervision to perform daily living tasks, improve

wellness, achieve stable and harmonious tenancy, or to exit safely in the event of an emergency.

A Limited Group Home is a home which:

- a. provides continuous (24 hours, seven days a week) on-site professional care and supervision by staff licensed or certified to provide such care;
- b. can reasonably expect two or fewer visits by emergency services per month; and
- c. is located in a purpose-built freestanding structure or Single Detached Housing converted for that purpose.

This Use does not include Extended Medical Treatment Services, Detention and Correction Facilities, Fraternity and Sorority Housing, Group Homes, and Lodging Houses.

Bylaw 15038 April 15, 2009 Bylaw 16224 September 10, 2012 Bylaw 17831 November 28, 2016

5. **Live Work Unit** means a unit that contains one Dwelling, in addition to dedicated floor space for the purpose of conducting work. The work component may or may not be separate and distinct from the Dwelling. This Use does not include a Minor Home Based Business or a Major Home Based Business.

Bylaw 15953 November 13, 2012 Bylaw 17831 November 28, 2016

> 6. **Lodging House** means a building or part of building, used for Congregate Living, containing Sleeping Units and four or more persons, and where there is no provision of on-site care, treatment or professional services of a physical or mental health nature. This Use does not include Extended Medical Treatment Services, Detention and Correction Facilities, Fraternity and Sorority Housing, Group Homes, and Limited Group Homes.

Bylaw 13228 December 5, 2002 Bylaw 17831 November 28, 2016

> 7. **Major Home Based Business** means development consisting of the Use of an approved Dwelling or Accessory building by a resident of that Dwelling for one or more businesses that may generate more than one business associated visit per day. The business Use must be secondary to the Residential Use of the building and shall not change the residential character of the Dwelling or Accessory building. The Dwelling may be used as a workplace by a non-resident. This Use includes Bed and Breakfast Operations but does not include General Retail Sales.

Bylaw 17831

November 28, 2016

8. **Minor Home Based Business** means development consisting of the Use of an approved Dwelling by a resident of that Dwelling for one or more

businesses that shall not require more than one business associated visit per day at the Dwelling. The business Use must be secondary to the Residential Use of the building and no aspects of the business operations shall be detectable from outside the property. The Dwelling shall not be used as a workplace for non-resident employees of the business. This Use does not include General Retail Sales.

- 9. **Residential Sales Centre** means a permanent or temporary building or structure used for a limited period of time for the purpose of marketing residential land or buildings.
- 10. **Temporary Shelter Services** means development sponsored or supervised by a public authority or non-profit agency for the purpose of providing temporary accommodation for persons requiring immediate shelter and assistance for a short period of time. Typical Uses include hostels and overnight shelters.

Bylaw 17831 November 28, 2016

7.4 Commercial Uses

1. **Aircraft Sales/Rentals** means development used for the sale, charter or rental of aircraft together with incidental maintenance services, and the sale of parts and accessories.

Bylaw 17831 November 28, 2016

2. **Animal Hospitals and Shelters** means development used for the temporary accommodation and care or impoundment of small animals within an enclosed building. This Use does not include Small Animal Breeding and Boarding Establishments.

Bylaw 17831 November 28, 2016

3. Auctioneering Establishments means development specifically intended for the auctioning of goods and equipment, including Temporary Storage of such goods and equipment. This Use does not include Flea Markets.

Bylaw 17831 November 28, 2016

> 4. **Automotive and Equipment Repair Shops** means development used for the servicing and mechanical repair of automobiles, motorcycles, snowmobiles and similar vehicles or the sale, installation or servicing of related accessories and parts. This Use includes transmission shops, muffler shops, tire shops, automotive glass shops, and upholstery shops. This Use does not include body repair and paint shops.

Bylaw 17831 November 28, 2016

> 5. Automotive and Minor Recreation Vehicle Sales/Rentals means development used for the retail sale or rental of new or used automobiles, motorcycles, snowmobiles, tent trailers, boats, travel trailers or similar light recreational vehicles or crafts, together with incidental maintenance services and sale of parts. This Use includes automobile dealerships, car

rental agencies and motorcycle dealerships. This Use does not include dealerships for the sale of trucks with a gross vehicle weight rating of 4 000 kg or greater, or the sale of motorhomes with a gross vehicle weight rating greater than 6 000 kg or a length of more than 6.7 m.

- 6. **Bars and Neighbourhood Pubs** means development where the primary purpose of the facility is the sale of alcoholic beverages to the public, for consumption within the premises or off the Site. This Use Class typically has a limited menu and minors are prohibited from patronizing the establishment during at least some portion of the hours of operation. Typical Uses include neighbourhood pubs, bars, beverage rooms, and cocktail lounges.
- 7. **Business Support Services** means development used to provide support services to businesses which are characterized by one or more of the following features: the use of mechanical equipment for printing, duplicating, binding or photographic processing; the provision of office maintenance or custodial services; the provision of office security; and the sale, rental, repair or servicing of office equipment, furniture and machines. Typical Uses include printing establishments, film processing establishments, janitorial firms and office equipment sales and repair establishments.
- 8. **Carnivals** means temporary development providing a variety of shows, games and amusement rides, for a period of less than 30 days, in which the patrons take part.

Bylaw 17831 November 28, 2016

> 9. **Casinos and Other Gaming Establishments** means development providing facilities for patrons to participate in gaming opportunities as the principal Use. Typical Uses include Bingos and Casinos. This Use does not include Major and Minor Amusement Establishments or other Use Classes where a Bingo or Casino occurs on an infrequent basis as an Accessory Use to another principal Use.

Bylaw 16224 September 10, 2012 Bylaw 17831 November 28, 2016

- 10. **Commercial Schools** means development used for training and instruction in a specific trade, skill, service or artistic endeavour. This Use does not include schools defined as Public Education Services or Private Education Services. Typical Uses include secretarial, business, hairdressing, beauty culture, dancing or music schools.
- 11. Convenience Retail Stores means development used for the retail sale of those goods required by area residents or employees on a day to day basis, from business premises which do not exceed 275 m² in gross Floor Area. Typical Uses include small food stores, drug stores, and variety stores selling confectionery, tobacco, groceries, beverages, pharmaceutical and personal care items, hardware or printed matter.

Bylaw 17831 November 28, 2016

12. **Convenience Vehicle Rentals** means development used for the rental of new or used automobiles and light trucks with a gross vehicle weight rating of 4000 kg or less. This Use includes those establishments which are not strictly office in nature, but include, as an integral part of the operation, minor vehicle servicing, storing, fuelling or car washing facilities. This Use does not include Professional, Financial and Office Support Services, Fleet Services or establishments for the rental of trailers.

Bylaw 16224 September 10, 2012

- 13. **Creation and Production Establishments** means development used for the custom creation or small-scale fabrication of goods produced in limited quantity, or for the creation, training and rehearsal of performance arts. Accessory Uses may include the retail sale of goods produced on Site. Typical uses include literary, visual, craft, design, and interdisciplinary and performance arts studios.
- 14. **Drive-in Food Services** means development used for eating and drinking which offer a limited menu produced in a manner that allows rapid customer service and include one or more of the following features: car attendant services; drive-through food pickup services; or parking primarily intended for the on-site consumption of food within a motor vehicle.
- 15. **Drive-in Motion Picture Theatres** means development specifically designed for the showing of motion pictures on an outdoor screen for viewing by patrons from within their motor vehicles.

Bylaw 17831 November 28, 2016

16. **Equipment Rentals** means development used for the rental of tools, appliances, recreation craft, office machines, furniture, light construction equipment, or similar items. This Use does not include the rental of motor vehicles or industrial equipment.

Bylaw 16224 September 10, 2012 Bylaw 17831 November 28, 2016

> 17. **Flea Market** means development used for the sale of new or used goods by multiple vendors renting tables or space either in an enclosed building or outdoors. Vendors may vary from day to day, although the general layout of space to be rented remains the same. The goods sold are generally household items, tools, electronic equipment, food products or concessions, plants, clothing and furniture. Common examples include: flea markets and farmers markets. This Use does not include Secondhand Stores or Pawn Stores.

Bylaw 17831 November 28, 2016

18. **Fleet Services** means development using a fleet of vehicles for the delivery of people, goods or services, where such vehicles are not available for sale or long term lease. This Use includes ambulance services, taxi services, bus lines, messenger and courier services. This Use does not

include moving or cartage firms involving trucks with a gross vehicle weight of more than 3 000 kg.

19. **Funeral, Cremation and Interment Services** means development used for the preparation of the dead for burial, the purification and reduction of the human body by heat and the keeping of bodies other than in a cemetery and the holding of associated services. Typical Uses include Funeral Homes, Crematoriums, Mausoleums, Cinerariums and Columbariums.

Bylaw 17831 November 28, 2016

20. **Gas Bars** means development used for the retail sale of gasoline, other petroleum products, and incidental auto accessories. This Use does not include Minor and Major Service Stations.

Bylaw 17831 November 28, 2016

21. **General Contractor Services** means development used for the provision of building construction, landscaping, concrete, electrical, excavation, drilling, heating, plumbing, paving, road construction, sewer or similar services of a construction nature which require on-site storage space for materials, construction equipment or vehicles normally associated with the contractor service. Any sales, display, office or technical support service areas shall be Accessory to the principal General Contractor Services Use only. This Use does not include Professional, Financial and Office Support Services.

Bylaw 16224 September 10, 2012 Bylaw 17403 October 19, 2015 Effective Date: February 1, 2016 Bylaw 17831 November 28, 2016

> 22. **General Retail Stores** means development used for the retail or consignment sale of new goods or merchandise within an enclosed building, not including the sale of gasoline, heavy agricultural and industrial equipment, alcoholic beverages, or goods sold wholesale. Accessory Uses may include the assembly or repair of products sold on Site, or minor public services such as postal services or pharmacies. This Use does not include Aircraft Sales/Rentals, Automotive and Minor Recreation Vehicle Sales/Rentals, Flea Market, Gas Bars, Greenhouses, Plant Nurseries and Garden Centres, Pawn Stores, Major Alcohol Sales, Minor Alcohol Sales, Major Service Stations, Minor Service Stations, Secondhand Stores, and Warehouse Sales.

Bylaw 17403 October 19, 2015 Effective Date: February 1, 2016

- 23. Greenhouses, Plant Nurseries and Garden Centres means development used for propagation, storage and sale of plants, and for the sale of products used for landscaping purposes.
- 24. **Health Services** means development used for the provision of physical and mental Health Services on an out-patient basis. Services may be of a

preventive, diagnostic, treatment, therapeutic, rehabilitative, or counseling nature. Typical Uses include medical and dental offices, health clinics and counseling services.

25. **Hotels** means development used for the provision of rooms or suites for temporary sleeping accommodation where the rooms have access from a common interior corridor and are not equipped with individual kitchen facilities. Hotels may include Accessory food and beverage facilities, meeting rooms, and Personal Services Shops.

Bylaw 17831 November 28, 2016

- 26. **Household Repair Services** means development used for the provision of repair services to goods, equipment and appliances normally found within the home. This Use Class includes radio, television and appliance repair shops, furniture refinishing and upholstery shops. This Use does not include Personal Service Shops.
- 27. Limited Contractor Services means development used for the provision of electrical, plumbing, heating, painting and similar contractor services primarily to individual households and the Accessory sale of goods normally associated with the contractor services where all materials are kept within an enclosed building, and there are no Accessory manufacturing activities or fleet storage of more than four vehicles.

Bylaw 14547 April 17, 2007 Bylaw 15520 October 29, 2012 Bylaw 17831 November 28, 2016

28. **Major Alcohol Sales**, means development used for the retail sales of any and all types of alcoholic beverages to the public where the Floor Area for the individual business premises is greater than 275 m2. This Use may include retail sales of related products such as soft drinks and snack foods.

Bylaw 17831 November 28, 2016

- 29. **Major Amusement Establishments** means development providing facilities within any building, room or area having three or more table games or electronic games played by patrons for entertainment. This Use does not include Carnivals, Circuses, Indoor Participant Recreation Services, Adult Mini-Theatres, or Casinos and Other Gaming Establishments.
- 30. **Major Service Stations** means development used for the servicing, washing, and repairing of vehicles; and the sale of gasoline, other petroleum products, and a limited range of vehicle parts and accessories. Major Service Stations may include typical Uses including truck stops and highway service stations.

Bylaw 16224

September 10, 2012

31. **Media Studios** means development used for the creation, rehearsal, or production of audio or visual materials that are broadcasted or otherwise

communicated through technological means to an off-Site consumer. Typical Uses include internet content providers and radio, television, and motion picture studios.

Bylaw 14547 April 17, 2007 Bylaw 15520 October 29, 2012 Bylaw 17831 November 28, 2016

32. **Minor Alcohol Sales**, means development used for the retail sale of any and all types of alcoholic beverages to the public. This Use may include retail sales of related products such as soft drinks and snack foods. The maximum Floor Area for this Use shall be no more than 275 m2 per individual business premises.

Bylaw 17831 November 28, 2016

- 33. **Minor Amusement Establishments** means development providing facilities within any building, room or area having two or less table games or electronic games played by patrons for entertainment. This Use does not include Carnivals, Circuses, Indoor Participant Recreation Services, Adult Mini-Theatres, or Casinos and Other Gaming Establishments.
- 34. **Minor Service Stations** means development used for the routine washing, servicing and repair of vehicles within a building containing not more than three service bays; and for the sale of gasoline, petroleum products, and a limited range of automotive parts and accessories.
- 35. **Mobile Catering Food Services** means development using a fleet of three or more vehicles for the delivery and sale of food to the public.
- 36. **Motels** means development used for the provision of rooms or suites for temporary lodging or light housekeeping, where each room or suite has its own exterior access. Motels may include Accessory food and beverage facilities and Personal Service Shops.
- 37. **Nightclubs** means development where the primary purpose of the facility is the sale of alcoholic beverages to the public, for consumption within the premises or off the Site, in a facility where entertainment facilities take up more than 10% of the Floor Area. This Use typically has a limited menu from a partially equipped kitchen/preparation area and prohibits minors from lawfully utilizing the facility. Typical Uses include dance clubs, cabarets, nightclubs, lounges, neighbourhood pubs and bars, beverage rooms, and cocktail lounges.

Bylaw 17831 November 28, 2016

38. **Outdoor Amusement Establishments** means permanent development providing facilities for entertainment and amusement activities which primarily take place out-of-doors, where patrons are primarily participants. This Use does not include Drive-in Motion Picture Theatres, Carnivals or Circuses. Typical Uses include amusement parks, go-cart tracks and miniature golf establishments.

Bylaw 16733 July 6, 2015 Bylaw 17831 November 28, 2016

39. **Non-accessory Parking** means development providing vehicular parking which is not primarily intended for the Use of residents, employees or clients of a particular development. Typical Uses include surface parking lots and parking structures located above or below Grade.

Bylaw 16224 September 10, 2012 Bylaw 17831 November 28, 2016

40. **Pawn Stores** means development used to provide secured loans in exchange for goods offered as collateral, including the sale of such goods. This Use may also include the minor repair of goods sold on-Site. Typical Uses include the resale of clothing, jewelry, stereos, household goods and musical instruments in pawn. This Use does not include the sale of used vehicles, recreation craft or construction and industrial equipment, and does not include Flea Markets or Secondhand Stores.

Bylaw 17831 November 28, 2016

- 41. **Personal Service Shops** means development used for the provision of personal services to an individual which are related to the care and appearance of the body, or the cleaning and repair of personal effects. This Use includes barbershops, hairdressers, beauty salons, tailors, dressmakers, shoe repair shops, and dry cleaning establishments and laundromats. This Use does not include Health Services.
- 42. **Professional, Financial and Office Support Services** means development primarily used for the provision of professional, management, administrative, consulting, and financial services, but does not include Health Services or Government Services. Typical Uses include: the offices of lawyers, accountants, engineers, and architects; offices for real estate and insurance firms; clerical, secretarial, employment, telephone answering, and similar office support services; and banks, credit unions, loan offices and similar financial Uses.

Bylaw 14757 March 10, 2008 Bylaw 17831 November 28, 2016

43. **Rapid Drive-through Vehicle Services** means development providing rapid cleaning, lubrication, maintenance or repair services to motor vehicles, where the customer typically remains within their vehicle or waits on the premises. Typical Uses include automatic or coin operated car washes (including self-service car wash), rapid lubrication shops, or specialty repair establishments. This Use does not include automated teller machines.

Bylaw 17831 November 28, 2016

44. **Recycling Depots** means development used for the buying and temporary storage of bottles, cans, newspapers and similar Household goods for reuse where all storage is contained within an enclosed building. Such

establishments shall not have more than four vehicles for the pick-up and delivery of goods. This Use does not include Recycled Materials Drop-off Centres.

Bylaw 17831 November 28, 2016

45. **Restaurants** mean development where the primary purpose of the facility is the sale of prepared foods and beverages to the public, for consumption within the premises or off the Site. Minors are never prohibited from any portion of the establishment at any time during the hours of operation. This Use typically has a varied menu, with a fully equipped kitchen and preparation area, and includes fast food and family restaurants.

Bylaw 16224 September 10, 2012 Bylaw 17831 November 28, 2016

46. **Secondhand Stores** means development used for the retail or consignment sale of secondhand personal or household goods, including the minor repair of goods sold on-Site. Typical Uses include clothing, jewelry, book and antique stores. This Use does not include the sale of used vehicles, recreation craft or construction and industrial equipment, and does not include Flea Markets or Pawn Stores.

Bylaw 17831 November 28, 2016

47. **Specialty Food Services** means development where limited types of prepared foods and beverages, excluding alcoholic beverages, are offered for sale to the public, for consumption within the premises or off the Site. This Use typically relies primarily on walk-in clientele, and includes coffee, donut, bagel or sandwich shops, ice cream parlours, and dessert shops.

Bylaw 17831 November 28, 2016

48. **Train Station** means a development using a building, structure or land for the loading and unloading of passengers, and passenger related items, onto and off of trains. This Use does not include Minor Impact Utility Services.

Bylaw 17831 November 28, 2016

49. **Truck and Mobile Home Sales/Rentals** means development used for the sale or rental of new or used trucks, motorhomes, Mobile Homes, and automobiles together with incidental maintenance services and the sale of parts and accessories. Typical Uses include truck dealerships, recreation vehicle sales and Mobile Home dealerships.

Bylaw 17831 November 28, 2016

> 50. Veterinary Services means development used for the care and treatment of small animals where the veterinary services primarily involve out-patient care and minor medical procedures involving hospitalization for fewer than four days. All animals shall be kept within an enclosed building. This Use includes pet clinics, small animal veterinary clinics and veterinary offices. This Use does not include Animal Hospitals and Shelters.

Bylaw 17831 November 28, 2016

51. Warehouse Sales means development used for the wholesale or retail sale of a limited range of bulky goods from within an enclosed building where the size and nature of the principal goods being sold typically require large floor areas for direct display to the purchaser or consumer. This Use includes developments where principal goods being sold are such bulky items as furniture, carpet, major appliances and building materials. This Use does not include Flea Markets or developments used for the retail sale of food or a broad range of goods for personal or household use.

Bylaw 17831 November 28, 2016

7.5 Industrial Uses

1. Adult Mini-Theatre means an establishment or any part thereof, where, for any form of consideration, live entertainment, motion pictures, video tapes, video discs, slides or similar electronic or photographic reproductions, the main feature of which is the nudity or partial nudity of any person, are shown as a principal Use, or are shown as an Accessory Use to some other business activity which is conducted on the premises, and where individual viewing areas or booths have a seating capacity of 10 persons or less.

Bylaw 16224 September 10, 2012

- 2. **General Industrial Uses** means development used principally for one or more of the following activities:
 - a. the processing of raw materials;
 - b. the making, manufacturing or assembling of semi-finished or finished goods, products or equipment;
 - c. the cleaning, servicing, repairing or testing of materials, goods and equipment normally associated with industrial or commercial businesses or cleaning, servicing and repair operations to goods and equipment associated with personal or household use, where such operations have impacts that would make them incompatible in Non-industrial Zones;

Bylaw 13228 December 5, 2002

d. the storage or transshipping of materials, goods and equipment;

Bylaw 17831 November 28, 2016

- e. the distribution and sale of materials, goods and equipment to institutions or industrial and commercial businesses for their direct use or to General Retail Stores or other sales Uses defined in this Bylaw for resale to individual customers; or
- f. the training of personnel in general industrial operations.

Bylaw 17831 November 28, 2016

> This Use includes vehicle body repair and paint shops. This Use does not include Major Impact Utility Services and Minor Impact Utility Services or the preparation of food and beverages for direct sale to the public.

- 3. **Land Treatment** means the distribution, placement and aeration of soils containing hydrocarbons for the purpose of reducing hydrocarbon concentrations in soils containing refined petroleum products that are used or could be used as fuel or lubricants. Soils containing benzene, toluene, ethyl benzene or xylene, or any combination of them as the sole contaminant, are excluded.
- 4. **Special Industrial Uses** means development used principally for one or more of the following activities:
 - a. the manufacture or assembly of products using innovative or advanced technology where substantial value is created or added to the product through the process of its manufacture or assembly; or
 - b. research and development Uses in which innovative or advanced technologies are employed.

Bylaw 17831 November 28, 2016

> Any indoor display, office, technical, administrative or employee support areas; or the storage, transshipment, distribution or sale of product shall be Accessory to the Special Industrial Use activities identified above. This Use includes the manufacture or assembly of electronic or other high technology components and products. This Use does not include Uses which process raw materials or petrochemical materials.

5. **Temporary Storage** means development used exclusively for temporary outdoor storage of goods and materials where such storage of goods and materials does not involve the erection of permanent structures or the material alteration of the existing state of the land. Typical Uses include pipe yards, or vehicle or heavy equipment storage compounds.

Bylaw 17831 November 28, 2016

6. Vehicle and Equipment Sales/Rentals, means development used for the sale or rental of heavy vehicles, machinery or mechanical equipment typically used in building, roadway, pipeline, oilfield and mining construction, manufacturing, assembling and processing operations and agricultural production. This Use does not include Truck and Mobile Home Sales/ Rentals.

Bylaw 17403 October 19, 2015 Effective Date: February 1, 2016 Bylaw 17901 March 6, 2017

7. **Urban Indoor Farms** means the cultivation and harvesting of plant and/or animal products primarily within enclosed buildings for the primary purpose of wholesale or retail sales. Accessory activities may include on-Site sales,

composting of plants grown on-Site, outdoor storage, and food packaging and processing. Typical activities include vertical farms, hydroponic systems and aquaponic systems. This Use does not include Livestock Operations, Rural Farms, Recreational Acreage Farms, Urban Outdoor Farms, Urban Gardens or the cultivation or growth of cannabis.

Bylaw 17831 November 28, 2016

7.6 Agricultural and Natural Resource Development Uses

Bylaw 17403 October 19, 2015 Effective Date: February 1, 2016 Bylaw 17901 March 6, 2017

> 1. **Rural Farms** means development for the primary production of farm products such as: dairy products; poultry products; cattle, hogs, sheep and other animals; wheat or other grains; and vegetables or other field crops in rural and peri-urban areas. This Use does not include Livestock Operations, Recreational Acreage Farms, Urban Gardens, Urban Indoor Farms or Urban Outdoor Farms.

Bylaw 17901 March 6, 2017

> 2. **Livestock Operations** means development with an Animal Unit concentration of greater than 43 Animal Units per hectare for a duration of 90 consecutive days or more. This Use does not include Rural Farms, Recreational Acreage Farms, Urban Indoor Farms, Urban Outdoor Farms or Urban Gardens.

Bylaw 17831 November 28, 2016

3. **Natural Resource Development** means development for the on-site removal, extraction, and primary processing of raw materials found on or under the Site, or accessible from the Site. Typical Uses in this Use include gravel pits, sandpits, clay pits, oil and gas wells, coal mining, and stripping of topsoil. This Use does not include the processing of raw materials transported to the Site.

Bylaw 17831 November 28, 2016 Bylaw 17901 March 6, 2017

- 4. **Recreational Acreage Farms** means development for small-scale, noncommercial agricultural pursuits Accessory to Residential or Residential Related Uses in rural residential areas. This Use shall be developed so that it does not unduly interfere with the general enjoyment of adjacent property. Animals shall be kept for the use or enjoyment of the householder only. This Use does not include Livestock Operations, Rural Farms, Urban Indoor Farms, Urban Outdoor Farms or Urban Gardens.
- 5. **Small Animal Breeding and Boarding Establishments** means development used for the breeding, boarding or training of small animals normally considered as household pets. Typical Uses are kennels and pet boarding establishments.

Bylaw 17901 March 6, 2017

6. **Urban Outdoor Farms** means the cultivation and harvesting of plant and/or animal products in urban areas, primarily as an interim Use on idle or under-used land for the primary purpose of wholesale or retail sales. Cultivation and harvesting may occur within unenclosed structures primarily lit by natural light and used for the extension of the growing season, such as coldframes and hoophouses. Accessory structures may include Hen Enclosures or those used for the operation of the Site. Accessory activities may include on-Site sales, composting of plants grown on-Site, or outdoor storage. This Use does not include Livestock Operations, Rural Farms, Recreational Acreage Farms, Urban Indoor Farms or Urban Gardens.

Bylaw 17831 November 28, 2016

7.7 Basic Service Uses

1. **Cemeteries** means development of a parcel of land primarily as landscaped open space for the entombment of the deceased, and may include the following Accessory developments: crematories, cinerariums, columbariums, and mausoleums. Typical Uses in this class include memorial parks, burial grounds and gardens of remembrance.

Bylaw 17831 November 28, 2016

2. **Detention and Correction Services** means development for the purpose of holding or confining, and treating or rehabilitating persons. Typical Uses include prisons, mental institutions, jails, remand centres, asylums and correction centres.

Bylaw 13117 July 8, 2002 Bylaw 14934 June 16, 2008 Bylaw 16945 September 22, 2014

3. **Essential Utility Services** means development which is part of the infrastructure of a principal utility, pumping stations, electrical power transformers, underground water reservoirs, regulating stations, wells, and wetlands or dry ponds used for both storm water management and recreation or park purposes.

Bylaw 15998 August 27, 2012

4. **Extended Medical Treatment Services** means development providing room, board, and surgical or other medical treatment for the sick, injured or infirm including out-patient services and Accessory staff residences. Typical Uses include hospitals, sanitariums, convalescent homes, isolation facilities, psychiatric hospitals, auxiliary hospitals, and detoxification centres.

Bylaw 17831 November 28, 2016

5. **Government Services** means development providing municipal, provincial or federal Government Services directly to the public. This Use does not include Protective and Emergency Services, Detention and Correction

Services, Minor or Major Impact Utility Services, and Public Education Services. Typical Uses include taxation offices, courthouses, postal distribution offices, manpower and employment offices, social service offices and airport terminals.

Bylaw 16945 September 22, 2014

6. **Major Impact Utility Services** means development for public utility infrastructure purposes which are likely to have a major impact on the environment or adjacent Uses by virtue of their potential emissions or effects, or their appearance. Typical Uses include sanitary land fill Sites, sewage treatment plants, sewage lagoons, sludge disposal beds, garbage transfer and compacting stations, power generating stations, cooling plants, district heating plants, incinerators and waste recycling plants.

Bylaw 12961 February 4, 2002 Bylaw 14934 June 16, 2008 Bylaw 16945 September 22, 2014

- 7. **Minor Impact Utility Services** means development for public utility infrastructure purposes which is likely to have some impact on the environment or adjacent land Uses by virtue of its appearance, noise, size, Traffic Generation or operational characteristics. Typical Uses include vehicle, equipment and material storage yards for utilities and services; telephone exchanges; wire centres; switching centres; snow dumping sites; Transit Centres; transit depots and transfer facilities; water towers; hydrospheres; water treatment plants; power terminals and distributing substations; communication towers and gate stations for natural gas distribution.
- 8. **Protective and Emergency Services** means development which is required for the public protection of persons and property from injury, harm or damage together with the incidental storage of equipment and vehicles, which is necessary for the local distribution of utility services. Typical Uses include police stations, fire stations and ancillary training facilities.

Bylaw 17727 August 22, 2016 Bylaw 17831 November 28, 2016

9. **Recycled Materials Drop-off Centre** means a municipally operated development used for the collection and temporary storage of recyclable materials. Recyclable materials includes, but is not limited to, cardboard, plastics, paper, metal and similar household goods. Recyclable material left at the Drop-off Centre shall be periodically removed and taken to larger, permanent recycling operations for final recycling. These Drop-off Centres are intended to operate out of doors within a Fenced compound. This Use does not include Recycling Depots.

Bylaw 17831 November 28, 2016

7.8 Community, Educational, Recreational and Cultural Service Uses

Bylaw 16224 September 10, 2012

1. **Community Recreation Services** means development used for recreational, social, arts, or multi-purpose Use in a building without fixed seats and an occupancy capacity of fewer than 500 persons, primarily intended for local community purposes. Typical Uses include community halls, community centres, and community league buildings operated by a local residents' organization.

Bylaw 15735 June 20, 2011 Bylaw 17643 May 25, 2016 Bylaw 17831 November 28, 2016

> 2. **Child Care Services** means a development intended to provide care, educational activities and supervision for groups of seven or more children under 13 years of age during the day or evening, but does not generally include overnight accommodation. This Use typically includes daycare centres; out-of-school care centres; preschools; and dayhomes/group family care providing child care to seven or more children within the care provider's residence.

Bylaw 17831 November 28, 2016

- 3. **Exhibition and Convention Facilities** means a development which is owned and managed by a public authority or non-profit agency and provides permanent facilities for meetings, seminars and conventions; product and trade fairs; circuses; and other exhibitions. Typical Uses include exhibition grounds and convention centres.
- 4. **Indoor Participant Recreation Services** means development providing facilities within an enclosed building for sports and active recreation where patrons are predominantly participants and any spectators are incidental and attend on a non-recurring basis. Typical Uses include athletic clubs; health and fitness clubs; curling, roller skating and hockey rinks; swimming pools; rifle and pistol ranges, bowling alleys and racquet clubs.

Bylaw 14679 August 28, 2007 Bylaw 17831 November 28, 2016

> 5. **Natural Areas** means areas identified for the conservation, preservation and/or restoration of natural features, biodiversity, and ecological processes. Typical Uses in this Use include the preservation of natural landscapes, features and ecological processes associated with forests, woodlands, grasslands, wetlands, and other water bodies, rare species habitats, and landscape buffers and linkages with appropriate passive and appreciative recreation activities permitted such as hiking, walking, bird watching, and picnicking. This Use does not include programmable or ornamental parks.

Bylaw 17831 November 28, 2016

6. **Natural Science Exhibits** means development for the preservation, confinement, exhibition or viewing of plants, animals and other objects in nature. Typical Uses include zoos, botanical gardens, arboreta, planetarium, aviaries and aquaria.

Bylaw 17831 November 28, 2016

- 7. **Outdoor Participant Recreation Services** means development providing facilities which are available to the public at large for sports and active recreation conducted outdoors. This Use does not include Community Recreation Services, Spectator Sports Establishments and Outdoor Amusement Establishments. Typical Uses include golf courses, driving ranges, ski hills, ski jumps, sports fields, outdoor tennis courts, unenclosed ice surfaces or rinks, athletic fields, boating facilities, outdoor swimming pools, bowling greens, riding stables and fitness trails.
- 8. **Private Clubs** means development used for the meeting, social or recreational activities of members of a non-profit philanthropic, social service, athletic, business or fraternal organization, without on-site residences. Private Clubs may include rooms for eating, drinking and assembly.

Bylaw 17831 November 28, 2016

9. **Private Education Services** means development for instruction and education which is not maintained at public expense and which may or may not offer courses of study equivalent to those offered in a public school or private instruction as a Home Based Business. This Use includes dormitory and Accessory buildings. This Use does not include Commercial Schools.

Bylaw 17247 June 22, 2015

10. **Publicly Accessible Private Park** means development of private land specifically designed for an reserved for use by general public for active or passive recreational Use and includes all natural and man-made Landscaping, facilities, playing fields, buildings and other structures that are consistent with the general purposes of public parkland, but owned and operated by a private organization, non-profit organization, institution, or similar body. Typical Uses include tot lots, band shells, picnic grounds, pedestrian trails and paths, landscaped buffers, playgrounds and water features.

Bylaw 17831 November 28, 2016

11. **Public Education Services** means development which is publicly supported or subsidized involving public assembly for educational, training or instruction purposes, and includes the administration offices required for the provision of such services on the same Site. This Use includes public and separate schools, community colleges, universities, and technical and vocational schools, and their administrative offices. This Use does not include Private Education Services and Commercial Schools.

Bylaw 16224 September 10, 2012

- 12. **Public Libraries and Cultural Exhibits** means development for the collection of literary, artistic, musical and similar reference materials in the form of books, manuscripts, recordings and films for public use; or a development for the collection, preservation and public exhibition of works or objects of historical, scientific or artistic value. Typical Uses include libraries, museums and public, not-for-profit art galleries
- 13. **Public Park** means development of public land specifically designed or reserved for the general public for active or passive recreational Use and includes all natural and man-made Landscaping, facilities, playing fields, buildings and other structures that are consistent with the general purposes of public parkland, whether or not such recreational facilities are publicly operated or operated by other organizations pursuant to arrangements with the public authority owning the park. Typical Uses include tot lots, band shells, picnic grounds, pedestrian trails and paths, landscaped buffers, playgrounds and water features.

Bylaw 17831

November 28, 2016

14. Religious Assembly means development used for worship and related religious, philanthropic or social activities and includes Accessory rectories, manses, meeting rooms, food preparation and service facilities, classrooms, dormitories and other buildings. Typical Uses include churches, chapels, mosques, temples, synagogues, parish halls, convents and monasteries. This Use does not include Private Education Services, Public Education Services, and Commercial Schools, even as Accessory Uses.

Bylaw 17831 November 28, 2016

15. **Spectator Entertainment Establishments** means development providing facilities within an enclosed building specifically intended for live theatrical, musical or dance performances; or the showing of motion pictures. This Use does not include entertainment developments associated with Bars and Neighbourhood Pubs and Nightclubs and does not include Adult Mini-Theatres. Typical Uses include auditoria, cinemas, theatres and concert halls.

Bylaw 17831

November 28, 2016

16. **Spectator Sports Establishments** means development providing facilities intended for sports and athletic events which are held primarily for public entertainment, where patrons attend on a recurring basis. This Use does not include Indoor Participant Recreation Services or Outdoor Participant Recreation Services. Typical Uses include coliseums, stadia, arenas, animal racing tracks and vehicle racing tracks.

Bylaw 17831 November 28, 2016

> 17. **Tourist Campsites** means development of land which has been planned and improved for the seasonal short term use of holiday trailers, motor homes, tents, campers and similar Recreational Vehicles, and is not used as year round storage, or accommodation for Residential Use. Typical Uses

include tourist trailer parks, campsites and tenting grounds.

Bylaw 17403 October 19, 2015 Effective Date: February 1, 2016 Bylaw 17901 March 6, 2017

> 18. **Urban Gardens** means the cultivation and harvesting of plant and/or animal products in urban areas for the primary purpose of beautification, education, recreation, or social or community programming. Accessory buildings or structures may include Hen Enclosures, or those used for the operation of the Site and the extension of the growing season, such as coldframes, hoophouses and greenhouses. On-Site sales and processing of plants or animal products are prohibited. Accessory activities may include outdoor storage or composting of plants grown on-Site. Typical activities include community gardens. This Use does not include Livestock Operations, Rural Farms, Recreational Acreage Farms, Urban Indoor Farm or Urban Outdoor Farms.

Bylaw 17831 November 28, 2016

7.9 Sign Uses

Bylaw 13117 July 8, 2002

1. **Fascia Off-premises Signs** means any Sign painted on or attached to an exterior building wall, or any other permitted structure, on which a two dimensional representation may be placed. The Copy on such a Sign directs attention to a business, activity, product, service or entertainment that cannot be considered as the principal products sold nor a principal business, activity, entertainment or service provided on the premises or Site where the Sign is displayed.

Bylaw 13117 July 8, 2002

2. **Fascia On-premises Signs** means any Sign painted on or attached to an exterior building wall, or any other permitted structure, on which a two dimensional representation may be placed. The Copy on such a Sign identifies or advertises a business, activity, service or product located on the premises or Site where the Sign is displayed.

Bylaw 13117 July 8, 2002

> 3. **Freestanding Off-premises Signs** means any Sign supported independent of a building, displaying Copy that directs attention to a business, activity, product, service or entertainment that cannot be considered as the principal products sold nor a principal business, activity, entertainment or service provided on the premises or Site where the Sign is displayed.

Bylaw 13117 July 8, 2002

> 4. **Freestanding On-premises Signs** means any Sign supported independent of a building, displaying Copy that identifies or advertises a business, activity, service or product located on the premises or Site

where the Sign is displayed.

Bylaw 15892 October 11, 2011

> 5. **Major Digital Signs** means any Sign that is remotely changed on or off Site and has a varying Message Duration that may be less than 6 seconds. Major Digital Signs incorporate a technology or method allowing the Sign to change Copy without having to physically or mechanically replace the Sign face or its components. Major Digital Signs include moving effects, message transition effects, and video images;

Bylaw 15892 October 11, 2011

6. **Minor Digital Off-premises Signs** means any Sign that is remotely changed on or off Site and has a Message Duration greater than or equal to 6 seconds. Minor Digital Off-premises Signs incorporate a technology or method allowing the Sign to change Copy without having to physically or mechanically replace the Sign face or its components. The Copy on such Sign directs attention to a business, activity, product, service or entertainment that cannot be considered as the principal products sold nor a principal business, activity, entertainment or service provided on the premises or Site where the Sign is displayed;

Bylaw 15892 October 11, 2011

7. **Minor Digital On-premises Off-premises Signs** means any Sign that is remotely changed on or off Site and has a Message Duration greater than or equal to 6 seconds. Minor Digital On-premises Off-premises Signs incorporate a technology or method allowing the Sign to change Copy without having to physically or mechanically replace the Sign face or its components. The Copy on such Sign may include Copy from Minor Digital On-premises Signs;

Bylaw 15892 October 11, 2011

8. **Minor Digital On-premises Signs** means any Sign that is remotely changed on or off Site and has a Message Duration greater than or equal to 6 seconds. Minor Digital On-premises Signs incorporate a technology or method allowing the Sign to change Copy without having to physically or mechanically replace the Sign face or its components. The Copy on such Sign identifies or advertises a business, activity, service or product located on the premises or Site where the Sign is displayed;

Bylaw 13117 July 8, 2002

9. **Projecting Off-premises Signs** means any Sign that is supported by an exterior building wall and projects outward from the building wall. The Copy on such a Sign directs attention to a business, activity, product, service or entertainment that cannot be considered as the principal products sold nor a principal business, activity, entertainment or service provided on the premises or Site where the Sign is displayed.

Bylaw 13117 July 8, 2002

10. **Projecting On-premises Signs** means any Sign that is supported by an

exterior building wall and projects outward from the building wall. The Copy on such a Sign identifies or advertising a business, activity, service or product located on the premises or Site where the Sign is displayed.

Bylaw 13117 July 8, 2002

11. **Roof Off-premises Signs** means any Sign erected upon, against, or above a roof, or on top of or above, the parapet of a building displaying Copy that directs attention to a business, activity, product, service or entertainment that cannot be considered as the principal products sold nor a principal business, activity, entertainment or service provided on the premises or Site where the Sign is displayed.

Bylaw 13117 July 8, 2002

12. **Roof On-premises Signs** means any Sign erected upon, against, or above a roof, or on top of or above, the parapet of a building displaying Copy that identifies or advertises a business, activity, service or product located on the premises or Site where the Sign is displayed.

Bylaw 13117 July 8, 2002

13. **Temporary Off-premises Signs** means any Sign that is relocatable or removable from a Site and used for advertising of a limited duration. The Copy on such a sign directs attention to a business, activity, product, service or entertainment that cannot be considered as the principal products sold nor a principal business, activity, entertainment or service provided on the premises or Site where the Sign is displayed.

Bylaw 13117 July 8, 2002

14. **Temporary On-premises Signs** means any Sign that is relocatable or removable from a Site and used for advertising of a limited duration. The Copy on such a sign identifies or advertises a business, activity, product, service or entertainment located on the premises or Site where the Sign is displayed.

Administrative Clauses

11. Authority and Responsibility of the Development Officer

Bylaw 17831 November 28, 2016

11.1 Duties with Respect to Development Applications

1. The Development Officer shall receive all applications for development and:

- a. shall ensure that a Register of Applications is maintained, and is made available to any interested person during normal office hours;
- b. shall review each Development Application to ascertain whether it is complete in accordance with the information requirements of this Bylaw, and shall, if the application complies with such requirements, enter the application in the Register of Applications in accordance with the provisions of Section 11.5 of this Bylaw;
- c. shall review each Development Application to ascertain its appropriate development class, and may require the applicant to apply for a Permit for a different class;

Bylaw 17422 November 16, 2015 Effective Date: December 1, 2015

- d. shall approve, without conditions, or with such conditions as required to ensure compliance, an application for development of a Permitted Use provided the development complies with the regulations of this Bylaw, or shall refuse an application for development of a Permitted Use if the development does not comply with the regulations of this Bylaw, unless the Development Officer uses discretion pursuant to Sections 11.2 and 11.3 of this Bylaw;
- e. may relax a regulation in a Zone or other Section of this Bylaw in accordance with the regulations contained in that Zone or Section, or may relax regulations in accordance with Sections 11.2 and 11.3, and in such case, the development applied for shall be a Discretionary Development;
- f. may refuse or approve, with or without conditions, with or without changes in the design of the development, or with or without the imposition of regulations more restrictive than those required by the specific Zone or General Development Regulations of this Bylaw, an application for development of a Discretionary Use, having regard to the regulations of this Bylaw and the provisions of any applicable Statutory Plan;
- g. may refuse, or approve, with or without conditions, an application for a development in a Direct Control Provision, in accordance with the requirements of the zoning; and

Bylaw 17422 November 16, 2015 Effective Date: December 1, 2015

h. shall give notice of their decision on applications for development as follows:

- i. where an application has been approved, public notification shall be given in accordance with Section 20 of this Bylaw and notice to the applicant shall be given in writing by ordinary mail;
- ii. where an application has been refused, notice in writing shall be given to the applicant, by ordinary mail, and such notice shall state the reason for refusal; and
- iii. shall in the case of a Development Permit for a Temporary Sign specify the length of time that Permit remains in effect in accordance with the time limitations for such Signs set out in the Sign Section of this Bylaw.

Bylaw 16749 March 24, 2014 Bylaw 17422 November 16, 2015 Effective Date: December 1, 2015

- i. when the Development Officer requires information pursuant to Section 14 the Development Officer shall, pursuant to the information received, and to their satisfaction:
 - i. impose any conditions, whether for a Permitted or a Discretionary Use, that are necessary to ensure that the Site is suitable for the full range of Uses contemplated in the Development Permit application; or
 - ii. refuse a Development Permit, whether for a Permitted or Discretionary Use, if the Development Officer determines that the Site is not suitable for the full range of Uses contemplated in the Development Permit application.

Bylaw 13117 July 8, 2002 Bylaw 17831 November 28, 2016

11.2 Variance to Regulations

- 1. The Development Officer shall receive all Development Permit Applications, and:
 - a. shall ensure that a register of applications is maintained, and is made available to any interested person during normal office hours;
 - shall review each Development Permit Application to ascertain whether it is complete in accordance with the information requirements of this Bylaw, and shall, if the application complies with such requirements, enter the application in the register of applications;
 - c. shall, if requested by the applicant, confirm in writing that the application has been received;
 - d. shall review each Development Permit Application to ascertain its appropriate Use, and may require the applicant to apply for a different Use;
 - e. shall approve, without conditions, or with such conditions as required to ensure compliance, an application for development of a Permitted Use provided the development complies with the

Edmonton Zoning Bylaw 12800

regulations of this Bylaw, or shall refuse an application for development of a Permitted Use if the development does not comply with the regulations of this Bylaw, unless the Development Officer uses discretion pursuant to Sections 11.3 and 11.4 of this Bylaw;

- f. may relax a regulation in a Zone or other Section of this Bylaw in accordance with the regulations contained in that Zone or Section, or may relax regulations in accordance with Sections 11.3 and 11.4, and in such case, the development applied for shall be a Class B Discretionary Development;
- g. may refuse or approve, with or without conditions, with or without changes in the design of the development, or with or without the imposition of regulations more restrictive than those required by this Bylaw, an application for development of a Discretionary Use, having regard to the regulations of this Bylaw and the provisions of any applicable Statutory Plan;
- h. may refuse, or approve, with or without conditions, an application for development in a Direct Control Provision, in accordance with the regulations of this Bylaw; and
- i. shall give notice of their decision on applications for development as follows:
 - i. where an application has been approved, public notification shall be given in accordance with Section 20 of this Bylaw and notice to the applicant shall be given in writing by ordinary mail;
 - ii. where an application has been refused, notice in writing shall be given to the applicant, by ordinary mail, and such notice shall state the reason for refusal; and
 - iii. shall in the case of a Development Permit for a Temporary Sign, specify the length of time that the Development Permit remains in effect in accordance with the time limitations for such Signs set out in Section 59 of this Bylaw.
- 2. When the Development Officer requires information pursuant to Section 14 of this Bylaw, the Development Officer shall, pursuant to the information received, and to their satisfaction:
 - a. impose any conditions, whether for a Permitted or a Discretionary Use, that are necessary to ensure that the Site is suitable for the full range of Uses contemplated in the Development Permit Application; or
 - b. refuse a Development Permit, whether for a Permitted or Discretionary Use, if the Development Officer determines that the Site is not suitable for the full range of Uses contemplated in the Development Permit Application.

11.3 Variance to Regulations

1. The Development Officer may approve, with or without conditions as a Class B Discretionary Development, an application for development that does not comply with this Bylaw where:

- a. the proposed development would not, in their opinion:
 - i. unduly interfere with the amenities of the neighbourhood; or
 - ii. materially interfere with or affect the use, enjoyment or value of neighbouring properties.
- b. the proposed development would, in their opinion, conform with the Use prescribed for that land or building in this Bylaw.
- 2. The Development Officer may approve, with or without conditions as a Class B Discretionary Development, an enlargement, alteration or addition to a non-conforming building if the non-conforming building complies with the Uses prescribed for that land in this Bylaw and the proposed development would not, in their opinion:
 - a. unduly interfere with the amenities of the neighbourhood; or
 - b. materially interfere with or affect the use, enjoyment or value of neighbouring properties.

11.4 Limitation of Variance

- 1. In approving a Development Permit Application pursuant to Section 11.3, the Development Officer shall adhere to the following:
 - a. a variance shall be considered only in cases of unnecessary hardship or practical difficulties peculiar to the Use, character, or situation of land or a building, which are not generally common to other land in the same Zone;
 - b. except as otherwise provided in this Bylaw, there shall be no variance from maximum Height, Floor Area Ratio or Density regulations; and
 - c. there shall be no variance to the General Purpose of the appropriate Zone or Overlay.

11.5 Maintenance and Inspection of the Zoning Bylaw

- 1. The Development Officer shall:
 - a. make available to the public during normal office hours copies of this Bylaw and all subsequent amendments thereto; and
 - b. charge the specified fee for supplying to the public copies of this Bylaw.

Bylaw 17831 November 28, 2016

12. Development Classes

12.1 General

The following classes of development are hereby established:

- 1. Class A Permitted Development
- 2. Class B Discretionary Development

12.2 No Development Permit Required

- 1. A Development Permit is not required for:
 - a. Rural Farms buildings, other than those used as Dwellings;
 - b. flood control and hydroelectric dams;

Bylaw 17901 March 6, 2017

- c. an Accessory building 10.0 m2 or less in area, provided it complies with the regulations of this Bylaw and is not a Hen Enclosure;
- d. interior alterations and maintenance to a residential building, with the exception of a Basement development, provided that such alterations and maintenance do not result in an increase in the number of Dwellings, within the building or on the Site, nor in a change of the Use or the introduction of another Use;
- e. interior alterations and maintenance to a non-residential building, including mechanical or electrical work, provided that neither the Use nor the intensity of Use is changed, nor that another Use is added;
- f. the use of a building or part thereof as a temporary polling station, Returning Officer's headquarters, candidate's campaign office or any other official temporary Use in connection with a federal, provincial or municipal election, referendum or census;
- g. the construction of any Fence, wall or gate not exceeding 1.85 m in Height, provided that the erection of such structure does not contravene any provision of this Bylaw;
- h. the construction of Privacy Screening, provided that the erection of such structure does not contravene any provision of this Bylaw;
- i. a temporary structure, the sole purpose of which is incidental to the erection, alteration or marketing of a building for which a Development Permit has been granted under this Bylaw;
- j. the erection of towers and poles, television and other communication aerials, masts or transmitting structures where:
 - the zoning of the Site is not residential and such structures are freestanding and do not cause a load to be placed upon a building through their attachment or placement upon such buildings;
 - ii. such structures are to be used for cellular telephone or personal communication services signal transmission; and
 - iii. notwithstanding that no Development Permit is required, any development pertaining to the aforementioned transmitting structures in this section shall comply with, as applicable:
 - A. the requirements for Radio Communication and Broadcasting Antenna Systems established by Industry Canada;
 - B. City Policy C471C; and

- C. any other relevant legislation;
- k. the parking or storage, or both, of any uninhabited Recreational Vehicle in a Residential Zone, where such parking or storage fully complies with the regulations of Section 45 of this Bylaw;
- I. the construction and maintenance of an Essential Utility Services development;

Bylaw 17973 April 24, 2017

- Landscaping, where the existing Grade and natural surface drainage pattern is not materially altered, provided the Landscaping complies with Section 55, except where Landscaping forms part of a development which requires a Development Permit;
- n. minor structures, not exceeding 1.85 m in Height which are ancillary to Residential Uses, such as a barbecue, bird feeder, dog house, or lawn sculpture;
- o. demolition of a building or structure where a Development Permit has been issued for a new development on the same Site, and the demolition of the existing building or structure is implicit in that Development Permit;
- p. the temporary Use of a portion of a building or structure for which a Development Permit has been granted under this Bylaw, for the marketing of the building or structure;
- a Platform Structure that is located entirely within a Rear Yard or interior Side Yard, and is 0.6 m or less in Height, above the ground at its highest point;
- r. an accessibility ramp, provided that the erection of such structure does not contravene any provision of this Bylaw;
- s. the following Signs or activities:
 - i. official notices, Signs, placards or bulletins required or permitted to be displayed pursuant to the provisions of federal, provincial or municipal legislation;
 - ii. Signs erected on the authorization of the Transportation Services for the direction or control of traffic or pedestrian movement;
 - iii. municipal address numbers or letters displayed on the premises to which they refer;
 - iv. Seasonal or Holiday Decorations;
 - v. any Sign inside any building intended for viewing from within the interior of the building;
 - vi. Freestanding Signs, to a maximum Height of 3.0 m, located on the interior of a Site, not intended to be viewed from the Abutting public roadways;
 - vii. changing the Copy of any Changeable Copy Sign, Temporary Sign, Off-premises Sign, Freestanding On-premises Sign, Major Digital Sign, Minor Digital On-premises Signs, Minor Digital Off-

Edmonton Zoning Bylaw 12800

premises Signs or Minor Digital On-premises Off-premises Signs;

- viii.non-illuminated Fascia On-premises Signs not exceeding 0.5 m2 in Sign Area;
- ix. Temporary non-illuminated Directional Signs not exceeding a Height of 1.2 m or a maximum Sign Area of 1.0 m2 when located within a Residential Zone;
- x. illuminated or non-illuminated Signs not exceeding a Height of 1.5 m or a maximum Sign Area of 1.0 m2 when located within a non-Residential Zone; including but not limited to Directional Signs, sandwich board Signs and real estate Signs;
- xi. non-illuminated Temporary On-premises Signs for real estate which are less than 2.0 m in Height and a maximum Sign Area of 5.0 m2;
- xii. any Sign painted on or affixed to the interior of a window in a Commercial Zone or Industrial Zone for less than 30 days;
- xiii.any Development Permit Notification Sign required by Section 20.2 of this Bylaw;
- t. any minor development within a Direct Control Provision which is similar to other developments listed under subsection 12.2;
- u. trails and paths, including pedestrian and fitness trails and paths, on a Site within the area of application of the North Saskatchewan River Valley and Ravine System Protection Overlay, that have been deemed essential by Council;

Bylaw 17901 March 6, 2017

- v. Urban Gardens or Urban Outdoor Farms that:
 - i. do not involve buildings greater than 10.0 m2 or Hen Enclosures;
 - ii. are a Permitted Use;
 - iii. are located in a Zone where a Residential Use is a Permitted Use, except in the CB3 or Downtown Special Area Zones; and
 - iv. comply with the regulations of this Bylaw;
- w. notwithstanding anything contained in any Direct Control Provision, no person shall require a Development Permit for a Use identified as Foster Homes.
- 2. Notwithstanding Section 12.2.1 of this Bylaw, a development permit shall be required for the following developments on all Sites zoned residential within the area of application of the North Saskatchewan River Valley and Ravine System Protection Overlay:
 - a. any Accessory building or structure or the removal of any Accessory building or structure;
 - b. Urban Gardens or Urban Outdoor Farms;
 - c. cisterns, septic tanks, or other underground water and wastewater

retention structures; and

d. Water Retention Structures.

12.3 Class A Permitted Developments

1. This class includes all developments for which applications are required and are for a Permitted Use or Accessory building or activities and the Development Permit Application complies in all respects to the regulations of this Bylaw. Applications for Signs, Accessory functions and the occupancy of existing buildings on Sites regulated by a Direct Control Provision and conforming to that provision shall also be considered a Class A Permitted Development.

12.4 Class B Discretionary Development

1. This class includes all developments for which applications are required and are for a Discretionary Use or require a variance to any of the regulations of this Bylaw. This class of Development Permit also includes all applications on Sites designated Direct Control not noted in Section 12.3.

Bylaw 17831 November 28, 2016

13. Development Permit Application

13.1 General Conditions

- 1. For the purposes of subsection 16(1) of this Bylaw, applications for a Development Permit are not received until the applicant has:
 - a. submitted all information required pursuant to Sections 13 and Section 14 of this Bylaw;
 - b. submitted any information specifically required pursuant to the regulations of the applicable Zone or any other Section of this Bylaw; and
 - c. paid the appropriate fee as determined by City Council.
- 2. Notwithstanding subsection 13.1(1) above, the Development Officer may consider an application if the development is of such a nature as to enable a decision to be made on the application without all of the information required in this Section.
- 3. The Development Officer may require an applicant to submit such additional information as considered necessary to verify the compliance of the proposed Use or development with the regulations of this Bylaw.
- 4. The approval of any application, drawing, or the issuing of a Development Permit shall not prevent the Development Officer from thereafter requiring the correction of errors, nor from prohibiting the development being carried out when the same is in violation of this Bylaw.
- 5. In the event of a discrepancy between any written description and the drawings, the written description shall prevail.
- 6. Where a Development Permit Application is determined to contain

incorrect information, no Development Permit shall be issued until such information is corrected by the applicant.

7. Unless otherwise specified in this Bylaw, all drawings submitted shall be drawn on substantial standard drafting material to a scale of not less than 1:100 or such other scale as the Development Officer may approve, and shall be fully dimensioned, accurately figured, explicit and complete.

13.2 Class A Permitted Development Excluding Signs

- 1. The applicant shall submit the appropriate application form fully and accurately completed in accordance with the following requirements.
 - a. the municipal address of land and buildings presently occupying the Site, if any;
 - b. a legal description of the land on which the proposed development is to occur, by lot, block, subdivision and registered plan numbers;
 - c. the applicant's name, address, interest in the land, and confirmation of the owner's authorization to apply for the Development Permit;
 - d. a detailed Site plan, showing the location of the proposed development relative to the boundaries of the Site;
 - e. description of the work to be performed with respect to:
 - i. a change of Use, or a change of intensity of Use;
 - ii. proposed development or building operations;
 - f. identification of the scale of the development with respect to:
 - i. Floor Area of the development, in square metres;
 - ii. Site Coverage, in square metres;
 - iii. Height of the structure, in metres;
 - iv. number of Storeys;
 - v. existing trees on a Site; and
 - g. the estimated value, in dollars, of the proposed work.
- 2. The applicant shall submit as part of a Development Permit Application within the Mature Neighbourhood Overlay area, as shown in Appendix I to Section 814, or on any Site, at the discretion of the Development Officer, for a Residential Use or an application for a demolition permit of an existing structure, a signed declaration, completed to the satisfaction of the Development Officer, stating that they have reviewed the City's requirements and guidelines for best construction practices.
- 3. If required by the Development Officer, the applicant shall submit four copies of a Site plan, at a minimum scale of 1:500, showing the following:
 - a. a directional true north arrow with the north point located in such a manner that the true north is in the upper position of the drawing;
 - b. Setbacks and Yard dimensions;

- c. the location of all buildings or structures in relation to property lines; and
- d. dimensioned layout of existing and proposed Parking Areas, Driveways, entrances and exits, Abutting public roadways, median breaks and auxiliary Lanes.
- 4. If required by the Development Officer, the applicant shall submit four copies of the following:
 - a. identification of the scale of the development with respect to the number of Dwellings, or establishments for commercial, industrial or other purposes;
 - b. a Site plan of sidewalks, walkways, Separation Spaces, transit stops; and, where applicable, garbage storage and collection areas; parking, loading, storage, outdoor service and display areas; the location of Fences, screening, Retaining Walls, trees, Landscaping, Amenity Areas and other physical features both existing and proposed on the Site and adjoining boulevard, if any;
 - c. floor plans at a minimum scale of 1:100, indicating all Uses or occupancies, storage and garbage holding areas;
 - d. elevations and drawings, indicating sections and the bulk of buildings, at a minimum scale of 1:100; and
 - e. number of parking and loading spaces required and provided.
- 5. If required by the Development Officer, for a development that is located within the HA Zone, the applicant shall submit four copies of the following:
 - a. an urban design context plan and vicinity map at a minimum 1:500 scale showing the proposed development and its relationship to onsite and surrounding natural physical features, existing development and other factors affecting development, including approximate building Heights and number of Storeys;
 - a context building elevation of all of the buildings on the same blockface illustrating the relationship of the Height, number of Storeys, built form, and architectural treatment;
 - c. a description of the exterior finishing materials to be used; and
 - d. a statement describing how the design of the proposed development has responded to the following:
 - i. design quality, including material quality and detailing;
 - ii. style and character of the HA Zone including scale and massing;
 - iii. visual interest at street level;
 - iv. the streetscape of the blockface;
 - v. siting; and
 - vi. distinct architecture/building that is different from others in the area.

6. In addition, the Development Officer may require the applicant to provide a colour and material sample board of the exterior cladding materials.

13.3 Class B Discretionary Development Excluding Signs

- 1. In addition to the information required for a Class A Permitted Development, the applicant shall submit four copies of the following:
 - a. a plan showing the location of adjacent buildings and structures indicating the approximate Height and number of Storeys;
 - b. a description of the exterior finishing materials to be used; and
 - c. a written statement and other supportive material by the applicant that the proposed development conforms to the policies of any applicable Statutory Plan.
- 2. If required by the Development Officer, the applicant shall also submit four copies of the following:
 - a. an urban design context plan and vicinity map at a minimum scale of 1:500 showing the proposed development and its relationship to on-site and surrounding natural physical features, existing development and other factors affecting the design of the proposed development, and a statement describing how the design of the proposed development has responded to the following:
 - i. the Uses and amenities of surrounding properties within 100.0 m of the boundaries of the project Site;
 - ii. the physical characteristics and human activity patterns characteristic of the Site, surrounding Uses and development;
 - iii. the urban design statements of any Statutory Plan which are applicable to the Site; and
 - iv. the context of the development, in relation to the type of structure, architectural detailing, and finishing materials prevalent in surrounding development; and
 - b. a Traffic Impact Assessment which shall indicate the effect of the proposed development on the existing and proposed roadway network in terms of additional traffic, and may suggest those roadway improvements necessary to accommodate the development. It shall be prepared by a qualified, registered Professional Engineer, and shall contain the following information:
 - i. trip generation of the development;
 - ii. trip distribution of traffic bound to and from the development;
 - iii. trip assignment of traffic bound to and from the development; and
 - iv. a detailed Site plan showing vehicular circulation, location and geometrics of access points and existing and proposed geometrics for adjacent roadway.

13.4 Sign Developments

- 1. Development Permit Applications for all Signs shall include the appropriate application form and the following information in duplicate:
 - a. the municipal address of the land or building where the Sign is to be erected, if any;
 - b. the legal description of the land on which the proposed Sign is to be erected;
 - c. the applicant's name, address, telephone number and interest in the land;
 - d. the name of the business or development where the Sign is to be erected;
 - e. whether the development where the Sign is to be erected is a single occupancy or multiple occupancy development;
 - except for applications for Temporary On-premises Signs, a letter from the owner of the property on which the Sign is to be erected, or their appointed agent, authorizing the applicant's Sign development; and
 - g. except for applications for Temporary Signs, all Sign applications shall provide detailed plans imprinted with the stamp or seal of a Professional Engineer showing;
 - i. the overall dimensions of the Sign, including all Sign boxes and cabinets;
 - ii. a description or illustration of the Copy to be displayed on the Sign;
 - iii. the method of illumination (if any);
 - iv. the materials from which the Sign is to be constructed;
 - v. the method used to support the Sign;
 - vi. the dimensions of any Changeable Copy, and Digital Signs panels;
 - vii. any revolving or mechanically moving Sign parts;
 - viii.the total Height of the Sign above Grade; and
 - ix. the Height and location on the Sign Structure of any photovoltaic cells, solar panels, or solar collectors and ancillary equipment used on the Sign Structure to provide electrical power to the Copy Area or to illuminate the Copy Area.
- 2. Applications for On-premises and Off-premises Fascia Signs shall include the following additional information:
 - a photograph or elevation drawing of each building Façade or structure on which a Sign is to be erected that shows the building Façade for a distance of at least 15.0 m on either side of the location of the proposed Sign; and
 - b. a detailed plan showing:

- i. the location of the Sign on the building or structure;
- ii. the clearance from Grade from the lowest portion of the Sign;
- iii. maximum extension of the Sign above the building roof or parapet wall;
- iv. the distance of the maximum projection of the Sign beyond the building wall;
- v. any sidewalks, pedestrian passageways, or public roadways that the proposed Sign shall extend over;
- vi. for Off-premises Signs, the horizontal distance from the proposed Sign to the nearest existing Off-premises Sign; and
- vii. for Off-premises Signs, the horizontal distance to the nearest building wall which serves as a backdrop for the Sign, where applicable.
- 3. Applications for On-premises and Off-premises Freestanding Signs shall include the following additional information:
 - a. a photograph that shows the entire Frontage of the Site where the Sign is proposed; and
 - b. a Site plan showing:
 - i. a north arrow;
 - ii. the curb line, property line and location of any existing or proposed buildings;
 - iii. the perpendicular distance from curb line to property line;
 - iv. the perpendicular distance from property line to building;
 - v. the location of the proposed Sign on the Site;
 - vi. the location of any existing Freestanding Signs on the Site, and whether such Sign shall be replaced by the proposed Sign;
 - vii. the length of the Frontage of the Site where the Sign is to be erected;
 - viii.the horizontal separation distance between the proposed Sign and other Freestanding Signs located on the Site; and
 - ix. for Off-premises Signs, the horizontal distance from the proposed Sign to the nearest existing Off-premises Sign.
- 4. Applications for On-premises and Off-premises Projecting and Roof Signs shall include the following additional information:
 - a photograph or elevation drawing of each building Façade or structure on which a Sign is to be erected that shows the building Façade for a distance of at least 15.0 m on either side of the location of the proposed Sign;
 - b. a Site plan showing:
 - i. a north arrow;
 - ii. the curb line, property line and location of any existing or

Edmonton Zoning Bylaw 12800

proposed buildings on which Signs are to be displayed;

- iii. the perpendicular distance from curb line to property line; and
- iv. the perpendicular distance from property line to building; and
- c. detailed plans showing:
 - i. the location of the Sign on the building;
 - ii. the clearance from Grade from the lowest portion of the Sign;
 - iii. maximum extension of the Sign above the building roof or parapet wall;
 - iv. the distance of the maximum projection of the Sign beyond the building wall;
 - v. any sidewalks, pedestrian passageways, or public roadways that the proposed Sign shall extend over;
 - vi. the location of any existing Projecting Signs on the building and whether such Sign(s) shall be replaced by the proposed Sign; and
 - vii. for Signs which project beyond the property line, the horizontal distance from the curb to the part of the Sign nearest the curb.
- 5. In addition to the requirements listed above, comprehensive sign design applications shall include the following additional information:
 - a. a coloured rendering of the Sign(s) development and a narrative outlining the following information:
 - i. the exception(s) to the Sign Schedule required by the comprehensive sign design plan; and
 - ii. an explanation of how these exceptions achieve a greater degree of visual harmony between the proposed Sign(s) and the building or Site than would be possible through the provisions of the Sign Schedule having regard for:
 - A. the compatibility of the design, scale and location of the Sign(s) in relation to the scale and architectural character of the building upon which the Sign is to be erected and the type, scale and location of other Signs on the building;
 - B. the compatibility of the materials from which the Sign is constructed and the illumination of the Sign in relation to the architectural character and the exterior finish of the building; and
 - C. the compatibility of the proposed Sign(s) with the Use, landscape and architectural character of surrounding development.
- 6. Applications for Temporary Signs shall include the following information:
 - a. the municipal address of the land or building where the Sign is to be located;

- b. the name and address of the business, tenants, or group advertising on the Sign;
- c. the applicant's name, address and telephone number and where the applicant is not the owner of the Sign, the name, address and telephone number of the Sign owner;
- d. whether the Site where the Sign is to be located is a single occupancy or multiple occupancy development;
- e. the length of time the Sign is to be displayed at the location address;
- f. authorization from the landowner, or the landowner's agent, to place a Temporary On-premises Sign on the land that is listed as the municipal address where the Sign is to be located;
- g. where a Sign is a Temporary Off-premises Sign the following information shall be included:
 - i. a letter from the owner of the property, or agent, where the Sign is to be located that authorizes the placement of the Sign;
 - ii. a scaled Site plan containing a north arrow, the location of the nearest existing Off-Premises Sign, and the location of the proposed Sign;
 - iii. design measures incorporated into the application that mitigate possible safety impacts;
 - iv. a photograph that shows the length of the Frontage of the Site where the Sign is to be erected; and
 - v. photographs of the Abutting roadway(s) where the Sign is to be erected;
- h. a scaled Site plan including information on the location of curb lines, property lines, access points and location of driveways; and
- i. an indication on how the Sign is marked for ownership in accordance with subsection 59.2(8).
- 7. Applications for Major Digital Signs, Minor Digital On-premises Signs, Minor Digital Off-premises Signs, and Minor Digital On-premises Offpremises Signs shall include the following additional information:
 - a. confirmation from the Digital Sign manufacturer that:
 - the light intensity of the Sign has been preset not to exceed the illumination levels established in Section 59.2(5) of this Bylaw; and
 - ii. the Sign has an installed ambient light monitor;
 - b. an off-Site Sign context plan for each Digital Sign face, containing:
 - i. a north arrow;
 - ii. location of the nearest traffic control devices or traffic control signals, and all traffic control devices or traffic control signals along the blockface where the sign is located;
 - iii. location of the nearest roadway intersections, and all adjacent

roadway intersections;

- iv. location of the nearest Digital Sign that is greater than 8 m2;
- v. location of the nearest Off-premises Sign; and
- vi. location of all transit stops and shelters along the blockface;
- c. a Site plan, containing:
 - i. a north arrow;
 - ii. the curb line, property line and location of any existing or proposed buildings;
 - iii. perpendicular distance from the curb line to the property line;
 - iv. perpendicular distance from the property line to the building(s);
 - v. the directional orientation of any Copy Area;
 - vi. location of the proposed Sign on the Site;
 - vii. location of any existing Signs on Site, and whether such Sign shall be replaced by the proposed Sign;

viii.Digital Signs that are Fascia Signs shall also include:

- A. a photograph or elevation drawing of each building Façade or structure on which a Sign is to be erected that shows the building Façade for at least 15.0 m on either side of the location of the proposed Sign;
- B. the maximum extension of the Sign above the building roof or parapet wall;
- C. the clearance from Grade from the lowest portion of the proposed Sign;
- D. any sidewalks, pedestrian passageways or public roadways that the proposed Sign shall extend over; and
- E. the distance of the maximum projection of the Sign beyond the building wall;
- d. a traffic safety study imprinted with the stamp or seal of a Professional Engineer is required for all Major Digital Sign applications near traffic conflict points such as intersections, merge points, exit ramps, traffic control signals or curved roadways. A traffic safety study imprinted with the stamp or seal of a Professional Engineer may be required at the discretion of the Development Officer in consultation with Transportation Services for any Minor Digital On-premises Sign, Minor Digital Off-premises Sign, Minor Digital On-premises Off-premises Sign, or Major Digital Sign. The study shall contain, but is not limited to, an analysis of possible traffic safety impacts, including impacts on motor vehicle drivers, pedestrians, cyclists, and visibility of traffic control devices or traffic control signals;
- e. design measures incorporated into the application that mitigate possible safety impacts;
- f. a photograph that shows the length of the Frontage of the Site

where the Sign is to be erected; and

g. photographs of the Abutting roadway(s) where the Sign is to be erected.

13.5 Comprehensive Site Plan

- 1. All applications for Multi-unit Project Developments, including conventional condominium and Bare Land Condominium projects, must submit a Comprehensive Site Plan prior to development and subdivision, if applicable.
- 2. All development shall conform to the Comprehensive Site Plan.
- 3. The Comprehensive Site Plan shall show:
 - a. project Site dimensions and area;
 - b. dimensions of the private Site area associated with each Dwelling, or Bare Land Condominium Unit boundary dimensions, as applicable;
 - c. total and individual areas of private Sites associated with Dwellings; and all Bare Land Condominium Units in the case of Bare Land Condominium subdivisions;
 - d. location of all buildings or structures that are part of a Development Permit Application;
 - e. building envelopes, including project perimeter Yards for all units, and in the case of Bare Land Condominium subdivisions, all minimum Setbacks;
 - f. area designated public roadway, if applicable;
 - g. common areas, including dimensions for the following:
 - i. area dedicated to private roadway;
 - ii. emergency access routes;
 - iii. Amenity Area;
 - iv. maintenance areas;
 - v. waste removal locations; and
 - vi. Parking Areas; and
 - h. such other information as deemed necessary by the Development Officer or subdivision authority, as applicable, including any items listed in Section 13.2 or 13.3, as applicable.

Bylaw 17831 November 28, 2016

14. Special Information Requirements

14.1 Geotchnical Engineering Information

1. When a Development Permit Application is submitted to the Development Officer for development on a Site within the area of application of the North Saskatchewan River Valley and Ravine System Protection Overlay, the application may include, at the discretion of the Development Officer in consultation with Citizen Services and Integrated Infrastructure Services, information regarding the existing and proposed Grades at 0.5 m contour intervals. The final Grades shall be to the satisfaction of the Development Officer, the said application having been first reviewed by Integrated Infrastructure Services.

- 2. Notwithstanding anything contained herein, the Development Officer may require a detailed engineering study of the geotechnical engineering conditions prepared to professional standards, by a qualified, registered Professional Engineer prior to the issuance of a Development Permit or the construction of any development within the area of application of the North Saskatchewan River Valley and Ravine System Protection Overlay.
- 3. The detailed engineering study shall conclude by the registered Professional Engineer certifying that the foundations proposed for the development were designed with full knowledge of the soil conditions and the proposed siting of the development upon this Site.
- 4. The Development Officer may require the submission of a detailed engineering study as outlined in subsection 14.1(2) of this Bylaw with an application for a Development Permit at any location within the City which in the opinion of the Development Officer may be impacted by slope instability or other geotechnical hazards.
- 5. The Development Officer, having required a detailed engineering study of the geotechnical engineering conditions, may, in consultation with Integrated Infrastructure Services, apply conditions to the approval of the Development Permit to minimize slope instability or other geotechnical hazards.

14.2 Wind Impact Statement and Study

- 1. Where warranted, a Wind Impact Statement or Wind Impact Study, or both, may be required to be submitted for a proposed development having Height greater than 20 m, to the satisfaction of the Development Officer.
- 2. A Wind Impact Statement shall provide a screening-level estimation of potential wind conditions. If the Wind Impact Statement indicates that uncomfortable or unsafe wind conditions may result from the building design, the Development Officer may require the applicant to submit a Wind Impact Study for proposed buildings in order to quantify these conditions or refine any conceptual mitigation measures using physical scale model tests.
- 3. A Wind Impact Statement or Wind Impact Study shall be prepared by a qualified, registered Professional Engineer, prepared to professional standards.
- 4. A Wind Impact Study shall be prepared by a qualified, registered Professional Engineer, and shall be based on a scale model simulation analysis, prepared to professional standards.

14.3 Sun Shadow Impact Study

- 1. Where warranted, a Sun Shadow Impact Study may be required to be submitted for proposed development where such a study is required in a Statutory Plan, or for other applications, to the satisfaction of the Development Officer.
- 2. The Sun Shadow Impact Study shall be prepared by a qualified, registered Professional Engineer or Architect, to professional standards.
- 3. The shadow impact shall be evaluated based on the difference in shadow between the allowable three-dimensional building massing and the proposed three-dimensional building massing, during the March equinox. The Development Officer may require changes to the proposed development, may refuse to grant a variance, or approve a Class B Discretionary Development based on that information.

14.4 Floodplain Information

- When a Development Permit Application is submitted to the Development Officer for the development of a parcel of land partially or wholly contained within the Floodplain Protection Overlay, the Development Officer may require that the applicant submit information regarding the geodetic elevation of the proposed building location and the geodetic elevation of the lowest point of all openings to the proposed building(s).
- 2. Prior to the issuance of a Development Permit for the construction of any development within the Floodplain Protection Overlay, the Development Officer may require that the applicant submit a certificate from a qualified, registered Professional Engineer or Architect indicating that the following factors have been considered in the design of the building:
 - a. Canada Mortgage and Housing Corporation guidelines for building in flood-susceptible areas;
 - b. the flood-proofing of Habitable Rooms, electrical panel and heating units, and operable windows;
 - c. Basement drainage; and
 - d. Site drainage.

14.5 Environmental Nuisance and Health Impacts Assessment

- 1. When a Development Permit Application is for industrial activities designated for either approval or registration under the Environmental Protection and Enhancement Act, the Development Officer may require that the applicant submit an Environmental Nuisance and Health Impacts Assessment prepared by a qualified environmental professional such as an engineer, biologist, planner, geologist or hydrogeologist. The Development Officer may impose any conditions necessary to mitigate environmental nuisances and health impacts identified in the assessment.
- 2. The Environmental Nuisance and Health Impacts Assessment shall:
 - a. identify the nature and quantities of substance releases;

- b. identify the provincial standards for the proposed industrial operation;
- c. identify any sensitive Uses or Zones that could contain sensitive Uses, existing or proposed, which could be detrimentally impacted by the substance releases;
- d. demonstrate what remedial and mitigative measures shall be undertaken; and
- e. identify and recommend any separation distances or other land use planning measures that could be undertaken.

14.6 Assessment of Risk for Industrial Activities

- 1. When a Development Permit Application is for an activity involving the use, manufacturing or storage of hazardous substances, the Development Officer may require the applicant to submit a risk assessment prepared by a qualified environmental professional such as an engineer, biologist, planner, geologist or hydrogeologist. The Development Officer may impose any conditions necessary to mitigate the risks associated with the use, manufacturing or storage of hazardous substances identified in the assessment.
- 2. The risk assessment shall:
 - a. identify hazardous substances and their quantities;
 - b. estimate the expected frequency of the occurrence of a hazardous event;
 - c. assess the possible consequences of such an event;
 - d. determine annual individual risk and compare to Major Industrial Accidents Council of Canada risk acceptability criteria;
 - e. identify and recommend risk-based separation distances and other measures to reduce risk;
 - f. demonstrate how the proposed facility and operations shall contribute to the following risk management objectives:
 - risk reduction at source (siting of facilities, modifications to processes, conformity to legislation e.g. The Safety Codes Act, the Dangerous Goods Act, monitoring, technical changes, training, etc.);
 - ii. risk reduction through land use planning around industrial Sites, pipelines and dangerous goods corridors;
 - iii. emergency preparedness;
 - iv. emergency response; and
 - v. risk communication and public participation.

14.7 Edmonton Design Committee

1. Prior to rendering a decision on a Development Permit Application, the Development Officer shall refer such applications to the Edmonton Design Committee in accordance with Bylaw 14054 for the Committee to review.

2. Before rendering a decision, the Development Officer shall consider the Edmonton Design Committee's comments.

14.8 Natural Area Management Plan

- When a Development Permit Application is submitted to the Development Officer for development in the NA Zone, or an application is to rezone an identified Natural Area to the NA Zone, the Development Officer shall require a Natural Area Management Plan be prepared by a qualified environmental professional such as an environmental scientist or biologist.
- 2. The Development Officer shall impose the requirements outlined in the Natural Area Management Plan.
- 3. The Natural Area Management Plan shall be prepared in accordance with the current requirements for preparing management plans for Edmonton's Natural Areas at time of application.
- 4. The Natural Area Management Plan shall include, but not be limited to, the following:
 - a. the boundary for the purpose of zoning the Natural Area, including the buffer;
 - b. a statement of the extent of human and recreational activities permitted within the NA Zone;
 - c. the appropriateness of a building or structure within the Natural Area. If a building or structure is necessary within the Natural Area, then the Natural Area Management Plan shall:
 - i. state the purpose of the building or structure;
 - ii. determine the size and location of the building or structure; and
 - iii. state the impacts of the building or structure on the Natural Area and the necessary mitigating measures to reduce those impacts.

14.9 Environmental and Risk Information

1. The Development Officer may require an applicant for a Development Permit to submit any information, including but not limited to: environmental site assessments, risk assessment studies and risk management plans and/or exposure control plans that, in the opinion of the Development Officer, is required to determine that the Site is suitable for the full range of Uses contemplated in the Development Permit Application.

14.10 Drainage Information

- 1. The Development Officer may require an applicant for a Development Permit to submit information relating to the proposed drainage from a Site, including but not limited to:
 - a. Lot grading plans;
 - b. Site mechanical plans;

- c. flood control plans;
- d. stormwater management plans and calculations; or
- e. similar plans, drawings or engineering reports that, in the opinion of the Development Officer, are required to determine if the Site is suitable for the full range of Uses contemplated in the Development Permit Application.

Bylaw 17896 March 20, 2017

14.11 Parking Information

- 1. The Development Officer, in consultation with Transportation Services, may require an applicant for a Development Permit to submit a parking impact assessment, parking utilization count, or similar information necessary to determine the land use impact of vehicle parking for the full range of Uses contemplated in the Development Permit Application.
- 2 The Development Officer, having regard to the information provided in section 14.11(1) may, in consultation with Transportation Services, apply conditions to the approval of the Development Permit to mitigate land use impacts of vehicle parking.
- 3. When a parking impact assessment is required pursuant to subsection 14.11(1), the parking impact assessment shall be completed by a Professional Engineer registered in Alberta, to the satisfaction of the Development Officer in consultation with Transportation Services.

Bylaw 17831 November 28, 2016

15. Conditions Attached to Development Permit

- 1. The Development Officer may only impose conditions on the approval of a Class A Permitted Development if the power to do so is clearly specified elsewhere in this Bylaw. Nothing in this Section prevents a Development Officer from identifying on the Development Permit certain Sections of this Bylaw that the applicant would have to comply with in any event.
- 2. If an applicant applies for a Development Permit for a structure or a Use that is intended to be temporary or that is inherently temporary, the Development Officer may impose conditions limiting the duration of the validity of the Development Permit. The Development Officer may exercise this power to add conditions to Permitted and Discretionary Uses.
- 3. The Development Officer may, with respect to a Class B Discretionary Development or a development in a Direct Control Provision, impose such conditions as they deem appropriate, having regard for the regulations of this Bylaw and the provisions of any Statutory Plan.
- 4. The Development Officer may, as a condition of issuing a Development Permit, require the applicant to make satisfactory arrangements for the supply of water, electric power, sewer service, vehicular and pedestrian

access, or any of them, including payment of the costs of installation or constructing any such utility or facility by the applicant.

- 5. The Development Officer may, as a condition of issuing a Development Permit require that an applicant enter into an agreement, which shall be attached to and form part of such Development Permit, to do all or any of the following:
 - a. to construct, or pay for the construction of, a public roadway required to give access to the development;
 - b. to construct, or pay for the construction of:

Bylaw 17973 April 24, 2017

- i. a pedestrian Walkway system to serve the development; or
- ii. pedestrian Walkways that will connect the pedestrian Walkway system serving the development with a pedestrian Walkway system that serves, or is proposed to serve, an adjacent development, or both;
- c. to specify the location and number of vehicular and pedestrian access points to Sites from public roadways;

d. to install, or pay for the installation of, utilities that are necessary to serve the development;

- e. to construct, or pay for the construction of, off-street or other parking facilities, or loading and unloading facilities; or
- f. to repair or reinstate, or to pay for the repair or reinstatement, to original condition, any street furniture, curbing, sidewalk, boulevard Landscaping and tree planting which may be damaged or destroyed or otherwise harmed by development or building operations upon the Site.
- 6. The Development Officer may, as a condition of issuing a Development Permit, require that an applicant enter into an agreement in a form satisfactory to the City, to pay an off-site levy or redevelopment levy, or both, imposed by a bylaw pursuant to the Municipal Government Act.
- 7. If an applicant applies for a Development Permit for a structure that encroaches on City owned property, the Development Officer may impose conditions requiring the applicant to mitigate the impact of the encroachment, including compensation, indemnities, insurance and a duty to remove the encroaching structure on receipt of notice. If the Development Officer does not impose such a condition on an encroaching structure, this shall not be construed as granting the applicant a right to encroach and the applicant may require a separate encroachment agreement.
- 8. The Development Officer may require any agreement entered into pursuant to subsections 15(4) and 15(5) to be filed against the title to the Site at the Land Titles Office.
- 9. The Development Officer may, as a condition of issuing a Development Permit, require that an applicant post a minimum of one Development Permit notification sign on Site in accordance with Section 20.5 of this Bylaw.

Bylaw 17831 November 28, 2016

16. Decisions on Development Applications

1. An application shall, at the option of the applicant, be deemed to be refused if a decision of the Development Officer has not been made within 40 days of the receipt of the application.

Bylaw 17831 November 28, 2016

17. Validity and Cancellation of a Development Permit

17.1 Validity of a Development Permit

- 1. When a Development Permit Application has been approved by the Development Officer, the Development Permit shall not be valid unless and until:
 - a. any conditions of approval, except those of a continuing nature, have been fulfilled; and
 - b. the time for filing a notice of appeal to the Subdivision and Development Appeal Board as specified in subsection 21(1) of this Bylaw and the Municipal Government Act has passed.
- 2. When a Development Permit Application has been approved by the Subdivision and Development Appeal Board, it shall not be valid until any conditions of approval, except those of a continuing nature, have been fulfilled.
- 3. The Development Officer shall suspend a Development Permit upon receipt of a filed notice of appeal to the City of Edmonton from the Subdivision and Development Appeal Board in accordance with the Municipal Government Act, and subsection 21(1) of this Bylaw. The Development Permit remains suspended until:
 - a. the Subdivision and Development Appeal Board renders a decision and the time for filing a leave to appeal application to the Court of Appeal has passed without a leave to appeal being filed;
 - b. the Alberta Court of Appeal denies leave to appeal and any appeal from that denial has been finally determined;
 - c. the Alberta Court of Appeal has granted leave to appeal, heard the appeal on the merits, made its decision, and any appeal to the Supreme Court of Canada from that determination of the Alberta Court of Appeal has been finally determined; or
 - d. the appeal is otherwise resolved.
- 4. Any Development Permit issued on the basis of incorrect information contained in the application shall be invalid.

17.2 Cancellation of a Development Permit

- 1. The Development Officer may cancel a Development Permit following its approval if:
 - a. any person undertakes development, or causes or allows any

Edmonton Zoning Bylaw 12800

development to take place on a Site contrary to the Development Permit;

- b. the application for the Development Permit contained a material misrepresentation;
- c. material facts were not disclosed during the application for the Development Permit;
- d. the Development Permit was issued as a result of a material error; or
- e. the landowner requests, by way of written notice to the Development Officer, the cancellation of the Development Permit.
- 2. Notwithstanding subsection 17.2(1)(a) through (d), the Development Officer shall not cancel a Development Permit that has been appealed to the Subdivision and Development Appeal Board, the Alberta Court of Appeal, the Supreme Court of Canada, or until a decision is rendered or the appeal is otherwise resolved.
- 3. Notice of the Development Officer's decision to cancel the Development Permit shall be provided in writing by ordinary mail to the property owner, and to the applicant of the Development Permit. Such notice shall state the reasons for the cancellation of the Development Permit.
- 4. Any person who undertakes development, or causes or allows any development after a Development Permit has been cancelled, shall discontinue such development forthwith and shall not resume such development until a new Development Permit has been approved by the Development Officer and is valid pursuant to Section 17.1 of this Bylaw.
- 5. All development continuing after the Development Permit has been cancelled shall be deemed to be development without a Development Permit.

Bylaw 17831 November 28, 2016

18. Resubmission Interval

- 1. A Development Permit Application for the same purpose and activity within a Use shall not be accepted by the Development Officer from the same or any other applicant for the same Site:
 - a. within six months of the date of a refusal by the Development Officer;
 - within six months of the date of a written decision of the Subdivision and Development Appeal Board on a previous application, if the previous application was appealed to, and subsequently refused by, the Subdivision and Development Appeal Board;
 - c. within six months of the date of a written decision of the Alberta Court of Appeal or the Supreme Court of Canada on the previous application, if the application has been appealed to the Alberta Court of Appeal or the Supreme Court of Canada; or
 - d. prior to the written decision of the Subdivision and Development Appeal Board, the Alberta Court of Appeal, or the Supreme Court of

Canada, if the application has been appealed to the Subdivision and Development Appeal Board, the Alberta Court of Appeal, or the Supreme Court of Canada.

- 2. Subsection 18(1) shall not apply in the case of an application for a Development Permit for a Permitted Use or a Use listed in a Direct Control Provision, if the application complies with all the regulations of this Bylaw.
- 3. If upon review of any application for a Development Permit, the Development Officer determines that subsection 18(1) applies, then the application shall be returned to the applicant, along with any fees that have been submitted. The application shall not be considered as having been refused, but shall be deemed to have not been submitted.
- 4. Notwithstanding subsection 18(1), if two or more Development Permit Applications for the same purpose or activity within a Use on the same Site have been refused by the Development Officer, the Subdivision and Development Appeal Board, the Alberta Court of Appeal, the Supreme Court of Canada, or any combination of the above, the third and any subsequent Development Permit Application for the same purpose and activity within a Use on the same Site shall not be accepted by the Development Officer until one year from the date of the most recent refusal, unless that application is for a Class A Permitted Development.

Bylaw 17831 November 28, 2016

19. Development Permit and Agreement Fees

19.1 Development Permit Application Fees

- 1. Every Development Permit Application shall be accompanied by the required fee.
- 2. The schedule of fees for Development Permits shall be determined by City Council.

19.2 Development Agreement Fees

1. When a Development Agreement is to be entered into, between the City and the applicant, as a condition of issuing a Development Permit pursuant to Section 15 of this Bylaw, other than a Development Agreement entered into solely for the purpose of collecting a redevelopment levy, the applicant shall pay to the Development Officer upon execution of the Development Agreement, in addition to any other fee required pursuant to this or any other bylaw, a Development Agreement fee as determined by City Council.

Bylaw 17831 November 28, 2016

20. Notification of Development Permit Decisions

20.1 Class A Permitted Development

1. Within seven days of the issuance of a Development Permit for a Class A Permitted Development, the Development Officer shall dispatch a written notice by ordinary mail to the applicant of the Development Permit.

2. The notice shall describe the development and state the decision of the Development Officer.

20.2 Class B Discretionary Development

- 1. Within seven days of the issuance of a Development Permit for a Class B Discretionary Development, the Development Officer shall dispatch a written notice by ordinary mail to all relevant parties listed below that are wholly or partially within 60.0 m of the boundaries of the Site which is the subject of the Development Permit:
 - a. each assessed owner of the Site or a part of the Site of the development;
 - b. each assessed owner of land;
 - c. the President of each Community League; and
 - d. the President of each Business Revitalization Zone.
- 2. The notice shall describe the development and state the decision of the Development Officer, and the right of appeal therefrom.
- 3. Within 10 days of the issuance of a Development Permit for Class B Discretionary Development, the Development Officer shall cause to be published in a daily newspaper circulating within the City, a notice describing the development and stating their decision, and the right to appeal therefrom.
- 4. Where, in the opinion of the Development Officer, a proposed development is likely to affect other owners of land beyond 60.0 m, the Development Officer shall notify owners of land at such additional distance and direction from the Site as, in the opinion of the Development Officer, may experience any impact attributable to the development.

20.3 Refused Development Permit Applications

- 1. Within seven days of the refusal of a Development Permit Application, the Development Officer shall dispatch a written notice by ordinary mail to the applicant
- 2. The notice shall describe the development and state the decision of the Development Officer, and the right of appeal therefrom.

20.4 Cessation of Mail Delivery

1. During any cessation of ordinary mail delivery, the written notice of any Development Permit decision shall be given by such other alternative means as the Development Officer may specify.

20.5 Development Permit Notification Signs

20.5.1 Area of Application

1. Regulations within Section 20.5.2 of this Bylaw shall apply to:

- a. all lands within the Mature Neighbourhood Overlay, as shown in Appendix I to Section 814; or
- b. any Site, at the discretion of the Development Officer.

20.5.2Development Regulations

- 1. A minimum of one Development Permit notification sign shall be posted on a Site for the purpose of notification of issuance of a Development Permit for:
 - a. construction of, and any demolition associated with, new Apartment Housing, Duplex Housing, Garage Suite, Garden Suite, Row Housing, Semi-detached Housing, Single Detached Housing, or Stacked Row Housing; or
 - b. any development at the discretion of the Development Officer.
- 2. Signs shall be located on Site within 2.0 m of, and shall be readable from, a Front Lot Line or Side Lot Line adjacent to a public roadway, not including a Lane.
- 3. Signs shall be erected within 14 days of a Development Permit becoming valid in accordance with Section 17.1 of this Bylaw, and prior to any construction or demolition on Site.
- 4. Signs shall remain posted and readable on Site until final occupancy has been issued by the City.
- 5. Signs shall be a minimum Sign Area of 0.2 m2 and a maximum Sign Area of 1.5 m2.
- 6. The design and Copy shall be to the satisfaction of the Development Officer and shall include:
 - a. contact information for the applicant, contractor, or property owner;
 - b. contact information for the City;
 - c. municipal address of the approved Development Permit;
 - d. a description of the approved development, including the Use;
 - e. the City file number for the Development Permit; and
 - f. any other information required at the discretion of the Development Officer.

Bylaw 17831 November 28, 2016

21. Appeals

- 1. Subject to the provisions of the Municipal Government Act, any person applying for a Development Permit or affected by a decision issued by a Development Officer about a Development Permit may appeal the decision of the Development Officer to the Subdivision and Development Appeal Board by filing a written notice of appeal with the Subdivision and Development Appeal Board within 14 days after notice of the decision concerning the Development Permit was given.
- 2. A Development Permit Application shall, at the option of the applicant,

be deemed to be refused in accordance with the provisions of Section 16 of this Bylaw, and the applicant shall appeal in writing to the Subdivision and Development Appeal Board as provided in subsection 21(1) above, as though the application has been refused at the end of the time period in Section 16.

Bylaw 17831 November 28, 2016

22. Expiry of Permit

- 1. The date of approval of a Development Permit shall be:
 - a. the date upon which the Development Officer issues the Development Permit;
 - b. in case of an appeal to the Subdivision and Development Appeal Board, the date upon which the Subdivision and Development Appeal Board renders a written decision approving the Development Permit; or
 - c. in the case of an appeal or leave to appeal to the Court of Appeal, the date that the Alberta Court issues its decision and any appeal to the Supreme Court of Canada from the determination of the Alberta Court of Appeal has been finally determined.
- 2. Once a Development Permit has been issued, it remains in effect until:
 - a. it expires, in cases where the Development Permit was issued for a limited period of time;
 - b. it expires, because of failure to commence development in accordance with subsection 22(3) and subsection 22(4); or
 - c. it is cancelled, in accordance with subsection 17.2(1) or is suspended in accordance with subsection 17.1(3).
- 3. Where a Development Permit is for a change of Use, or a change of intensity of Use, and no significant construction or reconstruction is necessary:
 - a. development must commence within one calendar year of the date of approval of the Development Permit;
 - b. for the purposes of subsection 22(3), development commences when the Use that was approved by the Development Permit is established or begins operation.
- 4. Where a Development Permit is for construction, construction combined with a change of Use, or construction combined with a change of intensity of Use:
 - a. development must commence within:
 - i. one calendar year of the date of approval for the Development Permit for Duplex Housing, Garage Suites, Garden Suites, Residential Sales Centre, Secondary Suites, Semi-detached Housing, and Single Detached Housing; or
 - ii. two calendar years of the date of approval for the Development Permit for any other Use;

- b. for the purpose of subsection 22(4), development commences when the Site is altered in furtherance of the development that was approved by the Development Permit. Without restricting the generality of the foregoing, development commences when excavation or Site preparation in anticipation of construction for the approved Development Permit occurs. The Site shall not be deemed to be altered by:
 - i. Fencing a Site where a Development Permit is not required for a Fence, erecting Signs, obtaining permits or conducting minor interior demolition;
 - ii. obtaining information in accordance with Section 14, such as engineering studies, geotechnical investigations, Site surveys, soil analysis, environmental assessments; and
 - iii. any development or construction that occurs without a building permit when a building permit is required for the development or construction.
- 5. Notwithstanding subsection 22(4)(a)(i) above, if a building permit for the development is applied for and the appropriate building permit fee as determined by City Council is paid within the one calendar year period, the Development Permit issued shall not expire unless and until the building permit so issued is cancelled or allowed to expire by virtue of work not having commenced within the statutory minimum period.
- 6. Notwithstanding subsection 22(4)(a)(ii) above, if a building permit for the development is applied for and the appropriate building permit fee as determined by City Council is paid within the two calendar year period, the Development Permit issued shall not expire unless and until the building permit so issued is cancelled or allowed to expire by virtue of work not having commenced within the statutory minimum period.
- 7. Where a Development Permit is issued for a Site where any other Development Permit has been approved, all previous Permits shall expire if the physical aspects of the development conflict, or both could not occur simultaneously upon the Site, in conformity with the regulations of this Bylaw.

Bylaw 17831 November 28, 2016

23. Enforcement and Penalties

23.1 Offences

- 1. Any owner, lessee, tenant or occupant of land, a building, a structure or a Sign thereon, who, with respect to such land, building or structure, commits an offence if they:
 - a. contravene; or
 - b. cause, allow or permit a contravention of any provision of this Bylaw.
- 2. If a Development Permit is required but has not been issued, or is not valid under this Bylaw, it is an offence for any person;

- a. to construct a building or structure;
- b. to make an addition or alteration thereto;
- c. to commence a Use or change of intensity of Use; or
- d. to place a Sign on land.
- 3. It is an offence for any person to undertake development in contravention of an approved Development Permit, including any conditions of approval.
- 4. It is an offence for any person not to take the corrective measures specified in a Violation Notice issued pursuant to Section 23.3.
- 5. It is an offence for any person to continue to develop after a Development Permit has been cancelled or suspended.
- 6. Notwithstanding subsection 23.1(2), it is an offence to undertake development of an Accessory building without a valid and approved Development Permit when a Development Permit is required.
- 7. Notwithstanding subsection 23.1(2), it is an offence to construct a Fence, wall or gate exceeding the maximum Height prescribed in this Bylaw without a valid and approved Development Permit when a Development Permit is required.
- 8. Notwithstanding subsection 23.1(2), it is an offence to construct a Platform Structure without a valid and approved Development Permit when a Development Permit is required.
- 9. Notwithstanding subsection 23.1(2), it is an offence to keep an object in a Residential Zone that is prohibited or restricted under Section 45 of this Bylaw without a valid and approved Development Permit when a Development Permit is required.
- 10. Notwithstanding subsection 23.1(2), it is an offence to hardsurface an area within a Front Yard or a flanking Side Yard in a way that contravenes subsection 54.1(4) or subsection 54.1(5) of this Bylaw without a valid and approved Development Permit when a Development Permit is required.
- 11. It is an offence not to display a Development Permit notification sign when a Development Permit notification sign is required, whether or not listed as a Development Permit condition.
- 12. Notwithstanding section 23.1(2), it is an offence to display a Temporary Sign without a valid and approved Development Permit when a Development Permit is required.
- 13. It is an offence not to display the Sign ownership in a visible location on a Temporary Sign. It is an offence to deface, obscure or otherwise render the ownership identification illegible.
- 14. It is an offence to display a Temporary Sign without a Development Permit approval tag issued by the City.
- 15. It is an offence to have a Sign in an abandoned state.
- 16. Notwithstanding subsection 23.1(2), it is an offence to display a Freestanding On-premise and Off-premise Sign, including Digital Sign,

without a valid and approved Development Permit when a Development Permit is required.

- 17. Notwithstanding subsection 23.1(2), it is an offence to display a Freestanding On-premise and Off-premise Sign, including Digital Sign, in contravention of Development Permit.
- 18. Notwithstanding subsection 23.1(2), it is an offence to display a Fascia Sign, including Digital Sign, Roof Sign or Projecting Sign, without a valid and approved Development Permit when a Development Permit is required.
- 19. Notwithstanding subsection 23.1(2), it is an offence to display a Fascia Sign, including Digital Sign, Roof Sign or Projecting Sign, in contravention of Development Permit.

23.2 Enforcement and Violation Notices

- 1. When a Bylaw Enforcement Officer reasonably believes that an offence has been committed or is occurring, the Bylaw Enforcement Officer may notify either the owner of the land, the building or the structure, the person in possession of the land, building or structure, the person responsible for the violation, including the applicant for the Development Permit, or any or all of them, of the contravention of this Bylaw, by:
 - a. delivering a Violation Notice either in person, by facsimile or by ordinary mail:
 - i. to the owner of the land, building or structure, or the person in possession of the land, building or structure, at the address listed on the tax roll for the land in question; or
 - ii. to the applicant for the Development Permit, at the applicant's address as listed on the Development Permit Application; or
 - iii. to the owner of the Sign, at a location where the owner carries on business.
 - b. notwithstanding subsection 23.2(1)(a), for Temporary Sign offences, the Violation Notice shall be deemed to be delivered when the Bylaw Enforcement Officer provides verbal notification of the Violation Notice to the owner of the Temporary Sign.
- 2. A Violation Notice shall state the following:
 - a. the nature of the offence;
 - b. the corrective measures required to remedy the offence and comply with this Bylaw;
 - c. the time within which such corrective measures must be performed; and
 - d. any penalty for not complying with the Violation Notice, if the corrective measures are not completed within the time specified.
- 3. The appearance of the name of any person, organization, corporation or other ownership on a Sign is prima facie proof that the person, organization, corporation or owner named thereon caused or permitted

the Sign to be placed on land, and the person, organization, corporation or owner is responsible for any contravention of the provisions of this Bylaw and the offence.

- 4. Issuance of a Violation Notice is not required before commencing any other enforcement action under the Municipal Government Act, or this Bylaw, or at all.
- 5. A person shall not prevent or obstruct a Bylaw Enforcement Officer from carrying out any official duty under this Bylaw or the Municipal Government Act.

23.3 Penalties

- 1. A person who is guilty of an offence shall pay the applicable penalty amount specified in Section 23A or a minimum penalty of \$1,000.00 for a first offence and \$2,500.00 for any subsequent offence for which a fine is not otherwise established in Section 23A.
- 2. Where there is a penalty listed for an offence in Section 23A, that amount is the minimum penalty for that offence.
- 3. A subsequent offence means an offence committed by a person after that person has already been convicted of the same offence or has voluntarily paid a fine for the same offence.

Offence	Section	Minimum Penalty First Offence	Minimum Penalty Subsequent Offence
General Offences:			
Contravention of a Zoning Bylaw provision	23.1(1)	\$1,000.00	\$2,500.00
Development without a Development Permit	23.1(2)	\$1,000.00	\$2,500.00
Development in contravention of a Development Permit	23.1(3)	\$1,000.00	\$2,500.00
Failure to Comply with a Violation Notice	23.1(4)	\$500.00	\$1,000.00
Continuing development after a Development Permit has been cancelled or suspended.	23.1(5)	\$1,000.00	\$2,500.00
Specific Offences:		1	
Development of an Accessory Building without a Development Permit	23.1(6)	\$250.00	\$500.00
Construction of fence, wall or gate exceeding maximum Height regulations without a Development Permit	23.1(7)	\$250.00	\$500.00
Construction of a Platform Structure without a Development Permit	23.1(8)	\$250.00	\$500.00
Prohibited or restricted object in a Residential Zone without a Development Permit	23.1(9)	\$250.00	\$500.00
Hardsurfacing in contravention of subsection 54.1(4) or 54.1(5) without a Development Permit	23.1(10)	\$250.00	\$500.00
Failing to display a Development Permit notification sign	23.1(11)	\$500.00	\$1,000.00

Section 23A - Specified Penalties for Offences

Sign Offences:			
Temporary Sign without a Development Permit	23.1(12)	\$250.00	\$500.00
Temporary Sign without visible and legible Sign ownership	23.1(13)	\$250.00	\$500.00
Temporary Sign without a valid Development Permit approval tag	23.1(14)	\$250.00	\$500.00
Sign in an abandoned state	23.1(15)	\$250.00	\$500.00
Freestanding On-premise and Off-premise Sign, including Digital Sign, without a Development Permit	23.1(16)	\$1,000.00	\$2,500.00
Freestanding On-premise and Off-premise Sign, including Digital Sign, in contravention of Development Permit	23.1(17)	\$1,000.00	\$2,500.00
Fascia Sign, including Digital Sign, Roof Sign or Projecting Sign, without a Development Permit	23.1(18)	\$500.00	\$1,000.00
Fascia Sign, including Digital Sign, Roof Sign or Projecting Sign in contravention of Development Permit	23.1(19)	\$500.00	\$1,000.00

Bylaw 17831 November 28, 2016

24. Amendments

24.1 Text Amendments

- 1. Any person applying to amend Part I or Part II of this Bylaw shall apply in writing to the Development Officer including required fees, furnishing reasons in support of the application and requesting that the Development Officer submit the application to City Council.
- 2. If a person applies to the Council in any manner for an amendment to Part I or Part II of this Bylaw, the Council may require him to submit his application and required fee to the Development Officer in accordance with the provisions of this Section before it considers the amendment proposed by such person.
- 3. Notwithstanding anything contained in this Section 24, an application for a proposed amendment to Part I or Part II of this Bylaw which has been rejected by City Council within the previous 12 months shall not be accepted.
- 4. Prior to consideration by City Council of an amendment to Part I or Part II of this Bylaw, the Development Officer shall give such notice as is required by the Municipal Government Act.

24.2 Rezoning Amendments

- 1. Any person applying to amend Parts III or IV of this Bylaw to rezone any land shall apply in writing to the Development Officer and submit the following to the Development Officer:
 - a. a Certificate of Title which has been issued not later than 30 days prior to the receipt of the Rezoning Amendment application by the Development Officer;
 - b. the applicant's name, address, telephone contact number and interest in the property;
 - c. a signed statement by the applicant stating that they are willing to pay for all costs incurred by the City in processing the proposed amendment, whether it be enacted or not, including, but not limited to, all mapping, printing, reproduction, surveys and advertising costs;
 - d. the appropriate application form; and
 - e. a brief written statement by the applicant in support of their application, and reasons for applying.
- 2. Upon receipt of an application for a Rezoning Amendment, the Development Officer shall provide a written notice of this application to all relevant parties listed below that are wholly or partially within 60.0m of the boundaries of the Site which is the subject of the Rezoning Amendment:
 - a. each assessed owner of land;
 - b. the President of each Community League; and
 - c. the President of each Business Revitalization Zone association.
- 3. During any cessation of ordinary mail delivery, the notice of a Rezoning Amendment application may be given by such other alternative means specified by the Development Officer to those described in subsection 24.2(2).
- 4. Upon receipt of an application for a Rezoning Amendment, the Development Officer shall initiate or undertake an investigation and analysis of the potential impacts of development under the proposed Zone. The analysis shall be based upon the full development potential of the Uses and development regulations specified in the proposed Zone and not on the merits of any particular development proposal. The analysis shall, among other things, consider the following impact criteria:
 - a. relationship to and compliance with approved Statutory Plans and City Council policy. Should the application not conform with an applicable Statutory Plan, the Development Officer shall require the applicant to submit an application to amend the applicable Statutory Plan before the application to amend Parts III or IV of this Bylaw is judged to be complete;
 - b. relationship to and compliance with the Alberta Gaming Licensing Policy, pertaining to licensed casino facilities. Should the application have the effect of adding Casinos and Other Gaming Establishments

to the list of Uses in the Zone, the Development Officer shall require submission of a letter of approval for a casino facility, issued by the Alberta Gaming and Liquor Commission subject to zoning, before the application to amend Parts III or IV of this Bylaw is judged to be completed;

- c. relationship to Statutory Plans in preparation;
- d. compatibility with surrounding development in terms of Use, function and scale of development;
- e. traffic impacts;
- f. relationship to, or impacts on, services such as water and sewage systems, public transit and other utilities and public facilities such as recreational facilities and schools;
- g. relationship to municipal land, right-of-way or easement requirements;
- h. effect on stability, retention and rehabilitation of desirable existing Uses, buildings, or both in the area;
- i. necessity and appropriateness of the proposed Zone in view of the stated intentions of the applicant;
- j. relationship to the documented concerns and opinions of area residents regarding the application; and
- k. the potential impacts on municipalities within referral and notification areas as identified in the Municipal Development Plan.
- 5. Notwithstanding anything contained in this Section 24, an application for a proposed amendment to Part III of this Bylaw which has been rejected by City Council within the previous 12 months shall not be accepted.

24.3 Review and Processing of Amendments

- 1. The Development Officer shall:
 - a. examine the proposed amendment;
 - b. prepare a written report on the proposed amendment; and
 - c. advise the applicant in writing that:
 - i. they are prepared to recommend the amendment to City Council without further investigation;
 - ii. they are not prepared to recommend the amendment;
 - iii. they require further investigation to make a recommendation; or
 - iv. they are prepared to recommend an alternative amendment.
- 2. Upon receiving the advice of the Development Officer, the applicant shall advise the Development Officer if:
 - a. they wish the proposed amendment to proceed to City Council, in which case they must prepay the advertising costs prior to the amendment proceeding to City Council; or

- b. they do not wish to proceed to City Council with the proposed amendment, in which case the application is considered abandoned.
- 3. If the applicant does not respond to the Development Officer's notification, the application shall be cancelled after one year from the date of the notice of the Development Officer.
- 4. If requested by the applicant, the Development Officer shall submit the proposed amendment to City Council, accompanied by the report of the Development Officer.
- 5. The Development Officer, using discretion, may present for the consideration of City Council any proposed amendment to this Bylaw, and the proposed amendment shall be accompanied by the report and recommendations of the Development Officer.
- 6. Every Rezoning Amendment and Text Amendment application shall be accompanied by the required fee. The schedule of fees for the services provided shall be determined by City Council.
- 7. When a Development Agreement is to be entered into between the City and the applicant pursuant to a Direct Control Provision, the applicant shall pay to the Development Officer, in addition to any other fee required pursuant to this or any other bylaw, a Development Agreement fee as determined by City Council.

24.4 Notification of Rezoning Amendments

- 1. Prior to consideration by City Council of a proposed Rezoning Amendment, the Development Officer shall place a notice, complying with the Municipal Government Act, in two separate issues of a newspaper circulating within the City, and dispatch a notice by ordinary mail to all relevant parties listed below that are wholly or partially within 60.0 m of the boundaries of the Site which is the subject of the Rezoning Amendment:
 - a. the applicant;
 - b. the owners of the land subject to the proposed Rezoning Amendment;
 - c. each assessed owner of land, except that the Development Officer may exempt notification for City-initiated Rezoning Amendments:
 - i. for lands incorporated into the City zoned from the preannexation municipality's land use bylaw to an equivalent Zone in this Bylaw; or
 - ii. to replace existing Zones with new Zones which are generally consistent with the Uses and regulations of the Zone being replaced;
 - d. the President of each Community League; and
 - e. the President of each Business Revitalization Zone association.
- During any cessation of ordinary mail delivery, the notice of a rezoning amendment decision may be given by such other alternative means specified by the Development Officer to those described in subsection 24.4(1)(a), (b), (d) and (e), and in a daily newspaper circulating within

the City only to those described in subsection 24.4(1)(c) .

- 3. Where, in the opinion of the Development Officer, a proposed Rezoning Amendment is likely to affect other owners of land beyond 60.0 m, the Development Officer must notify owners of land at such additional distance and direction from the Site as, in the opinion of the Development Officer, may experience any impact attributable to any development allowed under the proposed Zone or Direct Control Provision.
- 4. Prior to consideration by Council of an amendment to Parts III or IV of this Bylaw, the Development Officer shall give such notice as is required by the Municipal Government Act.
- 5. Except as provided hereafter, in order to amend Parts III or IV of this Bylaw to change the Zone governing any land the owner or applicant shall erect a Rezoning Amendment information Sign within 14 days of being directed to do so by the Development Officer. A Rezoning Amendment information Sign is not required for any of the following:
 - a. applications that propose to rezone lands in conformity with a Statutory Plan; and
 - b. City-initiated Rezoning Amendments for land brought into the City through annexation.
- 6. Where a Rezoning Amendment information Sign is required, the public hearing for such Rezoning Applications before City Council may not take place until a minimum period of 21 days has passed since the date upon which a Rezoning Amendment information Sign complying with the requirements of this Bylaw was erected, unless City Council otherwise directs.
- 7. The Rezoning Amendment information Sign shall be:
 - a. erected at a prominent location on the Site, or within 4.5 m of the Site between the Site and a public roadway, other than a Lane;
 - b. readable from a distance of 15.0 m; and
 - c. maintained in a reasonable and legible condition until such time as the application to amend Part III or IV is approved or refused by City Council, struck from City Council's agenda, or withdrawn.
- 8. In addition to subsection 24.4(7), if a Site is bounded by more than one public roadway, other than a Lane, one or more Rezoning Amendment information Signs shall be visible from each public roadway, other than a Lane.
- 9. Rezoning Amendment information Signs, as erected, shall:
 - a. not exceed 3.0 m in Height, above ground; and
 - b. be a minimum Sign Area of 1.0 m2 and a maximum Sign Area of 3.0m2.
- 10. Rezoning Amendment information Signs shall contain the following information:
 - a. the municipal address of the Site;

- b. the present Zone applicable to the Site;
- c. the Zone proposed for the Site;
- a general description of the Uses that could develop within the proposed Zone, together with a notice that the description may not be exhaustive;
- e. a reference to the City's website where more information regarding the land development application may be sought;
- f. the telephone number of the Development Officer at which information regarding the land development application may be sought; and
- g. a graphic showing the location and boundaries of the subject Site.
- In addition to the information requirements listed in subsection 24.4(10), the applicant shall, within seven days of the erection of the Rezoning Amendment information Sign, submit to the Development Officer a letter indicating that the Sign has been erected in accordance with the requirements of this Bylaw.
- Where the applicant is not the owner of the subject Site, the Development Officer shall authorize an alternative notification, which may not meet all of the requirements of subsection 24.4(7) to subsection 24.4(10), on public property adjacent to the subject Site.
- 13. All Rezoning Amendment information Signs shall be removed no later than 30 days following the date of the approval or rejection of the relevant application by City Council.

Bylaw 17831 November 28, 2016

25. Compliance Certificate and Fees

- 1. The applicant for a Compliance Certificate shall provide to the Development Officer a Real Property Report for the Site prepared by a registered Alberta Land Surveyor.
- 2. The applicant shall pay all costs associated with the preparation of the Real Property Report.
- 3. In determining whether a Compliance Certificate can be issued for a Site, the Development Officer shall rely on the Real Property Report provided by the applicant. The Development Officer shall not undertake independent Site inspections.
- 4. The Development Officer may issue a Compliance Certificate when, in their opinion, the buildings located on a Site, and shown on the Real Property Report, are located on the Site in accordance with the Setback regulations of this Bylaw, and the Setbacks specified in any Development Permit which may have been issued for the Site. The Compliance Certificate shall only cover those buildings and structures, or parts thereof, shown on the Real Property Report submitted by the applicant.
- 5. The Development Officer may refuse to issue a Compliance Certificate when, in their opinion, they do not have sufficient information from the

applicant to determine if buildings located on a Site are located in accordance with the Setback regulations of this Bylaw, or the Setbacks specified in any Development Permit which has been issued for the Site.

- 6. The Development Officer shall not be liable for any damages arising from the use of a Compliance Certificate containing errors where the errors are the result of incorrect or incomplete information on the Real Property Report.
- 7. The fee for the provision of Compliance Certificates shall be as determined by City Council.

Development Regulations

40. Applicability

Bylaw 16859 June 24, 2014

The General Development Regulations shall apply to all developments on all Sites, and shall take precedence except where the regulations of a Zone, Overlay or Development Control Provision specifically exclude or modify these provisions with respect to any Use.

41. Lot Dimensions and Areas

41.1 Subdivision

- 1. The Subdivision Authority may approve the subdivision of land in the AG Zone to subdivide from a quarter section:
 - a. parcels which are too small for economic agricultural development because of isolation by natural features such as ravines or water bodies or by manmade features such as roadways or railways; or
 - b. parcels which are to be used for Essential Utility Services.
- 2. The Subdivision Authority may approve the subdivision of land which includes parcels of a size less than the minimum Site size required in the AGU Zone and in the AGI Zone, if:
 - a. these parcels are to be used for Essential Utility Services;
 - b. these parcels are remnants or other parcels which result from the planned subdivision process where such parcels are likely to be created for a temporary period and shall subsequently be incorporated into a consolidation or another subdivision or development pattern, and zoned in a manner consistent with proposed Land Use Zones prior to development; or
 - c. the AGU or AGI Zoning is to be temporary and is soon to be replaced with another Land Use Zone.

Bylaw 17116 April 13, 2015

- 3. The Subdivision Authority may not approve the subdivision of a Lot zoned RF1, as it existed on March 16, 2015 into more than two lots, notwithstanding the Site Width in the RF1 Zone. Subdivision into more than two Lots may only be approved where the proposed subdivision:
 - a. is supported by one or more City Council approved Statutory Plans or City Council approved Policies; or
 - b. has a Site Width deemed by the Subdivision Authority to be in character with Lots on the same block.

41.2 Minimum Site Area Exceptions for Single Detached, Semi-detached and Duplex Housing

Bylaw 14750

December 12, 2007

1. The Development Officer shall not refuse an application for a Development

Permit for Single Detached Housing on a Site with a depth of at least 30.0 m and a width of at least 10.0 m, or Semi-detached Housing or Duplex Housing on a Site with a Site area of at least 470 m^2 and a width of at least 13.5 m only for the reason that the Site does not meet the minimum area and dimensions set out in this Bylaw, if:

- a. the Site in question is a lot, which was created prior to October 2, 1961;
- b. the Site in question is a lot approved by the Subdivision Authority; or
- c. in the case of Single Detached Housing within the RF4 Zone, the Site is within a Zone Outline Plan area or Area Structure Plan area and the subdivision creating the Site was approved by the Municipal Planning Commission prior to the effective date of Bylaw 6934, that being June 14, 1982.

Bylaw 15735 June 20, 2011 Bylaw 16180 September 10, 2012

42. General Regulations for Separation Space, Amenity Area And Setbacks

Bylaw 16733 July 6, 2015

- 1. A Separation Space, or Setback shall not be required below Grade, except that the Development Officer may require that a Yard, or any portion of it, be unobstructed and undisturbed below Grade in order to preserve existing vegetation, or to provide an adequate growing environment for any proposed or required Landscaping.
- 2. Setback requirements in any Zone apply to Accessory buildings or Structures, except those in Residential Zones, in which case subsection 50.3 applies.

43. Yards on Corner Sites and Double Fronting Sites in Residential Zones

- 1. In the case of a corner Site, the Front Yard shall be the Yard abutting the Front Lot Line, except:
 - a. in the case of a corner Site comprised of more than one lot, the Front Yard of the Site shall be taken on the same public roadway, other than a Lane, as the Front Yard of the Corner Lot; or
 - b. where the two boundaries of a corner Site are equal, the location of the Front Yard of the Site shall be determined by the Development Officer.
- 2. Notwithstanding clause (1) above, the Development Officer may require any corner Site to provide an additional Front Yard or Yards other than that required, having regard to the orientation and access of any development, and the Front Yard requirements of adjacent properties.

Bylaw 17831 November 28, 2016 Bylaw 17832 November 28, 2016

3. Double Fronting Sites shall have two Front Yards. The Development Officer may exercise their variance powers under Sections 11.2 and 11.3 to allow only one Front Yard on a Double Fronting Site, but may allow fewer than one Front Yard.

4. Double Fronting Sites shall have two Front Yards. The Development Officer may exercise his variance powers under subsection 11.3 and 11.4 to allow only one Front Yard on a Double Fronting Site, but may not allow fewer than one Front Yard.

Bylaw 15735 June 20, 2011 Bylaw 17422 November 16, 2015 Effective Date: December 1, 2015

44. Projection into Setbacks and Separation Spaces

The following features may project into a required Setback or Separation Space as provided for below:

- a. verandas, porches, eaves, shade projections, unenclosed steps, chimneys, belt courses, sills, together with any other architectural features which are of a similar character, provided such projections do not exceed 0.6 m in the case of Setbacks or Separation Spaces of 1.2 m or greater. Where unenclosed steps extend into Side Setbacks which are not used for vehicular access, such steps shall not exceed a Height of 1.0 m above Grade; and
 - b. eaves or similar architectural features on Accessory buildings provided that such projections do not exceed 0.6 m in the case of Setbacks or Separation Spaces of 1.2 m or greater, and 0.46 m for Setbacks or Separation Spaces of less than 1.2 m
- a. cantilevered projections with windows, such as bay, oriel or similar windows, or cantilevered projections without windows, provided that such projections do not exceed 0.6 m in the case of Setbacks or Separation Spaces. In all cases, a minimum distance of 0.6 m from the property line to the outside wall of such projection and all other portions of a Dwelling, including eaves, shall be maintained; and
 - b. where a cantilevered projection as specified in subsection 44(2)(a) above is proposed in a Side Setback, the length of any one projection shall not exceed a wall opening length of 3.1 m. In the case of more than one projection, the aggregate total shall not exceed one third of the length of that house side wall excluding attached Garage walls. In the case of a Corner Lot, this restriction is applicable only to the interior Side Setback and not the flanking Side Setback. This restriction shall not apply to projections into the Front or Rear Setback.

Bylaw 17831 November 28, 2016

- Platform Structures provided such projections do not exceed 2.5 m into a Front Setback;
 - b. Platform Structures provided such projections do not exceed 2.0 m into any other Setbacks or Separation Spaces with a depth of at least 4.0 m;
 - c. Platform Structures provided such projections do not exceed 0.6 m into any other Setbacks or Separation Spaces with a depth of less than 4.0 m; and
 - d. Notwithstanding subsection 44(3)(b) and subsection 44(3)(c), Platform

Edmonton Zoning Bylaw 12800

Structures 0.6 m or less in Height may be constructed to the Lot lines Abutting an interior Side Yard and Rear Yard.

Bylaw 17831 November 28, 2016

- 4. accessibility ramps may project without limits into a required Setback provided:
 - a. the ramp provides access to the main floor or lower level of the building;
 - b. in a Residential Zone:
 - i. the ramp is not located in a required 3.0 m Side Setback where there is no Lane Abutting the Site;
 - ii. the area of any landing is less than 3.6 m2; and
 - iii. the maximum ramp width is 1.2 m.
- 5. swimming pools, fish ponds, ornaments, flagpoles, or the like provided that swimming pools shall not be constructed within any Front Setback;
- 6. any loading space required under the provisions of this Bylaw, provided it shall not be in a Front Setback;
- 7. a Parking Area required under this Bylaw, provided that no Parking Area in any Zone shall be located within the Front Yard. This shall not prohibit the use of a Front Yard for Driveways; and
- 8. notwithstanding any other provisions of Section 44, projections and steps shall not be allowed where a minimum Side Setback of 3.0 m is required for vehicular access to the rear of the Site unless a minimum vertical clearance of 3.0 m is maintained from the finished Grade to the lowest point of the projection.

45. Objects Prohibited or Restricted in Residential Zones

Bylaw 17422 November 16, 2015 Effective Date: December 1, 2015

- 1. No person shall keep in any part of a Site in any Residential Zone:
 - a. any commercial vehicle, loaded or unloaded, having a maximum gross vehicle weight (G.V.W.R.) exceeding 4 600 kg;
 - b. more than one commercial vehicle having a maximum gross vehicle weight (G.V.W.R.) of 4 600 kg or less, for longer than is reasonably necessary while loading or unloading such vehicle.
- 2. For the purpose of subsection 45(1) a commercial vehicle means a vehicle that:
 - a. is intended or designed for commercial purposes; or
 - b. is used for commercial purposes.

Bylaw 15735 June 20, 2011

3. No person shall keep, in the Front Yard in any Residential Zone, or in the case of a corner Site, in the Front Yard or the required flanking Side Yard in any Residential Zone, any large Recreational Vehicle for any longer than is reasonably necessary to load or unload such vehicle.

- 4. Notwithstanding subsection 45.3, from April 1 through October 31 inclusive, on a residential Site with no rear Lane, large Recreational Vehicles may be parked to within 2.0 m of the interior edge of the sidewalk, or within 2.0 m of the curb if there is no sidewalk:
 - a. where vehicular access is solely available through the Front Yard; or
 - b. in the case of a corner Site, where vehicular access is solely available through the Front Yard or through the exterior flanking Side Yard,

Bylaw 17831 November 28, 2016

subject to the discretion of the Development Officer, who may exercise their variance power to decrease this minimum Setback requirement on a Site by Site basis, given the proximity and orientation of driveways, parking areas, buildings and other physical features which may affect sight lines and amenities on the subject property and on adjacent properties.

- 5. For the purposes of subsections 45.3 and 45.4, a "large Recreational Vehicle" shall include any motorhome, travel trailer, or fifth wheel trailer; any camper when it is not mounted on a truck, but placed on the ground, on a stand or otherwise stored; or any similar vehicles.
- 6. For the purposes of subsections 45.3 and 45.4, a "large Recreational Vehicle" shall not include: small utility trailers; camper van conversions; tent trailers; campers which are mounted in trucks; boats; snowmobiles; all-terrain vehicles; jet skis; or motorcycles and trailers to carry them.

Bylaw 15634

September 26, 2011

- 7. In the Front Yard of any Site in any Residential Zone, or in the case of a corner Site, in the Front Yard or the flanking Side Yard in any Residential Zone:
 - a. vehicles shall not be located on the landscaped portion of the Yard; and
 - b. vehicles shall only be allowed on a Driveway or within an attached or detached Garage.

Bylaw 16384

April 22, 2013

- 8. On a Site in a residential Zone, any component of a stationary mechanical system that:
 - a. emits noise or is designed to emit noise outside of a building that is audible on any Abutting Site in a residential Zone; and
 - b. is located on, or Abutting, a Site in a residential Zone that has a Site Width of less than 9.0 m;

shall only be located in the Rear Yard.

46. Amenity Area

- 1. Where required in any Zone, a development shall provide Amenity Area in accordance with the requirements of the Zone.
- 2. Amenity Area shall:

Bylaw 17831 November 28, 2016

a. with respect to Residential Uses, be located and designed to serve as space for the active or passive recreation and enjoyment of the occupants of a residential development; and

- b. with respect to Non-residential Uses, be located and designed to serve as space for the active or passive recreation and enjoyment of the public so as to maximize the accessibility and use of the Area by the public during the hours which the development is open to the public. Access to the Amenity Area shall be at no cost to the public.
- 3. Amenity Area may include:

Bylaw 17556 March 14, 2016 Bylaw 17831 November 28, 2016

- a. with respect to Residential Uses, patios, balconies with a minimum depth of 2.0 m, Rooftop Terraces, communal lounges and Recreational Facilities and other areas within the Site which are of the nature described in clause (2)(a) above; and
- b. with respect to Non-Residential Uses, courtyards, interior landscaped open spaces, arcades, plazas, atriums, public seating areas and other areas within the Site which are of the nature described in clause (2)(b) above.
- 4. Required Amenity Area may be located:

Bylaw 15735 June 20, 2011 Bylaw 17831 November 28, 2016

- a. with respect to Residential Uses, within any Yard, other than a Front Yard; and
- b. with respect to Non-Residential Uses, within any Yard.
- 5. Required Amenity Area may be located within a required Separation Space, but only if it is intended for the private use of the Dwelling for which the Separation Space is provided.

Bylaw 16733 July 6, 2015

6. Where landscaped space at Grade on the Site is in excess of 30% of the Site area, the excess may be included in the required residential Amenity Area.

47. Private Outdoor Amenity Area

- 1. Where required in any Zone, a development shall provide Private Outdoor Amenity Area in accordance with the requirements of the Zone.
- 2. Private Outdoor Amenity Area shall be designed for the occupants of a specific Dwelling, and shall be provided immediately adjacent to, and with direct access from, the Dwelling it is to serve. It shall be landscaped and surfaced for convenient use for outdoor activities.
- 3. Private Outdoor Amenity Area shall be screened in a manner which prevents viewing into a part of it from any adjacent areas at a normal standing eye level. When such screening would impair a beneficial outward and open orientation of view, and there is no adverse effect on the privacy of the Private Outdoor Amenity Area, the extent of screening may be reduced.

Bylaw 15735 June 20, 2011 Bylaw 16733 July 6, 2015

- 4. Private Outdoor Amenity Area may be provided above Grade, and may be located within any Yard other than a required Front Yard.
- 5. Neither the width nor the length of any Private Outdoor Amenity Area shall be less than 4.0 m, except that if it is provided above the first Storey the minimum dimensions shall be 3.0 m.
- 6. Private Outdoor Amenity Area may be located within a required Separation Space, but only if the Amenity Area is intended for the use of the Dwelling for which the Separation Space is provided.

48. Separation Space

48.1 Separation Space: General

- 1. Where required in any Zone, any residential or residential-related development shall provide Separation Space in accordance with this Section 48.
- 2. Except as provided for elsewhere in this Section 48, the Separation Space shall be contained fully within the Site of the proposed development unless otherwise specified in the applicable Land Use Zone.

Bylaw 17052

July 6, 2015

- 3. The minimum Separation Space in front of any windows, entry or similar opening shall be applied along the full length and Height of the exterior wall of the room in which the particular opening or window is located, and it shall be measured horizontally outward from, and at right angles to, that exterior wall.
- 4. Except as provided for elsewhere in this Section, the specified Separation Space shall be free of buildings and public roadways.

Bylaw 14934

June 16, 2008

- 5. The minimum separating distance between two Dwellings shall be equal to the sum of the minimum Separation Spaces for the opposite windows and openings, except as provided in subsection 48.3(2) and Section 48.4(2).
- 6. In the event that buildings are not parallel, or diagonal views between opposite windows and openings in different Dwellings become critical, the Separation Space requirements may be increased or reduced by the Development Officer.
- 7. Notwithstanding these regulations, the Development Officer may exercise variance power to reduce Separation Space where other design solutions offer equivalent daylight, sunlight, ventilation, quiet, visual privacy and views.

Bylaw 15735 June 20, 2011

8. A required Separation Space may be provided wholly or partly within a Setback

48.2 Principal Living Room Window

Bylaw 17052

July 6, 2015

1. In front of a Principal Living Room Window, a Separation Space, with a minimum depth of 7.5 m or half the Height of any wall opposite the said Window, whichever is greater, to a maximum of 10.0 m shall be provided.

Edmonton Zoning Bylaw 12800

2. The following facilities or activity areas may be located within a required Separation Space adjacent to a Principal Living Room Window where a Privacy Zone of at least 4.5 m is provided between the window and facility/activity area:

Bylaw 14750 December 12, 2007

a. local public roadway including a Lane;

Bylaw 17973 April 24, 2017

- b. Walkway;
- c. on-site roadway;
- d. on-site parking area;
- e. on-site Amenity Area; and
- f. Accessory buildings.

This Privacy Zone shall be measured from the window to the nearest edge of the specified activity area. For local public roadways, the Privacy Zone shall be measured from the Window to the edge of the sidewalk or to the space reserved for a future sidewalk.

3. Where the sill of a Principal Living Room Window is at least 2.0 m above the elevation of the exterior area immediately outside the Window for a distance of at least 4.5 m out from the Window, no minimum Privacy Zone is required.

Bylaw 15036

February 2, 2009

4. No minimum Privacy Zone is required for Garden Suites or Garage Suites at-Grade.

48.3 Habitable Room Window

Bylaw 17052

- July 6, 2015
 - 1. In front of a required Habitable Room Window other than the Principal Living Room Window, a Separation Space, with a minimum depth of 5.0 m or half the Height of any wall opposite the said Window, whichever is greater, to a maximum of 7.5 m shall be provided.
 - 2. Where a Habitable Room Window on a building of two Storeys or less directly faces a Blank Wall of an adjacent building also of two Storeys or less, the minimum separating distance may be reduced to 3.0 m.
 - 3. The following facilities or activity areas may be located within a required Separation Space adjacent to a Habitable Room Window where a Privacy Zone of at least 4.5 m is provided between the window and facility/activity area:
 - a. local public roadway other than a Lane;

Bylaw 17973 April 24, 2017

- b. Walkway;
- c. on-site roadway;
- d. on-site parking area;
- e. on-site Amenity Area; and

f. Accessory buildings.

This Privacy Zone shall be measured from the window to the nearest edge of the specified activity area. For local public roadways, the Privacy Zone shall be measured from the Window to the edge of the sidewalk or to the space reserved for a future sidewalk.

Bylaw 16733 July 6, 2015

- 4. Where Habitable Room Windows face onto exterior corridors or access ways for Dwellings located above Grade, the Development Officer may modify the Privacy Zone requirements of clause (3) above.
- 5. Where the sill of a Habitable Room Window is at least 2.0 m above the elevation of the exterior area immediately outside the Window for a distance of at least 3.0 m out from the Window, no minimum Privacy Zone is required.

Bylaw 15036

February 2, 2009

6. No minimum Privacy Zone is required for Garden Suites or Garage Suites at-Grade.

48.4 Non-habitable Room Windows, Non-required Habitable Room Windows, Entries and Blank Walls

1. In front of a Non-habitable Room Window, a Non-required Habitable Room Window, an Entry or a Blank Wall, a Separation Space with a minimum depth of 1.2 m plus 0.3 m for each additional Storey above the first Storey to a maximum of 3.0 m shall be provided.

Bylaw 17052 July 6, 2015

2. Where two Blank Walls face one another, the required minimum Separation Space shall be calculated from only one of the Blank Walls. Where the two Blank Walls are of different Heights, the Separation Space shall be calculated from the Blank Wall having the greater Height.

Bylaw 15635 January 31, 2011 Bylaw 17727 August 22, 2016

49. Fences, Walls, Gates and Privacy Screening in Residential Zones

- 1. Fences, walls and gates
 - a. The regulations contained within Section 49.1 of this Bylaw apply to:
 - i. the Height of the material used in the construction of a Fence, wall, or gate, such as but not limited to boards, panels, masonry, ornamental iron, and chain link, plus any additional elements used for screening, such as, but not limited to, lattice.
 - b. Notwithstanding subsection 49(1)(a), the regulations for Fences, walls, and gates contained within this Section do not apply to the Height of the posts or other supporting material used to anchor the Fence, wall, or gate.
 - c. The Height of a Fence, wall, or gate shall be measured from the general ground level 0.5 m back from the property line of the Site on which the Fence, wall, or gate is to be constructed.

- d. On an Interior Site, the Height of a Fence, wall, or gate shall not exceed:
 - i. 1.2 m for the portion of the Fence, wall, or gate constructed in the Front Yard, and
 - ii. 1.85 m in all other Yards.
- e. On a Corner Site, the Height of a Fence, wall, or gate shall not exceed:
 - i. 1.2 m for the portion of the Fence, wall, or gate constructed in the Front Yard,
 - ii. 1.2 m for the portion of the Fence, wall, or gate situated between the flanking Side Lot Line and the foremost side Façade of the principal structure, and extending from the Front Lot Line to the Rear Lot Line, and
 - iii 1.85 m in all other Yards.
- f. In the case where the permitted Height of a Fence, wall, or gate is 1.2 m, the Development Officer may vary the Height of the Fence, wall, or gate to a maximum of 1.85 m, in order to provide additional screening from public roadways or incompatible adjacent Uses,
- g. In the case where the permitted Height of a Fence, wall, or gate is 1.85 m, the Development Officer may vary the Height of the Fence, wall, or gate to a maximum of 2.44 m, in order to provide additional screening from public roadways or incompatible adjacent Uses,
- h. Notwithstanding subsection 49.1(f) and subsection 49.1(g) of this Bylaw, in the case of Double Fronting Sites, the Development Officer may grant a variance to allow a Fence, wall, or gate of up to 1.85 m in Height in one of the Front Yards, and allow a Fence, wall, or gate of up to 2.44 m in Height in the other Front Yard, having regard to the location of Fences, walls, and gates in the surrounding area and the requirement for screening.
- 2. Privacy Screening
 - a. The regulations contained within Section 49.2 of this Bylaw apply to:
 - i. the Height of the material used in the construction of Privacy Screening such as but not limited to lattice, wooden or masonry walls, parapet walls or translucent glass.
 - b. Notwithstanding subsection 49(2)(a), the regulations for Privacy Screening contained within this Section do not apply to the Height of the posts or other supporting material used to anchor the Privacy Screening.
 - c. Privacy Screening, excluding vegetative screening, constructed on a Platform Structure located within a Front Yard, required Side Setback or within 2.5 m of a Rear Lot Line shall not exceed 1.2 m in Height, and 1.85 m in Height in all other Yards, when measured from the surface of a Platform Structure.
 - d. Privacy Screening, excluding vegetative screening, constructed on a Rooftop Terrace shall not exceed 1.5 m in Height, when measured from the surface of a Rooftop Terrace.
 - e. Privacy Screening, excluding vegetative screening, constructed on a Rooftop Terrace shall conform with the Stepback regulations of Section 61 of this Bylaw.

- f. The Height of Privacy Screening constructed at ground level shall be measured from the average ground level 0.5 m back from the Privacy Screening.
- g. On an Interior Site, the Height of Privacy Screening, excluding vegetative screening, constructed at ground level, shall not exceed:
 - i. 1.2 m for the portion of the Privacy Screening constructed in the Front Yard, and
 - ii. 1.85 m in all other Yards.
- h. On a Corner Site, the Height of Privacy Screening, excluding vegetative screening, constructed at ground level, shall not exceed:
 - i. 1.2 m for the portion of the Privacy Screening constructed in the Front Yard,
 - ii. 1.2 m for the portion of Privacy Screening situated between the flanking Side Lot Line and the foremost side Façade of the principal structure, and extending from the Rear Lot Line to the Front Lot Line, and
 - iii 1.85 m in all other Yards.
- i. In the case where the permitted Height of Privacy Screening is 1.2 m, the Development Officer may vary the Height of Privacy Screening to a maximum of 1.85 m, in order to prevent visual intrusion and provide additional screening from adjacent properties.
- j. In the case where the permitted Height of Privacy Screening is 1.85 m, the Development Officer may vary the Height of Privacy Screening to a maximum of 3.05 m, in order to prevent visual intrusion and provide additional screening from adjacent properties.
- k. Notwithstanding subsection 49.2(i) and subsection 49.2(j) of this Bylaw, in the case of Double Fronting Sites, the Development Officer may grant a variance to allow Privacy Screening, excluding vegetative screening, of up to 1.85 m in Height in one of the Front Yards, and allow Privacy Screening, excluding vegetative screening, of up to 3.05 m in Height in the other Front Yard, having regard to the location of Fences, walls, gates and Privacy Screening in the surrounding area and the requirement for screening.";

50. Accessory Uses and Buildings

50.1 Accessory Uses and Buildings: General

1. A Use shall be Accessory to a Permitted or Discretionary Use which is a principal Use on the Site, if such Use complies with the definition of Accessory in this Bylaw. Notwithstanding the foregoing, Accessory parking may be on the same Site as the principal Use or comply with subsection 54.2(2) of this Bylaw.

Bylaw 16733 July 6, 2015

2. Accessory Uses and buildings are permitted in a Zone when Accessory to a principal Use which is a Permitted Use in that same Zone and for which a Development Permit has been issued.

Bylaw 16733 July 6, 2015

3. Accessory Uses and buildings are discretionary in a Zone when Accessory to a

Edmonton Zoning Bylaw 12800

principal Use which is a Discretionary Use in that same Zone and for which a Development Permit has been issued.

Bylaw 16945 September 22, 2014 Bylaw 16733 July 6, 2015 Bylaw 17422 November 16, 2015 Effective Date: December 1, 2015 Bylaw 17831 November 28, 2016

4. Where any building or structure on a Site is attached to a principal building on the Site by a roof, an open or enclosed structure above Grade, a floor or a foundation greater than 1.0 m above Grade, it is a part of the principal building and is not an Accessory building.

Bylaw 15735 June 20, 2011 Bylaw 16945 September 22, 2014

> 5. An Accessory building or structure on a corner Site or a Double Fronting Site, in any Zone, shall be subject to the Front Setback requirements for the Site as determined by Section 43 of this Bylaw.

Bylaw 13228 December 5, 2002

> 6. Notwithstanding the foregoing, no Sign may be approved as an Accessory Use. Signs may only be approved as a Use if they are listed as a Use in a Direct Control Provision or if they are a Permitted or Discretionary Use in the Zone.

50.2 Accessory Buildings in Non-residential Zones

Bylaw 14679 August 28, 2007 Bylaw 16945 September 22, 2014

- 1. In any Zone other than a Residential or a Natural Area Zone, an Accessory building or structure is subject to the Development Regulations for that Zone.
- 2. Notwithstanding subsection 50.2(1), an Accessory building or structure on a Site in a Non-residential Zone which abuts a Site in a Residential Zone shall not be less than 1.5 m from the boundary of the Site in the Residential Zone.

50.3 Accessory Buildings in Residential Zones

In a Residential Zone:

Bylaw 14750 December 12, 2007 Bylaw 15036 February 2, 2009 Bylaw 16945 September 22, 2014 Bylaw 17247 June 22, 2015

1. an Accessory building or structure shall not be used as a Dwelling, except where it contains a Garage Suite or Garden Suite in accordance with Section 87, or a Blatchford Lane Suite in accordance with Section 997.

Bylaw 14757 March 10, 2008 Bylaw 16945 September 22, 2014 Bylaw 17247 June 22, 2015 Bylaw 16733 July 6, 2015

- 2. an Accessory building or structure shall not exceed 4.3 m in Height, except:
 - a. as provided in the RPLt, RF4t, RF5t, TSDR, TSLR, BRH, BLMR, and BMR Zones, where the maximum Garage Height shall not exceed 5.0 m;
 - b. in the case of a Garage containing a Garage Suite where listed as a Permitted or Discretionary Use, where the Height shall be in accordance with Section 87.
 - c. in the case of a Garage containing a Blatchford Lane Suite, where the Height shall be in accordance with Section 997; and
 - d. as provided in subsections 50.4, 50.5.

Bylaw 15036 February 2, 2009 Bylaw 15632 December 13, 2010 Bylaw 16945 September 22, 2014

- 3. the Site Coverage of Accessory buildings, with or without a Garage Suite, or structure shall:
 - a. not exceed 12%, unless a different standard is prescribed within the regulations contained within the relevant Zone; and
 - b. notwithstanding subsection 50.3(3)(b), the maximum Site Coverage of Accessory buildings may be increased only where a detached Garage and a Garden Suite or a detached Garage and a Garage Suite (at Grade) are both developed on the same Site, in accordance with the following:
 - i. the total maximum Site Coverage of Accessory buildings may not exceed 18%;
 - ii. the total maximum Site Coverage including Accessory Buildings and the principal Dwelling shall not exceed the total maximum Site Coverage as prescribed by the regulations of the Zone.

Bylaw 16488 July 2, 2013 Bylaw 16945 September 22, 2014

4. Accessory buildings and structures shall be located on an Interior Site as follows:

Bylaw 15735 June 20, 2011 Bylaw 16945 September 22, 2014

a. an Accessory building or structure shall be located not less than 18.0 m from the Front Lot Line, unless it complies with the Setback requirements for a principal building;

Bylaw 14750 December 12, 2007 Bylaw 15735 June 20, 2011 Bylaw 16945 September 22, 2014 Bylaw 17422 November 16, 2015 Effective Date: December 1, 201 Bylaw 17727 August 22, 2016

> b. an Accessory building or structure shall be located not less than 0.9 m from the Side Lot Line, except where it is a mutual Garage erected on the common property line to the satisfaction of the Development Officer, or where a Garage is placed on the common property line in accordance with the provisions of the RPL Zone, or where the Accessory building does not exceed the permitted Fence Height or in the case of Garage Suites, where the minimum Side Setback shall be in accordance with Section 87.

Bylaw 16945 September 22, 2014 Bylaw 17422 November 16, 2015 Effective Date: December 1, 2015

c. an Accessory building or structure shall be located not less than 0.9 m from a principal building and any other Accessory building or structure;

Bylaw 16488 July 2, 2013 Bylaw 16945 September 22, 2014 d. subject to subsection 50.3(4)(e) below, an Accessory building or structure which exceeds 1.85 m in Height shall be located at not less than 0.6 m from the Rear Lot Line: Bylaw 14444 May 1, 2007 Bylaw 14750 December 12, 2007 Bylaw 16945 September 22, 2014 e. where the Accessory building is a detached Garage and where the vehicle doors of the detached Garage face a Lane abutting the Site, no portion of the Garage shall be located less than 4.88 m from the Rear Lot Line, except in the following cases: Bvlaw 15632 December 13, 2010 on any Site governed by the RPL, RF5, RF6 or UCRH Zone, the i. minimum distance from the Rear Lot Line to a detached Garage where the vehicle doors face the Lane shall be 2.75 m; on any Site zoned RF4 that has a Site width of less than 10.4 m, the ii. minimum distance from the Rear Lot Line to a detached Garage where the vehicle doors face the Lane shall be 2.75 m; Bylaw 16945 September 22, 2014 iii. those lots within the Mature Neighbourhood Overlay, where the regulations in Section 814.3 shall apply;

iv. if the principal building was developed before October 2, 1961, this distance may be reduced, provided that the placement of the proposed Garage is consistent with the placement of other existing Garages in the same block.

Bylaw 17247 June 22, 2015

> v. on any Site governed by the BRH Zone, the minimum distance from the Rear Lot Line to a detached Garage where the vehicle doors face the Lane shall be 1.2 m.

Bylaw 16945 September 22, 2014 5. Acce

Accessory buildings and structures shall be located on a corner Site as follows:

Bylaw 15735 June 20, 2011 Bylaw 16945 September 22, 2014

- a. in addition to the provisions of subsection 50.3(4)(b), and subject to subsection 50.3(5)(b), the distance between an Accessory building and the lot line running parallel to any flanking public roadway, other than a Lane, shall not be less than the Side Setback required for the principal building; and
- b. where an Accessory building is a detached Garage, and where the vehicle doors of the detached Garage face any flanking public roadway other than a Lane, the distance between the Garage and the lot line running parallel to that flanking public roadway shall not be less than 4.5 m. If the principal building was developed before October 2, 1961, the distance may be reduced, if the placement of the proposed Garage is consistent with the placement of other existing Garages in the same block.

50.4 Accessory Buildings in the (NA) Natural Areas Protection Zone

Bylaw 14934 June 16, 2008 Bylaw 16945 September 22, 2014 Bylaw 16733 July 6, 2015 Bylaw 17422 November 16, 2015 Effective Date: December 1, 2015

1. Purpose of the Accessory building.

In accordance with the Natural Area Management Plan for a specific Natural Area, an Accessory building can only be constructed for the specific purpose of servicing the Natural Area.

2. Size of the Accessory building

Bylaw 17052 July 6, 2015 Bylaw 16733 July 6, 2015

- a. An Accessory building shall not exceed 4.0 m nor in Height.
- b. An Accessory building floor area shall not exceed 15 m².

50.5 Satellite Signal Receiving Antenna

Bylaw 16945 September 22, 2014

- 1. A Satellite Signal Receiving Antenna shall, except as is provided in subsection 50.5(4):
 - a. be a free-standing, ground-mounted unit;
 - b. be located in a Rear Yard only;
 - c. be located so that no portion, when rotated, is within 0.9 m of any lot line, with the exception that no portion, when rotated, shall be closer than 4.5 m to a lot line abutting a flanking public roadway, other than a Lane;

Bylaw 17422 November 16, 2015 Effective Date: December 1, 2015

> d. be limited to a maximum Height of 5.0 m. For the purpose of this subsection 50.5 only, the maximum Height of a Satellite Signal Receiving Antenna shall be determined by measuring from the point at which the main support enters the typical ground surface, to the highest point of the Satellite Signal Receiving Antenna, resting in its highest possible position; and

Bylaw 16733 July 6, 2015

- e. form part of the calculation of total Site Coverage for Accessory structures, to be calculated using the area of the dish circumference.
- 2. A Satellite Signal Receiving Antenna shall not be illuminated, nor shall it have any advertising words or graphics displayed on it.
- 3. A Satellite Signal Receiving Antenna shall be Landscaped to screen the base of the antenna and reduce the negative visual impact on adjacent properties.

Bylaw 16488 July 2, 2013 Bylaw 16945 September 22, 2014

4. Notwithstanding subsection 50.5 (1):

Bylaw 17422 November 16, 2015 Effective Date: December 1, 2015

- a. the Development Officer shall allow a Satellite Signal Receiving Antenna to be mounted on the roof of a non-residential building or on the roof of Apartment Housing containing more than 12 Dwellings, provided that the Satellite Signal Receiving Antenna complies with the provisions of subsections 50.5(4), 50.5(5), and 50.5(6); and
- a roof-mounted Satellite Signal Receiving Antenna shall be allowed where the applicant can demonstrate that a ground-mounted unit would prohibit adequate reception of broadcasts. The impediments to the reception of broadcasts by a typical free-standing, ground-mounted unit shall be clearly identified on a diagram or Site plan, provided in accordance with subsection 13.2 of this Bylaw;

Bylaw 16945 September 22, 2014

5. In the case of a roof-mounted Satellite Signal Receiving Antenna allowed pursuant to subsection 50.5(4)(a), an antenna may exceed the Height of the building on which it is mounted, provided that the maximum Height shall not be greater than that provided in the regulations of the Zone governing the Site.

Bylaw 16945 September 22, 2014

- 6. In the case of any roof-mounted Satellite Signal Receiving Antenna which is allowed by the Development Officer pursuant to subsection 50.5(4)(b), a Satellite Signal Receiving Antenna shall:
 - a. if mounted on any other Accessory structure, have a maximum Height of 10.0 m;

Bylaw 16945 September 22, 2014

- b. if mounted on the principal building, have a maximum Height of 11.5 m at its highest point, but in no case shall the Height of the antenna exceed the highest point of the principal building; and
- c. not be visible from the Front Yard of the Site.

50.6 Amateur Radio Antenna and Support Structure

Bylaw 16945

September 22, 2014

- 1. An Amateur Radio Antenna and Support Structure shall:
 - a. be a free-standing, ground-mounted unit;
 - b. be located in a Rear Yard only;
 - c. be located so that no portion is within 0.9 m of any lot line, except that, on a Corner Lot, no portion shall be closer than 4.5 m to any lot line abutting a flanking public roadway, other than a Lane;
 - d. be limited to a maximum Height of 18.0 m at its highest point. For the purpose of this subsection 50.6 only, the Height of a ground-mounted Amateur Radio Antenna and Support Structure shall be determined by measurement from the point at which the support structure enters the typical ground surface, to the top of the antenna at its highest position; and
 - e. not be illuminated, nor shall it have attached to it any advertising, graphics or flags or other elements unrelated to its function as a component of a radio signal transmitting and receiving device.

Bylaw 16733 July 6, 2015

- f. where applicable, be in accordance with the most current City Policy C471 Policy for Siting Telecommunications Facilities.
- 2. An Amateur Radio Antenna and Support Structure shall not be illuminated, nor shall it have attached to it any advertising, graphics, flags or other elements unrelated to its function as a component of a radio signal transmitting.

Bylaw 17422 November 16, 2015 Effective Date: December 1, 2015

> 3. Landscaping shall be provided around the base of an Amateur Radio Antenna and Support Structure to screen the base of the structure and reduce the negative visual impact on adjacent properties, to the satisfaction of the Development Officer.

Bylaw 17422 November 16, 2015 Effective Date: December 1, 2015

4. Notwithstanding subsection 50.5(1) of this Bylaw, a roof-mounted unit shall be allowed, where the applicant can demonstrate that a ground-mounted unit would prohibit adequate transmission or reception of radio signals. The Amateur Radio Antenna and Support Structure of a roof-mounted unit shall be installed on the roof of a building to a maximum combined Height of 18.0 m from the typical ground surface to its highest point.

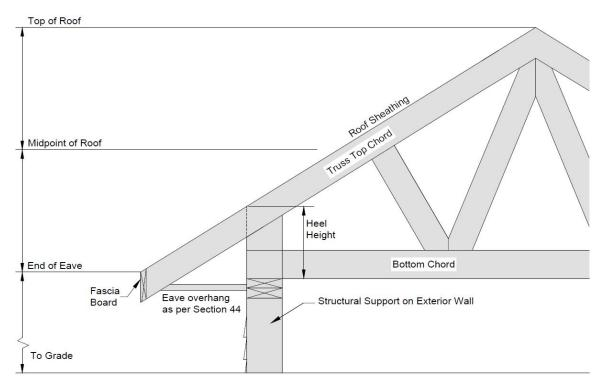
51. Lighting of Sites

Any outdoor lighting for any development shall be located and arranged so that no direct rays of light are directed at any adjoining properties, or interfere with the effectiveness of any traffic control devices.

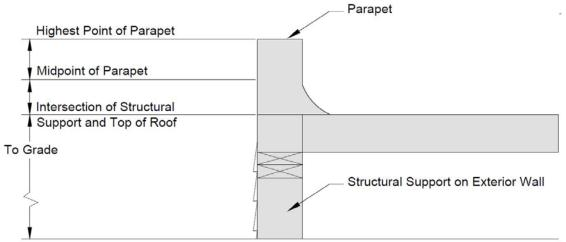
Bylaw 17062 July 6, 2015

52. Height and Grade

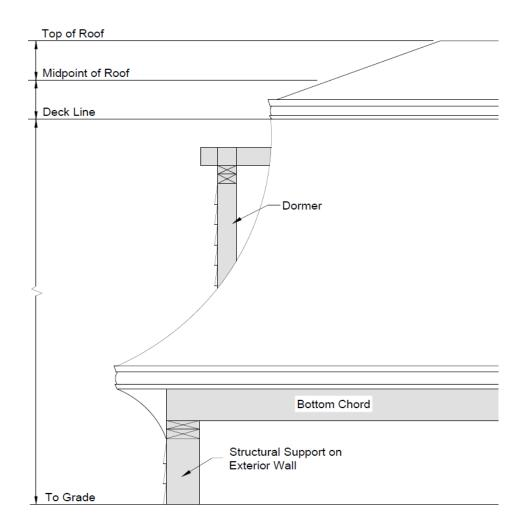
- 1. The Development Officer shall calculate building Height by determining the roof type, and applying the following:
 - a. For hip and gable roof types Height shall be determined by measuring from the horizontal plane through Grade to the midpoint of the highest roof. The midpoint is determined to be between the end of the eave (intersection of the fascia board and the top of the roof sheathing, or less, in accordance with Section 44), and the top of the roof; or

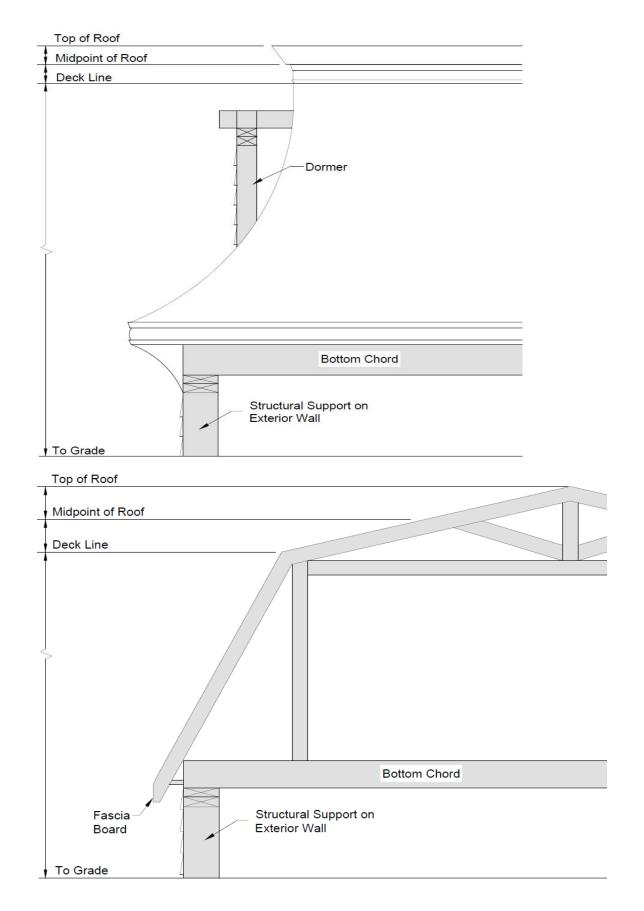


b. For the flat roof type, Height shall be determined by measuring from the horizontal plane through Grade to the midpoint of the highest parapet, provided the resulting top of the parapet is no more than 0.4 metres above the maximum Height allowed in the zone or overlay; or



c. For mansard and gambrel roof types, Height shall be determined by measuring from the horizontal plane through Grade to the midpoint of the highest roof. The midpoint is determined to be between the deck line and the top of the roof; or





- d. For all other roof types, including saddle, dome, dual-pitch, shed, butterfly or combination roofs, the Development Officer shall determine Height by applying one of the previous three types that is most appropriate for balancing the development rights and the land use impact on adjacent properties.
- 2. In determining whether a development conforms to the maximum Height permissible in any Zone, the following regulations shall apply:
 - a. in any Zone other than a Residential Zone, the following features shall not be considered for the purpose of Height determination: chimney stacks, either free-standing or roof mounted, steeples, belfries, domes, or spires, monuments, elevator housings, roof stairways, entrances, water or other tanks, ventilating equipment, skylights, fire walls, plumbing stacks, receiving or transmitting structures, masts, flag poles, clearance markers or other similar erections.
 - b. in any Residential Zone, those features specified in subsection 52.2(a) shall not be considered for the purpose of Height determination, except that the maximum Height of receiving or transmitting structures, where these are Satellite Signal Receiving Antennae or Amateur Radio Antennae and Support Structures, shall be calculated in accordance with the regulations of subsections 50.5 and 50.6, respectively, of this Bylaw. The maximum Height for all other receiving or transmitting structures, other than those which may normally be required for adequate local television reception, shall be the maximum Height in the Zone, and not the maximum Height for Accessory buildings in Residential Zones specified in subsection 50.3(2).
 - c. Where the maximum Height as determined by Section 52.1 is measured to the midpoint, the ridge line of the roof shall not extend more than 1.5 m above the maximum permitted building Height of the Zone or overlay, or in the case of a Garage Suite the maximum permitted building Height in accordance with Section 87 of this Bylaw.
- 3. An applicant shall submit, for any Development Permit to construct, rebuild or increase the Height of a structure, a grading plan that shows the elevation of the Site at each corner of the Site before and after construction;
- 4. The Development Officer shall determine Grade by selecting, from the methods listed below, the method that best ensures compatibility with surrounding development:
 - a. if the applicant can show by reference to reliable topographical maps that the elevation of the Site varies by no more than one meter in 30 lineal meters, the Development Officer may determine Grade by calculating the average of the highest and lowest elevation on the Site;
 - b. the Development Officer may determine Grade by calculating the average of the elevation at the corners of the Site prior to construction as shown on the applicant's grading plan;
 - c. the Development Officer may determine Grade by calculating the average elevation of the corners of the buildings on all properties abutting the Site or separated from the Site by a Lane;
 - d. for a Site where the highest geodetic elevation at a corner of the front property line is greater than the lowest geodetic elevation at a corner of the rear property line by 2.0 m or more, the Development Officer may

determine Grade by calculating the average elevation of the front corners of the Lot, and along the side property lines a distance equal to the minimum front Setback in the underlying Zone from the front property line. This method is intended for small scale development with a single Principal building and is not intended to be used for Multi-unit Project Developments; or

- e. the Development Officer may use his variance power to determine Grade by a method other than the ones described in subsection 52.4. If so, this shall be a Class B Discretionary Development.
- 5. The applicant shall submit all information the Development Officer requires to determine Grade by the method the Development Officer chooses.

53. Access to Sites

Bylaw 16032 March 12, 2012

1. All access locations and curb crossings shall require the approval of Transportation Services.

Bylaw 15634 September 26, 2011 Bylaw 16032 March 12, 2012

2. No person shall construct an access or egress for vehicles from a Site to a public roadway, if the public roadway, in the opinion of Transportation Services, carries or shall carry a heavy traffic volume or such access or egress would create an unnecessary traffic hazard, unless there is no other practical method of vehicular access to the Site and a turning space is provided on the Site connected to the access or egress, so that every vehicle leaving the Site by the egress shall face the public roadway which the access or egress.

Bylaw 16032 March 12, 2012

3. Where the Site abuts a Lane, vehicular access to the loading space shall be provided from the Lane unless otherwise authorized by Transportation Services.

54. Parking, Loading and Passenger Drop-off

54.1 Off-street Parking and Loading Regulations

- 1. Applicability and Exceptions
 - a. When any development takes place on any Site, off-street parking and loading facilities for each building type or Use, including Accessory Uses, shall be provided and maintained in accordance with the regulations and standards of this Bylaw.
 - b. Notwithstanding the above, the regulations contained within this Section shall not apply to buildings or Uses existing at the time of the adoption of this Bylaw, except that:
 - i. where any building or structure undergoes an increase in Floor Area due to addition or external renovation, off-street parking, including parking for the disabled and visitors, shall be increased to equal or exceed the off-street parking requirements resulting from application

of the provisions of this Bylaw to the entire building, structure or Use as modified in size:

Bylaw 17831 November 28, 2016

ii.

where any building or Use undergoes a change of Use, intensity of Use or capacity and the change results in an increase in the parking requirements, the off-street parking, including parking for the disabled and visitors, shall be increased to equal or exceed the offstreet parking requirements resulting from application of the provisions of this Bylaw to the entire building, structure or Use as modified in Use; and

- iii. where off-street parking facilities or loading facilities are provided when not required, the location, design and operation of such facilities shall comply with all the regulations of this Bylaw.
- c. All required parking and loading facilities shall only be used for the purpose of accommodating the vehicles of clients, customers, employees, members, residents or visitors in connection with the building or Use for which the parking and loading facilities are provided, and the parking and loading facilities shall not be used for driveways, access or egress, commercial repair work, display, sale or storage of goods of any kind.
- 2. General Requirements

Bylaw 16488 July 2, 2013

- a. Where provision of off-street vehicular parking, Garage spaces, Bicycle Parking or loading spaces is required by this Bylaw with the exception of Single Detached Housing, Duplex Housing, and Semi-detached Housing, a plan of the proposed Site layout shall be included with the Development Permit Application. The Site plan must be drawn to scale and must clearly illustrate the lot size and configuration, building locations, site access, parking and loading spaces, on-site circulation and any other details relevant to the review of the development proposal.
- b. The number of off-street vehicular parking spaces, Bicycle Parking spaces and loading spaces required for any Use is specified in Schedule 1, Schedule 2 and Schedule 3 respectively.

Bylaw 17831 November 28, 2016

- c. Where Schedules 1, 2 and 3 do not clearly define regulations for a particular development, the single Use or combination of Uses most representative of the proposed development shall be used by the Development Officer to determine the vehicular parking, Bicycle Parking and loading requirements.
- d. Where the total number of vehicular parking spaces, Bicycle Parking spaces or loading facilities is determined by reference to a unit such as the number of seats or Floor Area, the next higher whole number shall be required where the calculation results in a fractional number of required spaces.

Bylaw 15634 September 26, 2011

e. Except as otherwise provided for in this Bylaw, parking spaces, not including Driveways, that are required in accordance with the minimum

standards of this Bylaw shall be located in accordance with the following:

- i. parking spaces shall not be located within a Front Yard; and
- ii. on a Corner Lot in a Residential Zone, parking spaces, in addition to complying with the other provisions of this Bylaw, shall not be located within the Side Yard abutting the flanking public roadway, other than a Lane. Where the amount of parking provided on a Corner Lot is in excess of the minimum requirements of this Bylaw, the Development Officer shall have the discretion to allow such additional spaces within a Side Yard flanking a public roadway, other than a Lane.
- f. Unless otherwise specified in this Bylaw, no required parking spaces shall be provided as Tandem Parking.

Bylaw 17831 November 28, 2016

- g. The Development Officer may use their variance power to relax the vehicular parking requirements in Schedule 1, the Bicycle Parking requirements in Schedule 2 and the loading requirements in Schedule 3, however such a variance shall only be considered in cases where the nature of the Use, the size of the Site, or other physical constraints result in a situation where the requirements cannot be met on-site without unnecessary hardship or practical difficulties.
- h. In the case of the multiple Use of a Site, the Development Officer shall calculate the vehicular parking, Bicycle Parking and total off-street loading requirement for each individual Use and the total shall be deemed to be the required vehicular parking, Bicycle Parking or off-street loading for the Site, unless the applicant can demonstrate that there is complementary use of the parking or loading facilities which would warrant a reduction in the requirements. Where such reduction is made, this shall be considered a variance and the Development Officer shall state the reduction and the reasons for it on the Development Permit.
- 3. Parking for People with Disabilities
 - a. Parking spaces for the disabled shall:
 - i. be provided in accordance with the Alberta Building Code in effect at the time of the Development Permit application, for which no discretion exists;
 - ii. be included, by the Development Officer, in the calculation of the applicable minimum parking requirement; and
 - iii. be identified as parking spaces for the disabled through the use of appropriate signage, in accordance with Provincial standards.

Bylaw 17116 April 13, 2015 Bylaw 17422 November 16, 2015 Effective Date: December 1, 2015 Bylaw 17973 April 24, 2017

4. The Front Yard of any at Grade Dwelling in any Residential Zone, or in the case of a corner Site, either the Front Yard or the flanking Side Yard in any Residential Zone, may include a maximum of one Driveway. The Driveway shall:

- a. lead directly from the roadway to the Garage or Parking Area;
- b. for a Garage or Parking Area with one parking space, have a maximum width of 4.3 m, or the width of the Garage or Parking Area, whichever is the lesser;
- c. For a Garage or Parking Area with two or more parking spaces, have a maximum width that shall be calculated as the product of 3.7 m multiplied by the total number of adjacent side-by-side parking spaces contained within the Garage or Parking Area, or the width of the Garage or Parking Area, whichever is the lesser; and
- d. for a Site Zoned RF1 and less than 10.4 m wide, have a maximum width of 4.3 m.

Bylaw 17973 April 24, 2017

 For Residential and Residential-Related Uses, a Driveway may be used for parking.

54.2 Required Off-street Vehicular Accessory Parking

- 1. Number of Vehicular Spaces
 - a. The minimum number of off-street parking spaces required for each Use is specified in Schedule 1.

Bylaw 15785 June 20, 2011

b. Where Apartment Housing, Row Housing or Stacked Row Housing Uses, outside of the Downtown Special Area, contain three or more dwelling units and are located within 400 metres of an existing LRT station, within 400 metres of an existing Transit Centre, or within 100 metres of a Transit Avenue, reduced minimum parking requirements and maximum parking requirements shall apply, as specified in Schedule 1(A). Such distances shall be measured from the nearest point of the LRT station, Transit Centre, or Transit Avenue, to the nearest point of the Site where the building(s) or Use(s) are located.

Bylaw 15785 June 20, 2011

> c. Where Apartment Housing, Row Housing or Stacked Row Housing Uses, outside of the Downtown Special Area, contain three or more dwelling units and are located within 400 metres of a future LRT station with a Councilapproved Concept Plan, within 400 metres of a future Transit Centre with a Council-approved Concept Plan, or within 100 metres of a Transit Avenue, reduced minimum parking requirements and maximum parking requirements shall apply, as specified in Schedule 1(A). Such distances shall be measured from the nearest point of the LRT station, Transit Centre or Transit Avenue, to the nearest point of the Site where the building(s) or Use(s) are located.

Bylaw 15785 June 20, 2011

> d. Notwithstanding sub-section. 54.2.1.b and sub-section 54.2.1.c, where Semi-Detached Housing, Duplex Housing, or Apartment Housing consisting of fewer than three dwelling units, constitutes part of a Multi-Unit Project Development, outside of the Downtown Special Area, and is located within 400 metres of an existing LRT station or a future LRT station with a

Council-approved Concept Plan, within 400 metres of an existing Transit Centre or a future Transit Centre with a Council-approved Concept Plan, or within 100 metres of a Transit Avenue, reduced minimum parking requirements and maximum parking requirements, applicable to Apartment Housing, Row Housing and Stacked Row Housing Uses, shall apply, as specified in Schedule 1(A). Such distances shall be measured from the nearest point of the LRT station, Transit Centre, or Transit Avenue, to the nearest point of the Site where the building(s) or Use(s) are located.

Bylaw 15201 December 13, 2010 Bylaw 16032 March 12, 2012 Bylaw 17831 November 28, 2016

e. Where the applicant for a Development Permit can demonstrate through a vehicular parking demand study prepared and submitted with respect to the proposed development, that by virtue of the Use, character, or location of the proposed development, and its relationship to public transit facilities and other available parking facilities, the parking requirement for the proposed development is less than any minimum or more than any maximum set out in the Parking Schedule, the Development Officer may allow a reduction from the minimum or an increase from the maximum in the number of parking spaces. The Development Officer shall submit the demand study to Transportation Services for analysis, and the proposed reduction or increase may be approved by the Development Officer with the advice of Transportation Services.

Bylaw 17831 November 28, 2016

- f. For mixed Use developments of greater than 28 000 m² of Floor Area, which accommodate restaurant, entertainment and or cinema Uses exceeding 20% of the Floor Area, a shared use parking impact assessment shall be submitted to the Development Officer in order to assist in the determination of the required off-street vehicular parking supply. The Development Officer shall submit the parking study to Transportation Services for analysis, and the proposed reduction or increase may be approved by the Development Officer with the advice of Transportation Services.
- 2. Location of Vehicular Parking Facilities
 - a. For all residential developments, the required parking spaces shall be wholly provided on the same Site as the building.
 - b. For all other Uses, parking spaces may be provided on a Site located remotely, but no further than 120.0 m from the Site. Such distance shall be measured along the shortest public pedestrian route from the nearest point of the parking area to the nearest point of the Site where the building or Use is located. Where off-site parking is provided pursuant to this provision, the development shall be considered as Class B Development.
 - c. Where required parking spaces are not on the same Site of the development or Use, these parking spaces shall be identified as parking spaces for that development or Use through the use of appropriate signage.

Bylaw 17831 November 28, 2016

d. Notwithstanding the definition of Accessory in this Bylaw, Accessory parking spaces for non-Residential Uses may be located on another Site where:

Bylaw 17831 November 28, 2016

- the principal Use to which the parking is an Accessory Use is a Permitted or a Discretionary Use on the Site to be used for additional parking; or
- ii. Non-accessory Parking is a Permitted or a Discretionary Use on the Site to be used for parking.

Bylaw 15634 September 26, 2011 Bylaw 17973 April 24, 2017

- e. Except as otherwise provided for in this Bylaw, parking spaces, not including Driveways, shall be located in accordance with the following:
 - i. parking spaces shall not be located within a Front Yard; and
 - ii. on a Corner Lot in a Residential Zone, parking spaces, in addition to complying with the other provisions of this Bylaw, shall not be located within the Side Yard Abutting the flanking public roadway, other than a Lane.
- 3. Landscaped Islands Within Parking Areas

Bylaw 16733 July 6, 2015 Bylaw 17672 June 27, 2016

- a. Every off-street parking or loading area designed to accommodate 30 or more vehicles at Grade, shall incorporate landscaped open space within the parking area, calculated on the basis of 2.0 m2 of landscaped island area per required parking and loading space. This shall be Landscaped in accordance with Section 55.3 of this Bylaw.
- b. For parking areas containing parking for 40 or more vehicles, a minimum of two landscaped islands shall be required. These islands shall be placed to provide visual relief, to assist vehicular circulation and to organize large areas of parking into smaller cells. The number of islands provided shall be to the satisfaction of the Development Officer.
- 4. Vehicular Parking Dimensions and Configuration
 - a. All required parking spaces shall be clear of any access driveways, aisles, ramps, columns, Signs or other similar obstructions, and shall conform to the following minimum dimensions:
 - i. except as provided below, each required off-street parking space shall be a minimum of 2.6 m width with a minimum clear length of 5.5 m exclusive of access drives or aisles, ramps, columns. Parking spaces shall have a vertical clearance of at least 2.0 m. For parallel parking, the length of the parking spaces shall be increased to 7.0 m, except that an end space with an open end shall be a minimum length of 5.5 m.

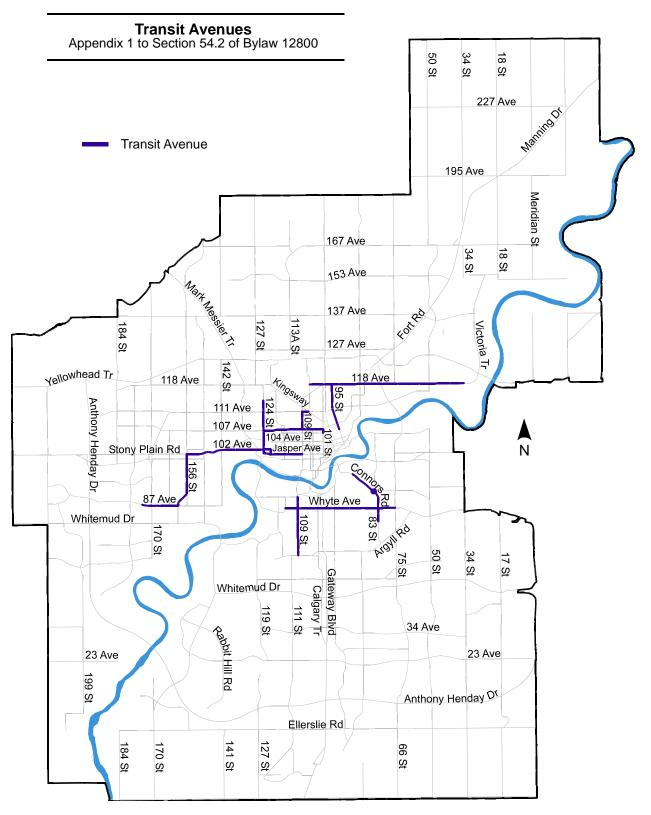
Bylaw 15998 August 27, 2012

- ii. expanded parking spaces shall be a minimum of 2.9 m in width and 5.5 m in length, and shall be painted with double line markings;
- iii. for parking spaces other than parallel parking spaces, up to 30% of the required parking spaces may be of a length shorter than that required above, to a minimum of 4.6 m. Such spaces shall be clearly signed as small car spaces, easily located and convenient to use;
- iv. where the use of a parking space is limited on both sides by a wall or a column, the unobstructed width from face to face of the obstructions shall be 3.0 m, and if in this case, a building door opens into the parking space on its long side, the unobstructed width shall be 3.3 m.
- v. where the use of a parking space is limited to one side by a wall or a column, the unobstructed width of the parking space shall be 2.7 m, and if in this case, a building door opens into the parking space on its long side, the unobstructed width shall be 3.0 m.
- vi. aisles shall be a minimum of 7.0 m wide for 90° parking, 5.5 m wide for 60° parking, and 3.6 m wide for 45° parking and parallel parking;

Bylaw 17600 April 4, 2016

- vii. disabled parking spaces shall:
 - a. be a minimum of 2.4 m in width;
 - b. be a minimum of 5.5 m in length;
 - c. be located adjacent to a 2.4 m wide access aisle where no parking shall be allowed and which shall be marked to indicate no parking is permitted; and
 - d. be located adjoining to or near to a barrier free path of travel leading to a barrier free entrance.
- viii. where parking spaces are located with access directly off a Lane, the required width of the aisle may be reduced by the width of the Lane, but the entire parking space must be provided on the site.

Bylaw 16126 June 18, 2012



54.2 Schedule 1

Schedule 1 - Vehicular Parking Requirement

Bylaw 15201 December 13, 2010

Use of Building or Site Minimum Number of Parking Spaces or Garage Spaces Required							
Use of Building or Site	Minimum Number o	of Parking Spa	ces or Gara	ge Spaces Re	equired		
		aw 16591 tember 16, 201	3				
1. Apartment Housing Row Housing		Minimum	Maximum	TOD minimum	TOD maximum		
Stacked Row Housing	Bed Sitting Room	1	N/A	0.7	1		
etaeliea new newsing	Bachelor Suite	1	N/A	0.7	1		
	1 Bedroom Dwelling	1	N/A	0.8	1		
	2 Bedroom Dwelling	1.5	N/A	1	1.5		
	3 or more Bedroom Dwelling	1.75	N/A	1.25	1.75		
	Visitor Parking	1 per 7 dwellings	N/A	1 per 7 dwellings	N/A		
	 Housing, Duplex Housing, or Apartment Housing consisting of fewer than three dwelling units, comprise part of a Multi-Unit Project Development) and are located within 400 metres of an existing Light Rail Transit (LRT) station or a future LRT station with a Council-approved Concept Plan; are located within 400 metres of an existing Transit Centre or a future Transit Centre with a Council-approved Concept Plan; or are located within 100 metres of a Transit Avenue; the Transit Oriented Development (TOD) minimum parking requirements and maximum parking requirements shall apply. The visitor parking must be readily available to an entrance of the building and be clearly identified as visitor parking. The Development Officer may accept Tandem Parking spaces of a number that is 						
Bylaw 15036 February 2, 2009			es shall not b				
Bylaw 15953November 13, 20122. Garage SuiteGarden SuiteSecondary Suite	1 parking space per 2 Sleeping Units in addition to the parking requirements for primary Dwelling. Tandem Parking is allowed for Secondary Suites, Garage Suites and Garden Suites.						
 Duplex Housing Mobile Homes (excluding Mobile Home Parks) Semi-detached Housing Single Detached Housing 	2 parking spaces per Dwelling, may be in tandem and may include 1 Garage space. Where a Front Yard driveway provides access to a parking space that is not within the Front Yard, the Development Officer may consider this driveway as the provision of a second car parking space that is in tandem.						
Bylaw 15953 November 13, 2012 4. Fraternity and Sorority Housing	1 parking space per 2 Sleep	bing Units					

Last Revised –May 2017

Bylaw 15953	
November 13, 2012	
5. Group Home	1 parking space per 3 Sleeping Units and 1 parking space per resident staff member.
	A Group Home with 6 or fewer residents shall require a minimum of 3 parking spaces.
Bylaw 15953 November 13, 2012	Bylaw 17422 November 16, 2015, Effective Date: December 1, 2015
6. Limited Group Home	Limited Group Home shall require a minimum of 3 parking spaces, one of which may be in tandem.
Bylaw 15953 November 13, 2012	
7. Lodging House	1 parking space per 2 Sleeping Units
8. Major Home Based Business Except:	1 parking space in addition to parking required for primary Dwelling.
a) Bed and Breakfast	1 parking space per guest room is required in addition to the parking required for the primary Dwelling.
9. Mobile Home Parks	1 parking space per Mobile Home Lot plus 1 parking space per 7 Mobile Home Lots as visitor parking. The visitor parking shall be dispersed, to be conveniently located for all lots.
	Bylaw 16591
10. Residential Sales Centres	September 16, 2013 1 parking space per 20 m ² of Floor Area
Bylaw 15998 Bylaw 16488 August 27, 2012 July 2, 2013	Bylaw 15998 August 27, 2012
11.Apartment Housing and Lodging Houses, which meet the criteria of Section 94, Supportive Community Provisions, of this Bylaw	 0.4 parking spaces per Dwelling, regardless of the number of bedrooms; plus 0.3 parking spaces per Sleeping Unit, or 0.55 parking spaces per Sleeping Unit, if the Sleeping Unit is located in a secured building or secured portion of a building, such that a resident cannot enter or exit the secured area without authorization; plus 1 parking space per 7 Dwellings or Sleeping Units for visitor parking.
	Notwithstanding the above, in the case of development located within 400 m of an existing LRT Station or a future LRT Station with a Council-approved Concept Plan, within 400 m of an existing Transit Centre or a future Transit Centre with a Council-approved Concept Plan, or within 100 m of a Transit Avenue, the following minimum parking requirements shall apply:
	 0.35 parking spaces per Dwelling, regardless of the number of bedrooms; plus 0.25 parking spaces per Sleeping Unit, or 0.5 parking spaces per Sleeping Unit, if the Sleeping Unit is located in a secured building or secured portion of a building, such that a resident cannot enter or exit the secured area without authorization; plus
	1 parking space per 7 Dwellings or Sleeping Units for visitor parking.
Bylaw 17831 November 28, 2016 Non-residential Uses	
Bylaw 17831 November 28, 2016 Commercial Uses	
12. Any development within a Commercial Use Class not listed separately in this table, with a Floor Area of:	

a. less than 4 500 m^2	1 parking space per 40.0 m ² of Floor Area
b. $4500m^2 - 900m^2$	1 parking space per 33.3 m ² of Floor Area
c. 9 000 m^2 28 000 m^2	1 parking space per 28.5 m ² of Floor Area
d. greater than 28 000 m ²	1 parking space per 25.0 m ² of Floor Area
13. Apartment Hotels	1 parking space per Sleeping Unit
Hotels and Motels	
14. Bars and Neighbourhood Pubs	Bylaw 17600 April 4, 2016 1 parking space per 3.0 m ² of Public Space except where the proposed
	development is on a Lot within the boundaries described in Section 54.2 Appendix II — Boundaries for Reduced Parking Requirement: a) 1 parking space per 24.0 m ² of Public Space in the 124 Street
	and Area boundary; b) 1 parking space per 28.0 m ² of Public Space in the Jasper Avenue and Area boundary;
	 c) 1 parking space per 33.0 m² of Public Space in the Whyte Avenue and Area boundary.
	Notwithstanding the above, if the development permit application is for up to 50 occupants or 60.0 m ² of Public Space and is located within one of the Boundaries for Reduced Parking Requirement, no parking is required.
15. Casinos and Other Gaming Establishments	1 parking space per 2.4 m ² of Public Space
16. Commercial Schools	1 parking space per 10 seats, plus auditorium requirements where applicable.
17. Flea Markets	Bylaw 16591 September 16, 2013
	1 parking space per 15.4 m ² of Floor Area in the building used for this Use Class.
 Funeral, Cremation and Interment Services 	1 parking space per 4 seats plus 1 parking space per funeral home vehicle
	Bylaw 16591
19. Health Services	September 16, 2013 1 parking space per 22.2 m ² of Floor Area
	Bylaw 16591
20. Major Alcohol Sales	September 16, 2013
	1 parking space per 23.3 m ² of Floor Area
21. Minor Alcohol Sales	Bylaw 16591 September 16, 2013
	1 parking space per 31.3 m ² of Floor Area
22. Nightclubs	Bylaw 17600 April 4, 2016 1 parking space per 3.0 m² of Public Space except where the proposed development is on a Lot within the boundaries described in Section 54.2 Appendix II — Boundaries for Reduced Parking Requirement: a) 1 parking space per 24.0 m² of Public Space in the 124 Street and Area boundary;
	 b) 1 parking space per 28.0 m² of Public Space in the Jasper Avenue and Area boundary; c) 1 parking space per 33.0 m² of Public Space in the Whyte Avenue and Area boundary. Notwithstanding the above, if the development permit application is for up to 50 occupants or 60.0 m² of Public Space and is located within one of the Boundaries
	for Reduced Parking Requirement, no parking is required.
	Bylaw 16591
23. Professional, Financial and	September 16, 2013 1 norking appear 20, 4 m^2 of Floor Appe
Office Support Services	1 parking space per 29.4 m ² of Floor Area

24. Restaurants	Bylaw 17600 April 4, 2016
	 parking space per 3.6 m² of Public Space except where the proposed development is on a Lot within the boundaries described in Section 54.2 Appendix II — Boundaries for Reduced Parking Requirement: a) 1 parking space per 24.0 m² of Public Space in the 124 Street and Area boundary;
	 b) 1 parking space per 28.0 m² of Public Space in the Jasper Avenue and Area boundary; c) 1 parking space per 33.0 m² of Public Space in the Whyte Avenue and Area
	Notwithstanding the above, if the development permit application is for up to 50 occupants or 60.0 m ² of Public Space and is located within one of the Boundaries for Reduced Parking Requirement, no parking is required.
Bylaw 16591 September 16, 2013 25. Specialty Food Services	 Bylaw 17600 April 4, 2016 1 parking space per 3.6 m² of Public Space except where the proposed development is on a Lot within the boundaries described in Section 54.2 Appendix II — Boundaries for Reduced Parking Requirement: a) 1 parking space per 24.0 m² of Public Space in the 124 Street and Area boundary; b) 1 parking space per 28.0 m² of Public Space in the Jasper Avenue and Area boundary; c) 1 parking space per 33.0 m² of Public Space in the Whyte Avenue and Area boundary. Notwithstanding the above, if the development permit application is for up to 50 occupants or 60.0 m² of Public Space and is located within one of the Boundaries
	for Reduced Parking Requirement, no parking is required.
Bylaw 17403, October 19, 2015 Effective Date: February 1, 2016	
26. Urban Outdoor Farms	1 parking space per 1,000 m2 of cultivated area minus 1 parking space, to a maximum of 10 required parking spaces.
27. Warehouse Sales	Bylaw 16591 September 16, 2013 1 parking space per 100.0 m ² of Floor Area
Industrial	
Bylaw 17831 November 28, 2016 28 Any development within the Industrial Uses, except for Adult Mini-Theatres	Bylaw 16591 September 16, 2013 1 parking space per 100.0 m ² of Floor Area provided this is not less than 3 parking spaces per tenant or establishment
29. Adult Mini-Theatre	1 parking space per 3 seats, provided that a minimum of 1 parking space per each individual viewing area or booth with 3 seats or less, is provided.
Bylaw 17403, October 19, 2015 Effective Date: February 1, 2016 Bylaw 17609 March 6, 2017	
30. Urban Indoor Farms	1 parking space per 100.0 m2 of Floor Area

Basic Service Use Classes			
Bylaw 15998 August 27, 2012	Bylaw 15998 Bylaw 16591 August 27, 2012 September 16, 2013		
31. Extended Medical Treatment Services Except:	1 parking space per 90.9 m ² of Floor Area		
a. Auxiliary Hospitals	1 parking space per 3 beds		
Community, Educational, Recre	ational and Cultural Service Use Classes		
 Any development within the Community, Educational, Recreational and Cultural Service Use Class not listed separately. 	Bylaw 16591 September 16, 2013 1 parking space per 3.5 seats or 1 parking space per 3.3 m ² of Floor Area used b patrons		
Bylaw 15735	Bylaw 17643		
June 20, 2011 33. Child Care Services	May 25, 2016 a) Passenger pick-up/drop-off spaces shall be provided at the rate of 2 pick- up/drop-off spaces for the first 10 children, plus 1 additional pick-up/drop-off space for every 10 additional children.		
	 i) Passenger pick-up/drop-off spaces shall be designated with signs to reserve the parking spaces for Child Care Service pick-up/drop-off, to the satisfaction of the Development Officer. 		
	ii) Passenger pick-up/drop-off spaces shall be located as close as possible to the main entrance used by the Child Care Service, and shall not be located further than 100 m from the main entrance used by the Child Care Service. The distance between the farthest parking space in the pickup/drop-off area and the main entrance of the Child Care Service shall be measured along the shortest publically accessible pedestrian route.		
	iii) An on-street loading zone shall satisfy a portion of the passenger pick- up/drop-off parking space requirement without a variance if the Development Officer, after consultation with Transportation Operations, is satisfied with the proposal.		
	Bylaw 17831		
	November 28, 2016 b) employee parking shall be provided at the rate of:		
	 i) 1 parking space per 100.0 m² of Floor Area; or ii) 1 parking space per 360.0.0 m² of Floor Area where the Child Care Service is proposed within 400 m of an LRT Station, Transit Centre, Transit Avenue, or all Lots within the boundaries of the Oliver Area Redevelopment Plan, as adopted by Bylaw 11618, as amended, or all Lots within the boundaries of the Strathcona Area Redevelopment Plan, as adopted by Bylaw 11890, as 		
	 amended; or iii) Where the Child Care Service is for a dayhome/group family care providing care to 7 or more children within the residence of the child care provider, 1 parking space for each non-resident employee, in addition to the parking required for the primary Dwelling. Where a Front Yard Driveway provides access to a parking space that is not within the Front Yard, the Development Officer may consider this Driveway as the provision of a parking space that is in tandem. 		
	Bylaw 16591 September 16, 2012		
34. Community Recreation Services	September 16, 2013 16 parking spaces, plus where multipurpose room greater than 93 m ² is present and is used for general assembly purposes, an additional 1 parking space per 4.6 m ² over 93 m ² of Floor Area in a multipurpose room is required. The multipurpose area shall not include dressing rooms, change rooms, washrooms, storage areas, and cooking or kitchen areas, which are normally incidental to the primary function of the Community Recreation Services.		
	Where the Community Recreation Service facility parking area immediately abuts a parking area for a school, a maximum of 50% of the additional parking spaces required pursuant to the above clause may be provided by including the parking facilities on the abutting school parking area.		

35. Conversions of existing Public or Private Elementary, Junior High and High Schools to any other Public or Private Education Service	1.4 parking spaces for each classroom, plus 1 parking space for every 12 students.
36. Colleges, Business or Technical Schools	1 parking space per 10 seats, plus auditorium requirements where applicable.
37. Exhibition and Convention Facilities	<i>Bylaw 16591</i> <i>September 16, 2013</i> 1 parking space per 3.5 seats or 1 parking space per 3.3 m ² of Floor Area used by patrons
38. Indoor Participant Recreation Services Except:	Bylaw 16591 September 16, 2013 1 parking space per 3.5 seats or 1 parking space per 3.3 m ² of Floor Area used by patrons
 a. Bowling Alleys b. Curling Rinks c. Health and Fitness Clubs d. Hockey Rink and Swimming Pools e. Racket Sport Facilities 	 4 parking spaces per Lane plus parking requirements for Accessory Uses 8 parking spaces per sheet plus parking requirements for Accessory Uses 1 parking space per 10 m² of Floor Area 1 parking space per 3.5 seats or 1 parking space per 5 m² playing/water surface or assembly area 2 parking spaces per court plus parking requirements for Accessory Uses
39. Natural Science Exhibits	Bylaw 16591 September 16, 2013 1 parking space per 3.5 seats or 1 parking space per 3.3 m ² of Floor Area used by patrons
40. Outdoor Participant Recreation Services Except:	Bylaw 16591 September 16, 2013 1 parking space per 3.5 seats or 1 parking space per 3.3 m ² of Floor Area used by patrons
a. Golf Course or Driving Range b. Sports Fields in association with school / park sites	5 parking spaces per hole (Golf Course) or 1 parking space per T-box (Driving Range) plus parking requirements for Accessory Uses Bylaw 16032 Bylaw 17831 March 12, 2012March 12, 2012 A maximum of 10 parking spaces per field to be developed provided that the sports and playing fields are developed prior to the development of other Uses on the Site, such as Community Recreation Service facilities or other school Uses. The number and design of the parking spaces and the surface treatment of the parking area shall be approved by the Development Officer in consultation with Transportation Services, Citizen Services and the School Boards.
41. Private Clubs	<i>Bylaw 16591</i> <i>September 16, 2013</i> 1 parking space per 3.6 m ² of Public Space
42. Public Libraries and Cultural Exhibits	<i>Bylaw 16591</i> <i>September 16, 2013</i> 1 parking space per 10.0 m ² of Floor Area used by patrons
43. Public or Private Elementary and Junior High Schools	 1.4 parking spaces per classroom This calculation shall include the ultimate parking requirements for all potential future school development on-site, whether contained in a core facility or in attached portable pods. Actual development of parking spaces may, however, be phased in accordance with each phase of school development. Where the school parking area immediately abuts a parking area for a Community Recreation Service facility, a maximum of 50% of the smaller parking requirement between the school and the Community Recreation Service facility may be provided by including the parking facilities on the abutting Community Recreation

	Service parking area.						
44. Public or Private High Schools	 1.4 parking spaces for each classroom, plus 1 parking space for every 12 students This calculation shall include the ultimate parking requirements for all potential future school development on-site, whether contained in a core facility or in attached portable pods. Actual development of parking spaces may, however, be phased in accordance with each phase of school development. Where the school parking area immediately abuts a parking area for a Community Recreation Service facility, a maximum of 50% of the smaller parking requirement between the school and the Community Recreation Service facility may be provided by including the parking facilities on the abutting Community Recreation Service parking area. 						
Bylaw 17896 March 20, 2017		Re	ligious Assembly Size				
45. Religious Assembly	Location	Minor	Major				
	Central Core Neighbourhoods, excluding the Downtown Special Area	1720 m ² of Floor Area or less: No minimum parking requirement	Greater than 1720 m ² of Floor Area: The minimum parking requirement shall be determined by the Development Officer based on a parking impact assessment for the Site, completed in accordance with Section 14.11.				
	Mature Neighbourhoods, excluding the Central Core Neighbourhoods	1400 m ² of Floor Area or less: 1 parking space per 45.0 m ²	Greater than 1400 m ² of Floor Area: The minimum parking requirement shall be determined by the Development Officer based on a parking impact assessment for the Site, completed in accordance with Section 14.11.				
	Established Neighbourhoods	2500 m ² of Floor Area or less: 1 parking space per 27.0 m ²	Greater than 2500 m ² of Floor Area: The minimum parking requirement shall be determined by the Development Officer based on a parking impact assessment for the Site, completed in accordance with Section 14.11.				
	Industrial Neighbourhoods	2570 m ² of Floor Area or less: 1 parking space per 33.0 m ²	Greater than 2570 m ² of Floor Area: The minimum parking requirement shall be determined by the Development Officer based on a parking impact assessment for the Site, completed in accordance with Section 14.11.				
	Developing, Planned and Future Neighbourhoods, and Urban Growth areas.	3760 m ² of Floor Area or less: 1 parking space per 14.0 m ²	Greater than 3760 m ² of Floor Area: The minimum parking requirement shall be determined by the Development Officer based on a parking impact				

	assessment for the Site, completed in accordance with Section 14.11.				
	Locations are as identified in Edmonton's The Way We Grow: Municipal Development Plan, Bylaw 15100, Maps.				
46. Spectator Entertainment Establishments	Bylaw 16591 September 16, 2013 1 parking space per 3.5 seats or 1 parking space per 3.3 m ² of Floor Area used by patrons				
47. Spectator Sports Establishments	1 parking space per 5 seats				
Bylaw 17403 October 19, 2015 Effective Date: February 1, 2016 Bylaw 17901 March 6, 2017 48. Urban Gardens	No parking is required				

Bylaw 15489 January 18, 2011 Bylaw 15784 June 20, 2011

Schedule 1(B) Areas Within the Downtown Special Area								
Residential and Residential-Related Uses								
	Number	of Require	d Parking	Spaces by	Zone			
Area of Application	AED	CCA	CMU	HA	HDR	JAMSC	RMU	UW
1. Bachelor Suite or Bed Sitting Room								
Minimum Parking Requirement per unit	0	0	0	0	0.4	0	0	0
Maximum Parking Requirement per unit	0.5	0.5	0.5	0.5	0.5	0.5	0.5	0.5
2. 1 Bedroom Dwelling or Residential-Related Unit		-						
Minimum Parking Requirement per unit	0.4	0.4	0.4	0.4	0.4	0.4	0.4	0
Maximum Parking Requirement per unit	1.25	0.75	0.75	0.75	1.0	0.75	1.0	0.75
3. 2 or more Bedroom Dwelling or Residential-Related Unit								
Minimum Parking Requirement per unit	0.4	0.8	0.8	0.8	0.8	0.8	0.8	0
Maximum Parking Requirement per unit	1.25	1.25	1.25	1.25	1.5	1.25	1.5	1.25
4. Visitor Parking								
Minimum Parking Requirement per unit	0	0	1.0 per 10 units	0	1.0 per 10 units	0	1.0 per 10 units	0
Maximum Parking Spaces	10	10	10	10	10	10	10	10
5. Other Parking Regulations	 Where visitor parking is required, it must be readily available to an entrance of the building and be clearly identified as visitor parking. The Development Officer may accept Tandem Parking spaces of a number that is equivalent to the total required parking minus the total number of Dwellings and minus visitor parking. Visitor parking spaces shall not be in tandem. Where a Front Yard driveway provides access to a parking space that is not within the Front Yard, the Development Officer may consider this driveway as the provision of a second car parking space that is in tandem. Employee Parking for Live Work Units shall not be required. 							

Bylaw 15489 January 18, 2011 Bylaw 15784 June 20, 2011

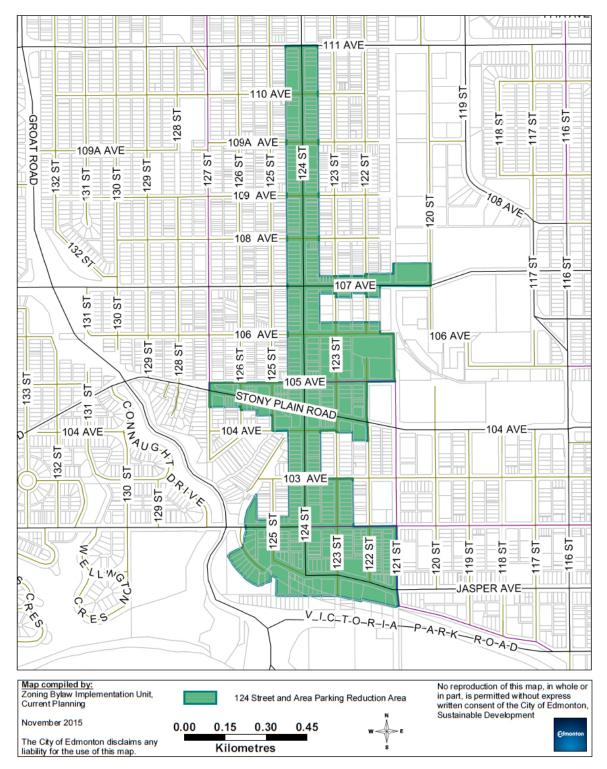
	Number	of Require	ed Parking	Spaces by	Zone			
Area of Application	AED	CCA	CMU	HA	HDR	JAMSC	RMU	UW
 Any development within a Non-Residential Use Class not listed separately in this table 								
Minimum Parking Space Required (space/sq. m of GFA)	1.0 per 400m2	1.0 per 400m2	1.0 per 300 m2	1.0 per 400m2	1.0 per 350m2	1.0 per 400m2	1.0 per 400m2	0
Maximum Parking Space Required (space/sq. m of GFA)	1.0 per 200m2	1.0 per 200m2	1.0 per 200m2	1.0 per 200m2	1.0 per 100 m2	1.0 per 100 m2	1.0 per 100 m2	1.0 per 200m2
July 11, 2016 7. Child Care Services	 Bylaw 17699 July 11, 2016 a) Passenger pick-up/drop-off spaces shall be provided at the rate of 2 pick-up/drop-off spaces for the first 10 children, plus 1 additional pick-up/drop-off space for every 10 additional children. i) Passenger pick-up/drop-off spaces shall be designated with signs to reserve the parking spaces for Child Care Service pick-up/drop-off, to the satisfaction of the Development Officer. ii) Passenger pick-up/drop-off spaces shall be located as close as possible to the main entrance used by the Child Care Service, and shall not be located further than 100 m from the main entrance used by the Child Care Service shall be measured along the shortest publicly accessible pedestrian route. iii) An on-street loading zone shall satisfy a portion of the Development Officer, after consultation with Transportation Operations, is satisfied with the proposal. b) Employee parking shall be provided at the rate of: i) A minimum of 1 parking space per 400.0 m² of Floor Area to a maximum of 1 parking space per 200.0 m² of Floor Area. 							
8. Convenience Retail Stores	No parkir	ng is require	ed					
9. Restaurants, Bars and Neighbourhood Pubs, Specialty Food Services	Less than 200 occupants and 240m2 of Public Space, no parking is required. Zero minimum parking requirement for the UW zone. No parking is required. A maximum of 5 parking stalls may be provided. No parking is required. A maximum of 5 parking stalls may be provided. No parking is required. A maximum of 5 parking stalls may be provided. No parking is required. A maximum of 5 parking stalls may be provided. All other Zones and Uses within the boundaries of the Capital City Downtown Area Redevelopment Plan not listed above shall meet the parking requirements established by the abutting Downtown Special Area Zone with the longest shared zoning boundary.							
Bylaw 17901 March 6, 2017 10. Urban Outdoor Farms								
Bylaw 17901 March 6, 2017 11. Urban Intdoor Farms								
Bylaw 17901 March 6, 2017 12. Urban Gardens 13. All other Zones and Uses not listed above								

#54.2 Required Off-street Vehicular Accessory Parking

Appendix II

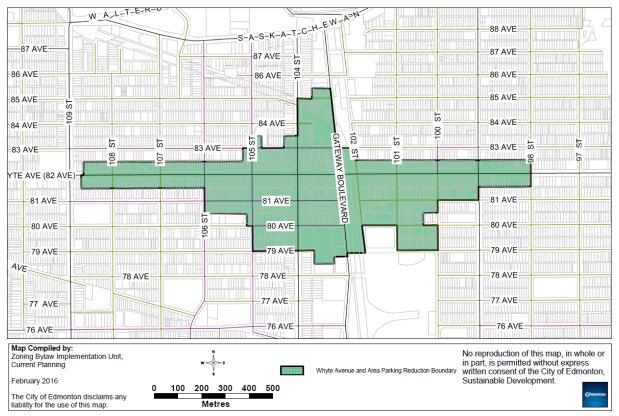
Boundaries for Reduced Parking Requirement

1. 124 Street and Area



2. Jasper Avenue and Area





3. Whyte Avenue and Area

54.3 Bicycle Parking Facilities

- 1. Number of Bicycle Spaces
 - a. In addition to the required vehicular parking, Bicycle Parking shall be provided in accordance with Schedule 2.
- 2. Size and Location of Bicycle Parking Facilities
 - a. Each Bicycle Parking space shall be a minimum of 0.6 m in width with a minimum clear length of 1.8 m. Bicycle Parking spaces shall have a vertical clearance of at least 2.0 m.
 - b. Required Bicycle Parking spaces shall be wholly provided on the same Site as the building.
 - c. Adequate access to and exit from individual Bicycle Parking spaces shall be provided with an aisle of not less than 1.5 m in width, to be provided and maintained beside or between each row of Bicycle Parking.
 - d. Required Bicycle Parking spaces and accesses shall be located on Hardpaved surfaces.
 - e. Bicycle parking shall be separated from vehicular parking by a physical barrier or a minimum 1.5 m of open space.
 - f. Bicycle Parking spaces shall be visibly located where possible and provided in one or more of the following ways:
 - i. secure bicycle storage rooms, lockers, racks, railings or other such device inside the building, preferably at the ground level;
 - ii. secure bicycle storage rooms, lockers, racks, railings or other such device in any Accessory parking area; or

Bylaw 15735 June 20, 2011

- iii. within any Yard of a Site but not more than 15.0 m from a principal entrance of the building, except: in the case of educational services developments where the students are restricted from using the principal entrance of the building, Bicycle Parking spaces may be provided in any Yard of a Site, no more than 15.0 m from the principal entrance of the building designated for student use.
- g. Where Bicycle Parking is not visibly located on site, directional signage shall be displayed indicating its location.
- h. All Bicycle Parking spaces shall be situated to maximize visibility so as to discourage theft and vandalism, and shall be illuminated.
- 3. Design of Bicycle Parking Facilities
 - a. Bicycle Parking shall be designed so that bicycles may be securely locked to the rack, railing or other such device without undue inconvenience and shall be reasonably safeguarded from intentional or accidental damage, in accordance with the following standards:
 - i. Bicycle Parking shall hold the bicycle securely by means of the frame. The frame shall be supported so that the bicycle cannot fall or be pushed over causing damage to the bicycle.
 - ii. Bicycle parking shall accommodate:

- a. locking both the frame and the wheels to the rack, railing or other such device with a high security U-shaped shackle lock, if the cyclist removes the front wheel;
- b. locking the frame and one wheel to the rack, railing or other such device with a high security U-shaped shackle lock, if the cyclist leaves both wheels on the bicycle; and
- c. locking the frame and wheels both to the rack, railing or other such device with a chain or cable not longer than 2.0 m without the removal of any wheels.
- b. Bicycle parking racks, railings or other such devices shall be anchored securely to a hardsurface or fixed structure.

54.3 Schedule 2

Schedule 2 - Bicycle Parking Requirement

Bylaw 17831 November 28, 2016

	Use of Building or Site	Minimum Number of Bicycle Parking Spaces
1	All Residential and Residential-Related Uses of 20 Dwellings or more, and all Non-residential Uses outside the boundaries of the Downtown Area Redevelopment Plan.	5% of the number of vehicular parking spaces required under Schedule 1 to a maximum of 50 Bicycle Parking spaces with 5 Bicycle Parking spaces being the minimum to be provided.
2	. Administration Use and Educational Facilities	10% of the number of vehicular parking spaces required under Schedule 1, with 5 Bicycle Parking spaces being the minimum number of spaces to be provided.
3	All Residential and Residential-Related Uses of 20 Dwellings or more, and all Non-residential Uses within the boundaries of the Downtown Area Redevelopment Plan	20% of the number of vehicular parking spaces required under Schedule 1 to a maximum of 50 Bicycle Parking spaces, with 5 Bicycle Parking spaces being the minimum to be provided.

54.4 Off-street Vehicular Loading Facilities

- 1. Number of Spaces
 - a. The number of off-street loading spaces, required for each Use is specified in Schedule 3.
- 2. Location of Loading Spaces

Bylaw 15735 June 20, 2011

a. Off-street loading spaces shall be provided entirely within the property of the development being served, and shall be subject to all Setbacks

requirements specified elsewhere in this Bylaw.

- b. Off-street loading shall be oriented away from residential developments.
- c. All required loading spaces shall be clear of any access driveways, aisles, ramps, columns, Signs or other similar obstructions.
- 3. Size and Access
 - a. Each off-street loading space shall be of adequate size and accessibility to accommodate the vehicles expected to load and unload. Each required loading space shall be a minimum of 3.0 m in width, a minimum of 9.0 m in length and maintain a minimum overhead clearance of 4.0 m, unless larger dimensions are required, having regard to the type of vehicle loading and unloading without projecting into a public roadway.
 - b. Access to any loading area shall be provided, wherever possible, internally to the development or from a Lane abutting the development.
 - c. Access to any loading area shall be arranged such that no backing or turning movement of vehicles going to or from the Site causes interference with traffic on the abutting streets or Lanes.

54.4 Schedule 3

Schedule 3 - Loading Spaces Requirement

Bylaw 16733 July 6, 2015 Bylaw 17422 November 16, 2015 Effective Date: December 1, 2015 Bylaw 17831 November 28, 2016

	Use of building or Site	Total Floor Area of building	Minimum Number of loading Spaces Required
1.	Commercial or Industrial Uses,	Less than 465 m ²	1
	excluding Professional, Financial and Office Support Services	465 m ² to 2 300 m ²	2
		Each additional	1 additional
		2 300 m ² , or fraction thereof	
2.	Any development within the Residential-Related, Basic	Up to 2 800 m ²	1
	Services or Community, Educational, Recreational and Cultural Service Uses and Professional, Financial and Office Support Services, excluding Limited Group Homes	Each additional 2 800 M ² or fraction thereof	1 additional

54.5 Passenger Drop-off Spaces for Public and Private Elementary, Junior High and High Schools

- 1. Applicability
 - a. When any new school development is proposed, Passenger Drop-off Spaces shall be provided in accordance with Schedule 4.

Bylaw 17831

November 28, 2016

- b. Where an existing school building is to be enlarged to accommodate an increased enrolment of more than 100 students, or of more than 20% of existing student enrolment, whichever is less, the Development Officer shall apply the standards for Passenger Drop-off Spaces, as identified in Schedule 4, to the total school enrolment capacity. Where Site constraints do not feasibly permit the full application of the standards identified in Schedule 4, the Development Officer, may use their variance power to apply a lesser standard, at his discretion.
- c. Where the calculation of the number of Drop-off Spaces results in a fractional number of spaces, the next highest whole number of Drop-off Spaces shall be required.
- d. Required on-site parking spaces shall not be used to satisfy the requirements for the provision of Passenger Drop-off Spaces.
- 2. Location of Passenger Drop-off Spaces
 - a. Passenger Drop-off Spaces located on-site shall be placed on land other than that used or designated for future use as required on-site parking, and shall be located so as to provide for safe and efficient movement of vehicles.
 - Passenger Drop-off Spaces may be located within the roadway plan in accordance with Schedule 4 and subject to the approval of the Transportation and Street Department.

Bylaw 16032 March 12, 2012 Bylaw 17831 November 28, 2016

> c. The Development Officer shall consult with Transportation Services and Citizen Services, as well as the applicable School Board, to obtain information relevant to the determination of the number and location of Passenger Drop-off Spaces for school developments.

Bylaw 17831 November 28, 2016

- d. Notwithstanding the foregoing, the Development Officer may use their variance power to reduce or eliminate the required number of Passenger Drop-off Spaces for the development of new schools in new subdivisions, in consultation with Transportation Services and Citizen Services, as well as the applicable School Board, where:
 - i. there are demonstrated physical Site constraints for a specific development which shall limit the location and number of on-site Passenger Drop-off Spaces which can be provided; or
 - ii. there are no physical Site constraints, but where all parties are agreed

on alternate solutions to the development of Passenger Drop-off Spaces, and where the Development Officer is satisfied that such alternate solutions are adequate.

- e. The total number of Passenger Drop-off Spaces shall be calculated on the basis of the ultimate Drop-off requirements for all potential future school development on the Site in question, whether contained in a core facility or in attached portable pods.
- 3. Design of Passenger Drop-off Spaces
 - a. Passenger Drop-off Spaces shall be a minimum of 7.0 m in length and a minimum of 2.6 m in width.
 - b. Passenger Drop-off Spaces shall be oriented parallel to the flow of traffic to accommodate through-movement of vehicles and to eliminate the need for backing or significant turning movements.
- 4. Drive-through/Turn Around Route

Bylaw 16032 March 12, 2012

> When any new school development is proposed, provision must be made, to the satisfaction of Transportation Services, for vehicles that are dropping off or picking up passengers, to safely turn around.

54.5 Schedule 4

Schedule 4 - Passenger Drop-off Spaces for Public and Private Elementary, Junior High School and High Schools

Bylaw 16032 March 12, 2012

Use of Building or Site	Total Number of Drop-Off Spaces Required	Number of On-Site Drop-Off Spaces Required
 Elementary or Junior High School 	3 spaces per 100 students, but in no case less than 5 spaces.	1 spaces per 100 students, or 5 spaces, whichever is greater.
2. High School	1.5 spaces per 100 students, but in no case less than 5	0.5 spaces per 100 students, or 5 spaces, whichever is greater.
	spaces.	

school lands, and "Total Number of Drop-off Spaces" means the total of On-site Drop-off Spaces located on Spaces located on City-owned property within the roadway plan, as approved by Transportation Services.

54.6 Hardsurfacing and Curbing of Parking and Loading Spaces

1. General Requirements

Bylaw 17973 April 24, 2017

- a. Required parking and loading facilities shall provide for, and include, an adequate, safe and convenient arrangement of vehicular points of ingress or egress, driveways, internal roadways, aisles and ramps, loading of motor vehicles all in relation to buildings and entry points to buildings on the Site. Such facilities shall comply with the following design, development and maintenance standards:
 - i. all required parking and loading facilities shall be clearly demarcated,

have adequate storm water drainage and storage facilities, and be Hardsurfaced;

- ii. Notwithstanding Section 54.6(1)(a)(i), parking and loading facilities, and the access thereto, are not required to be Hardsurfaced until the roadway or Lane from which access is provided is Hardsurfaced; and;
- iii. in situations where lighting of off-street parking and loading facilities is to be provided, the lighting shall be arranged, installed and maintained to deflect, shade and focus light away from any adjacent land Uses.
- 2. Residential Zones

Bylaw 15634 September 26, 2011 Bylaw 16312 January 21, 2013 Bylaw 17973 April 24, 2017

- a. Every Driveway, off-street parking or loading space, and access provided or required in any Residential Zone, including the area contained within City-owned land from which access or egress is obtained, shall be Hardsurfaced if access is from a public roadway which is Hardsurfaced or gravelled.
- b. For an on-site Driveway or Parking Area in any Residential Zone, the area required to be Hardsurfaced may be constructed on the basis of separated Hardsurfaced tire tracks.
- 3. Commercial and Industrial Zones

Bylaw 16312 January 21, 2013 Bylaw 17973 April 24, 2017

- a. Every off-street parking or loading space provided or required for any Commercial Use, and the access thereto, including the whole area contained within the City-owned land to which a curb crossing permit applies, shall be Hardsurfaced if the access is from a public roadway which is Hardsurfaced.
- b. Every off-street parking or loading space provided or required for an Industrial Use, and the access thereto, including the whole area contained within the City-owned land to which a curb crossing permit applies, shall be Hardsurfaced if such area lies in front of the principal building. Any area at the rear or the side of the principal building provided or required for offstreet parking or loading space need not be Hardsurfaced, but shall be of such a surface that shall minimize the carrying of dirt or foreign matter upon the highway.
- c. Where a Hardsurfaced Parking Area has been provided on a Site to the minimum required, then the type of surface permitted for Parking Areas and Walkways on the balance of the Site shall be of such material approved by the Development Officer, in consultation with Transportation ServicesWhere a Hardsurfaced Parking Area has been provided on a Site to the minimum required, then the type of surface permitted for Parking Areas and Walkways on the balance of the Site shall be of such material approved by the Development Officer, in consultation with Transportation ServicesWhere a Hardsurfaced Parking Area has been provided on a Site to the minimum required, then the type of surface permitted for Parking Areas and Walkways on the balance of the Site shall be of such material approved by the Development Officer, in consultation with Transportation Services.

- d. In parking areas and similarly congested locations, curbs and other protective measures shall be used to protect adjacent Fences, walls, boulevards, landscaped areas or buildings on the Site or an adjacent Site.
- e. Continuous raised or pre-cast curbing of not less than 100 mm in Height shall be provided adjacent to streets and required landscaped areas, 600 mm from the front of the parking stall. Concrete curb stops shall be placed to ensure that vehicles do not overhang boulevards, sidewalks, or required landscaped areas. Curbing shall also be required to clearly demarcate the required portion of Driveway leading to an internal roadway, aisle, ramp, parking space or loading space.
- f. Where continuing curbs are used as wheel stops, the measured size of parking spaces shall be reduced 1.0 m in length than otherwise required. In such instances, the parking layout should allow for the vehicle to overhang the curb by 1.0 m and such overhang areas must be clear of all obstructions (Signs, shrubs, trees, etc.) and shall not be regarded as a required landscaped area.

54.7 Parking Garages

1. Parking Garages shall be developed in accordance with the following:

Bylaw 16733 July 6, 2015

> a. in any Commercial Zone, Commercial Uses other than the parking shall be provided at Grade along the street Frontage of Parking Garages when required by the Development Officer to provide continuity of commercial Frontage along the street. In the case of a corner Site the Development Officer shall pay due regard to the nature of the adjacent Uses on the flanking public roadway;

Bylaw 16032 March 12, 2012

- b. in any Commercial Zone, a Parking Garage with queuing access shall provide a minimum of 30.0 m for queuing of motor vehicles on-site before any control device is reached. A reduced queuing space may be considered at the discretion of the Development Officer in consultation with Transportation Services;
- c. no dangerous goods, or flammable or combustible liquids, shall be permitted within a Parking Garage, other than as contained within, or permanently installed or connected to the fuel system of a motor vehicle using the Parking Garage;
- Parking Garages and interior stairwells shall be designed for visual accessibility. Machine rooms, heating systems, elevators and stairwell shafts, building columns and other major visual obstructions shall be located to enable visual supervision of the parking spaces and stairwells;

Bylaw 17727 August 22, 2016

- e. entrapment spots in a Parking Garage shall be eliminated wherever possible. Potential entrapment areas such as storage rooms shall be provided with locking mechanisms. Entrapment areas can be closed with chain link Fence or other types of intrusion resistant material;
- f. clear safety glass panels shall be incorporated in all doors leading to

stairwells, corridors and entrances including elevator lobbies to allow for clear sightlines;

- g. sharp blind corners on stairs or corridors in a Parking Garage shall be eliminated wherever possible. If blind corners cannot be avoided, security mirrors or others devices such as video cameras shall be utilized;
- h. landscaping around the Parking Garage shall be of a type that permits the widest possible view from the street of all pedestrian entry and exit areas; and
- i. directional and information signage consistent in design, colour, symbols and graphics shall be provided to:
 - i. direct patrons to pedestrian exits;
 - ii. direct patrons to vehicular exits;
 - iii. identify areas so that patrons can locate their vehicles;
 - iv. advise patrons to lock their vehicles and remove all valuables;
 - v. direct patrons to the nearest intercom system;
 - vi. advise patrons of the presence of security patrols; and
 - vii. advise patrons of the presence of CCTV security cameras.
- 2. The Development Officer shall require a Crime Prevention Through Environmental Design (CPTED) assessment prepared by a qualified security consultant for any development which includes a Parking Garage.
- 3. The Development Officer shall advise the applicant of and strongly encourage compliance with the security management guidelines contained within subsection 3.1 of the Design Guide for a Safer City.

55. Landscaping

55.1 General Purpose

Bylaw 17672 June 27, 2016

1. The intent of these Landscaping regulations is to contribute to a reasonable standard of livability and appearance for developments, from the initial placement of the Landscaping through to its mature state, to provide a positive overall image for Edmonton and to encourage good environmental stewardship.

55.2 Landscaping Requirements for Low Density Residential Development

Bylaw 17672 June 27, 2016

- 1. Unless otherwise specified in this Bylaw, or developed as part of a Multi-unit Project Development, all new Single Detached Housing, Semi-detached Housing, Duplex Housing, Row Housing and Stacked Row Housing, shall be Landscaped in accordance with the following:
 - a. Landscaping shall be provided on a Site within 18 months of the

occupancy of a development or commencement of a Use;

- b. Landscaping shall be maintained on a Site for a minimum of 42 months after the occupancy of a development or commencement of a Use;
- c. all applications for a Development Permit listed in subsection 55.2(1) shall include a Site plan that identifies:
 - i. the number, type and approximate size of existing trees and shrubs;
 - ii. trees and shrubs proposed for preservation;
 - iii. the number, type and approximate size of proposed trees and shrubs; and
 - iv. proposed ground cover;
- d. trees and shrubs shall be provided in accordance with Table 55.2(1)(d), as follows:

Measure	Table 55.2(1)(d) Tree and Shrub Planting Requirements		
Site Width	Single Detached Housing	Semi-Detached Housing and Duplex Housing (per Dwelling)	Row Housing and Stacked Row Housing (per Dwelling)
Less than 10.0 m	One deciduous tree, one coniferous tree and four shrubs Two deciduous	One deciduous tree, one coniferous tree	
10.0 m – 13.0 m	trees, one coniferous tree and six shrubs	and four shrubs	One deciduous tree, one coniferous tree and four shrubs
Greater than 13.0 m	Two deciduous trees, two coniferous trees and eight shrubs	One deciduous tree, one coniferous tree and six shrubs	

- e. new trees and shrubs shall be provided on the following basis:
 - i. deciduous trees shall be a minimum 50 mm Caliper;
 - ii. coniferous trees shall be a minimum of 2.5 m in Height;
 - iii. deciduous shrubs shall be a minimum of 300 mm in Height; and
 - iv. coniferous shrubs shall have a minimum spread of 450 mm;
- f. trees and shrubs required in Table 55.2(1)(d) may be provided either through the planting of new trees and shrubs, or the preservation of existing trees and shrubs in accordance with Section 55.6;
- g. all Yards visible from a public roadway, other than a Lane, shall be seeded or sodded;
- h. at the discretion of the Development Officer, seeding or sodding may be substituted with alternate forms of ground cover, including hard decorative pavers, washed rock, shale or similar treatments, perennials,

Edmonton Zoning Bylaw 12800

or artificial turf, provided that all areas of exposed earth are designed as either flower beds or cultivated gardens; and

Bylaw 17832 November 28, 2016

i. notwithstanding Section 11.2, a Development Officer may vary the proportion of deciduous to coniferous trees required in Table 55.2(1)(d), in which case the application shall not be a Class B Development.

Bylaw 17831 November 28, 2016

55.3 General Planting Requirements

- 1. Unless otherwise specified in this Bylaw, Landscaping shall be provided in accordance with the following:
 - a. for new Multi-unit Project Development consisting of Single Detached Housing, Semi-detached Housing, Duplex Housing, Row Housing, Stacked Row Housing and Apartment Housing or for new Mobile Homes when developed as part of a Mobile Home Park, the number of trees and shrubs shall be determined on the basis of the following:
 - i. one tree for each 35 m² and one shrub for each 15 m² of Setback;
 - ii. one tree for each 20 m² and one shrub for each 10 m² of parking area islands, as determined by subsection 54.2(3); and
 - iii. in no case shall there be less than one tree per parking area island;

Bylaw 17831 November 28, 2016

- b. for new development consisting of Residential-Related Uses, Commercial Uses, Industrial Uses, Basic Services Uses, and Community, Educational, Recreational and Cultural Service Uses, the number of trees and shrubs provided shall be determined on the basis of the following:
 - i. one tree for each 25 m² and one shrub for each 15 m² of Setback;
 - ii. one tree for each 20 m² and one shrub for each 10 m² of parking area islands, as determined by subsection 54.2(3); and
 - iii. in no case shall there be less than one tree per parking area island;
- c. new trees and shrubs shall be provided on the following basis:
 - i. the proportion of deciduous to coniferous trees and shrubs shall be approximately 50:50;
 - approximately 50% of required deciduous trees shall be minimum of 50 mm Caliper and approximately 50% shall be a minimum 70 mm Caliper;
 - iii. approximately 75% of required coniferous trees shall be a minimum of 2.5 m in Height and approximately 25% shall be a minimum of 3.5 m in Height; and
 - iv. minimum shrub size shall be 300 mm in Height for deciduous and a spread of 450 mm for coniferous;

Bylaw 17831 November 28, 2016

d. Notwithstanding Section 11.3, the Development Officer may vary

subsection 55.3(1)(b) and subsection 55.3(1)(c) for a Public Park Use, in consultation with Parks and Biodiversity, in which case the application shall not be a Class B Discretionary Development.

e. all open space including Front Yards, Rear Yards, Side Yards and Yards, at Grade Amenity Areas, Private Outdoor Amenity Areas, Setback areas and Separation Spaces shall be landscaped with flower beds, grass, ground cover or suitable decorative hardscaping in addition to trees and shrubs. This requirement shall not apply to those areas designated for parking or vehicular circulation.

Bylaw 17672 June 27, 2016

55.4 Landscape Plan and Content

- 1. Every application for a development listed in Section 55.3 shall include a Landscape Plan, drawn at a scale of 1:300 or larger, which clearly indicates and accurately identifies the following:
 - a. a key plan with a north arrow;
 - b. the property lines and dimensions of the Site;
 - c. the approximate or estimated location of Uses, building perimeters, and Landscaping on adjacent Sites;
 - d. adjacent public area features, such as streets, Lanes, driveways, vehicular entrances, street furniture and boulevard trees;
 - e. overhead, surface and underground utilities, and limits of easements;
 - f. outlines of all Site structures to include the building footprints at Grade, location and type of underground structures and overhangs within the first two Storeys;

Bylaw 17727 August 22, 2016 Bylaw 17973 April 24, 2017

- g. building entrances, porches, decks, steps, Walkways, other Hardsurfacing or hardscaping features, parking areas, curbs, lighting, Fencing, walls, screens, recreational facilities and garbage collection areas. Materials, colours and patterns shall be indicated,
- existing grading and final Site grading, including the direction of Site drainage, and berming shown on a grading plan in 0.5 m contours; and the geodetic elevations of proposed catch basin rim, the corners of the Lot(s), the top and bottom of retaining walls, and of the plant material to be retained;

Bylaw 17727 August 22, 2016

- i. the Height and materials of all Fencing, screens and walls;
- j. trees and shrubs proposed for preservation;
- k. existing trees and shrubs labelled by common name, botanical name, size, and condition of health;
- I. graphical illustration of the canopy and spread of existing and proposed trees and shrubs;

- proposed trees, shrubs, perennials and ground covers labelled by common name, cross-referenced with a plant list identifying botanical name, quantity, size and method of planting; and
- n. the method of providing water to the proposed Landscaping.
- 2. The Development Officer may consider an application for a Development Permit that does not provide all the information required by subsection 55.4(1) if, in the opinion of the Development Officer, the information provided is sufficient to show that the Landscaping provisions of the Bylaw shall be met.
- 3. The Development Officer shall approve the Landscape Plan as a condition of the Development Permit. Any changes to an approved Landscape Plan require the approval of the Development Officer prior to the Landscaping being installed.

Bylaw 17672 June 27, 2016

55.5 General Requirements

Bylaw 17831 November 28, 2016

- 1. Notwithstanding Sections 55.2 and 55.3 referring to new development, the provision of Landscaping, in accordance with this Bylaw, shall also be a condition of the issuance of a Development Permit related to an existing development if the existing development, as a consequence of the work that is the subject of the Development Permit, is substantially enlarged or increased in capacity. This Section shall not apply to developments that consist solely of interior alterations or improvements, or change of Use that does not alter the building shell.
- 2. The Development Officer may require Landscaping of areas within a Site that are intended for future development if, in the opinion of the Development Officer, the lack of Landscaping creates a potential negative visual impact, given the visibility of these areas from adjacent properties and public roadways.

Bylaw 17973

April 24, 2017

3. Hardsurfaced areas such as Walkways and plazas shall be enhanced with Landscaping, at the discretion of the Development Officer.

Bylaw 17973

April 24, 2017

- 4. Provision shall be made for adequate on-site pedestrian circulation. Adequate on-Site pedestrian circulation means Hardsurfaced sidewalks or Walkways connecting the main entrance of all on-Site principal buildings to public sidewalks and Walkways adjacent to roadways or within rights-of-ways Abutting the Site.
- 5. Any parking lot having eight or more parking spaces that is visible from an Abutting Site in a Residential or Commercial Zone, or from a public roadway other than a Lane, or from a LRT line, shall have perimeter planting. The location, length, thickness and Height of such perimeter planting at maturity shall, in conjunction with a change in Grade or other natural or man-made features, be sufficient to provide substantial interruption of the view of the

parking lot.

Bylaw 17727 August 22, 2016

6. Any trash collection area, open storage area, or outdoor service area, including any loading, unloading or vehicular service area that is visible from an Abutting Site in a Residential or Commercial Zone, or from a public roadway other than a Lane, or from a LRT line, shall have screen planting a minimum of 1.85 m in Height. The location, length, thickness and Height of such screen planting at maturity shall, in conjunction with a change in Grade or other natural or manmade features, be sufficient to block the view from any Abutting Residential or Commercial Zone, or from the public roadway or a LRT line. If, in the opinion of the Development Officer, screen planting cannot reasonably be expected to survive, earth berming, masonry walls, wood Fencing or other man-made features may be permitted as a substitution.

Bylaw 17727 August 22, 2016

- 7. If the Height of materials in an outdoor storage area would limit the effectiveness of screen planting required by subsection 55.5(6), a Fence, wall, earth berm, or a combination thereof, may be substituted, subject to the approval of the Development Officer.
- 8. All planting shall be installed at finished Grade. Where this is not practical in the opinion of the Development Officer, planters may be used. Such planters shall be of adequate design, having sufficient soil capacity and insulation to promote healthy growth.
- 9. Landscaping that extends onto or over City-owned lands shall be developed in accordance with the Traffic Bylaw 5590 and the City Design & Construction Standards.
- 10. All plant materials shall be hardy to the Edmonton area and to the Site conditions.
- 11. All plant materials shall meet the horticultural standards of the most current edition of the "Canadian Standard for Nursery Stock", produced by the Canadian Nursery Landscape Association.
- 12. The Development Officer may, where the Development Officer considers it appropriate, vary any or all of the Landscaping regulations of this Bylaw. Before granting a variance to the Landscaping standards of this Bylaw, the Development Officer may require the applicant to submit a report from a qualified landscape professional, such as a horticulturist, or landscape architect, explaining and justifying the variance.

Bylaw 17672 June 27, 2016

55.6 Incentives for Preserving Existing Trees and Shrubs

- 1. Existing vegetation should be preserved and protected unless removal is demonstrated to be necessary or desirable to efficiently accommodate the proposed development.
- 2. The requirement to provide trees and shrubs may be satisfied either through planting new or preserving existing trees and shrubs.
- 3. At the discretion of the Development Officer, an existing tree may satisfy the

requirement to provide one tree where:

- a. an existing deciduous tree with a minimum Caliper of 100 mm; or
- b. an existing coniferous tree with a minimum Height of 4.0 m is preserved.
- 4. At the discretion of the Development Officer, an existing tree may satisfy the requirement to provide two trees where:
 - a. an existing deciduous tree has a minimum Caliper of 200 mm; or
 - b. an existing coniferous tree has a minimum Height of 7.0 m is preserved.
- 5. Preserved shrubs may, at the discretion of the Development Officer, be credited towards the Landscaping requirements.

Bylaw 17672 June 27, 2016

55.7 Additional Landscaping Regulations for Specific Land Uses

- 1. The Development Officer may require Landscaping in addition to that specified in Section 55 if:
 - a. there is a likelihood that the proposed development will generate undesirable impacts on surrounding Sites and between Uses within the development, such as poor appearance, excessive noise, light, odours, traffic, litter or dust;
 - b. such additional Landscaping is warranted due to combinations of Uses including, but not limited to the following:
 - Row Housing or Stacked Row Housing development, where the Private Outdoor Amenity Area for the Row Housing or Stacked Row Housing faces Single Detached Housing or a Site zoned to allow Single Detached Housing as a Permitted Use, public roadways other than a Lane, or a LRT line;
 - ii. Low Rise Apartments, where developed on an infill basis, Abutting existing Single Detached Housing or a Site zoned to allow Single Detached Housing as a Permitted Use;
 - Religious Assembly where developed on a Site Abutting an existing Residential Use or a Site zoned to allow Single Detached Housing as a Permitted Use;
 - iv. any Non-accessory Parking; or
 - v. Vehicle-Oriented Uses where developed on a Site adjacent to an existing Residential Use, or a Site zoned to allow Single Detached Housing as a Permitted Use.
- 2. Additional Landscaping required by the Development Officer may include, but is not limited to, the following:
 - a. additional Separation Space between incompatible Use Classes;

Bylaw 17727 August 22, 2016

- b. the use of trees, shrubs, Fences, walls and berms to buffer or screen Use Classes that generate negative impacts; and
- c. the use of trees, shrubs, planting beds, street furniture and surface treatments to enhance the appearance of a proposed development.

3. The Development Officer may consult with a qualified landscape professional, such as a horticulturist or landscape architect, in determining if additional Landscaping requirements are to be imposed, and the type of additional Landscaping required.

Bylaw 17422 November 16, 2015 Effective Date: December 1, 2015

55.8 Guaranteed Landscape Security

- 1. The Development Officer may require, as a condition of Development Permit approval, a guaranteed Landscaping security, from the property owner, to ensure that Landscaping is provided and maintained for two growing seasons. Only the following forms of security are acceptable:
 - a. cheque to a value equal to 100% of the landscaping cost; or
 - b. an irrevocable letter of credit in the amount of 100% of the Landscaping cost.
- 2. The estimated cost of the Landscaping shall be calculated by the owner or the owner's representative and shall be based on the information provided on the Landscape Plan. If, in the opinion of the Development Officer, these estimated costs are inadequate, the Development Officer may establish a higher Landscaping cost figure for the purposes of determining the value of the Landscaping security.
- 3. If the Landscaping security is offered in the form of a cheque it shall be cashed and held, by the City, without interest payable, until, by confirmation through inspection by the Development Officer, the Landscaping has been installed and successfully maintained for two growing seasons. Partial refund after installation of the Landscaping or after one growing season shall be considered upon request of the owner, at the sole discretion of the Development Officer.
- 4. If a letter of credit is offered as the Landscaping security, it shall be in a form satisfactory to the Development Officer. The initial term of the letter of credit shall be one year. The letter of credit shall be renewed by the owner 30 days prior to expiry and delivered to the Development Officer until such time as the Landscaping has been installed and maintained for two growing seasons.
- 5. Upon application by the owner or the owner's representative, a letter of credit may be amended to a reduced amount, for attachment to the original letter of credit, at the discretion of the Development Officer, when any of the following events occur:
 - a. the required Landscaping has been properly installed; and
 - b. the required Landscaping has been well maintained and is in a healthy condition after one growing season.
- 6. Upon application by the owner or the owner's representative, a letter of credit shall be fully released if the required Landscaping has been well maintained and is in a healthy condition after two growing seasons.
- 7. Any letter of credit shall allow for partial draws by the City if the Landscaping is not completed in accordance with the approved Landscape Plan(s) within one growing season after completion of the development; or the Landscaping is not well maintained and in a healthy condition two growing seasons after completion of the Landscaping. The City may draw on a cashed security or a

letter of credit and the amount thereof shall be paid to the City for its use absolutely. All expenses incurred by the City, to renew or draw upon any letter of credit, shall be reimbursed by the owner to the City by payment of invoice or from the proceeds of the letter of credit.

8. In the event the owner does not complete the required Landscaping, or fails to maintain the Landscaping in a healthy condition for the specified periods of time, and the value of the cashed cheque or the proceeds from the letter of credit are insufficient for the City to complete the required work should it elect to do so, then the owner shall pay the deficiency to the City immediately upon being invoiced. The City shall provide an accounting to the owner indicating how the proceeds of the letter of credit were applied, within 60 days of completing or maintaining the landscaping.

55.9 Inspections

Upon receipt of a written request from the parties involved in the development, including but not limited to the property owner, condominium association or the issuer of the Letter of Credit, an inspection of the finished Landscaping shall be completed by the Development Officer. Inspections shall be made during the normal growing season, between May 01 and September 30. All reasonable effort shall be made by the Development Officer to perform the inspection within 20 working days of receipt of the inspection request.

Bylaw 17973 April 24, 2017

55.10 Impermeable Material in Low Density Residential Development

- 1. Except where developed as part of a Multi-unit Project Development, for Single Detached Housing, Semi-detached Housing and Row Housing, the area covered by Impermeable Material shall not exceed 70 percent of the total Lot area.
- 2. Notwithstanding subsection 55.3(1), for Row Housing where vehicular access is not provided from a Lane, the area covered by Impermeable Material shall not exceed 75 percent of the total Lot area.
- 3. Notwithstanding the definition of Impermeable Material, the area of building coverage developed with a Green Roof shall not be included in the calculation of Impermeable Material.

56. Excavation, Stripping and Grading

Bylaw 17422 November 16, 2015 Effective Date: December 1, 2015

1. For the purpose of this Section, excavation shall mean excavation other than for construction or building purposes, including but not limited to, sand and gravel mining, top soil stripping, and construction of artificial bodies of water.

Bylaw 17831

November 28, 2016

- 2. A person wishing to undertake Site excavation, stripping, or grading of land shall provide the following details in the application for a Development Permit:
 - a. the location and area of the Site on which the excavation, stripping or grading is to take place;

- b. the existing land Use and vegetation;
- c. the type and dimensions of the excavation to be made, and the effect on existing drainage patterns; and
- d. the condition in which the excavation is to be left when the operations are complete, or the final disposition to be made of the area from which the topsoil is to be removed, including the action that is to be taken for restoring the condition of the surface of the land to be affected, for preventing, controlling or lessening the creation of erosion or dust from the land, and for preventing any siltation or erosion into any surrounding water courses.

Bylaw 17831 November 28, 2016

- 3. The Development Officer shall consider every application for a Permit to excavate land, and shall not issue a Permit unless they are satisfied that:
 - a. the operation shall be carried out so as to create a minimum of dust and environmental disturbance;
 - b. the operation is one that, in the opinion of the Development Officer, is reasonably necessary for the Use and development of the land in question, considering the need for preservation of prime agricultural land, the need for natural preservation, and the future need for soil on the site;
 - c. the operation shall not destroy, disturb, or alter any historical resource designated in accordance with the Alberta Historical Resources Act; and
 - d. the operation shall not sterilize the Site for future development.
- 4. The Development Officer may require, as a condition of issuing a permit to excavate land, that the applicant take the precautions and follow the methods prescribed by the Development Officer for the prevention or control of dust or any other nuisance caused by the proposed operation, and for the reclamation of the Site if required.

Bylaw 16032 March 12, 2012

5. A person who reclaims a Site must obtain a letter of completion from Transportation Services.

57. General Performance Standards

Bylaw 14127 January 11, 2006

57.1 General Performance Standards for Industrial Developments

Any development or Site used for any Permitted or Discretionary Use in the IB, IL, IM or IH Zones shall comply with the performance standards of this Section.

Bylaw 17643

May 25, 2016

- 1. Any Use or activity in the IB or IL Zones shall comply with the following standards:
 - a. all Uses and activities, except those noted in clauses (b) and (c) below, shall be located and carried on within an enclosed building and there shall

Edmonton Zoning Bylaw 12800

be no outdoor display areas, except for Automotive and Minor Recreational Vehicle Sales/Rentals and Convenience Vehicle Rentals;

Bylaw 17727 August 22, 2016

- all loading, service, trash collection and Accessory storage areas, and trucking yards shall be located to the rear or sides of the principal building, and shall be screened from view from any public roadway other than a Lane, and from adjacent Sites, by building walls, landscape materials, berms, Fences or a combination of these;
- c. the Development Officer may require that exposed projections outside the building such as mechanical and electrical equipment, transformer ducts, cooling towers and materials handling equipment be screened from view from any public roadway other than a Lane, and from adjacent Sites if such projections are inconsistent with the character and appearance of surrounding development or the intended visual qualities of this Zone; and
- d. all buildings shall be constructed and finished with durable materials designed to maintain the initial appearance of the development throughout the life of the project. The Development Officer may require that the appearance of metal, or concrete block walls exposed to public view from beyond the Site be improved where such walls are inconsistent with the finishing materials or appearance characteristic of surrounding development.

Bylaw 17643 May 25, 2016

e. for Child Care Services uses, the applicant shall provide a Site plan that mitigates the risk of interference between pedestrian and vehicular traffic, to the satisfaction of the Development Officer.

Bylaw 17422 November 16, 2015 Effective Date: December 1, 2015

- 2. Any Use or activity in the IM or IH Zones shall comply with the following appearance standards:
 - a. all outdoor service, assembly, trash collection and storage areas including the trucking yards associated with such activities shall be located to the rear or sides of the principal building;
 - b. loading and trash collection facilities serving office, warehouse and similar developments, where the handling or assembly of goods is carried on within a building, shall be allowed to the rear, sides or front of the principal building;
 - c. all outdoor service, assembly, trash collection and storage areas including the trucking yards associated with such activities shall be screened from view from any public roadway other than a Lane, and from adjacent Sites, unless the public roadway is a local road serving only Sites in an IM or IH Zone, or the adjacent Site is Zoned IM or IH;
 - d. notwithstanding the above, trash collection areas located to the front of the principal building shall be screened from view from any public roadway, including a Lane, and from any adjacent Site; and
 - e. outside display areas are allowed to be located to the side or front of the

principal building, provided that such displays are limited to examples of equipment or material related to the industry or business located on the Site.

57.2. General Performance Standards for Non-industrial Developments

1. In all non-industrial developments, the design and use of exterior finishing materials shall be to the satisfaction of the Development Officer who shall ensure, as far as reasonably practicable, that materials shall be used that ensure that the standard of the proposed buildings and structures shall be similar to, or better than, the standard of surrounding development.

58. General Performance Standards for a Safe Physical Environment

The Development Officer shall encourage the inclusion of design elements that readily allow for casual surveillance, particularly for commercial, industrial, multi-unit residential Uses and parkade structures. These elements may include, but are not limited to, large window areas, high quality interior and exterior lighting, physical layout that reduces the vulnerability of pedestrians (avoiding long public corridor spaces, stairwells, or other movement predictors), the placement and use of Landscaping that limits areas of concealment, and the location of parking areas close to building access points. The Development Officer shall require a Crime Prevention Through Environmental Design assessment prepared by a qualified security consultant for multi-unit residential/commercial/institutional/industrial developments that, in the opinion of the Development Officer, requires such an assessment. The Development Officer shall advise applicants of the approved crime prevention design guidelines contained in the Design Guide for a Safer City, such as the layout and design of buildings and associated parking and loading areas, yards and landscaped areas, to promote a safe, well-lit physical environment. In addition, the Development Officer shall apply the requirements of subsection 54(7) to Parking Garages.

59. Sign Regulations

59.1 Applicability

Any person applying to erect any Sign, or to change or relocate any existing Sign shall comply with the provisions of this Section and the applicable Sign Schedule, unless exemption from the regulations of this Section has been granted elsewhere in this Bylaw.

59.2 General Provisions

Bylaw 15892 October 11, 2011

- 1. No Sign shall be erected, operated, used or maintained that:
 - a. due to its position, shape, colour, format or illumination obstructs the view of, or shall be confused with, an official traffic Sign, signal or device, as determined by the Development Officer in consultation with the Transportation Services;
 - b. displays lights resembling the flashing lights usually associated with danger or those used by police, fire, ambulance and other emergency vehicles; and
 - c. uses spot or reflector lights directed at on-coming traffic or displays travelling or flashing messages that create a hazard to traffic on a public

roadway from which the Sign is visible.

- 2. Major Digital Signs, Minor Digital On-premises Signs, Minor Digital Offpremises Signs, and Minor Digital On-premises Off-premises Signs shall be located such that the Sign does not obscure a driver decision point. The Development Officer and Transportation Services shall be satisfied that each Copy Area:
 - a. does not physically obstruct the sightlines or view of a traffic control device or traffic control signal for oncoming vehicle traffic;
 - b. is not located in the field of view near or past the traffic control device or traffic control signal in the sightlines of oncoming vehicle traffic;
 - c. is not located in the field of view near or past other traffic conflict points such as intersections, merge points, exit ramps, or curved roadways; and
 - d. illumination does not compete with or dull the contrast of the traffic control device or traffic control signal for oncoming vehicle traffic.

Bylaw 17831 November 28, 2016

- Vember 28, 2016 2 Major
 - 3. Major Digital Signs, Minor Digital On-premises Signs, Minor Digital Offpremises Signs, and Minor Digital On-premises Off-premises Signs shall be located or constructed such that Sign illumination shall not project onto any surrounding residential premises, shall not face an abutting or adjacent Residential Use, shall not face an abutting or adjacent Residential-Related Use, and shall not face the Extended Medical Treatment Services Use to the satisfaction of the Development Officer.
 - 4. The intensity of exposed bulbs on a Sign, excluding Digital Signs, shall not exceed 1100 lumens.
 - 5. Major Digital Signs, Minor Digital On-premises Signs, Minor Digital Offpremises Signs, and Minor Digital On-premises Off-premises Signs shall use automatic light level controls to adjust light levels at night, under cloudy and other darkened conditions to reduce light pollution, in accordance with the following:
 - ambient light monitors shall automatically adjust the brightness level of the Copy Area based on ambient light conditions. Brightness levels shall not exceed 0.3 footcandles above ambient light conditions when measured from the Sign face at its maximum brightness, between sunset and sunrise, at those times determined by the Sunrise / Sunset calculator from the National Research Council of Canada;
 - b. Brightness level of the Sign shall not exceed 400 nits when measured from the sign face at its maximum brightness, between sunset and sunrise, at those times determined by the Sunrise/Sunset calculator from the national research Council of Canada; and
 - c. Signs abutting or adjacent to Natural Areas or Public Parks shall be deenergized daily between 12:00 AM – 5:00 AM.

Bylaw 16313 January 21, 2013

6. For all Sign Applications, the Development Officer shall have regard for the scale and architectural character of the building and the land use characteristics of surrounding development. The Development Officer shall

refuse any Sign Application that may adversely impact the amenities or character of the Zone.

7. For all Sign Applications for Major Digital Sign, Minor Digital On-premises Signs, Minor Digital Off-premises Signs, and Minor Digital On-premises Offpremises Signs, the Development Officer shall review the application in context with the surrounding development, such as (but not limited to): the architectural theme of the area; any historic designations; the requirements of any Statutory Plan; any streetscape improvements; proximity to residential development; driver decision points; and traffic conflict points. The Development Officer may require application revisions to mitigate the impact of a proposed Sign, and may refuse a permit that adversely impacts the built environment.

Bylaw 16313 January 21, 2013 Bylaw 17831 November 28, 2016

- 8. All Temporary Signs shall have a Development Permit approval tag issued by the City of Edmonton.
- 9. The Development Officer shall not approve an application for an On-premises Sign for a business that does not have a valid development approval to operate from the Site.
- 10. An approved Sign is not an approval for development on the Site.
- 11. The Development Officer may attach conditions to any Sign permit to ensure compliance to the regulations and to mitigate any effect that a Sign may have on surrounding properties. Conditions may include the duration that a permit is valid, the landscaping associated with a Sign, the maximum size of a Sign, the appearance of a Sign, the lighting of a Sign, and require applicants to at any time mitigate safety concerns identified by Transportation Services near traffic conflict points in accordance with 59.2(2).

Bylaw 16313 January 21, 2013

- 12. All Freestanding Signs, Temporary Signs, Major Digital Signs, Minor Digital Onpremises Signs, Minor Digital Off-premises Signs, and Minor Digital Onpremises Off-premises Signs shall be located so that all portions of the Sign and its support structure are completely located within the property and no part of the Sign may project beyond the property lines unless otherwise specified in a Sign Schedule.
- 13. Unless otherwise stated on an application, all Signs are permanent.
- 14. Photovoltaic cells, solar panels, or solar collectors and ancillary equipment may be part of the Sign structure in order to provide electrical power solely to the Copy Area. Photovoltaic cells, solar panels, or solar collectors and ancillary equipment may extend above the maximum Sign Height to the satisfaction of the Development Officer. It must be demonstrated that the additional Height is required to achieve sufficient solar exposure to provide electrical power to the Sign.

Bylaw 16032

March 12, 2012

15. Major Digital Signs, Minor Digital On-premises Signs, Minor Digital Offpremises Signs, and Minor Digital On-premises Off-premises Signs shall not be Roof Signs, Projecting Sighs or Temporary Signs.

Bylaw 16313 January 21, 2013

16. The maximum duration of display for each Temporary On-premises Sign shall be 365 days, unless otherwise specified in the Sign Schedule. Temporary On-premises Signs shall be removed on or before the date that the Development Permit expires.

Bylaw 16313 January 21, 2013

17. The maximum duration of display for each Temporary Off-premises Sign shall be 30 days, unless otherwise specified in the Sign Schedule. Temporary Off-premises Signs shall be removed on or before the date that the Development Permit expires.

59.3 Comprehensive Sign Design Plan

- An applicant may submit a Comprehensive Sign Design Plan for Sign development that shall comply with the regulations of the applicable Sign Schedule. A Comprehensive Sign Design Plan is subject to the provisions of this subsection and subsection 13.4. A Comprehensive Sign Design Plan may be applied for in any Zone.
- 2. Comprehensive Sign Design Plans shall be consistent with the overall intent of this Bylaw and the provisions of the applicable Sign Schedule with respect to the type of allowable Signs listed in the land use Zones and the maximum Sign Area regulations.

Bylaw 17831

- November 28, 2016
 3. The Development Officer shall assess the merits of the Comprehensive Sign Design Plan and may use their variance power to grant exceptions to the Sign Schedule to permit the Comprehensive Sign Design Plan if the Plan complies with the following requirements:
 - a. the Comprehensive Sign Design Plan is consistent with the Sign development intended in the Sign Schedule which applies to the Zone in that it is proposed; and
 - b. the Comprehensive Sign Design Plan results in a greater degree of visual harmony between the proposed Sign and the building or Site than would be possible through the provisions of the applicable Sign Schedule having regard for the factors listed in clause (a) above.

Schedule 59A

Bylaw 15892 October 11, 2011

59A.1 The following Zones refer to regulations found in Schedule 59A

	100	RF1	Single Detached Residential Zone
	115	RSL	Residential Small Lot Infill
	120	RF2	Low Density Infill Zone
	130	RPL	Planned Lot Residential
	140	RF3	Low Density Development Zone
	150	RF4	Semi-detached Residential Zone
	160	RF5	Row Housing Zone
	165	UCRH	Urban Character Row Housing
	170	RF6	Medium Density Multiple Family Zone
	240	RR	Rural Residential Zone
	250	RMH	Mobile Home Zone
	570	CS1	Community Services 1 Zone
	571	CS2	Community Services 2 Zone
	572	CS3	Community Services 3 Zone
	573	CS4	Community Services 4 Zone
	610	AG	Agricultural Zone
	620	AGU	Urban Reserve Zone
	630	AGI	Industrial Reserve Zone
	920.8	TSDR	Terwillegar Single Detached Residential
	920.9	TSLR	Terwillegar Small Lot Residential Zone
	940.5	GLD	Griesbach Low Density Residential Zone
	940.9	GLG	Griesbach Low Density Residential with Garage Suites Zone
	950.6	CCLD	Clareview Campus Low Density Residential Zone
	950.7	CCSF	Clareview Campus Single Family Residential Zone
	980	HVLD	Special Area Heritage Valley Low Density Zone
o al		nos ma	walso refer to regulations in other Sign Schedules or have

The above Zones may also refer to regulations in other Sign Schedules or have additional regulations within the Zone. In case of a conflict between the Zones listed on this Sign Schedule and the Zone regulations, the Zone regulations prevail.

59A.2 Regulations for Permitted Signs

 On a Site for a Show Home or Residential Sales Centre, Fascia On-premises Signs identifying the builder, contractor or real estate company associated with the Show Home or Residential Sales Centre shall be allowed on Site. The maximum Area for any such single Sign shall not exceed 2.0 m² and the top of the Sign shall not be located higher than the second Storey.

- 2. A maximum of two Fascia On-premises Signs on any Site of a Non-residential Use shall be allowed. The Signs shall only face a public roadway other than a Lane and the Signs may be illuminated. The maximum Area for any such single Sign shall not exceed 2.0 m². A Fascia Sign shall not extend higher than 75 cm above the floor of the second Storey. The top of a Fascia Sign on a one Storey building shall not extend more than 30 cm above the building roof or parapet wall. Any Fascia Sign, which extends over a public right-of-way or passageway intended for pedestrian travel shall maintain a minimum clearance of 2.4 m.
- 3. A maximum of two Freestanding On-premises Signs may be placed at each entrance to a subdivision, neighbourhood or Mobile Home Park. The Signs shall not exceed a Height of 1.8 m and shall have a maximum Area of 4 m². The Copy on such Signs shall be restricted to the marketing name of the subdivision and the official municipal name of the neighbourhood. The marketing name of the subdivision and the official municipal name of the neighbourhood shall be of equal prominence and shall be located entirely upon private property within the Area they refer. The marketing name shall not be the same as an official municipal name previously assigned to another neighbourhood in the City of Edmonton.
- 4. A maximum of two Fascia On-premises Signs may be placed on permitted structures at each entrance to a subdivision, neighbourhood or Mobile Home Park. The Signs shall not exceed the Height of the structure and shall have a maximum Area of 4 m². The Copy on such Signs shall be restricted to the marketing name of the subdivision and the official municipal name of the neighbourhood. The marketing name of the subdivision and the official municipal name of the neighbourhood shall be of equal prominence and shall be located entirely upon private property within the Area to which they refer. The marketing name of a neighbourhood shall not be the same as an official municipal name previously assigned to another neighbourhood in the City of Edmonton.

59A.3 Regulations for Discretionary Signs

Bylaw 17831 November 28, 2016

1. On any Site of a non-Residential Use, the Development Officer may approve a Freestanding On-premises Sign if the design of the Sign is compatible with the character of the existing development and the neighbourhood. A maximum of two Freestanding On-premises Signs shall be allowed. The Signs shall only face a public roadway other than a Lane, and the Signs may be illuminated. The maximum Area for any such Sign shall not exceed 3 m² and the maximum Height shall be 1.8 m.

Bylaw 16313 January 21, 2013

2. In developing areas, three non-illuminated Temporary On-premises Signs shall be allowed for each entrance roadway. The Sign shall be located wholly within the boundary of the subdivision or neighbourhood that it identifies. The maximum duration of display for each Temporary On-premises Sign shall be 365 days. The maximum Height of the Sign shall be 3.0 m and the maximum Area shall be 5.0 m²

Bylaw 16313 January 21, 2013

- 3. On a Site containing a show home or Residential Sales Centre, one Temporary On-premises Sign shall be allowed. The maximum Area of this Sign shall not exceed 5.0 m² and the maximum Height shall not exceed 3.0 m.
- 4. Freestanding Off-premises Signs shall be subject to the following Regulations:
 - a. Freestanding Off-premises Sign permits may be approved for a period of up to five years; and
 - b. all proposed Freestanding Off-premises Sign locations shall be reviewed in context with the surrounding development, such as (but not limited to): the architectural theme of the area; any historic designations; the requirements of any Statutory Plan; any streetscape improvements; and proximity to residential development. The Development Officer may require revisions to the application to mitigate the impact of a proposed Off-premises Sign or may refuse a permit that adversely impacts the built environment.

Bylaw 16313 January 21, 2013

- 5. On a Site containing a Religious Assembly, one Temporary On-premises Sign shall be allowed. The maximum Area of this Sign shall not exceed 5.0 m² and the maximum Height shall not exceed 3.0 m.
- 6. In developing residential areas, Freestanding On-premises Signs for real estate purposes shall be allowed and are subject to the following regulations:
 - a. Freestanding On-premises Sign Development Permits may be approved for a period of up to 5 years;
 - b. Freestanding On-premises Signs may be illuminated but shall not have any flashing or running lights;
 - c. Freestanding On-premises Signs shall have a maximum Height of 4.0 m and a maximum Area of 12 $m^{2;}$
 - d. Only one Sign shall be allowed for each approved Site and shall be located wholly within the boundary of the subdivision or neighbourhood that it identifies; and
 - e. all proposed Freestanding On-premises Sign Sites shall be reviewed in context with the surrounding development, including consideration of: the architectural theme of the area; any historic designations; the requirements of any Statutory Plan; any streetscape improvements; and proximity to residential development. The Development Officer may require revisions to the application to mitigate the impact of a proposed On-premises Sign or may refuse a Development Permit that adversely impacts the surrounding development.

Bylaw 15892 October 11, 2011

- 7. Minor Digital On-premises Signs, Minor Digital On-premises Off-premises Signs, and Minor Digital Off-premises Signs shall be subject to the following regulations:
 - a. an application for the renewal of a Sign with a lawful permit existing at the time of the passage of Bylaw 15892 will not be refused for the sole reason

Edmonton Zoning Bylaw 12800

that it does not comply with all development regulations of this Bylaw. Application renewals shall demonstrate that the Sign meets the automatic light level controls outlined in Section 59.2(5) and traffic safety regulations in Section 59.2(2).

Schedule 59B

Bylaw 15892 October 11, 2011

59B.1 The following Zones refer to the regulations found in Schedule 59B:

210	RA7	Low Rise Apartment Zone
220	RA8	Medium Rise Apartment Zone
230	RA9	High Rise Apartment Zone
860		The Quarters Overlay
910.8	HDR	High Density Residential Zone
910.10	RMU	Residential Mixed Use Zone
950.4	CCHD	Clareview Campus High Density Residential Zone
950.5	CCMD	Clareview Campus Medium Density Residential Zone
960.4	RA7a	Ambleside Low-Rise Apartment Zone

The above Zones may also refer to regulations in other Sign Schedules or have additional regulations within the Zone. In case of a conflict between the Zones listed on this Sign Schedule and the Zone regulations, the Zone regulations prevail.

59B.2 Regulations for Permitted Signs

- 1. Fascia On-premises Signs other than those Fascia On-premises Signs listed in clause (b) below, shall be subject to the following regulations:
 - a. Fascia On-premises Signs shall only face a public roadway other than a Lane;
 - b. the maximum Area for any Fascia On-premises Sign shall not exceed 3 m²;
 - c. Fascia On-premises Signs shall not extend higher than 75 cm above the floor of the second Storey. The top of a Fascia On-premises Sign shall not extend more than 30 cm above the building roof or parapet wall;
 - d. any Fascia On-premises Sign that extends over a public right-of-way or passageway intended for pedestrian travel shall maintain a minimum clearance of 2.4 m; and
 - e. Fascia On-premises Signs may be illuminated.
- 2. A maximum of two Freestanding On-premises Signs may be placed at each entrance to a subdivision, neighbourhood or Mobile Home Park. The Signs shall not exceed a Height of 1.8 m and shall have a maximum Area of 4 m². The Copy on such Signs shall be restricted to the marketing name of the subdivision and the official municipal name of the neighbourhood. The marketing name of the subdivision and an official municipal name of the neighbourhood shall be of equal prominence and shall be located entirely upon private property within the area they refer. The marketing name shall not be the same as the official municipal name previously assigned to another

neighbourhood in the City of Edmonton.

- 3. A maximum of two Fascia On-premises Signs may be placed on permitted structures at each entrance to a subdivision, neighbourhood or Mobile Home Park. The Signs shall not exceed the Height of the structure and shall have a maximum Area of 4 m². The Copy on such Signs shall be restricted to the marketing name of the subdivision and the official municipal name of the neighbourhood. The marketing name of the subdivision and the official municipal name of the neighbourhood shall be of equal prominence and shall be located entirely upon private property within the area to which they refer. The marketing name of a neighbourhood shall not be the same as an official municipal name previously assigned to another neighbourhood in the City of Edmonton.
- 4. Projecting On-premises Signs shall be subject to the following regulations:

Bylaw 16733 July 6, 2015

- a. Projecting On-premises Signs shall not be less than 2.4 m above Grade;
- b. the top of any Projecting On-premises Signs on a building two Storeys or higher shall not extend more than 75 cm above the floor of the second Storey;
- c. any Projecting On-premises Sign and its supporting structure may project a maximum of 1.5 m;
- d. the horizontal separation distance between any Projecting On-premises Sign and its support structure and the curb line of a public roadway shall be not less than 0.6 m;
- e. Projecting On-premises Signs may be illuminated;
- f. not more than one Projecting On-premises Sign shall be allowed for each individual premises Frontage; and
- g. Projecting On-premises Signs shall be erected in such manner that the structural support elements are designed or concealed so as to appear as an integral part of the overall Sign design, and such that no angle iron bracing, guide wires or similar support elements are visible from a public roadway or other public right-of-way.

59B.3 Regulations for Discretionary Signs

- 1. Freestanding On-premises Signs shall be subject to the following regulations:
 - Freestanding On-premises Signs may be allowed on Frontages abutting a public roadway other than a Lane to a maximum of two Freestanding Onpremises Signs;
 - b. Freestanding On-premises Signs shall only face a public roadway other than a Lane;
 - c. the maximum Height for Freestanding On-premises Signs shall be 1.8 m;
 - d. the maximum Area for any Freestanding On-premises Sign shall not exceed 3 $\mbox{m}^2;$ and
 - e. Freestanding On-premises Signs may be illuminated.

Bylaw 16313 January 21, 2013

- 2. Temporary On-premises Signs shall be subject to the following regulation:
 - a. in developing areas, one Temporary On-premises Sign shall be allowed for each entrance roadway, to a maximum of five Signs. The Sign shall be located wholly within the boundary of the subdivision or neighbourhood, which it identifies. The maximum duration of display for each Temporary On-premises Sign shall be 730 days. The maximum Height and Area of the Sign shall be determined in the following manner:
 - i. where the proposed Sign location is within 60.0 m of an existing residential area, the maximum Height of the Sign shall be 3.0 m and the maximum Area shall be 5 m². The Sign shall not be illuminated; and
 - ii. where the proposed Sign location is not within 60.0 m of an existing residential area, the maximum Height of the Sign shall be 4.0 m and the maximum Area shall be 12 m^2 . The Sign may be illuminated.

Bylaw 15892

October 11, 2011

- 3. Minor Digital On-premises Signs, Minor Digital On-premises Off-premises Signs, and Minor Digital Off-premises Signs shall be subject to the following regulations:
 - an application for the renewal of a Sign with a lawful permit existing at the time of the passage of Bylaw 15892 will not be refused for the sole reason that it does not comply with all development regulations of this Bylaw.
 Application renewals shall demonstrate that the Sign meets the automatic light level controls outlined in Section 59.2(5) and traffic safety regulations in Section 59.2(2).

Schedule 59C

Bylaw 15892 October 11, 2011

59C.1 The following Zones refer to the regulations found in Schedule 59C:

510	US	Urban Services Zone
520	PU	Public Utility Zone
530	AP	Public Parks Zone
570	CS1	Community Services 1 Zone

571 CS2 Community Services 2 Zone

The above Zones may also refer to regulations in other Sign Schedules or have additional regulations within the Zone. In case of a conflict between the Zones listed on this Sign Schedule and the Zone regulations, the Zone regulations prevail.

59C.2. Regulations for Permitted Signs

- 1. Fascia On-premises Signs shall be subject to the following regulations:
 - a. Fascia On-premises Signs shall only face a public roadway other than a Lane;
 - b. The maximum Area for any single Fascia On-premises Sign shall not exceed

3 m²;

- c. Any Fascia On-premises Sign shall not extend higher than 75 cm above the floor of the second Storey. The top of a Fascia Sign shall not extend more than 30 cm above the building roof or parapet wall;
- d. Any Fascia On-premises Sign that extends over a public right-of-way or passageway intended for pedestrian travel shall maintain a minimum clearance of 2.4 m; and
- e. Fascia On-premises Signs may be illuminated.
- 2. Projecting On-premises Signs shall be subject to the following regulations:
 - a. Projecting On-premises Signs shall only face a public roadway other than a Lane;
 - b. the maximum area for any single Projecting On-premises Sign shall not exceed 3 m²;

Bylaw 16733 July 6, 2015

- c. any Projecting On-premises Sign shall not be less than 2.4 m above Grade;
- d. the top of a Projecting On-premises Sign on a building two Storeys or higher shall not extend more than 75 cm above the floor of the second Storey;
- e. any Projecting On-premises Sign and its supporting structure may project a maximum of 1.5 m;
- f. the horizontal separation distance between a Projecting On-premises Sign and its support structure and the curb line of a public roadway shall be not less than 0.6 m;
- g. not more than one Projecting On-premises Sign shall be allowed for each individual premises Frontage;
- Projecting On-premises Signs shall be erected in such manner that the structural support elements are designed or concealed so as to appear as an integral part of the overall Sign design and such that no angle iron bracing, guide wires or similar support elements are visible from a public roadway or other public right-of-way; and
- i. Projecting On-premises Signs may be illuminated.

Bylaw 16313 January 21,2013

- 3. Temporary On-premises Signs shall be subject to the following regulations:
 - a. Two Temporary Signs shall be allowed per Site;
 - b. Temporary On-premises Signs shall be located within the property lines of the Site. A Temporary On-premises Sign shall not interfere with access to or from the Site and shall not impair the sight lines for vehicular traffic;
 - c. Temporary On-premises Signs may be illuminated but shall not have any flashing or running lights; and
 - d. Temporary On-premises Signs shall have a maximum Height of 3.0 m and a maximum Area of 5 $\mbox{m}^2.$

59C.3 Regulations for Discretionary Signs

- 1. Freestanding On-premises Signs shall be subject to the following regulations:
 - a. Freestanding On-premises Signs may be allowed on Frontages abutting a public roadway other than a Lane to a maximum of two Freestanding Onpremises Signs;
 - b. Freestanding On-premises Signs shall only face a public roadway other than a Lane;
 - where the Freestanding On-premises Sign location is within 60.0 m of a Residential Zone and not separated by an arterial roadway, the maximum Height of the Sign shall not exceed 3.0 m and the maximum Area shall not exceed 3 m². The Sign shall not be illuminated;
 - d. Where a Freestanding On-premises Sign location is more than 60.0 m from a Residential Zone and abuts an arterial roadway or a Sign location is more than 60.0 m from a Residential Zone and abuts a Commercial Zone, the maximum Height of the Sign shall not exceed 8.0 m and the maximum Area shall not exceed 20 m²;
 - e. Freestanding On-premises Signs may be illuminated; and
 - f. Freestanding On-premises Signs may have corporate sponsor's Logogram(s) up to a total of 25% of the Sign Area.

Bylaw 15892

October 11, 2011

- g. deleted
- 2. Freestanding Off-premises Signs shall be subject to the following Regulations:
 - a. Freestanding Off-premises Sign permits may be approved for a period of up to five years;
 - b. all proposed Freestanding Off-premises Sign locations shall be reviewed in context with the surrounding development, such as (but not limited to): the architectural theme of the area; any historic designations; the requirements of any Statutory Plan; any streetscape improvements; and proximity to residential development. The Development Officer may require revisions to the application to mitigate the impact of a proposed Off-premises Sign or may refuse a permit that adversely impacts the built environment; and

Bylaw 12832 July 4, 2001

c. An application for the renewal of a Sign with a lawful permit existing at the time of the passage of this Bylaw will not be refused for the sole reason that it does not comply with development regulations of this Bylaw.

Bylaw 15892 October 11, 2011

- 3. Minor Digital On-premises Signs shall be subject to the following regulations:
 - a. The maximum Height shall be 8.0 m;
 - b. The maximum Width shall be 8.0 m;
 - c. The maximum Area shall be:
 - i. 3.0 m² for proposed Signs that are Fascia Signs; or

- ii.8.0 m² for proposed Signs that are Freestanding Signs. The maximum combined Area of Digital Sign Copy and any other type of Copy included on the same Sign face shall not exceed 20 m²;
- d. proposed Sign locations shall be separated from any other Digital Sign greater than 8 m² or Off-premises Sign as follows:

Proposed Sign Area	Minimum separation distance from other Digital Sign greater than 8 m ² or Off-premises Sign
Greater than 8 m ² to less than 20 m ²	100 m
20 m ² to 40 m ²	200 m
Greater than 40 m ²	300 m

The separation shall be applied from the larger Off-premises Sign or Digital Sign location;

- e. the top of proposed Signs that are Fascia Signs shall not extend more than 30 cm above the building roof or parapet wall;
- f. proposed Signs that are Fascia Signs shall have structural elements concealed from view;
- g. proposed Signs that are Fascia Signs shall not extend more than 40 cm out from the wall or structure and shall not extend beyond the horizontal limits of the wall; and
- h. proposed Signs that are Fascia Signs extending over a public right-of-way or passageway intended for pedestrian travel shall maintain a minimum clearance of 2.4 m.

Bylaw 15892

October 11, 2011

- 4. Minor Digital On-premises Off-premises Signs and Minor Digital Off-premises Signs shall be subject to the following regulations:
 - a. The maximum Height shall be 8.0 m;
 - b. The maximum Width shall be 8.0 m;
 - c. The maximum Area shall be:
 - i. 3.0 m² for proposed Signs that are Fascia Signs; or
 - ii.8.0 m² for proposed Signs that are Freestanding Signs. The maximum combined Area of Digital Sign Copy and any other type of Copy included on the same Sign face shall not exceed 20 m²;
 - d. proposed Sign locations shall be separated from any other Digital Sign greater than 8 m² or Off-premises Sign as follows:

Proposed Sign Area	Minimum separation distance from Digital Signs greater than 8 m ² or Off-premises Sign
Greater than 8 m ² to less than 20 m ²	100 m
20 m ² to 40 m ²	200 m
Greater than 40 m ²	300 m

Edmonton Zoning Bylaw 12800

The separation shall be applied from the larger Off-premises Sign or Digital Sign location;

- e. the top of proposed Signs that are Fascia Signs shall not extend more than 30 cm above the building roof or parapet wall;
- f. proposed Signs that are Fascia Signs shall have structural elements concealed from view;
- g. proposed Signs that are Fascia Signs shall not extend more than 40 cm out from the wall or structure and shall not extend beyond the horizontal limits of the wall; and
- h. proposed Signs that are Fascia Signs extending over a public right-of-way or passageway intended for pedestrian travel shall maintain a minimum clearance of 2.4 m.
- i. proposed Signs with an Area greater than 8 m² shall not be located within any Setback; and
- j. an application for the renewal of a Sign with a lawful permit existing at the time of the passage of Bylaw 15892 will not be refused for the sole reason that it does not comply with all development regulations of this Bylaw. Application renewals shall demonstrate that the Sign meets the automatic light level_controls outlined in Section 59.2(5) and traffic safety regulations in Section 59.2(2).

Schedule 59D

Bylaw 15892 October 11, 2011

59D.1 The following Zones refer to the regulations found in Schedule 59D:

- 310 CNC Neighbourhood Convenience Commercial Zone
- 920.10 TMU Terwillegar Mixed Use Zone
- 950.8 CCNC Clareview Campus Neighbourhood Commercial Zone

The above Zones may also refer to regulations in other Sign Schedules or have additional regulations within the Zone. In case of a conflict between the Zones listed on this Sign Schedule and the Zone regulations, the Zone regulations prevail.

59D.2 Regulations for Permitted Signs

- 1. Fascia On-premises Signs shall be subject to the following regulations:
 - a. Fascia On-premises Signs shall only face a public roadway other than a Lane;
 - b. any Fascia On-premises Sign shall not extend higher than 75 cm above the floor of the third Storey. The top of a Fascia Sign on a one Storey building or two Storey building shall not extend more than 30 cm above the building roof or parapet wall;
 - c. any Fascia On-premises Sign that extends over a public right-of-way or passageway intended for pedestrian travel shall maintain a minimum clearance of 2.4 m;
 - d. any Fascia On-premises Sign may cover up to 50% of the face of the wall

where it is displayed; and

- e. Fascia On-premises Signs may be illuminated.
- 2. Projecting On-premises Signs shall be subject to the following regulations:
 - a. Projecting On-premises Signs shall only face a public roadway other than a Lane;
 - b. any Projecting On-premises Sign shall not be less than 2.4 m above Grade;
 - c. the top of a Projecting On-premises Sign on a building two Storeys or higher shall not extend more than 75 cm above the floor of the second Storey;
 - d. any Projecting On-premises Sign and its supporting structure may project a maximum of 2.0 m;
 - e. the horizontal separation distance between a Projecting On-premises Sign and its support structure and the curb line of a public roadway shall be not less than 0.6 m;
 - f. not more than one Projecting On-premises Sign shall be allowed for each individual business premises Frontage;
 - g. Projecting On-premises Signs shall be erected in such manner that the structural support elements are designed or concealed so as to appear as an integral part of the overall Sign design and such that no angle iron bracing, guide wires or similar support elements are visible from a public roadway or other public right-of-way; and
 - h. Projecting On-premises Signs may be illuminated.
- 3. Freestanding On-premises Signs shall be subject to the following regulations:
 - a. the maximum Height of a Freestanding On-premises Sign shall be 8.0 m;
 - the maximum Area of a Freestanding On-premises Sign shall not exceed 20 m²;
 - c. the maximum number of Freestanding On-premises Signs shall not exceed one per Frontage abutting a public roadway;

Bylaw 15735 June 20, 2011 Bylaw 15892 October 11, 2011

> d. the maximum number of Freestanding On-premises Signs, Roof Onpremises Signs, Major Digital Signs, Minor Digital On-premises Signs, Minor Digital On-premises Off-premises Signs, and Minor Digital Off-premises Signs on a Site shall be four;

Bylaw 15892 October 11, 2011

- e. Freestanding On-premises Signs shall have a 30.0 m radial separation distance from any other Freestanding On-premises Sign or Digital Sign that is a Freestanding Sign on the same Site. This excludes Digital Signs that are located on the same Freestanding Sign structure as the Freestanding On-premises Sign; and
- f. Freestanding On-premises Signs may be illuminated.

Bylaw 16313 January 21, 2013

- 4. Temporary On-premises Signs shall be subject to the following regulations:
 - a. for a single tenant Site with a Frontage of greater than 30.0 m, not more than two Temporary On-premises Signs shall be allowed per Frontage;
 - b. for a multiple tenant development with a Frontage of greater than 30.0 m, one Temporary On-premises Sign shall be allowed for each 30.0 m of Frontage with a minimum separation space of 30.0 m between each Sign. The maximum number of Temporary On-premises Signs shall be five;
 - c. notwithstanding 59D.2(4)(a) and 59D2.(4)(b), where a Site with a Frontage of less than 30.0 m exists, an applicant may, by providing to the Development Officer written consent from the owners of adjacent Sites, identify to the Development Officer, a combination of Sites having a total Frontage of 30.0 m or more, in order to allow placement of a Sign;
 - d. Temporary On-premises Signs shall be located within the property lines of the Site. A Temporary On-premises Sign shall not interfere with access to or from the Site and shall not impair the sight lines for vehicular traffic;
 - e. Temporary On-premises Signs may be illuminated but shall not have any flashing or running lights;
 - f. Temporary On-premises Freestanding Signs shall have a maximum Height of 3.0 m and a maximum Area of 5 m²; and
 - g. Temporary On-premises Signs that are Volumetric Signs shall not exceed the maximum Building Height of the Zone. For Temporary Roof Onpremises Signs that are Volumetric Signs, the combined Height of the Sign and building shall not exceed the Height of the Zone.

59D.3 Regulations for Discretionary Signs

- 1. Roof On-premises Signs shall be subject to the following regulations:
 - a. Roof On-premises Signs shall only be allowed on shopping centre Sites with a minimum Area of 2 ha;
 - b. the combined Height of any Roof On-premises Sign and building shall not exceed the Height of the Zone;
 - c. Roof On-premises Signs shall not face an abutting Residential Zone;
 - a Roof On-premises Sign may be allowed as a replacement for one Freestanding Sign. However, if the Site has a single Frontage, the Development Officer may exercise discretion to allow a Roof On-premises Sign if the addition of the Sign does not adversely impact the amenities or character of the Zone;
 - e. the maximum Area of any Roof On-premises Sign shall not exceed 20 m²;
 - f. Roof On-premises Signs may be illuminated;

Bylaw 15892 October 11, 2011

g. all proposed Roof On-premises Sign locations shall be reviewed in context with the surrounding development, such as (but not limited to): the architectural theme of the area; any historic designations; the requirements of any Statutory Plan; and any streetscape improvements; h. the maximum number of Freestanding On-premises Signs and Roof Onpremises Signs on a Site shall be four; and

Bylaw 15892 October 11, 2011

- i. the maximum number of Freestanding On-premises Signs, Roof Onpremises Signs, Major Digital Signs, Minor Digital On-premises Signs, Minor Digital On-premises Off-premises Signs, and Minor Digital Off-premises Signs on a Site shall be four.
- 2. Freestanding Off-premises Signs shall be subject to the following Regulations:
 - a. Freestanding Off-premises Sign permits may be approved for a period of up to five years;
 - b. all proposed Freestanding Off-premises Sign locations shall be reviewed in context with the surrounding development, such as (but not limited to): the architectural theme of the area; any historic designations; the requirements of any Statutory Plan; any streetscape improvements; and proximity to residential development. The Development Officer may require revisions to the application to mitigate the impact of a proposed Off-premises Sign or may refuse a permit that adversely impacts the built environment.

Bylaw 12832 July 4, 2001

c. An application for the renewal of a Sign with a lawful permit existing at the time of the passage of this Bylaw will not be refused for the sole reason that it does not comply with development regulations of this Bylaw.

Bylaw 15892 October 11, 2011

- 3. Minor Digital On-premises Signs shall be subject to the following regulations:
 - a. The maximum Height shall be 8.0 m;
 - b. The maximum Width shall be 8.0 m;
 - c. The maximum Area shall be:
 - i. 10.0 m², to a maximum of 25% wall coverage for proposed Signs that are Fascia Signs; or
 - ii. 10.0 m² for proposed Signs that are Freestanding Signs. The maximum combined Area of Digital Sign Copy and any other type of Copy on the same Sign face shall not exceed 20.0 m²;
 - d. proposed Sign locations shall be separated from any other Digital Sign greater than 8 m² or Off-premises Sign as follows:

Proposed Sign Area	Minimum separation distance from Digital Signs greater than 8 m ² or Off-premises Sign
Greater than 8 m ² to less than 20 m ²	100 m
20 m ² to 40 m ²	200 m
Greater than 40 m ²	300 m

The separation shall be applied from the larger Off-premises Sign or Digital Sign location;

- e. the top of proposed Signs that are Fascia Signs shall not extend more than 30 cm above the building roof or parapet wall;
- f. proposed Signs that are Fascia Signs shall have structural elements concealed from view;
- g. proposed Signs that are Fascia Signs shall not extend more than 40 cm out from the wall or structure and shall not extend beyond the horizontal limits of the wall; and
- h. proposed Signs that are Fascia Signs extending over a public right-of-way or passageway intended for pedestrian travel shall maintain a minimum clearance of 2.4 m.
- the maximum number of Freestanding On-premises Signs, Roof Onpremises Signs, Major Digital Signs, Minor Digital On-premises Signs, Minor Digital On-premises Off-premises Signs and Minor Digital Off-premises Signs on a Site shall be four.

Bylaw 15892 October 11 201

- October 11, 2011
 - 4. Minor Digital On-premises Off-premises Signs and Minor Digital Off-premises Signs shall be subject to the following regulations:
 - a. The maximum Height shall be 8.0 m;
 - b. The maximum Width shall be 8.0 m;
 - c. The maximum Area shall be:
 - i. 10.0 m², to a maximum of 25% wall coverage for proposed Signs that are Fascia Signs; or
 - ii. 10.0 m² for proposed Signs that are Freestanding Signs. The maximum combined Area of Digital Sign Copy and any other type of Copy on the same Sign face shall not exceed 10.0 m²;
 - d. proposed Sign locations shall be separated from any other Digital Sign greater than 8 m² or Off-premises Sign as follows:

Proposed Sign Area	Minimum separation distance from Digital Signs greater than 8 m ² or other Off-premises Sign
Greater than 8 m ² to less than 20 m ²	100 m
20 m ² to 40 m ²	200 m
Greater than 40 m ²	300 m

The separation shall be applied from the larger Off-premises Sign or Digital Sign location;

- e. the top of proposed Signs that are Fascia Signs shall not extend more than 30 cm above the building roof or parapet wall;
- f. proposed Signs that are Fascia Signs shall have structural elements concealed from view;
- g. proposed Signs that are Fascia Signs shall not extend more than 40 cm out from the wall or structure and shall not extend beyond the horizontal limits of the wall; and
- h. proposed Signs that are Fascia Signs extending over a public right-of-way

Edmonton Zoning Bylaw 12800

or passageway intended for pedestrian travel shall maintain a minimum clearance of 2.4 m.

- i. proposed Signs with an Area greater than 8 m² shall not be located within any Setback;
- j. the maximum number of Freestanding On-premises Signs, Roof Onpremises Signs, Major Digital Signs, Minor Digital On-premises Signs, Minor Digital On-premises Off-premises Signs and Minor Digital Off-premises Signs on a Site shall be four; and
- an application for the renewal of a Sign with a lawful permit existing at the time of the passage of Bylaw 15892 will not be refused for the sole reason that it does not comply with all development regulations of this Bylaw. Application renewals shall demonstrate that the Sign meets the automatic light level controls outlined in Section 59.2(5) and traffic safety regulations in Section 59.2(2).

Schedule 59E

Bylaw 15892 October 11, 2011

59E.1 The following Zones refer to the regulations found in Schedule 59E:

- 320 CSC Shopping Centre Zone
- 819 Pedestrian Commercial Shopping Street Overlay
- 821 Alberta Avenue Pedestrian Commercial Shopping Street Overlay
- 940.6 GVC Griesbach Village Centre Zone
- 960.5 CSCa Ambleside Shopping Centre Zone
- 960.6 UVCa Ambleside Urban Village Commercial Zone

The above Zones may also refer to regulations in other Sign Schedules or have additional regulations within the Zone. In case of a conflict between the Zones listed on this Sign Schedule and the Zone regulations, the Zone regulations prevail.

59E.2 Regulations for Permitted Signs

- 1. Fascia On-premises Signs shall be subject to the following regulations:
 - Fascia On-premises Signs shall only face a public roadway other than a Lane;
 - any Fascia On-premises Sign shall not extend higher than 75 cm above the floor of the third Storey. The top of a Fascia Sign on a one Storey building or two Storey building shall not extend more than 30 cm above the building roof or parapet wall;
 - c. any Fascia On-premises Sign that extends over a public right-of-way or passageway intended for pedestrian travel shall maintain a minimum clearance of 2.4 m;
 - d. any Fascia On-premises Sign may cover up to 50% of the face of the wall where it is displayed; and
 - e. Fascia On-premises Signs may be illuminated.
- 2. Projecting On-premises Signs shall be subject to the following regulations:

- a. any Projecting On-premises Sign shall not be less than 2.4 m above Grade;
- b. the top of a Projecting On-premises Sign on a building two Storeys or higher shall not extend more than 75 cm above the floor of the second Storey;
- c. any Projecting On-premises Sign and its supporting structure may project a maximum of 2.0 m;
- d. the horizontal separation distance between a Projecting On-premises Sign and its support structure and the curb line of a public roadway shall be not less than 0.6 m;
- e. not more than one Projecting On-premises Sign shall be allowed for each individual business premises Frontage;
- f. Projecting On-premises Signs shall be erected such that the structural support elements are designed or concealed so as to appear as an integral part of the overall Sign design and such that no angle iron bracing, guide wires or similar support elements are visible from a public roadway or other public right-of-way; and
- g. Projecting On-premises Signs may be illuminated.
- 3. Freestanding On-premises Signs shall be subject to the following regulations:

Bylaw 17831 November 28, 2016

- a. the maximum Height of a permitted Freestanding On-premises Sign is 8.0 m. The Development Officer may use their variance power to allow a Freestanding On-premises Sign up to 10.0 m in Height if a Site zoned residential is not within 60.0 m of the commercial Site;
- b. the maximum allowable Freestanding On-premises Sign Area shall be 20 $\mbox{m}^2;$

Bylaw 15892 October 11, 2011

c. the maximum number of Freestanding On-premises Signs, Roof Onpremises Signs, Major Digital Signs, Minor Digital On-premises Signs, Minor Digital Off-premises Signs, and Minor Digital On-premises Off-premises Signs on a Site shall be four;

Bylaw 15735 June 20, 2011

d. Freestanding On-premises Sign locations shall have a minimum Setback3.0 m where the Site shares a property line with another Site;

Bylaw 15892 October 11, 2011

e. Freestanding On-premises Signs shall have a 45.0 m radial separation distance from any other Freestanding On-premises Sign, Major Digital Sign, Minor Digital On-premises Sign, Minor Digital Off-premises Sign or Minor Digital On-premises Off-premises Sign that is a Freestanding Sign on the same Site. This excludes Digital Signs that are located on the same Freestanding Sign structure as the proposed Freestanding On-premises Sign; and

Bylaw 15892

October 11, 2011

f. Freestanding On-premises Signs may be Mechanical Signs.

Bylaw 16313 January 21, 2013

- 4. Temporary On-premises Signs shall be subject to the following regulations:
 - a. for a single tenant Site with a Frontage greater than 30.0 m, not more than two Temporary On-premises Signs shall be allowed. The maximum number of Temporary Signs, whether On-premises or Off-premises, shall be two. Where the Site has a Frontage greater than 100.0 m, the Development Officer may use discretion to increase the maximum number of Temporary On-premises Signs allowed per Site;
 - b. for a multiple tenant development with a Frontage of greater than 30.0 m, one Temporary On-premises Sign shall be allowed for each 30.0 m of Frontage with a minimum separation space of 30.0 m between each Sign. The maximum number of Temporary On-premises Signs shall be five. Where multiple tenant Sites have a Frontage greater than 300.0 m, the Development Officer may use discretion to increase the maximum number of Temporary On-premises Signs allowed per Site;
 - c. notwithstanding clause (b) above, where a Site with a Frontage of less than 30.0 m exists, an applicant may, by providing to the Development Officer written consent from the owners of adjacent Sites, identify to the Development Officer, a combination of Sites having a total Frontage of 30.0 m or more, in order to allow placement of a Temporary On-premises Sign;
 - d. Temporary On-premises Signs shall be located within the property lines of the Site. A Temporary On-premises Sign shall not interfere with access to or from the Site and shall not impair the sight lines for vehicular traffic;
 - e. Temporary On-premises Signs may be illuminated but shall not have any flashing or running lights;
 - f. Temporary On-premises Freestanding Signs shall have a maximum Height of 3.0 m and a maximum Area of 5 m^2 ; and

Bylaw 16733 July 6, 2015

> g. Temporary On-premises Signs that are Volumetric Signs shall not exceed the maximum building Height of the Zone and shall not be located within any Setback. For Temporary Roof On-premises Signs that are Volumetric Signs, the combined Height of the Sign and building shall not exceed the Height of the Zone.

59E.3 Regulations for Discretionary Signs

- 1. Roof On-premises Signs shall be subject to the following regulations:
 - a. Roof On-premises Signs shall only be allowed on shopping centre Sites with a minimum area of 2 ha;
 - b. the combined Height of the Roof On-premises Sign and building shall not exceed the Height of the Zone;
 - c. Roof On-premises Signs shall not face an abutting Residential Zone;
 - d. A Roof On-premises Sign may be allowed as a replacement for one Freestanding Sign. However, if the Site has a single Frontage, the Development Officer may exercise discretion to allow a Roof On-premises Sign if the addition of the Sign does not adversely impact the amenities or

character of the Zone;

- e. the maximum Area of any Roof On-premises Sign shall not exceed 20 m²;
- f. Roof On-premises Signs may be illuminated;

Bylaw 15892 October 11, 2011

- g. all proposed Roof On-premises Sign locations shall be reviewed in context with the surrounding development, such as (but not limited to): the architectural theme of the area; any historic designations; the requirements of any Statutory Plan; and any streetscape improvements;
- h. the maximum number of Freestanding On-premises Signs and Roof Onpremises Signs on a Site shall be four; and

Bylaw 15892 October 11, 2011

October 11, 2011 i. the i

- the maximum number of Freestanding On-premises Signs, Roof Onpremises Signs, Major Digital Signs, Minor Digital On-premises Signs, Minor Digital Off-premises Signs, and Minor Digital On-premises Off-premises Signs on a Site shall be four.
- 2. Freestanding Off-premises Signs shall be subject to the following Regulations:
 - a. Freestanding Off-premises Signs may be allowed only on Sites that are an integral part of a commercial strip;
 - b. Freestanding Off-premises Sign permits may be approved for a period of up to five years;
 - c. all proposed Freestanding Off-premises Sign locations shall be reviewed in context with the surrounding development, such as (but not limited to): the architectural theme of the area; any historic designations; the requirements of any Statutory Plan; any streetscape improvements; and proximity to residential development. The Development Officer may require revisions to the application to mitigate the impact of a proposed Off-premises Sign or may refuse a permit that adversely impacts the built environment;
 - d. the maximum Height of Freestanding Off-premises Sign shall be 8.0 m;
 - e. the maximum Area of Freestanding Off-premises Sign shall be 20 m²;

Bylaw 15735 June 20, 2011

f. no part of any Freestanding Off-premises Sign shall be located within any Setback;

Bylaw 15892 October 11, 2011

> g. proposed Sign locations shall be separated from Digital Signs greater than 8 m² or Off-premises Signs as follows:

Proposed Sign Area	Minimum separation distance from Digital Signs greater than 8 m ² or other Off-premises Sign
less than 20 m ²	100 m
20 m ² to 40 m ²	200 m
Greater than 40 m ²	300 m

Edmonton Zoning Bylaw 12800

The separation shall be applied from the larger Off-premises Sign or Digital Sign location;

h. Freestanding Off-premises Signs may be Illuminated; and

Bylaw 15892 October 11, 2011 Bylaw 12832 July 4, 2001

- i. An application for the renewal of a Sign with a lawful permit existing at the time of the passage of this Bylaw will not be refused for the sole reason that it does not comply with development regulations of this Bylaw.
- 3. Fascia Off-premises Signs shall be subject to the following regulations:
 - a. Fascia Off-premises Signs may be allowed only on Sites that are an integral part of a commercial strip;
 - b. Fascia Off-premises Sign permits may be approved for a period of up to five years;
 - c. the maximum Area of any Fascia Off-premises Sign shall be 20 m²;
 - d. any Fascia Off-premises Sign shall not extend higher than 75 cm above the floor of the third Storey. The top of a Fascia Off-premises Sign on a one Storey building or two Storey building shall not extend more than 30 cm above the building roof or parapet wall;
 - e. any Fascia Off-premises Sign that extends over a public right-of-way or passageway intended for pedestrian travel shall maintain a minimum clearance of 2.4 m;

Bylaw 15892 October 11, 2011

f. proposed Sign locations shall be separated from Digital Signs greater than 8 m^2 or Off-premises Signs as follows:

Proposed Sign Area	Minimum separation distance from Digital Signs greater than 8 m ² or other Off- premises Sign
less than 20 m ²	100 m
20 m ² to 40 m ²	200 m
Greater than 40 m ²	300 m

The separation shall be applied from the larger Off-premises Sign or Digital Sign location;

g. Fascia Off-premises Signs may be illuminated;

Bylaw 15892 October 11, 2011

- all proposed Fascia Off-premises Sign locations shall be reviewed in context with the surrounding development, such as (but not limited to): the architectural theme of the area; any historic designations; the requirements of any Statutory Plan; the civic square plan; and any streetscape improvements; and
- i. Fascia Off-premises Signs shall have the structural elements concealed from view.

Bylaw 15892 October 11, 2011

- 4. Minor Digital On-premises Signs shall be subject to the following regulations:
 - a. the maximum Height shall be 8.0 m;
 - b. the maximum Width shall be 8.0 m;
 - c. the maximum Area shall be:
 - i. 10.0 m², to a maximum of 25% wall coverage for proposed Signs that are Fascia Signs; or
 - 10.0 m² for proposed Signs that are Freestanding Signs. The maximum combined Area of Digital Sign Copy and any other type of Copy on the same Sign face shall not exceed 20.0 m²;
 - d. proposed Sign locations shall be separated from any other Digital Sign greater than 8 m² or Off-premises Sign as follows:

Proposed Sign Area	Minimum separation distance from Digital Signs greater than 8 m ² or Off-premises Sign
Greater than 8 m ² to less than 20 m ²	100 m
20 m ² to 40 m ²	200 m
Greater than 40 m ²	300 m

The separation shall be applied from the larger Off-premises Sign or Digital Sign location;

- e. the top of proposed Signs that are Fascia Signs shall not extend more than 30 cm above the building roof or parapet wall;
- f. proposed Signs that are Fascia Signs shall have structural elements concealed from view;
- g. proposed Signs that are Fascia Signs shall not extend more than 40 cm out from the wall or structure and shall not extend beyond the horizontal limits of the wall; and
- h. proposed Signs that are Fascia Signs extending over a public right-of-way or passageway intended for pedestrian travel shall maintain a minimum clearance of 2.4 m, and
- i. the maximum number of Freestanding On-premises Signs, Roof Onpremises Signs, Major Digital Signs, Minor Digital On-premises Signs, Minor Digital On-premises Off-premises Signs and Minor Digital Off-premises Signs on a Site shall be four.

Bylaw 15892

October 11, 2011

- 5. Minor Digital On-premises Off-premises Signs and Minor Digital Off-premises Signs shall be subject to the following regulations:
 - a. The maximum Height shall be 8.0 m;
 - b. The maximum Width shall be 8.0 m;
 - c. The maximum Area shall be:
 - i. 20.0 m², to a maximum of 25% wall coverage for proposed Signs that are Fascia Signs; or

- ii. 20.0 m² for proposed Signs that are Freestanding Signs. The maximum combined Area of Digital Sign Copy and any other type of Copy on the same Sign face shall not exceed 20.0 m²;
- d. proposed Sign locations shall be separated from any other Digital Sign greater than 8 m² or Off-premises Sign as follows:

Proposed Sign Area	Minimum separation distance from Digital Signs greater than 8 m ² or other Off-premises Sign
Greater than 8 m ² to less than 20 m ²	100 m
20 m ² to 40 m ²	200 m
Greater than 40 m ²	300 m

The separation shall be applied from the larger Off-premises Sign or Digital Sign location;

- e. the top of proposed Signs that are Fascia Signs shall not extend more than 30 cm above the building roof or parapet wall;
- f. proposed Signs that are Fascia Signs shall have structural elements concealed from view;
- g. proposed Signs that are Fascia Signs shall not extend more than 40 cm out from the wall or structure and shall not extend beyond the horizontal limits of the wall; and
- h. proposed Signs that are Fascia Signs extending over a public right-of-way or passageway intended for pedestrian travel shall maintain a minimum clearance of 2.4 m.
- i. proposed Signs with an Area greater than 8 m² shall not be located within any Setback;
- j. the maximum number of Freestanding On-premises Signs, Roof Onpremises Signs, Major Digital Signs, Minor Digital On-premises Signs, Minor Digital On-premises Off-premises Signs and Minor Digital Off-premises Signs on a Site shall be four; and
- k. an application for the renewal of a Sign with a lawful permit existing at the time of the passage of Bylaw 15892 will not be refused for the sole reason that it does not comply with all development regulations of this Bylaw. Application renewals shall demonstrate that the Sign meets the automatic light level controls outlined in Section 59.2(5) and traffic safety regulations in Section 59.2(2).

Bylaw 15892 October 11, 2011

- 6. Major Digital Signs shall be subject to the following regulations:
 - a. The maximum Height shall be 8.0 m;
 - b. The maximum Width shall be 8.0 m;
 - c. The maximum Area shall be:
 - i. 10.0 m², to a maximum of 25% wall coverage for proposed Signs that are Fascia Signs; or

- 10.0 m² for proposed Signs that are Freestanding Signs. The maximum combined Area of Digital Sign Copy and any other type of Copy on the same Sign face shall not exceed 20.0 m²;
- d. proposed Sign locations shall be separated from any other Digital Sign greater than 8 m² or Off-premises Sign as follows:

Proposed Sign Area	Minimum separation distance from Digital Signs greater than 8 m ² or other Off-premises Sign
Greater than 8 m ² to less than 20 m ²	100 m
20 m ² to 40 m ²	200 m
Greater than 40 m ²	300 m

The separation shall be applied from the larger Off-premises Sign or Digital Sign location. The separation distance minimums may be decreased for Major Digital Signs that are oriented to pedestrians, are not visible to vehicle traffic, and contribute to the architectural theme of the area;

- e. the top of proposed Signs that are Fascia Signs shall not extend more than 30 cm above the building roof or parapet wall;
- f. proposed Signs that are Fascia Signs shall have structural elements concealed from view;
- g. proposed Signs that are Fascia Signs shall not extend more than 40 cm out from the wall or structure and shall not extend beyond the horizontal limits of the wall; and
- h. proposed Signs that are Fascia Signs extending over a public right-of-way or passageway intended for pedestrian travel shall maintain a minimum clearance of 2.4 m.
- i. proposed Signs with an Area greater than 8 m² shall not be located within any Setback; and
- j. the maximum number of Freestanding On-premises Signs, Roof Onpremises Signs, Major Digital Signs, Minor Digital On-premises Signs, Minor Digital On-premises Off-premises Signs and Minor Digital Off-premises Signs on a Site shall be four.

Bylaw 16313 January 21, 2013

- 7. Temporary Off-premises Signs shall be subject to the following regulations:
 - a. for a single tenant Site with a Frontage of greater than 30.0 m, not more than one Temporary Off-premises Sign shall be allowed. The maximum number of Temporary Signs, whether On-premises or Off-premises, shall be two;
 - b. for a multiple tenant development not more than one Temporary Offpremises Sign shall be allowed. The maximum number of Temporary Signs, whether On-premises or Off-premises, shall be five;

- c. Temporary Off-premises Signs shall not be located within any Setback;
- d. Temporary Off-premises Signs shall not interfere with access to or from the Site and shall not impair the sight lines for vehicular traffic;
- e. Temporary Off-premises Signs may be illuminated but shall not have any flashing or running lights;
- f. Temporary Off-premises Freestanding Signs shall have a maximum Height of 4.0 m and a maximum Area of 14 m²;

Bylaw 16733 July 6, 2015

> g. Temporary Off-premises Signs that are Volumetric Signs shall not exceed the maximum building Height of the Zone. For Temporary Roof Onpremises Signs that are Volumetric Signs, the combined Height of the Sign and building shall not exceed the Height of the Zone; and

Bylaw 16488 July 2, 2013

- h. The maximum duration of display for each Off-premises Temporary Sign shall be 30 calendar days. The Development Officer may extend the maximum duration of display up to 2 years, in 30 day increments, for Temporary Off-premises Signs when:
 - i. the Proposed Temporary Off-premises Sign locations are separated from any other existing Off-premises Sign as follows:

Proposed Sign Area	Minimum separation distance from existing Off-
	premises Signs
less than 20 m ²	100 m
20 m ² to 40 m ²	200 m
Greater than 40 m ²	300 m

ii. The separation shall be applied from the larger existing Off-premises Sign location.

Schedule 59F

Bylaw 15892 October 11, 2011

59F.1 The following Zones refer to the regulations found in Schedule 59F

- 330 CB1 Low Intensity Business Zone
- 340 CB2 General Business Zone
- 350 CHY Highway Corridor Zone
- 360 CO Commercial Office Zone
- 370 CB3 Commercial Mixed Business Zone
- 400 IB Industrial Business Zone
- 410 IL Light Industrial Zone

Edmonton Zoning Bylaw 12800

- 553 MA3 Municipal Airport General Business Zone
- 910.5 CCA Core Commercial Arts Zone
- 910.6 CMU Commercial Mixed Use Zone

910.9 JAMSC Jasper Avenue Main Street Commercial Zone

910.11 UW Urban Warehouse Zone

The above Zones may also refer to regulations in other Sign Schedules or have additional regulations within the Zone. In case of a conflict between the Zones listed on this Sign Schedule and the Zone regulations, the Zone regulations prevail.

59F.2 Regulations for Permitted Signs

- 1. Fascia On-premises Signs shall be subject to the following regulations:
 - a. Fascia On-premises Signs shall only face a public roadway other than a Lane;
 - b. any Fascia On-premises Sign shall not extend higher than 75 cm above the floor of the third Storey. The top of a Fascia On-premises Sign on a one Storey building or two Storey building shall not extend more than 30 cm above the building roof or parapet wall;

Bylaw 12961 February 4, 2002

c. any Fascia On-premises Sign that extends over a public right-of way or passageway intended for pedestrian travel shall maintain a minimum clearance of 2.4 m; and

Bylaw 15892 October 11, 2011

- d. Fascia On-premises Signs may be illuminated.
- 2. Projecting On-premises Signs shall be subject to the following regulations:

Bylaw 16733 July 6, 2015

- a. Projecting On-premises Sign shall not be less than 2.4 m above Grade;
- b. the top of any Projecting On-premises Sign on a building two Storeys or higher shall not extend more than 75 cm above the floor of the second Storey;
- c. any Projecting On-premises Sign and its supporting structure may project a maximum of 2.0 m;
- d. the horizontal separation distance between a Projecting On-premises Sign and its support structure and the curb line of a public roadway shall be not less than 0.6 m;
- e. not more than one Projecting On-premises Sign shall be allowed for each Frontage of a business premises;
- f. Projecting On-premises Signs shall be erected such that the structural support elements are designed or concealed so as to appear as an integral part of the overall Sign design and such that no angle iron bracing, guide wires or similar support elements are visible from a public roadway or other public right-of-way; and
- g. Projecting On-premises Signs may be illuminated.

3. Freestanding On-premises Signs shall be subject to the following regulations:

a.	the maximum Height of a Freestanding On-premises Sign is 8.0 m. The
	Development Officer may allow a Freestanding On-premises Sign up to
	10.0 m in Height if a Residential Zone is not within 60.0 m of the
	commercial Site. The distance shall be measured from the Sign location to
	the nearest Site zoned residential;

 b. the maximum allowable Freestanding On-premises Sign Area shall be 30 m²;

Bylaw 15892

October 11, 2011

c. Freestanding On-premises Signs shall have a 45.0 m radial separation distance from any other Freestanding On-premises Signs, or Major Digital Signs, Minor Digital On-premises Signs, Minor Digital Off-premises Signs or Minor Digital On-premises Off-premises Signs that is Freestanding Sign on the same Site. This excludes Digital Signs that are located on the same Freestanding Sign structure as the proposed Freestanding On-premises Sign;

Bylaw 15735 June 20, 2011

d. Freestanding On-premises Sign locations shall have a minimum Setback of 3.0 m where the Site shares a property line with another Site;

Bylaw 15892 October 11, 2011

e. The maximum number of Freestanding On-premises Signs, Roof Onpremises Signs, Major Digital Signs, Minor Digital On-premises Signs, Minor Digital Off-premises Signs, and Minor Digital On-premises Off-premises Signs on a Site shall be four; and

Bylaw 15892 October 11, 2011

f. Freestanding On-premises Signs may be Mechanical Signs.

Bylaw 16313

January 21, 2013

- 4. Temporary On-premises Signs shall be subject to the following regulations:
 - a. for a single tenant Site with a Frontage greater than 30.0 m, not more than two Temporary On-premises Signs shall be allowed. The maximum number of Temporary Signs, whether On-premises or Off-premises, shall be two. Where the Site has a Frontage greater than 100.0 m, the Development Officer may use discretion to increase the maximum number of Temporary On-premises Signs allowed per Site;
 - b. for a multiple tenant development with a Frontage of greater than 30.0 m, one Temporary On-premises Sign shall be allowed for each 30.0 m of Frontage with a minimum separation space of 30.0 m between each Sign. The maximum number of Temporary On-premises Signs shall be five. Where multiple tenant Sites have a Frontage greater than 300.0 m, the Development Officer may use discretion to increase the maximum number of Temporary On-premises Signs allowed per Site;
 - c. notwithstanding clause (b) above, where a Site with a Frontage of less than 30.0 m exists, an applicant may, by providing to the Development Officer written consent from the owners of adjacent Sites, identify to the Development Officer, a combination of Sites having a total Frontage of

30.0 m or more, in order to allow placement of a Temporary On-premises Sign;

- d. Temporary On-premises Signs shall be located within the property lines of the Site. A Temporary On-premises Sign shall not interfere with access to or from the Site and shall not impair the sight lines for vehicular traffic;
- e. Temporary On-premises Signs may be illuminated but shall not have any flashing or running lights;
- f. Temporary On-premises Freestanding Signs shall have a maximum Height of 3.0 m and a maximum Area of 5 m^2 ; and

Bylaw 16733 July 6, 2015

> g. Temporary On-premises Signs that are Volumetric Signs shall not exceed the maximum building Height of the Zone and shall not be located within any Setback. For Temporary Roof On-premises Signs that are Volumetric Signs, the combined Height of the Sign and building shall not exceed the Height of the Zone.

59F.3 Regulations for Discretionary Signs

- 1. Roof On-premises Signs shall be subject to the following regulations:
 - a. Roof On-premises Signs are prohibited in the civic centre area bounded by 105 Avenue to the north, the North Saskatchewan River Valley to the south, 97 Street to the east, and 100 Street to the west;
 - b. Roof On-premises Signs are prohibited when the Sign location is within 30.0 m of a Residential Zone. The distance shall be measured from the Sign location to the nearest Site zoned residential;

Bylaw 17062 July 6, 2015

- c. the combined Height of any Roof On-premises Sign and building shall not exceed the Height of the Zone;
- d. Roof On-premises Signs shall not face an abutting Residential Zone;
- e. any Roof On-premises Sign may be allowed as a replacement for one Freestanding Sign. However, if the Site has a single Frontage, the Development Officer may exercise discretion to allow a Roof On-premises Sign if the addition of the Sign does not adversely impact the amenities or character of the Zone;
- f. The maximum Area of any Roof On-premises Sign shall not exceed 20 m²;
- g. Roof On-premises Signs may be illuminated;

Bylaw 15892 October 11, 2011

- h. all proposed Roof On-premises Sign locations shall be reviewed in context with the surrounding development, such as (but not limited to): the architectural theme of the area; any historic designations; the requirements of any Statutory Plan; and any streetscape improvements;
- i. the maximum number of Freestanding On-premises Signs and Roof Onpremises Signs on a Site shall be four; and

Bylaw 15892 October 11, 2011

- j. The maximum number of Freestanding On-premises Signs, Roof Onpremises Signs, Major Digital Signs, Minor Digital On-premises Signs, Minor Digital Off-premises Signs, and Minor Digital On-premises Off-premises Signs on a Site shall be four.
- 2. Freestanding Off-premises Signs shall be subject to the following regulations:
 - a. Off-premises Signs are prohibited in the civic centre area bounded by 105 Avenue to the north, the North Saskatchewan River Valley to the south, 97 Street to the east, and 100 Street to the west;
 - b. Freestanding Off-premises Sign permits may be approved for a period of up to five years;
 - c. all proposed Freestanding Off-premises Sign locations shall be reviewed in context with the surrounding development, such as (but not limited to): the architectural theme of the area; any historic designations; the requirements of any Statutory Plan; any streetscape improvements; and proximity to residential development. The Development Officer may require revisions to the application to mitigate the impact of a proposed Freestanding Off-premises Sign or may refuse a permit adversely impacts the built environment;
 - d. the maximum Height of any Freestanding Off-premises Sign shall be 8.0 m;
 - e. the maximum Area of any Freestanding Off-premises Sign shall be 65 m²;

Bylaw 15735 June 20, 2011

f. no part of any Freestanding Off-premises Sign shall be located within any Setback;

Bylaw 15892 October 11, 2011

> g. proposed Sign locations shall be separated from Digital Signs greater than 8 m² or Off-premises Signs as follows:

Proposed Sign Area	Minimum separation distance from Digital Signs greater than 8 m ² or other Off-premises Sign
less than 20 m ²	100 m
20 m ² to 40 m ²	200 m
Greater than 40 m ²	300 m

The separation shall be applied from the larger Off-premises Sign or Digital Sign location;

h. Freestanding Off-premises Signs may be illuminated; and

Bylaw 12832 July 4, 2001 Bylaw 15892 October 11, 2011

- i. An application for the renewal of a Sign with a lawful permit existing at the time of the passage of this Bylaw will not be refused for the sole reason that it does not comply with development regulations of this Bylaw
- 3. Fascia Off-premises Signs shall be subject to the following regulations:

- a. Off-premises Signs are prohibited in the civic centre area bounded by 105 Avenue to the north, the North Saskatchewan River Valley to the south, 97 Street to the east, and 100 Street to the west;
- b. Fascia Off-premises Sign permits may be approved for a period of up to five years;
- c. all proposed Fascia Off-premises Sign locations shall be reviewed in context with the surrounding development, such as (but not limited to): the architectural theme of the area; any historic designations; the requirements of any Statutory Plan; the civic square plan; and any streetscape improvements;
- d. the maximum Area of any Fascia Off-premises Sign shall be 65 m²;
- e. any Fascia Off-premises Sign shall not extend higher than 75 cm above the floor of the third Storey. The top of a Fascia Sign on a one Storey building or two Storey building shall not extend more than 30 cm above the building roof or parapet wall;
- f. any Fascia Off-premises Sign that extends over a public right-of-way or passageway intended for pedestrian travel shall maintain a minimum clearance of 2.4 m;

Bylaw 15892 October 11, 2011

> g. proposed Sign locations shall be separated from Digital Signs greater than 8 m² or Off-premises Signs as follows:

Proposed Sign Area	Minimum separation distance from Digital Signs greater than 8 m ² or other Off-premises Sign
less than 20 m ²	100 m
20 m ² to 40 m ²	200 m
Greater than 40 m ²	300 m

The separation shall be applied from the larger Off-premises Sign or Digital Sign location;

h. Fascia Off-premises Signs may be illuminated;

Bylaw 15892 October 11, 2011

- i. Fascia Off-premises Signs shall have the structural elements concealed from view.
- 4. Roof Off-premises Signs shall be subject to the following regulations:
 - a. the maximum Area of a Roof Off-premises Sign shall be 20 m²;
 - b. Roof Off-premises Sign permits may be approved for a period of up to five years;

Bylaw 16032 March 12, 2012

c. all proposed Roof Off-premises Sign locations shall be reviewed in context with the surrounding development, such as (but not limited to): the architectural theme of the area; any historic designations; the requirements of any Statutory Plan; any streetscape improvements; and

proximity to residential development. The Development Officer may require revisions to the application to mitigate the impact of a proposed Roof Offpremises Sign or may refuse a permit adversely impacts the built environment;

- d. the combined Height of the Roof Off-premises Sign and building shall not exceed the Height of the Zone;
- e. any Roof Off-premises Sign shall be located 30.0 m from the property line of a Residential Zone;

Bylaw 15892 October 11, 2011

f. proposed Sign locations shall be separated from Digital Signs greater than 8 \mbox{m}^2 or Off-premises Signs as follows:

Proposed Sign Area	Minimum separation distance from Digital Signs greater than 8 m ² or other Off-premises Sign
less than 20 m ²	100 m
20 m ² to 40 m ²	200 m
Greater than 40 m ²	300 m

The separation shall be applied from the larger Off-premises Sign or Digital Sign location;

g. Roof Off-premises Signs may be illuminated;

Bylaw 15892

October 11, 2011

h. Roof Off-premises Signs shall have the structural elements concealed from view.

Bylaw 15892

October 11, 2011

- 5. Minor Digital On-premises Signs shall be subject to the following regulations:
 - a. the maximum Height shall be 8.0 m;
 - b. the maximum Width shall be 8.0 m;
 - c. the maximum Area shall be:
 - i. 20.0 m², to a maximum of 25% wall coverage for proposed Signs that are Fascia Signs; or
 - ii. 20.0 m² for proposed Signs that are Freestanding Signs. The maximum combined Area of Digital Sign Copy and any other type of Copy on the same Sign face shall not exceed 30.0 m²;
 - d. proposed Sign locations shall be separated from any other Digital Sign greater than 8 m² or Off-premises Sign as follows:

Proposed Sign Area	Minimum separation distance from Digital Signs greater than 8 m ² or other Off-premises Sign
Greater than 8 m ² to less than 20 m ²	100 m
20 m ² to 40 m ²	200 m

Edmonton Zoning Bylaw 12800

Greater than 40 m ²	300 m
--------------------------------	-------

The separation shall be applied from the larger Off-premises Sign or Digital Sign location;

- e. the top of proposed Signs that are Fascia Signs shall not extend more than 30 cm above the building roof or parapet wall;
- f. proposed Signs that are Fascia Signs shall have structural elements concealed from view;
- g. proposed Signs that are Fascia Signs shall not extend more than 40 cm out from the wall or structure and shall not extend beyond the horizontal limits of the wall;
- h. proposed Signs that are Fascia Signs extending over a public right-of-way or passageway intended for pedestrian travel shall maintain a minimum clearance of 2.4 m; and
- i. the maximum number of Freestanding On-premises Signs, Roof Onpremises Signs, Major Digital Signs, Minor Digital On-premises Signs, Minor Digital On-premises Off-premises Signs and Minor Digital Off-premises Signs on a Site shall be four.

Bylaw 15892

October 11, 2011

- 6. Minor Digital On-premises Off-premises Signs and Minor Digital Off-premises Signs shall be subject to the following regulations:
 - a. proposed Signs are prohibited in the civic centre area bounded by 105 Avenue to the north, the North Saskatchewan River Valley to the south, 97 Street to the east, and 100 Street to the west;
 - b. the maximum Height shall be 8.0 m;
 - c. the maximum Width shall be 16.0 m;
 - d. the maximum Area shall be:
 - i. 65.0 m², to a maximum of 25% wall coverage for proposed Signs that are Fascia Signs; or
 - 65.0 m² for proposed Signs that are Freestanding Signs. The maximum combined Area of Digital Sign Copy and any other type of Copy on the same Sign face shall not exceed 65.0 m²;
 - e. proposed Sign locations shall be separated from any other Digital Sign greater than 8 m² or Off-premises Sign as follows:

Proposed Sign Area	Minimum separation distance from other Digital Sign greater than 8 m ² or other Off-premises Sign
Greater than 8 m ² to less than 20 m ²	100 m
20 m ² to 40 m ²	200 m
Greater than 40 m ²	300 m

The separation shall be applied from the larger Off-premises Sign or Digital Sign location;

f. the top of proposed Signs that are Fascia Signs shall not extend more than

30 cm above the building roof or parapet wall;

- g. proposed Signs that are Fascia Signs shall have structural elements concealed from view;
- h. proposed Signs that are Fascia Signs shall not extend more than 40 cm out from the wall or structure and shall not extend beyond the horizontal limits of the wall;
- i. proposed Signs that are Fascia Signs extending over a public right-of-way or passageway intended for pedestrian travel shall maintain a minimum clearance of 2.4 m;
- j. proposed Signs with an Area greater than 8 m² shall not be located within any Setback;
- k. the maximum number of Freestanding On-premises Signs, Roof Onpremises Signs, Major Digital Signs, Minor Digital On-premises Signs, Minor Digital On-premises Off-premises Signs and Minor Digital Off-premises Signs on a Site shall be four; and
- an application for the renewal of a Sign with a lawful permit existing at the time of the passage of Bylaw 15892 will not be refused for the sole reason that it does not comply with all development regulations of this Bylaw. Application renewals shall demonstrate that the Sign meets the automatic light level controls outlined in Section 59.2(5) and traffic safety regulations in Section 59.2(2).

Bylaw 15892 October 11, 2011

- 7. Major Digital Signs shall be subject to the following regulations:
 - a. proposed Signs are prohibited in the civic centre area bounded by 105 Avenue to the north, the North Saskatchewan River Valley to the south, 97 Street to the east, and 100 Street to the west;
 - b. the maximum Height shall be 8.0 m;
 - c. the maximum Width shall be 8.0 m;
 - d. the maximum Area shall be:
 - i. 12.0 m², to a maximum of 25% wall coverage for proposed Signs that are Fascia Signs; or
 - 12.0 m² for proposed Signs that are Freestanding Signs. The maximum combined Area of Digital Sign Copy and any other type of Copy on the same Sign face shall not exceed 30.0 m²;
 - e. proposed Sign locations shall be separated from any other Digital Sign greater than 8 m² or Off-premises Sign as follows:

Proposed Sign Area	Minimum separation distance from Digital Sign greater than 8 m ² or other Off-premises Sign
Greater than 8 m ² to less than 20 m ²	100 m
20 m ² to 40 m ²	200 m
Greater than 40 m ²	300 m

The separation shall be applied from the larger Off-premises Sign or Digital Sign location. The separation distance minimums may be decreased for Major Digital Signs that are oriented to pedestrians, are not visible to vehicle traffic, and contribute to the architectural theme of the area;

- f. the top of proposed Signs that are Fascia Signs shall not extend more than 30 cm above the building roof or parapet wall;
- g. proposed Signs that are Fascia Signs shall have structural elements concealed from view;
- h. proposed Signs that are Fascia Signs shall not extend more than 40 cm out from the wall or structure and shall not extend beyond the horizontal limits of the wall;
- i. proposed Signs that are Fascia Signs extending over a public right-of-way or passageway intended for pedestrian travel shall maintain a minimum clearance of 2.4 m;
- j. proposed Signs with an Area greater than 8 m² shall not be located within any Setback; and
- k. the maximum number of Freestanding On-premises Signs, Roof Onpremises Signs, Major Digital Signs, Minor Digital On-premises Signs, Minor Digital On-premises Off-premises Signs and Minor Digital Off-premises Signs on a Site shall be four.

Bylaw 16313 January 21, 2013

- 8. Temporary Off-premises Signs shall be subject to the following regulations:
 - a. for a single tenant Site with a Frontage of greater than 30.0 m, not more than one Temporary Off-premises Sign shall be allowed. The maximum number of Temporary Signs, whether On-premises or Off-premises, shall be two;
 - b. for a multiple tenant development not more than one Temporary Offpremises Sign shall be allowed. The maximum number of Temporary Signs, whether On-premises or Off-premises, shall be five;
 - c. Temporary Off-premises Signs shall not be located within any Setback;
 - d. Temporary Off-premises Signs shall not interfere with access to or from the Site and shall not impair the sight lines for vehicular traffic;
 - e. Temporary Off-premises Signs may be illuminated but shall not have any flashing or running lights;
 - f. Temporary Off-premises Freestanding Signs shall have a maximum Height of 4.0 m and a maximum Area of 14 m²;

Bylaw 16733 July 6, 2015

> g. Temporary Off-premises Signs that are Volumetric Signs shall not exceed the maximum building Height of the Zone. For Temporary Roof Onpremises Signs that are Volumetric Signs, the combined Height of the Sign and building shall not exceed the Height of the Zone; and

Bylaw 16488 July 2, 2013

h. The maximum duration of display for each Off-premises Temporary Sign

shall be 30 calendar days. The Development Officer may extend the maximum duration of display up to 2 years, in 30 day increments, for Temporary Off-premises Signs when:

i. the Proposed Temporary Off-premises Sign locations are separated from any other existing Off-premises Sign as follows:

Proposed Sign Area	Minimum separation distance from existing Off- premises Signs
less than 20 m ²	100 m
20 m ² to 40 m ²	200 m
Greater than 40 m ²	300 m

ii. The separation shall be applied from the larger existing Off-premises Sign location.

Schedule 59G

Bylaw 15892 October 11, 2011

59G.1 The following Zones refer to the regulations found in Schedule 59G

- 420 IM Medium Industrial Zone
- 430 IH Heavy Industrial Zone

The above Zones may also refer to regulations in other Sign Schedules or have additional regulations within the Zone. In case of a conflict between the Zones listed on this Sign Schedule and the Zone regulations, the Zone regulations prevail.

59G.2 Regulations for Permitted Signs

- 1. Fascia On-premises Signs shall be subject to the following regulations:
 - a. Fascia On-premises Signs shall only face a public roadway other than a Lane;
 - b. any Fascia On-premises Sign shall not extend higher than 75 cm above the floor of the third Storey. The top of a Fascia Sign on a one Storey building or two Storey building shall not extend more than 30 cm above the building roof or parapet wall;
 - c. any Fascia On-premises Sign that extends over a public right-of-way or passageway intended for pedestrian travel shall maintain a minimum clearance of 2.4 m; and

Bylaw 15892 October 11, 2011

- d. Fascia On-premises Signs may be illuminated.
- 2. Projecting On-premises Signs shall be subject to the following regulations:
 - a. Projecting On-premises Signs shall not be less than 2.4 m above Grade;
 - b. the top of a Projecting On-premises Sign on a building two Storeys or higher shall not extend more than 75 cm above the floor of the second

Storey;

- c. any Projecting On-premises Sign and its supporting structure may project a maximum of 2.0 m;
- d. the horizontal separation distance between a Projecting On-premises Sign and its support structure and the curb line of a public roadway shall be not less than 0.6 m;
- e. not more than one Projecting On-premises Sign shall be allowed for each individual business premises Frontage;
- f. Projecting On-premises Signs shall be erected such that the structural support elements are designed or concealed so as to appear as an integral part of the overall Sign design and such that no angle iron bracing, guide wires or similar support elements are visible from a public roadway or other public right-of-way; and
- g. Projecting On-premises Signs may be illuminated.
- 3. Freestanding On-premises Signs shall be subject to the following regulations:
 - a. the maximum Height of a Freestanding On-premises Sign is 10.0 m;
 - b. the maximum allowable Freestanding On-premises Sign Area shall be 30 m²;
 - c. Freestanding On-premises Signs shall have a 30.0 m radial separation distance from any other Freestanding On-premises Sign on the same Site;

Bylaw 15892 October 11, 2011

d. the maximum number of Freestanding On-premises Signs, Roof Onpremises Signs, Major Digital Signs, Minor Digital On-premises Signs, Minor Digital Off-premises Signs, and Minor Digital On-premises Off-premises Signs on a Site shall be four; and

Bylaw 15892 October 11, 2011

- e. Freestanding On-premises Signs may be Mechanical Signs.
- 4. Roof On-premises Signs (not within 100.0 m of a Residential Zone) shall be subject to the following regulations:
 - a. the combined Height of the Roof On-premises Sign and building shall not exceed the Height of the Zone;
 - b. Roof On-premises Signs shall not face an abutting Residential Zone;
 - c. any Roof On-premises Sign may be allowed as a replacement for one Freestanding Sign. However, if the Site has a single Frontage, the Development Officer may exercise discretion if the addition of the Sign does not adversely impact the amenities or character of the Zone;
 - d. the maximum Area of the Roof On-premises Sign shall not exceed 20 m²;
 - e. Roof On-premises Signs may be illuminated;

Bylaw 15892 October 11, 2011

f. all proposed Roof On-premises Sign locations shall be reviewed in the context to the surrounding development, such as (but not limited to): the architectural theme of the area; any historic designations; the

requirements of any Statutory Plan; and any streetscape improvements; and

- g. support elements for Roof On-premises Signs shall be concealed.
- 5. Freestanding Off-premises Signs (not within 100.0 m of a Residential Zone) shall be subject to the following regulations:
 - a. the maximum Height of any Freestanding Off-premises Sign shall be 8.0 m;
 - b. the maximum Area of any Freestanding Off-premises Sign shall be 65 m²;

Bylaw 15735 June 20, 2011

c. no part of any Freestanding Off-premises Sign shall be located within any Setback;

Bylaw 15892 October 11, 2011

- d. Freestanding Off-premises Sign locations shall be separated from any other Off-premises Sign location by a minimum of 100.0 m. For Off-premises Signs with an area of 20 m² to 40 m², this separation shall be increased to 200.0 m. For Off-premises Signs with an Area over 40 m², this separation shall be increased to 300.0 m. The separation shall be applied from the larger Off-premises Sign location regardless of the size of any proposed Off-premises Sign;
- e. Freestanding Off-premises Signs may be illuminated;

Bylaw 15892 October 11, 2011

> f. proposed Sign locations shall be separated from Digital Signs greater than 8 m² or Off-premises Signs as follows:

Proposed Sign Area	Minimum separation distance from Digital Signs greater than 8 m ² or other Off-premises Sign
less than 20 m ²	100 m
20 m ² to 40 m ²	200 m
Greater than 40 m ²	300 m

The separation shall be applied from the larger Off-premises Sign or Digital Sign location;

Bylaw 12832 July 4, 2001

- h. An application for the renewal of a Sign with a lawful permit existing at the time of the passage of this Bylaw will not be refused for the sole reason that it does not comply with development regulations of this Bylaw.
- 6. Fascia Off-premises Signs (not within 100.0 m of a Residential Zone) shall be subject to the following regulations:
 - a. the maximum Area of any Fascia Off-premises Sign shall be 65 m²;
 - any Fascia Off-premises Sign shall not extend higher than 75 cm above the floor of the third Storey. The top of a Fascia Off-premises Sign on a one Storey building or two Storey building shall not extend more than 30 cm above the building roof or parapet wall;

 any Fascia Off-premises Sign that extends over a public right-of-way or passageway intended for pedestrian travel shall maintain a minimum clearance of 2.4 m;

Bylaw 15892 October 11, 2011

 d. proposed Sign locations shall be separated from Digital Signs greater than 8 m² or Off-premises Signs as follows:

Proposed Sign Area	Minimum separation distance from Digital Signs greater than 8 m ² or other Off-premises Sign
less than 20 m ²	100 m
20 m ² to 40 m ²	200 m
Greater than 40 m ²	300 m

The separation shall be applied from the larger Off-premises Sign or Digital Sign location;

e. Fascia Off-premises Signs may be illuminated;

Bylaw 15892 October 11, 2011

- f. all proposed Fascia Off-premises Sign locations shall be reviewed in context with the surrounding development, such as (but not limited to): the architectural theme of the area, any historic designations; the requirements of any Statutory Plan; the civic square plan; and any streetscape improvements; and
- g. Fascia Off-premises Signs shall have the structural elements concealed from view.

Bylaw 16313

January 121, 2013

- 7. Temporary On-premises Signs shall be subject to the following regulations:
 - a. for a single tenant Site with a Frontage greater than 30.0 m, not more than two Temporary On-premises Signs shall be allowed. The maximum number of Temporary Signs, whether On-premises or Off-premises, shall be two. Where the Site has a Frontage greater than 100.0 m, the Development Officer may use discretion to increase the maximum number of Temporary On-premises Signs allowed per Site;
 - b. for a multiple tenant development with a Frontage of greater than 30.0 m, one Temporary On-premises Sign shall be allowed for each 30.0 m of Frontage with a minimum separation space of 30.0 m between each Sign. The maximum number of Temporary On-premises Signs shall be five.
 Where multiple tenant Sites have a Frontage greater than 300.0 m, the Development Officer may use discretion to increase the maximum number of Temporary On-premises Signs allowed per Site;
 - c. notwithstanding clause (b) above, where a Site with a Frontage of less than 30.0 m exists, an applicant may, by providing to the Development Officer written consent from the owners of adjacent Sites, identify to the Development Officer, a combination of Sites having a total Frontage of 30.0 m or more, in order to allow placement of a Temporary On-premises Sign;

- d. Temporary On-premises Signs shall be located within the property lines of the Site. A Temporary On-premises Sign shall not interfere with access to or from the Site and shall not impair the sight lines for vehicular traffic;
- e. Temporary On-premises Signs may be illuminated but shall not have any flashing or running lights;
- f. Temporary On-premises Freestanding Signs shall have a maximum Height of 3.0 m and a maximum Area of 5 m²; and

Bylaw 16733 July 6, 2015

> g. Temporary On-premises Signs that are Volumetric Signs shall not exceed the maximum building Height of the Zone and shall not be located within any Setback. For Temporary Roof On-premises Signs that are Volumetric Signs, the combined Height of the Sign and building shall not exceed the Height of the Zone.

59G.3 Regulations for Discretionary Signs

- 1. Roof Off-premises Signs shall be subject to the following regulations:
 - a. the maximum Area of a Roof Off-premises Sign shall be 65 m²;
 - b. the combined Height of the Roof Off-premises Sign and building shall not exceed the Height of the Zone;
 - c. any Roof Off-premises Sign shall be located 30.0 m from the property line of a Residential Zone;

Bylaw 15892 October 11, 2011

> d. proposed Sign locations shall be separated from Digital Signs greater than 8 m² or Off-premises Signs as follows:

Proposed Sign Area	Minimum separation distance from Digital Signs greater than 8 m ² or other Off-premises Sign
less than 20 m ²	100 m
20 m ² to 40 m ²	200 m
Greater than 40 m ²	300 m

The separation shall be applied from the larger Off-premises Sign or Digital Sign location;

e. Roof Off-premises Signs may be illuminated; and

Bylaw 15892

October 11, 2011

- f. Roof Off-premises Signs shall have the structural elements concealed from view.
- 2. Roof On-premises Signs (within 100.0 m of a Residential Zone) shall comply with the permitted regulations above and the following additional regulations:
 - a. any Roof On-premises Sign shall be located 30.0 m from the property line of any Residential Zone; and

Bylaw 15735 June 20, 2011

- b. any Roof On-premises Sign shall have a minimum Front Setback of 6.0 m.
- 3. Freestanding Off-premises Signs (within 100.0 m of a Residential Zone) shall be subject to the following regulations:
 - a. any Freestanding Off-premises Sign shall be located 30.0 m from the property line of any Residential Zone; and

Bylaw 15735 June 20, 2011

b. any Freestanding Off-premises Sign shall have a minimum Front Setback of 6.0 m.

Bylaw 12832 July 4, 2001

- c. An application for the renewal of a Sign with a lawful permit existing at the time of the passage of this Bylaw will not be refused for the sole reason that it does not comply with development regulations of this Bylaw
- 4. Fascia Off-premises Signs (within 100.0 m of a Residential Zone) shall comply with the permitted regulations above and the following additional regulations:
 - a. any Fascia Off-premises Sign shall be located 30.0 m from the property line of any Residential Zone; and

Bylaw 15735 June 20, 2011

b. any Fascia Off-premises Sign shall have a minimum Front Setback of 6.0 m.

Bylaw 15892

October 11, 2011

- 5. Minor Digital On-premises Signs shall be subject to the following regulations:
 - a. the maximum Height shall be 8.0 m;
 - b. the maximum Width shall be 8.0 m;
 - c. the maximum Area shall be:
 - i. 20.0 m², to a maximum of 25% wall coverage for proposed Signs that are Fascia Signs; or
 - ii. 20.0 m² for proposed Signs that are Freestanding Signs. The maximum combined Area of Digital Sign Copy and any other type of Copy on the same Sign face shall not exceed 30.0 m²;
 - d. proposed Sign locations shall be separated from any other Digital Sign greater than 8 m² or Off-premises Sign as follows:

Proposed Sign Area	Minimum separation distance from Digital Signs greater than 8 m ² or other Off-premises Sign
Greater than 8 m ² to less than 20 m ²	100 m
20 m ² to 40 m ²	200 m
Greater than 40 m ²	300 m

The separation shall be applied from the larger Off-premises Sign or Digital Sign location;

- e. the top of proposed Signs that are Fascia Signs shall not extend more than 30 cm above the building roof or parapet wall;
- f. proposed Signs that are Fascia Signs shall have structural elements concealed from view;
- g. proposed Signs that are Fascia Signs shall not extend more than 40 cm out from the wall or structure and shall not extend beyond the horizontal limits of the wall; and
- h. proposed Signs that are Fascia Signs extending over a public right-of-way or passageway intended for pedestrian travel shall maintain a minimum clearance of 2.4 m; and
- the maximum number of Freestanding On-premises Signs, Roof Onpremises Signs, Major Digital Signs, Minor Digital On-premises Signs, Minor Digital On-premises Off-premises Signs and Minor Digital Off-premises Signs on a Site shall be four.

Bylaw 15892 October 11, 2011

- JCTODER 11, 2011 6 Minor F
 - 6. Minor Digital On-premises Off-premises Signs and Minor Digital Off-premises Signs shall be subject to the following regulations:
 - a. the maximum Height shall be 8.0 m;
 - b. the maximum Width shall be 16.0 m;
 - c. the maximum Area shall be:
 - i. 65.0 m², to a maximum of 25% wall coverage for proposed Signs that are Fascia Signs; or
 - 65.0 m² for proposed Signs that are Freestanding Signs. The maximum combined Area of Digital Sign Copy and any other type of Copy on the same Sign face shall not exceed 65.0 m²;
 - d. proposed Sign locations shall be separated from any other Digital Sign greater than 8 m² or Off-premises Sign as follows:

Proposed Sign Area	Minimum separation distance from Digital Signs greater than 8 m ² or other Off-premises Sign
Greater than 8 m ² to less than 20 m ²	100 m
20 m ² to 40 m ²	200 m
Greater than 40 m ²	300 m

The separation shall be applied from the larger Off-premises Sign or Digital Sign location.

- e. the top of proposed Signs that are Fascia Signs shall not extend more than 30 cm above the building roof or parapet wall;
- f. proposed Signs that are Fascia Signs shall have structural elements concealed from view;
- g. proposed Signs that are Fascia Signs shall not extend more than 40 cm out from the wall or structure and shall not extend beyond the horizontal limits of the wall;

- proposed Signs that are Fascia Signs extending over a public right-of-way or passageway intended for pedestrian travel shall maintain a minimum clearance of 2.4 m;
- i. proposed Signs with an Area greater than 8 m² shall not be located within any Setback;
- j. the maximum number of Freestanding On-premises Signs, Roof Onpremises Signs, Major Digital Signs, Minor Digital On-premises Signs, Minor Digital On-premises Off-premises Signs and Minor Digital Off-premises Signs on a Site shall be four; and
- an application for the renewal of a Sign with a lawful permit existing at the time of the passage of Bylaw 15892 will not be refused for the sole reason that it does not comply with all development regulations of this Bylaw.
 Application renewals shall demonstrate that the Sign meets the automatic light level controls outlined in Section 59.2(5) and traffic safety regulations in Section 59.2(2).

Bylaw 15892 October 11, 2011

- 7. Major Digital Signs shall be subject to the following regulations:
 - a. the maximum Height shall be 8.0 m;
 - b. the maximum Width shall be 8.0 m;
 - c. the maximum Area shall be:
 - i. 12.0 m², to a maximum of 25% wall coverage for proposed Signs that are Fascia Signs; or
 - ii. 12.0 m² for proposed Signs that are Freestanding Signs. The maximum combined Area of Digital Sign Copy and any other type of Copy on the same Sign face shall not exceed 30.0 m²;
 - d. proposed Sign locations shall be separated from any other Digital Sign greater than 8 m² or Off-premises Sign as follows:

Proposed Sign Area	Minimum separation distance from Digital Signs greater than 8 m ² or other Off-premises Sign
Greater than 8 m ² to less than 20 m ²	100 m
20 m ² to 40 m ²	200 m
Greater than 40 m ²	300 m

The separation shall be applied from the larger Off-premises Sign or Digital Sign location. The separation distance minimums may be decreased for Major Digital Signs that are oriented to pedestrians, are not visible to vehicle traffic, and contribute to the architectural theme of the area;

- e. the top of proposed Signs that are Fascia Signs shall not extend more than 30 cm above the building roof or parapet wall;
- f. proposed Signs that are Fascia Signs shall have structural elements concealed from view;
- g. proposed Signs that are Fascia Signs shall not extend more than 40 cm out

from the wall or structure and shall not extend beyond the horizontal limits of the wall;

- proposed Signs that are Fascia Signs extending over a public right-of-way or passageway intended for pedestrian travel shall maintain a minimum clearance of 2.4 m;
- i. proposed Signs with an Area greater than 8 m² shall not be located within any Setback; and
- j. the maximum number of Freestanding On-premises Signs, Roof Onpremises Signs, Major Digital Signs, Minor Digital On-premises Signs, Minor Digital On-premises Off-premises Signs and Minor Digital Off-premises Signs on a Site shall be four.

Bylaw 16313

January 21, 2013

- 8. Temporary Off-premises Signs shall be subject to the following regulations:
 - a. for a single tenant Site with a Frontage of greater than 30.0 m, not more than one Temporary Off-premises Sign shall be allowed. The maximum number of Temporary Signs, whether On-premises or Off-premises, shall be two;
 - b. for a multiple tenant development not more than one Temporary Offpremises Sign shall be allowed. The maximum number of Temporary Signs, whether On-premises or Off-premises, shall be five;
 - c. Temporary Off-premises Signs shall not be located within any Setback;
 - d. Temporary Off-premises Signs shall not interfere with access to or from the Site and shall not impair the sight lines for vehicular traffic;
 - e. Temporary Off-premises Signs may be illuminated but shall not have any flashing or running lights;
 - f. Temporary Off-premises Freestanding Signs shall have a maximum Height of 4.0 m and a maximum Area of 14 m²;

Bylaw 16733 July 6, 2015

> g. Temporary Off-premises Signs that are Volumetric Signs shall not exceed the maximum building Height of the Zone. For Temporary Roof Onpremises Signs that are Volumetric Signs, the combined Height of the Sign and building shall not exceed the Height of the Zone; and

Bylaw 16488 July 2, 2013

- h. The maximum duration of display for each Off-premises Temporary Sign shall be 30 calendar days. The Development Officer may extend the maximum duration of display up to 2 years, in 30 day increments, for Temporary Off-premises Signs when:
 - i. the Proposed Temporary Off-premises Sign locations are separated from any other existing Off-premises Sign as follows:

Proposed Sign Area	Minimum separation distance from existing Off- premises Signs
less than 20 m ²	100 m
20 m ² to 40 m ²	200 m

Edmonton Zoning Bylaw 12800

Greater than 40 m ²	300 m

ii. The separation shall be applied from the larger existing Off-premises Sign location.

Schedule 59H

Bylaw 15892 October 11, 2011

59H.1 The following Zones refer to the regulations found in Schedule 59H:

Bylaw 16314 January 21, 2013

540	А	Metropolitan Recreation Zone
560	AJ	Alternative Jurisdiction Zone
574	UI	Urban Institutional Zone
710	DC1	Direct Development Control Provision
720	DC2	Site Specific Development Control Provision
910.7	HA	Heritage Area Zone
910.12	AED	Arena & Entertainment District Zone
TI.		and we are also we fan te we av de tiewe in ethern Ci

The above Zones may also refer to regulations in other Sign Schedules or have additional regulations within the Zone. In case of a conflict between the Zones listed on this Sign Schedule and the Zone regulations, the Zone regulations prevail.

59H.2 Regulations for Discretionary Signs

Bylaw 16314 January 21, 2013

- 1. Signs requiring a Development Permit shall be Discretionary Developments in the DC1 Provision, HA Zone and UI Zone. The Development Officer may consider Sign Applications having regard for all or any of the following:
 - a. the Sign Use provisions and criteria of an applicable Area Structure Plan or Area Redevelopment Plan;
 - b. the Sign provisions of a Sign Schedule specified for the DC1 Provision in an applicable Area Structure Plan or Area Redevelopment Plan;
 - c. the visual harmony and compatibility of the proposed Sign with the architectural character and finish of the development and with the design, location and appearance of other Signs on the development;

Bylaw 15892 October 11, 2011

- any relevant development criteria or conditions applying to a Site as a result of its designation as a historical resource under the Historical Resources Act, 2000, or listed on the Inventory of Historical Resources of Edmonton in consultation with the City of Edmonton Heritage Planner; and
- e. the Sign regulations of the Sign Schedules applicable to the Land Use Zones abutting the DC1 Provision and HA Zone in cases where there are no Sign regulations for the DC1 Provision and HA Zone, pursuant to clauses (a), (b) and (d) above.
- 2. Where there is no Sign Schedule or criteria contained within the DC2 Provision,

Edmonton Zoning Bylaw 12800

Signs requiring a Development Permit shall be Discretionary Developments in a DC2 Provision. The Development Officer may consider Sign Applications having regard for all or any of the following:

- a. Sign criteria specified within the Development Agreement approved by Council to regulate the Use and development of the Site where the Sign is proposed;
- b. the Sign provisions of the Sign Schedules applicable to the Land Use Zones abutting the DC2 Site where the proposed Sign is to be erected; and
- c. the visual harmony and compatibility of the proposed Sign with the architectural character and finish of the development and with the design, location and appearance of other Signs on the development.
- 3. The following shall apply for Signs in the AJ Zone:
 - a. On-premises Signs in the AJ Zone do not require a Development Permit if the Signs are for a Use in this Zone that is consistent with those Uses, activities and operations prescribed in the appropriate superior legislation;
 - Off-premises Signs shall be at the discretion of the Development Officer in consideration with those Uses, activities and operations prescribed in the appropriate superior legislation and the Sign Schedule applicable to the most restrictive abutting Zone;

Bylaw 12832 July 4, 2001

c. An application for the renewal of a Sign with a lawful permit existing at the time of the passage of this Bylaw will not be refused for the sole reason that it does not comply with development regulations of this Bylaw; and

Bylaw 12832 July 4, 2001

d. No Signs are allowed in an AJ Zone that do not meet the criteria as stated in clauses (a), (b) and (c) above.

Schedule 59I

Bylaw 15892 October 11, 2011

591.1 The following Zones refer to the regulations found in Schedule 591:

- 550 MA Municipal Airport Zone
- 551 MA1 Municipal Airport Airfield Zone
- 552 MA2 Municipal Airport Business Industrial Zone

The above Zones may also refer to regulations in other Sign Schedules or have additional regulations within the Zone. In case of a conflict between the Zones listed on this Sign Schedule and the Zone regulations, the Zone regulations prevail.

591.2 Regulations for Permitted Signs

- 1. Fascia On-premises Signs shall be subject to the following regulations:
 - a. Fascia On-premises Signs shall only face a public roadway other than a Lane;
 - b. any Fascia On-premises Sign shall not extend higher than 75 cm above the

floor of the third Storey. The top of a Fascia On-premises Sign on a one Storey building or two Storey building shall not extend more than 30 cm above the building roof or parapet wall;

c. any Fascia On-premises Sign that extends over a public right-of-way or passageway intended for pedestrian travel shall maintain a minimum clearance of 2.4 m; and

Bylaw 15892 October 11, 2011

- d. Fascia On-premises Signs may be illuminated.
- 2. Projecting On-premises Signs shall be subject to the following regulations:

Bylaw 16733 July 6, 2015

- a. Projecting On-premises Signs shall not be less than 2.4 m above Grade;
- the top of any Projecting On-premises Sign on a building two Storeys or higher shall not extend more than 75 cm above the floor of the second Storey;
- c. any Projecting On-premises Sign and its supporting structure may project a maximum of 2.0 m;
- d. the horizontal separation distance between a Projecting On-premises Sign and its support structure and the curb line of a public roadway shall be not less than 0.6 m;
- e. not more than one Projecting On-premises Sign shall be allowed for each Frontage of a business premises;
- f. Projecting On-premises Signs shall be erected such that the structural support elements are designed or concealed so as to appear as an integral part of the overall Sign design and such that no angle iron bracing, guide wires or similar support elements are visible from a public roadway or other public right-of-way; and
- g. Projecting On-premises Signs may be illuminated.
- 3. Freestanding On-premises Signs shall be subject to the following regulations:
 - a. the maximum Height of any Freestanding On-premises Sign is 8.0 m. The Development Officer may allow a Freestanding On-premises Sign up to 10.0 m in Height if a residential area is not within 60.0 m of the location;
 - b. the maximum allowable Freestanding On-premises Sign Area shall be 20 $\mbox{m}^2;$
 - c. Freestanding On-premises Signs shall have a 45.0 m radial separation distance from any other Freestanding On-premises Sign on the same Site;

Bylaw 15735 June 20, 2011

- d. Freestanding On-premises Sign locations shall have a minimum Setback3.0 m where the Site shares a property line with another Site;
- e. the maximum number of Freestanding On-premises Signs on a Site shall be four; and

Bylaw 15892

October 11, 2011

f. Freestanding On-premises Signs may be Mechanical Signs.

- 4. Temporary On-premises Signs shall be subject to the following regulations:
 - a. for a single tenant Site with a Frontage greater than 30.0 m, not more than two Temporary On-premises Signs shall be allowed. The maximum number of Temporary Signs, whether On-premises or Off-premises, shall be two. Where the Site has a Frontage greater than 100.0 m, the Development Officer may use discretion to increase the maximum number of Temporary On-premises Signs allowed per Site;
 - b. for a multiple tenant development with a Frontage of greater than 30.0 m, one Temporary On-premises Sign shall be allowed for each 30.0 m of Frontage with a minimum separation space of 30.0 m between each Sign . The maximum number of Temporary On-premises Signs shall be five. Where multiple tenant Sites have a Frontage greater than 300.0 m, the Development Officer may use discretion to increase the maximum number of Temporary On-premises Signs allowed per Site;
 - c. notwithstanding clause (b) above, where a Site with a Frontage of less than 30.0 m exists, an applicant may, by providing to the Development Officer written consent from the owners of adjacent Sites, identify to the Development Officer, a combination of Sites having a total Frontage of 30.0 m or more, in order to allow placement of a Temporary On-premises Sign;
 - d. Temporary On-premises Signs shall be located within the property lines of the Site. A Temporary On-premises Sign shall not interfere with access to or from the Site and shall not impair the sight lines for vehicular traffic;
 - e. Temporary On-premises Signs may be illuminated but shall not have any flashing or running lights;
 - f. Temporary On-premises Freestanding Signs shall have a maximum Height of 3.0 m and a maximum Area of 5 m²; and;

Bylaw 16733 July 6, 2015

g. Temporary On-premises Signs that are Volumetric Signs shall not exceed the maximum building Height of the Zone and shall not be located within any Setback. For Temporary Roof On-premises Signs that are Volumetric Signs, the combined Height of the Sign and building shall not exceed the Height of the Zone.

591.3 Regulations for Discretionary Signs

- 1. Freestanding Off-premises Signs shall be subject to the following regulations:
 - a. Freestanding Off-premises Sign permits may be approved for a period of up to five years;
 - b. all proposed Freestanding Off-premises Sign locations shall be reviewed in context with the surrounding development, such as (but not limited to): the architectural theme of the area; any historic designations; the requirements of any Statutory Plan; any streetscape improvements; and proximity to residential development. The Development Officer may require revisions to the application to mitigate the impact of a proposed Off-premises Sign or may refuse a permit that adversely impacts the built environment; and

Bylaw 12832 July 4, 2001

c. An application for the renewal of a Sign with a lawful permit existing at the time of the passage of this Bylaw will not be refused for the sole reason that it does not comply with development regulations of this Bylaw.

Bylaw 15892 October 11, 2011

- 2. Minor Digital On-premises Signs, Minor Digital On-premises Off-premises Signs, and Minor Digital Off-premises Signs shall be subject to the following regulations:
 - an application for the renewal of a Sign with a lawful permit existing at the time of the passage of Bylaw 15892 will not be refused for the sole reason that it does not comply with all development regulations of this Bylaw.
 Application renewals shall demonstrate that the Sign meets the automatic light level controls outlined in Section 59.2(5) and traffic safety regulations in Section 59.2(2).

Bylaw 16313 January 21, 2013

- 3. Temporary Off-premises Signs shall be subject to the following regulations:
 - a. for a single tenant Site with a Frontage of greater than 30.0 m, not more than one Temporary Off-premises Sign shall be allowed. The maximum number of Temporary Signs, whether On-premises or Off-premises, shall be two;
 - b. for a multiple tenant development not more than one Temporary Offpremises Sign shall be allowed. The maximum number of Temporary Signs, whether On-premises or Off-premises, shall be five;
 - c. Temporary Off-premises Signs shall not be located within any Setback;
 - d. Temporary Off-premises Signs shall not interfere with access to or from the Site and shall not impair the sight lines for vehicular traffic;
 - e. Temporary Off-premises Signs may be illuminated but shall not have any flashing or running lights;
 - f. Temporary Off-premises Freestanding Signs shall have a maximum Height of 4.0 m and a maximum Area of 14 m²;

Bylaw 16733 July 6, 2015

> g. Temporary Off-premises Signs that are Volumetric Signs shall not exceed the maximum building Height of the Zone. For Temporary Roof Onpremises Signs that are Volumetric Signs, the combined Height of the Sign and building shall not exceed the Height of the Zone; and

Bylaw 16488 July 2, 2013

> h. The maximum duration of display for each Off-premises Temporary Sign shall be 30 calendar days. The Development Officer may extend the maximum duration of display up to 2 years, in 30 day increments, for Temporary Off-premises Signs when:

i. the Proposed Temporary Off-premises Sign locations are separated from any other existing Off-premises Sign as follows:

Proposed Sign Area	Minimum separation distance from existing Off-
	premises Signs
less than 20 m ²	100 m
20 m ² to 40 m ²	200 m
Greater than 40 m ²	300 m

ii. The separation shall be applied from the larger existing Off-premises Sign location.

Schedule 59J

Bylaw 15892 October 11, 2011

59J.1 The following Zones refer to the regulations found in Schedule 59J:

930.4 EIB Ellerslie Industrial Business Zone

930.5 EIM Ellerslie Medium Industrial Zone

The above Zones may also refer to regulations in other Sign Schedules or have additional regulations within the Zone. In case of a conflict between the Zones listed on this Sign Schedule and the Zone regulations, the Zone regulations prevail.

59J.2 Regulations for Permitted Signs

Bylaw 15892 October 11, 2011 Bylaw 16032 March 12, 2012

- 1. Fascia On-premises Signs shall be subject to the following regulations:
 - a. Fascia On-premises Signs shall only face a public roadway other than a Lane;
 - b. any Fascia On-premises Sign shall not extend higher than 75 cm above the floor of the third Storey. The top of a Fascia On-premises Sign on a one Storey building or two Storey building shall not extend more than 30 cm above the building roof or parapet wall;
 - c. any Fascia On-premises Sign that extends over a public right-of way or passageway intended for pedestrian travel shall maintain a minimum clearance of 2.4 m; and

Bylaw 15892

October 11, 2011

- d. Fascia On-premises Signs may be illuminated.
- 2. Projecting On-premises Signs shall be subject to the following regulations:
 - a. Projecting On-premises Signs shall not be less than 2.4 m above Grade;
 - b. the top of any Projecting On-premises Sign on a building two Storeys or higher shall not extend more than 75 cm above the floor of the second Storey;
 - c. any Projecting On-premises Sign and its supporting structure may project a

maximum of 2.0 m;

- d. the horizontal separation distance between a Projecting On-premises Sign and its support structure and the curb line of a public roadway shall be not less than 0.6 m;
- e. not more than one Projecting On-premises Sign shall be allowed for each Frontage of a business premises;
- f. Projecting On-premises Signs shall be erected such that the structural support elements are designed or concealed so as to appear as an integral part of the overall Sign design and such that no angle iron bracing, guide wires or similar support elements are visible from a public roadway or other public right-of-way; and
- g. Projecting On-premises Signs may be illuminated.
- 3. Freestanding On-premises Signs shall be subject to the following regulations:
 - a. the maximum Height of any Freestanding On-premises Sign is 8.0 m for a business premises or multiple occupancy development having a Frontage of at least 30.0 m but not greater than 60.0 m. The Development Officer may allow a Freestanding On-premises Sign up to 10.0 m in Height for a business premises or multiple occupancy development having a Frontage greater than 60.0 m;
 - b. the maximum allowable Freestanding On-premises Sign Area shall be 24 $\mbox{m}^2;$

Bylaw 15892 October 11, 2011

c. Freestanding On-premises Signs shall have a 45.0 m radial separation distance from any other Freestanding On-premises Sign or Major Digital Signs, Minor Digital On-premises Signs, Minor Digital Off-premises Signs or Minor Digital On-premises Off-premises Signs that is Freestanding Sign on the same Site. This excludes Digital Signs that are located on the same Freestanding Sign structure as the proposed Freestanding On-premises Sign;

Bylaw 15735 June 20, 2011

d. Freestanding On-premises Sign locations shall have a minimum Setback 3.0 m where the Site shares a property line with another Site;

Bylaw 15892 October 11, 2011

e. Freestanding On-premises Signs shall not have flashing lights or running lights; and

Bylaw 15892 October 11, 2011

f. Freestanding On-premises Signs shall not be Mechanical Signs.

Bylaw 16313 January 21, 2013

- 4. Temporary On-premises Signs shall be subject to the following regulations:
 - a. for a single tenant Site with a Frontage greater than 30.0 m, not more than two Temporary On-premises Signs shall be allowed. The maximum number of Temporary Signs, whether On-premises or Off-premises, shall be two. Where the Site has a Frontage greater than 100.0 m, the Development

Officer may use discretion to increase the maximum number of Temporary On-premises Signs allowed per Site;

- b. for a multiple tenant development a Frontage of greater than 30.0 m, one Temporary On-premises Sign shall be allowed for each 30.0 m of Frontage with a minimum separation space of 30.0 m between each Sign . The maximum number of Temporary On-premises Signs shall be five. Where multiple tenant Sites have a Frontage greater than 300.0 m, the Development Officer may use discretion to increase the maximum number of Temporary On-premises Signs allowed per Site;
- c. notwithstanding clause (b) above, where a Site with a Frontage of less than 30.0 m exists, an applicant may, by providing to the Development Officer written consent from the owners of adjacent Sites, identify to the Development Officer, a combination of Sites having a total Frontage of 30.0 m or more, in order to allow placement of a Temporary On-premises Sign;
- d. Temporary On-premises Signs shall be located within the property lines of the Site. A Temporary On-premises Sign shall not interfere with access to or from the Site and shall not impair the sight lines for vehicular traffic;
- e. Temporary On-premises Signs may be illuminated but shall not have any flashing or running lights;
- f. Temporary On-premises Freestanding Signs shall have a maximum Height of 3.0 m and a maximum Area of 5 m^2 ; and

Bylaw 16733 July 6, 2015

> g. Temporary On-premises Signs that are Volumetric Signs shall not exceed the maximum building Height of the Zone and shall not be located within any Setback. For Temporary Roof On-premises Signs that are Volumetric Signs, the combined Height of the Sign and building shall not exceed the Height of the Zone.

Bylaw 16032 March 12, 2012

59J.3 Regulations for Discretionary Signs

- 1. Minor Digital On-premises Signs shall be subject to the following regulations:
 - a. the maximum Height shall be 8.0 m;
 - b. the maximum Width shall be 8.0 m;
 - c. the maximum Area shall be:
 - i. 12.0 m², to a maximum of 25% wall coverage for proposed Signs that are Fascia Signs; or
 - ii. 12.0 m² for proposed Signs that are Freestanding Signs. The maximum combined Area of Digital Sign Copy and any other type of Copy on the same Sign face shall not exceed 30.0 m²;
 - d. proposed Sign locations shall be separated from any other Digital Sign greater than 8 m² or Off-premises Sign as follows:

Proposed Sign Area	Minimum separation distance from Digital Signs greater than 8 m ² or other Off-premises Sign
Greater than 8 m ² to less than 20 m ²	100 m
20 m ² to 40 m ²	200 m
Greater than 40 m ²	300 m

The separation shall be applied from the larger Off-premises Sign or Digital Sign location;

- e. the top of proposed Signs that are Fascia Signs shall not extend more than 30 cm above the building roof or parapet wall;
- f. proposed Signs that are Fascia Signs shall have structural elements concealed from view;
- g. proposed Signs that are Fascia Signs shall not extend more than 40 cm out from the wall or structure and shall not extend beyond the horizontal limits of the wall; and
- h. proposed Signs that are Fascia Signs extending over a public right-of-way or passageway intended for pedestrian travel shall maintain a minimum clearance of 2.4 m.

Bylaw 16313

January 21, 2013

- 2. Temporary Off-premises Signs shall be subject to the following regulations:
 - a. for a single tenant Site with a Frontage of greater than 30.0 m, not more than one Temporary Off-premises Sign shall be allowed. The maximum number of Temporary Signs, whether On-premises or Off-premises, shall be two;
 - b. for a multiple tenant development not more than one Temporary Offpremises Sign shall be allowed. The maximum number of Temporary Signs, whether On-premises or Off-premises, shall be five;
 - c. Temporary Off-premises Signs shall not be located within any Setback;
 - d. Temporary Off-premises Signs shall not interfere with access to or from the Site and shall not impair the sight lines for vehicular traffic;
 - e. Temporary Off-premises Signs may be illuminated but shall not have any flashing or running lights;
 - f. Temporary Off-premises Freestanding Signs shall have a maximum Height of 4.0 m and a maximum Area of 14 m²;

Bylaw 16733 July 6, 2015

> g. Temporary Off-premises Signs that are Volumetric Signs shall not exceed the maximum building Height of the Zone. For Temporary Roof Onpremises Signs that are Volumetric Signs, the combined Height of the Sign and building shall not exceed the Height of the Zone; and

Bylaw 16488 July 2, 2013

h. The maximum duration of display for each Off-premises Temporary Sign shall be 30 calendar days. The Development Officer may extend the

maximum duration of display up to 2 years, in 30 day increments, for Temporary Off-premises Signs when:

i. the Proposed Temporary Off-premises Sign locations are separated from any other existing Off-premises Sign as follows:

Proposed Sign Area	Minimum separation distance from existing Off- premises Signs
less than 20 m ²	100 m
20 m ² to 40 m ²	200 m
Greater than 40 m ²	300 m

ii. The separation shall be applied from the larger existing Offpremises Sign location.

Bylaw 14679 August 28, 2007

Schedule 59K

Bylaw 15892 October 11, 2011

59K.1 The following Zones refer to the regulations found in Schedule 59K:

531 NA Natural Areas Protection Zone

The above Zones may also refer to regulations in other Sign Schedules or have additional regulations within the Zone. In case of a conflict between the Zones listed on this Sign Schedule and the Zone regulations, the Zone regulations prevail.

59K.2 Regulations for Permitted Signs

1. Fascia On-premises Signs shall be subject to the following regulations:

Bylaw 16733 July 6, 2015

- a. Fascia On-premise Sign shall be located on the entrance wall of an Accessory building where permitted.
- b. The Sign shall be designed to be compatible with and not negatively impact the Natural Area.
- c. The maximum Area of any such Sign shall not exceed 2 m^2 .
- 2. Freestanding On-premises Sign shall be subject to the following regulations:
 - a. The Sign and signposts shall be designed to be compatible with and not negatively impact the Natural Area.
 - b. The maximum Area of any such Sign shall not exceed 2 m^2 .

Bylaw 15892 October 11, 2011

3. No Sign shall be illuminated.

Bylaw 14241 February 7, 2007

60 Bare Land Condominium

- 1. A Bare Land Condominium project must comply with all the general regulations of this Bylaw and with the regulations of the applicable Zone such that each Bare Land Condominium Unit is to be treated in the same respect as a lot.
- 2. An application for a Bare Land Condominium project shall include a comprehensive Site plan, in accordance with Section 13.5 of this Bylaw.

Bylaw 15359

March 23, 2010

- 3. In the case where a Bare Land Condominium subdivision is served by a private roadway, the following shall apply:
 - a. a private roadway includes a Lot, Bare Land Condominium Unit, Common Property or portion of Common Property that may be created pursuant to the Condominium Property Act, RSA 2000, c. C-22, created for the purpose of vehicular access and circulation throughout the subdivision or development, including a bridge and any structure incidental to the roadway;
 - b. for the sole purpose of applying the regulations of this Bylaw, a private roadway, as described in Section 60(3)(a), shall be deemed to be the same as a "public roadway";
 - c. the private roadway must allow for the safe and efficient movement of emergency vehicles and be designed to a standard acceptable to the Development Authority or Subdivision Authority;
 - d. where the physical parameters of the private roadway exceed the legally prescribed boundary of private roadway, the boundary of the private roadway shall be deemed to be the edge of the carriageway or sidewalk parallel with the carriageway.

Bylaw 17727 August 22, 2016

61. Rooftop Terraces

- On a Site Abutting a Site zoned to allow Single Detached Housing as a Permitted Use, or a Site zoned RF5 Row Housing Zone, Rooftop Terraces and Privacy Screening, excluding vegetative screening constructed on a Rooftop Terrace, shall be developed in accordance with the following Stepback regulations:
 - a. On an Interior Site, the minimum Stepback shall be:
 - i. 1.0 m from any building Façade facing a Front Lot Line;
 - ii. 2.0 m from any building Façade facing a Rear Lot Line;
 - iii. 1.0 m from any building Façade facing a Side Lot Line, where the Site Width is less than 10.0 m; and
 - iv. 2.0 m from any building Façade facing a Side Lot Line, where the Site Width is 10.0 m or greater.
 - b. On a Corner Site, a minimum Stepback shall be:

- i. 1.0 m from any building Façade facing a Front Lot Line or flanking Side Lot Line;
- ii. 2.0 m from any building Façade facing a Rear Lot Line;
- iii. 1.0 m from any building Façade facing an interior Side Lot Line, where the Site Width is less than 10.0 m; and
- iv. 3.0 m from any building Façade facing an interior Side Lot Line, where the Site Width is 10.0 m or greater.

Special Land Use Provisions_

Bylaw 17831 November 28, 2016

70. Special Land Use Provisions

1. The Special Land Use Provisions apply to the Uses listed in any Zone or Direct Control Provision in which they are located. They shall take precedence and be applied in addition to the requirements of the Zone, except where a Zone, Direct Control Provision or Overlay specifically excludes or modifies these provisions with respect to any Use.

71. Religious Assembly

A Religious Assembly shall comply with the following special provisions:

- the minimum Frontage shall be 30.0 m and the minimum Site area shall be 930 m²;
- 2. where a manse, rectory, parsonage or other building for a minister's residence is to be erected on the same Site as the Religious Assembly, the minimum Site area shall be 1 300 m²;
- where the a Religious Assembly is to be developed on a Site that is within 60.0 m of a Site zoned to allow a Single Detached Dwelling as a Permitted Use, the following regulations shall apply:
 - a. the maximum Site area shall be 4 000 m^2 ;
 - b. the maximum total Site Coverage shall not exceed 40%;
 - c. a minimum building Setback of 4.5 m shall be required along a Side Yard flanking an abutting Site Zoned Residential;
 - d. a minimum building Setback of 7.5 m along a Rear Yard shall be required where the Rear or Side Lot Line of the Site abuts the lot line of a Site in a Residential Zone or is not separated from it by a public roadway more than 10.0 m wide;

Bylaw 15735 June 20, 2011

- e. a minimum building Setback of 6.0 m shall be required along a Front Yard separated by a public roadway not wider than 20.0 m from any Site zoned residential. Where the roadway is wider than 20.0 m, the Front Setback applicable in the relevant Zone shall apply;
- f. vehicular access to on-site parking and loading spaces shall be provided from an abutting arterial or collector roadway, except that the Development Officer may allow access from a public roadway including a Lane in accordance with the following guidelines:
 - access may be allowed from a local roadway that does not abut another Site zoned to allow a Single Detached Dwelling as a Permitted Use, provided such access shall not interfere with access to other Sites abutting the roadway and shall not direct excess traffic onto a local roadway;
 - ii. access may be allowed from a Lane that does not abut another Site zoned to allow a Single Detached Dwelling as a Permitted Use, provided

such access shall not interfere with access to other abutting Sites and shall not direct excess traffic onto a local residential roadway; and

- iii. access to a maximum of five parking spaces may be allowed from a Lane that abuts a Site zoned to allow a Single Detached Dwelling as a Permitted Use.
- 4. Where a Religious Assembly is a Discretionary Use, the Development Officer may impose conditions intended to reduce the perceived mass of the structure through techniques including, but not limited to, increased Setbacks, articulation of elevations and rooflines, and the colour of finishing materials.

72. Vehicular - Oriented Uses

72.1 Applicability

- 1. Developments in the following Use Classes shall comply with the special regulations of this Section:
 - a. Drive-in Food Services;
 - b. Gas Bars;
 - c. Minor and Major Service Stations; and
 - d. Rapid Drive-through Vehicle Services.

Bylaw 17831

November 28, 2016

2. The Development Officer may also require that developments not included in the Uses listed in clause (1) above, such as drive-through automated teller machines or other similar Uses, shall comply with the regulations of this Section if such developments provide drive-in service or service in which patrons remain within their vehicle.

72.2 Development Regulations

- 1. Sites shall be located:
 - a. at the intersection of two or more public roadways, but not including Lanes, provided that a Site may be located between intersections where there is a service road or a centre dividing strip on the public roadway; or
 - b. adjacent to a traffic interchange, but not including a rotary or traffic circle; or

Bylaw 16032 March 12, 2012

- c. as part of a shopping centre or in conjunction with other commercial development, if Transportation Services is satisfied that the development shall not adversely affect the functioning of surrounding public roadways, or traffic circulation on the Site.
- 2. The minimum Frontage shall be 30.0 m.
- 3. Service Stations and Rapid Drive-through Vehicle Services shall have a minimum lot depth of 30.0 m.
- 4. Site area and Coverage shall be provided as follows:
 - a. the minimum Site area for Drive-in Food Services, or developments defined

Edmonton Zoning Bylaw 12800

in subsection 82.1(2), shall be 930 m², and the maximum Site Coverage shall be 15%;

 b. the minimum Site area for a Service Station as an independent development shall be 1 200 m² and the maximum Site Coverage, including pump islands, shall not exceed 20%;

Bylaw 17831 November 28, 2016

- c. where two or more of the aforementioned Uses are part of a mixed Use development on the same Site, the total Site area requirements shall be the sum of the requirements of the Uses computed separately, unless the applicant can demonstrate to the Development Officer that there is a complementary use of space which would warrant a reduction in Site area requirement.
- 5. Queuing Space shall be provided as follows:
 - a. for Drive-in Food Services and other developments having a drive-through service window, a minimum of six in-bound queuing spaces shall be provided for vehicles approaching the drive-through service window. One out-bound queuing space shall be provided on the exit side of each service position and this space shall be located so as not to interfere with service to the next vehicle;

Bylaw 14757 March 10, 2008

- b. for Rapid Drive-through Vehicle Services, a minimum of five in-bound and three out-bound queuing spaces shall be provided for each service bay, except that in the case of:
 - i. a complete service car wash or multi-bay single entrance self-service car wash the number of required queing spaces shall be as follows:
 - A. a minimum of five in-bound to a maximum of ten queuing spaces for facilities with up to ten bays, and a minimum of one out-bound queuing space shall be provided;
 - B. a minimum of five in-bound to a maximum of fifteen queuing spaces for facilities with eleven or more bays, and a minimum of 1 out-bound queuing space shall be provided;
 - ii. a multi-bay multi-entrance self-service car wash a minimum of two inbound and a minimum of one out-bound queuing space shall be provided for each bay. The actual number of queuing spaces shall be determined to the satisfaction of the Development Officer.

Bylaw 16032 March 12, 2012 Bylaw 17831 November 28, 2016

c. for Rapid Drive-through Vehicle Services and Drive-in Food Services, access aisles and queuing spaces associated with these Uses shall be located no less than 7.5 m from any property line where the Site containing these Uses abuts any Site containing existing residential or residential-related Uses, including situations where such Sites are separated by a road or Lane 10.0 m or less in width. The orientation of access aisles, queuing spaces and on-site vehicular circulation shall be designed to the satisfaction of the Development Officer, in consultation with Transportation Services, having

Edmonton Zoning Bylaw 12800

regard to the minimization of traffic circulation conflicts, and to other onsite and off-site impacts, particularly with regard to existing off-site and adjacent Residential or Residential-Related Uses; and

d. all queuing spaces shall be a minimum of 6.5 m long and 3.0 m wide. Queuing lanes shall provide sufficient space for turning and manoeuvring.

Bylaw 17422 November 16, 2015 Effective Date: December 1, 2015

- 6. Gas Bars and Service Stations shall adhere to the following additional regulations:
 - a. all pump islands shall be located at least 6.0 m from any boundary of the Site, parking area on the Site, or Lane intended to control traffic circulation on the Site;
 - b. any canopy over a gas pump island shall be no closer than 3.0 m to any boundary of the Site, and shall be designed, finished, and of a Height such that the canopy is not obtrusive, and maintains consistency with the design and eave line of the principal building on Site. The canopy area shall not be included in the calculation of Site Coverage;

Bylaw 17831 November 28, 2016

- c. where these Uses are adjacent to Sites zoned residential or separated from them by a Lane, or are directly visible to Residential Uses across a public roadway, the design, finishing, lighting and siting of development, including the orientation of gas pump islands and service bays with the intent of achieving a compatible relationship with surrounding development and a high standard of appearance when viewed from adjacent roadways; and
- d. any development application for a proposed Gas Bar or Major and Minor Service Station shall take into consideration the separation distances required under Section 80.5 of this Bylaw for Child Care Services Uses.
- 7. Rapid Drive-through Vehicle Services shall adhere to the following additional regulations:

Bylaw 16032 March 12, 2012

 a. the orientation of service bays, vehicular circulation and queuing aisles shall be to the satisfaction of the Development Officer, in consultation with the Transportation Services, having regard to the minimization of on-site and off-site traffic impacts; and

Bylaw 16032 March 12, 2012

- b. where the proposed development includes an automatic car wash, the Development Permit application shall include information identifying the anticipated noise impacts of the development as identified in the manufacturer's specifications. The Development Officer may require, as a condition of Development Permit approval, that the applicant provide a Noise Impact Assessment identifying the noise attenuation measures necessary to ensure compliance with City of Edmonton Noise Bylaw, or any other measures determined by the Development Officer and that may be determined in consultation with Transportation Services.
- 8. Rapid Drive-through Vehicle Services and Drive-in Food Services shall adhere

- to the following additional regulations:
- a. the design, finishing and siting of such development shall achieve a compatible relationship with surrounding development and a high standard of appearance when viewed from adjacent roadways; and

Bylaw 15735 June 20, 2011 Bylaw 17831 November 28, 2016

November 28, 2016	
\ 2 1 1 0 0	these Uses shall be located not less than 15.0 m from any property line where the Site containing these Uses abuts any Site zoned residential or any Site containing residential or residential-related Uses, including situations where such Sites are separated by a road or Lane 10.0 m or less in width. This 15.0 m Setback distance may be reduced at the discretion of the Development Officer if the Development Officer is satisfied that impacts on the Residential or Residential-Related Uses shall be minimal due to structural and design measures incorporated into the proposed development;
Bylaw 17727 August 22, 2016 Bylaw 17831 November 28, 2016	
C. \ 	where these Uses and associated access aisles and queuing spaces are located within 30 m of a property line where the Site containing these Uses abuts any Site zoned residential or any Site containing existing residential or Residential-Related Uses, including situations where such Sites are separated by a road or Lane 10.0 m or less in width, the following Fencing and Landscaping requirements shall apply:
Bylaw 17062 July 6, 2015 Bylaw 17727 August 22, 2016	
-	 solid, screen Fencing constructed of wood or suitable wood-like synthetic substitute, 1.83 m in Height; and
Bylaw 12961 February 4, 2002 Bylaw 17727 August 22, 2016	
•	ii. required Fencing shall be augmented with tree and shrub planting designed to soften the visual effect of the required Fencing, and shall be provided in accordance with the standards identified in Section 55.
	e-in Food Services and other developments having a drive-through service dow shall adhere to the following additional regulations:
Bylaw 16032 March 12, 2012	
	the location, orientation and setback of drive-through service windows shall be to the satisfaction of the Development Officer in consultation with

Transportation Services, having regard to the minimization of on-site and

off-site traffic impacts.

73. Carnivals

73.1 Applicability

The following regulations shall apply to Carnivals that are located on a Site other than Exhibition Grounds approved under this Bylaw, except the regulations shall not apply to Carnivals sponsored by non-profit community organizations developed in accordance with the provisions for such Uses within the A and AP Zones.

73.2 Development Regulations

- 1. An application to develop a Carnival shall be made to the Development Officer by the owners or managers of the subject Site.
- 2. The maximum period of time a Development Permit shall remain in effect for a Carnival shall be 30 days.
- 3. Sites shall be located as follows:
 - a. a Carnival shall be located as part of a shopping centre Site of a minimum of 4 ha in area, or on the Site of an Outdoor Amusement Establishment for which a Development Permit has been issued;
 - b. notwithstanding clause (a) above, the Development Officer may refuse the proposed location for a Carnival development if the size or operational characteristics of such developments are likely to cause a nuisance or undue annoyance to residents in the immediate vicinity of the Site by reason of such factors as noise, dust, odour, animal waste and traffic circulation; and
 - c. where a Carnival is listed as a Permitted or Discretionary Use in any other Zone of this Bylaw, the location shall be subject to the approval of the Development Officer having regard to any nuisance or undue annoyance that the development may cause to property owners in the immediate vicinity of the Site by reason of such factors as noise, dust, odour, animal waste and traffic circulation.

74. Minor Home Based Business

A Minor Home Based Business shall comply with the following regulations:

- there shall be no exterior signage, display or advertisement other than a business identification plaque or Sign 10.0 cm x 30.5 cm in size located on the Dwelling;
- 2. there shall be no mechanical or electrical equipment used that creates external noise, or visible and audible interference with home electronics equipment in adjacent Dwellings;
- 3. the Minor Home Based Business shall not employ any person on-site other than a resident of the Dwelling;
- 4. there shall be no outdoor business activity, or outdoor storage of materials or equipment associated with the business allowed on the Site. Indoor storage shall only be allowed inside the Dwelling;
- 5. the Minor Home Based Business shall not change the principal character or external appearance of the Dwelling involved; and

Bylaw 17831 November 28, 2016

6. in addition to the information requirements of subsection 13.1 of this Bylaw, each application for a Development Permit for the Use Minor Home Based Business shall include a description of the business to be undertaken in the Dwelling, an indication of the anticipated number of business visits per week and details for the provision of parking.

75. Major Home Based Business

A Major Home Based Business shall comply with the following regulations:

- 1. there shall be no exterior display or advertisement other than an identification plaque or Sign a maximum of 20 cm x 30.5 cm in size located on the Dwelling;
- 2. there shall be no mechanical or electrical equipment used that creates external noise, or visible and audible interference with home electronics equipment in adjacent Dwellings;
- the Major Home Based Business shall not generate pedestrian or vehicular traffic, or parking, in excess of that which is characteristic of the Zone in which it is located;
- 4. the number of non-resident employees or business partners working on-site shall not exceed two at any one time;
- 5. there shall be no outdoor business activity, or outdoor storage of material or equipment associated with the business. Indoor storage related to the business activity shall be allowed in either the Dwelling or Accessory buildings;
- 6. the Major Home Based Business shall not change the principal character or external appearance of the Dwelling or Accessory buildings;
- 7. a Bed and Breakfast Operation, operating as a Major Home Based Business shall have a maximum of two Sleeping Units. Cooking facilities shall not be located within the Sleeping Units. In addition to any other parking requirements of this Bylaw, one additional parking space shall be provided for each Sleeping Unit;

Bylaw 17831 November 28, 2016

- 8. in addition to the information requirements of subsection 13.1 of this Bylaw, each application for a Development Permit for the Use Major Home Based Business shall include a description of the business to be undertaken at the premises, an indication of the number of business visits per week, provision for parking, and where any materials or equipment associated with the business Use are to be stored; and
- 9. the Major Home Based Business shall not be allowed if, in the opinion of the Development Officer, such Use would be more appropriately located in a Commercial or Industrial Zone having regard for the overall compatibility of the Use with the residential character of the area.

Bylaw 14750 December 12, 2007 Bylaw 15036 February 2, 2009

10. a Major Home Based Business shall not be allowed within the same principal Dwelling containing a Secondary Suite or within the same Site containing a

Garage Suite or a Garden Suite and an associated principal Dwelling, unless the Home Based Business is a Bed and Breakfast Operation and the Secondary Suite or the Garage Suite or the Garden Suite is an integral part of the Bed and Breakfast Operation.

Bylaw 15953 November 13, 2012

76. Lodging Houses

In addition to the regulations in Section 96 of this Bylaw, Lodging Houses shall comply with the following regulations:

- 1. The maximum occupancy of a Lodging House in a Zone where Lodging Houses are a Discretionary Use shall be a maximum of 6 residents;
- 2. The maximum occupancy of a Lodging House in a Zone where Lodging Houses are a Permitted Use shall be the greater of 6 residents or 1 resident per 60 m² of Lot size;
- 3. The Development Officer may restrict the occupancy of a Lodging House to less than the maximum number of residents allowed having regard for the threshold purpose identified in Section 96, the level of traffic generation, parking demand, and frequency of visits by emergency vehicles relative to that which is characteristic of the Zone in which the Lodging House is located;
- 4. A Lodging House shall be developed as either a purpose-built freestanding structure, or Single Detached Housing converted for the purpose, or part of an Apartment Housing development;
- 5. A Lodging House may be located in Duplex Housing or Semi-detached Housing converted for the purpose in a Zone where Lodging Houses are a Permitted Use and both units are operated by a single provider;
- 6. In a Zone where Lodging Houses are a Permitted Use and where more than 12 Sleeping Units are allowed in a development, Sleeping Units may include limited food preparation facilities such as bar fridge, mini-sink, and microwave;
- 7. No Major Home Based Business, Secondary Suite, Garden Suite or Garage Suite shall be permitted as part of a Lodging House development or on the Site of such development;
- 8. Where a Lodging House is designed as a freestanding structure it shall be of a size, scale, and outward appearance that is typical of surrounding residential development; and
- 9. Increases in vehicular traffic generation and parking demand must be to the satisfaction of the Development Officer and/or Transportation Services.

77. Conversion of Single Detached, Semi-detached, or Duplex Dwellings to Professional, Financial and Office Support Services.

1. In considering any application for the Conversion of a Single Detached, Semidetached, or Duplex Dwelling to a Professional, Financial and Office Support Service, the Development Officer shall ensure the development complies with the following requirements:

- a. parking shall be provided in accordance with Section 54 of this Bylaw;
- b. where the Conversion involves exterior renovation, such renovation shall be of a nature that maintains a Height and coverage that is generally in keeping with the Height and coverage of existing adjacent Single Detached, Semi-detached and Duplex Housing;

Bylaw 17672 June 27, 2016

- c. existing vegetation shall be governed by the provisions of subsection 55 of this Bylaw, provided that any replacement vegetation shall be of a species that is in keeping with other vegetation in the area; and
- d. exterior lighting shall be provided in a manner that provides safety for pedestrians on the Site and adjacent to it, and in accordance with Section 51 of this Bylaw.

Bylaw 17831

November 28, 2016

- 2. In addition, the Development Officer shall have regard to the following in exercising their discretion to approve such developments:
 - a. a proposed Conversion should not be approved where approval would result in a concentration of such Conversions on a group of adjacent Sites, or within a block, which would alter the residential character of the area;
 - b. the level of activity resulting from the Use should not be an intrusion into an area primarily residential in character, nor should it generate traffic or parking in excess of the capacity of adjacent public roadways;
 - c. the Conversion should not adversely affect pedestrian movement on adjacent sidewalks; and
 - d. the Conversion should maintain an external appearance that is generally in keeping with the external appearance of existing adjacent Single Detached, Semi-detached and Duplex Housing.
- 3. The Development Officer shall also be guided by the provisions of any applicable Statutory Plan.

78. Mobile Homes

Mobile Homes shall comply with the following:

- 1. in any Zone, other than the RMH Zone, where a Mobile Home is the development proposed in an application for a Development Permit for Single Detached Housing, the following regulations shall apply:
 - a. the Mobile Home shall be not less than 5.5 m in width or length; and
 - b. the Mobile Home shall be placed on a permanent foundation.

Bylaw 15953 November 13, 2012

79. Group Homes and Limited Group Homes

1. Limited Group Homes

In addition to the regulations in Section 96 of this Bylaw, Limited Group

Edmonton Zoning Bylaw 12800

Homes shall comply with the following regulations:

- a. the maximum occupancy of a Limited Group Home shall not exceed 6 residents and it shall be developed only as a purpose-built freestanding structure or Single Detached Housing converted for the purpose;
- b. the Development Officer may restrict the occupancy of a Limited Group Home to less than the maximum of 6 residents having regard for the facilities operational needs and Site context;
- c. no Major Home Based Business, Secondary Suite, Garden Suite or Garage Suite shall be permitted as part of the Limited Group Home development or on the Site of such development; and
- d. a Limited Group Home shall be of a size, scale, and outward appearance that is typical of surrounding residential developments.
- 2. Group Homes

In addition to the regulations in Section 96 of this Bylaw, Group Homes shall comply with the following regulations:

- a. the maximum occupancy of a Group Home in a Zone where Group Homes are a Discretionary Use shall be a maximum of 6 residents;
- b. the maximum occupancy of a Group Home in a Zone where Group Homes are a Permitted Use shall be the greater of 6 residents or 1 resident per 60 m² of Lot size;
- c. the Development Officer may restrict the occupancy of a Group Home to fewer than the maximum number of residents allowed having regard for the threshold purpose identified in Section 96 of this Bylaw, the level of traffic generation, parking demand, and frequency of visits by emergency vehicles relative to that which is characteristic of the Zone in which the Group Home is located;
- d. a Group Home shall be developed as a purpose-built freestanding structure, or Single Detached Housing converted for the purpose, or part of an Apartment Housing development;
- e. a Group Home may be located in Duplex Housing or Semi-detached Housing converted for the purpose, in a Zone where Group Homes are a Permitted Use and both units are operated by a single provider;
- f. in a Zone where Group Homes are a Permitted Use and where more than 12 Sleeping Units are allowed in a development, Sleeping Units may include limited food preparation facilities such as bar fridge, mini-sink, and microwave;
- g. no Major Home Based Business, Secondary Suite, Garden Suite or Garage Suite shall be permitted as part of a Group Home development or on the Site of such development;

- h. where a Group Home is designed as a freestanding structure it shall be of a size, scale, and outward appearance that is typical of surrounding residential development; and
- i. increases in vehicular traffic generation and parking demand must be to the satisfaction of the Development Officer and/or Transportation Services.

Bylaw 14750 December 12, 2007 Bylaw 15036 February 2, 2009

3. a Group Home or Limited Group Home shall not be allowed within the same principal Dwelling containing a Secondary Suite or within the same Site containing a Garage Suite or a Garden Suite and an associated principal Dwelling.

Bylaw 15783 June 20, 2011 Bylaw 17643 May 25, 2016

80. Child Care Services

A Child Care Service shall comply with the following:

- 1. <u>Child Care Services Site Plan and Development Application Content:</u>
 - a. In addition to the requirements of Section 13, every application for a Development Permit for a Child Care Services Use shall include a Site plan and floor plan that combined, includes all information required in the Child Care Services Checklist.
- 2. <u>Location requirements:</u>
 - a. No portion of a Child Care Services Use, including the building bay and on-Site outdoor play space, where provided, shall be located adjacent to a building bay with an approved development permit for the following Uses:
 - i. Automotive and Equipment Repair Shops
 - ii. Fleet Services
 - iii. Funeral, Cremation and Internment Services
 - iv. General Industrial Uses
 - v. Rapid Drive-through Vehicle Services, or
 - vi. Vehicle and Equipment Sales/Rentals.
 - b. No portion of a Child Care Services Use, including the building, building bay or on-Site outdoor play space, where provided, shall be located on a Site or adjacent to a Site with an approved development permit for the following Uses:
 - i. Land Treatment
 - ii. Major Impact Utility Services, or
 - iii. Minor Impact Utility Services.

c. No portion of a Child Care Services Use, including the building, building bay and on-Site outdoor play space, where provided, shall be located within 50 m of a Major Service Station, a Minor Service Station or a Gas Bar. This distance shall be measured from the closest pump island, fill pipes, vent pipes, or service station or gas bar building, to the Child Care Services Use.

Bylaw 17727 August 22, 2016

- d. Where Site conditions exist which may negatively impact the Child Care Services Use, including but not limited to trash collection areas, large parking lots, loading docks, rail lines, or arterial public roadways, the applicant shall design the building, entrances, playspaces, landscaping, and Fencing, or similar, to mitigate these conditions to the satisfaction of the Development Officer.
- e. Where Child Care Services is proposed on a Site zoned (IB) Business Industrial Zone, (IL) Light Industrial Zone, or (EIB) Ellerslie Business Industrial Zone, it shall only be allowed if the Site development forms part of an office park development or commercial strip mall.

3. <u>Playspace requirements</u>

Bylaw 17727 August 22, 2016

- a. Where outdoor play space is provided at ground level it shall be allowed in any Yard. It shall be Fenced on all sides and all gates shall be selflatching. Fencing shall not be required where outdoor play space is proposed to share existing play equipment on Sites zoned (US) Urban Services Zone or (AP).
- b. Where outdoor play space is provided above the first level such as on a Rooftop Terrace, balcony, or similar, the following regulations shall apply:
 - i. Perimeter guard rails, or parapet walls, or a combination thereof that is at least 1.83 m in Height and provides a secure perimeter shall be installed and shall be consistent with the architectural materials and style of the building.
 - ii. Mechanical equipment and exhaust systems shall be designed to be integrated into the play space so the Development Officer is satisfied that it does not create adverse effects related to noise, fumes or safety, or shall be located a minimum of 2 m outside of the perimeter of the outdoor play space.
- 4. <u>Development in Residential Zones</u>
 - a. Where a Child Care Services Use is proposed in a building with a valid development permit for Apartment Housing or Row Housing, the Child Care Services shall not be part of a Dwelling.
 - b. Where a Child Care Services Use is proposed as part of a Dwelling, or is proposed in a converted Single Detached Housing, the Use shall only be located:
 - i. on a Corner Lot; or
 - ii. on a Site Abutting a Site that is actively used for a Community, Educational, Recreational and Cultural Service Use Class; or
 - iii. Abutting a Site with zoning that lists Apartment Housing, General

Retail Stores or Convenience Retail Stores as a permitted Use.

- c. A converted Dwelling shall not change the principal character or external appearance of the Dwelling in which it is located.
- d. If a new building is constructed for a Child Care Services Use, it shall retain the external appearance of a residential Dwelling, unless it is built as part of a development where the primary use is a Religious Assembly Use.
- 5. <u>Sign Requirements</u>
 - a. Signs shall conform to the regulations found in the Sign Schedule for the underlying zone.

81. Fraternity and Sorority Housing

Bylaw 15943 November 13, 2012

In addition to the regulations in Section 96 of this Bylaw, Fraternity and Sorority Housing shall comply with the following regulations:

- 1. the minimum Site area shall be 400 m² in all cases and a minimum of 100 m² of Site area shall be provided for each Sleeping Unit;
- 2. in the RF3 Zone not more than four Sleeping Units may be developed upon a Site; and
- 3. where existing Single Detached, Semi-detached or Duplex Housing is converted to Fraternity and Sorority Housing in the RA7, RA8, or RA9 Zones, the minimum Site Width, Amenity Area and Separation Space requirements of these Zones shall not apply.

82. Residential Sales Centres

Bylaw 17831 November 28, 2016

The following regulations shall apply to all Residential Sales Centres except those developments provided for in subsections 12.2(1)(i) and 12.2(1)(p) of this Bylaw:

1. Sites containing Residential Sales Centres shall be located and developed such that their impacts on local roadways and surrounding residential development are minimized. In deciding upon an application, the Development Officer shall take into consideration the scale of the Residential Sales Centre, its proximity to arterial or neighbourhood collector roadways, and to occupied residential development;

Bylaw 16591

September 16, 2013

2. where Sites are located within 60.0 m of existing development, the applicant shall demonstrate that sufficient parking is available on or adjacent to the Site so that parking congestion shall not develop on that portion of local streets serving existing development in the vicinity of the Residential Sales Centre. The Development Officer shall determine the adequacy of parking based on a requirement of 1 parking space per 20.0 m² of Floor Area of the Residential

Sales Centre;

- 3. the siting and development of Residential Sales Centre buildings shall comply with the regulations of the Land Use Zone applying to the Site except that:
 - a. the Development Officer may attach conditions requiring additional setbacks to minimize any adverse impacts on adjacent development;
 - b. in the case of a temporary structure, the Height of the building including any hoardings or false fronts shall not exceed one Storey or 4.0 m; and
 - c. all curb crossings and access points shall be designed and located so as to minimize on-site and off-site traffic impacts and, in consultation with the Transportation and Street Department;
- 4. where a Site is located within a Residential Zone or is visible from residential development located within 60.0 m of the Site, the colour and material of the exterior finish of the temporary structure and hoardings or false fronts, excluding advertising Copy, shall be compatible with those commonly found in Residential Zones;
- 5. any exterior lighting shall be developed in accordance with Section 51 of this Bylaw;

Bylaw 17672

June 27, 2016

- 6. notwithstanding Section 55, Landscaping shall not be required for a Residential Sales Centre;
- 7. a Development Application for a Residential Sales Centre shall be accompanied by the following information in addition to the information required by subsection 13.3 of this Bylaw:

Bylaw 17831 November 28, 2016

- a. a context plan identifying the nature of the uses and development within a 60.0 m radius of the proposed Site;
- b. a description of the exterior finish materials and colours for any temporary sales structure including any proposed hoardings or false fronts;
- c. drawings showing the location, area, Height, construction material, colour and method of support for any proposed on-site identification and advertising Signs, including any advertising or supergraphics that shall be displayed on a hoarding or false front; and
- drawings showing the area, Height, construction materials and method of support for any proposed off-site Directional Signs that shall exceed 1.0 m² in area 1.5 m in Height, and a description of the proposed location for the Signs; and
- 8. the Development Permit for a Residential Sales Centre shall be valid for such a period of time as specified by the Development Officer having regard for the amount of land or development being marketed, but in no case shall the time period exceed two years.

83. Adult Mini-Theatre

An Adult Mini-Theatre shall comply with the development regulations of the Zone in which it is to be located, subject to the following exceptions:

- 1. there shall be no minimum Site area requirement; and
- 2. an Adult Mini-Theatre shall be located only on a Site with a minimum radial separation distance of 150.0 m or more from the property line of any Site zoned residential, any Site with an existing Public Education Services or Private Education Services, any Site with an existing Religious Assembly, Public Park or other Use that may have a playground as an ancillary element, and any Site with another existing Adult Mini-Theatre.

84. Recycled Materials Drop-off Centres

A Recycled Materials Drop-off Centre shall comply with the following regulations:

Bylaw 17831 November 28, 2016

1. the maximum area of this Use on a given Site shall not exceed 650 m²;

Bylaw 17062 July 6, 2015 Bylaw 17831 November 28, 2016

- 2. the area of the Drop-off Centre shall be demarcated by a curb and temporary screening at least 1.82 m in Height. Where Recycled Materials Drop-off Centres is a Discretionary Use, the Development Officer may attach conditions relating to the design and appearance of this screening;
- 3. the Drop-off Centre shall be suitable for vehicular access and egress;
- 4. Landscaping shall be placed along the sides of the Drop-off Centre that are visible from any adjacent roadway, not including a Lane, or are visible from adjacent lands Sites zoned residential. The Landscaping shall consist of coniferous trees and shrubs, or a mix of coniferous and deciduous trees and shrubs, of a Height and density sufficient to substantially screen the development from view from an adjacent roadway, not including a Lane, or adjacent Sites zoned residential. Such Landscaping may be placed in temporary, movable planters or containers;
- 5. any on-site lighting provided specifically for a Drop-off Centre development shall comply with the provisions of Section 51 of this Bylaw; and
- 6. any signage placed on or within a Drop-off Centre shall comply with both the applicable Sign regulations contained in Section 59 of this Bylaw, and the applicable Sign Schedule for the Land Use Zone governing the Site on which the Drop-off Centre is located.

Bylaw 17836 December 12, 2016

85. Major Alcohol Sales and Minor Alcohol Sales

- 1. Any Major Alcohol Sales or Minor Alcohol Sales shall not be located less than 500 m from any other Major Alcohol Sales or Minor Alcohol Sales.
- 2. Notwithstanding subsection 85(1), a Major Alcohol Sales or Minor Alcohol Sales may be located less than 500 m from any other Major Alcohol Sales or Minor Alcohol Sales if all the following regulations are met:
 - a. the Major Alcohol Sales or Minor Alcohol Sales are located on separate Sites;

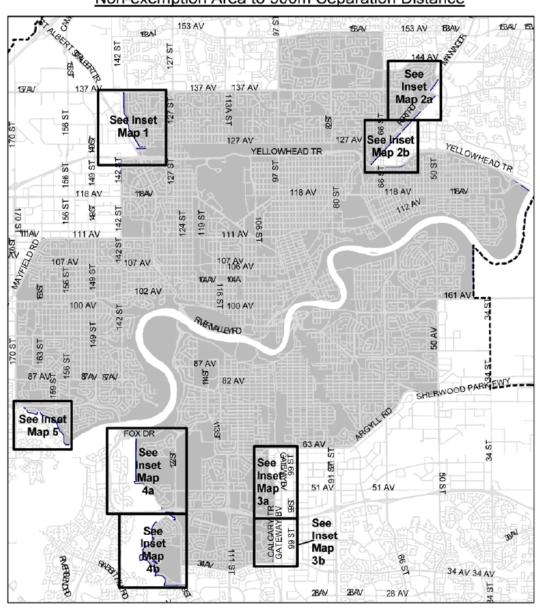
- b. the Major Alcohol Sales or Minor Alcohol Sales are located outside the boundary shown in Appendix 1 to Section 85; and
- c. at least one of the Major Alcohol Sales or Minor Alcohol Sales is located on a Site greater than 2.5 ha in size that is zoned CSCa, UVCa, GVC, TC-C, DC1, DC2, CSC, CB1, CB2, CHY, CO or CB3.
- 3. For the purposes of Section 85, the 500 m separation distance shall be measured from the closest point of the Major Alcohol Sales or Minor Alcohol Sales Use to the closest point of any other approved Major Alcohol Sales or Minor Alcohol Sales Use. 4. Any Site containing a Major Alcohol Sales or Minor Alcohol Sales shall not be located less than 100 m from any Site being used for community or recreation activities, public or private education, or public lands at the time of the application for the Development Permit for the Major Alcohol Sales or Minor Alcohol Sales or DC2, are exempt from this restriction. For the purposes of this subsection only:

the 100 m separation distance shall be measured from the closest point of the subject Site boundary to the closest point of another Site boundary, and shall not be measured from Zone boundaries or from the edges of structures;

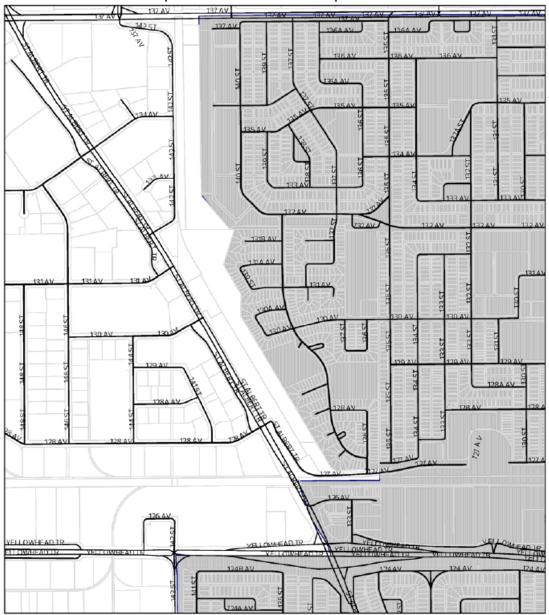
- b the term "community or recreation activities" is limited to Community Recreation Services, as defined in subsection 7.8(1) of this Bylaw, which includes community league buildings and facilities, and children's playgrounds and play areas. This term does not include arenas or other public assembly Uses, Child Care Services, Public Libraries and Cultural Exhibits, or Religious Assembly;
- c. the term "public or private education facilities" is limited to elementary through to high schools inclusive only, and does not include dance schools, driving schools or other Commercial Schools; and
- d. the term "public lands" is limited to Sites zoned AP, and active recreation areas in the North Saskatchewan River Valley and Ravine System, as shown in Appendix I of Section 811 of this Bylaw, that are zoned A; it does not include passive areas in the North Saskatchewan River Valley and Ravine System, as shown in Appendix I of Section 811 of this Bylaw and other areas zoned A.
- 5. Notwithstanding Section 11 of this Bylaw, a Development Officer shall not grant a variance to subsection 85(4).
- 6. Notwithstanding Section 11 of this Bylaw, a Development Officer shall only grant a variance to subsection 85(1) or subsection 85(2) as outlined in subsections 85(7), 85(8) and 85(9).
- 7. When the Development Officer receives an application for a Development Permit that is for the purpose of accommodating the temporary relocation of an approved Major Alcohol Sales or Minor Alcohol Sales within 500 m of its original location, a variance to subsection 85(1) or subsection 85(2) may be granted where:

- a. the application for the Development Permit is for a Temporary Development, in order to limit the introduction of an additional Major Alcohol Sales or Minor Alcohol Sales within 500 m of the original approved Development Permit;
- b. the temporary location for any Major Alcohol Sales or Minor Alcohol Sales is not within 500 m of any legally conforming Major Alcohol Sales or Minor Alcohol Sales;
- c. the application for a Development Permit will not result in a total Floor Area for a Major Alcohol Sales or Minor Alcohol Sales that is 10.0% greater than the Floor Area of the existing approved Major Alcohol Sales or Minor Alcohol Sales, to a maximum increase of 50 m²; and
- d. the application for a Development Permit will not result in a change of Use from Minor Alcohol Sales to Major Alcohol Sales.
- 8. When a Development Officer receives an application for a Development Permit that is for the purpose of accommodating the reversion of an existing approved Major Alcohol Sales or Minor Alcohol Sales back to its original location on a Site, a variance of subsection 85(1) or subsection 85(2) may only be granted where the application for the reversion is submitted to the Development Officer within 5 years of the date of vacating the original location and the application will not result in a total Floor Area that is greater than the original approved Major Alcohol Sales or Minor Alcohol Sales."; and
- 9. The issuance of a Development Permit which contains a variance pursuant to subsection 85(7) shall be issued as a Temporary Development for a duration of up to 5 years or less, to be determined by the Development Officer.
- 10. The Development Officer may require lighting, signage or screening measures that ensure the proposed development is compatible with adjacent or nearby Residential Uses or Commercial Uses.
- 11. The Development Officer may require that a Traffic Impact Study be conducted for Major Alcohol Sales prior to the issuance of a Development Permit, if it appears that traffic volumes or vehicular turnover may create a significant negative impact on surrounding development. The Traffic Impact Study shall be prepared to the satisfaction of the Development Officer, in consultation with Transportation Services.
- 12. The Development Officer shall consider Crime Prevention Through Environmental Design criteria by ensuring:
 - a. the exterior of all stores have ample transparency from the street to allow natural surveillance;
 - exterior lighting should be in accordance with the minimum safety standards prescribed by the Illuminating Engineers Society of North America;
 - c. Landscaping be low-growing shrubs or deciduous trees with a high canopy at maturity and that all foliage be kept trimmed back to prevent loss of natural surveillance;
 - d. no customer parking is located behind a building and that all Parking Areas in front of the building be well-lit; and

e. customer access to the store is limited to a store front that is visible from the street, other than a Lane, shopping centre parking lot or a mall access that allows visibility from the interior.



Appendix 1: Major Alcohol Sales and Minor Alcohol Sales Non-exemption Area to 500m Separation Distance



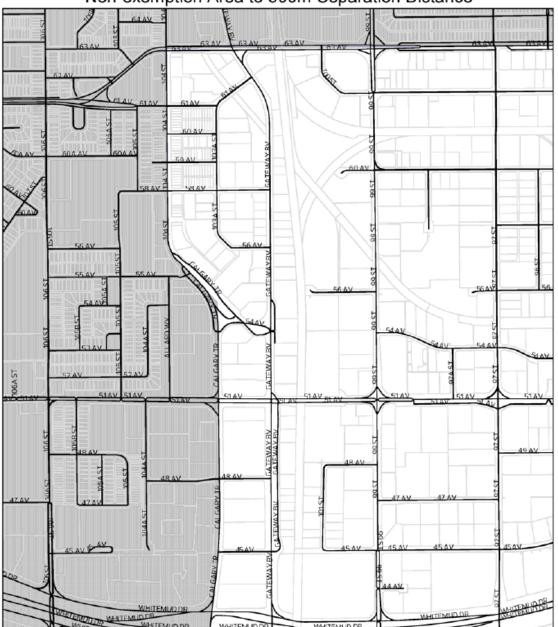
Inset Map 1: Major Alcohol Sales and Minor Alcohol Sales Non-exemption Area to 500m Separation Distance



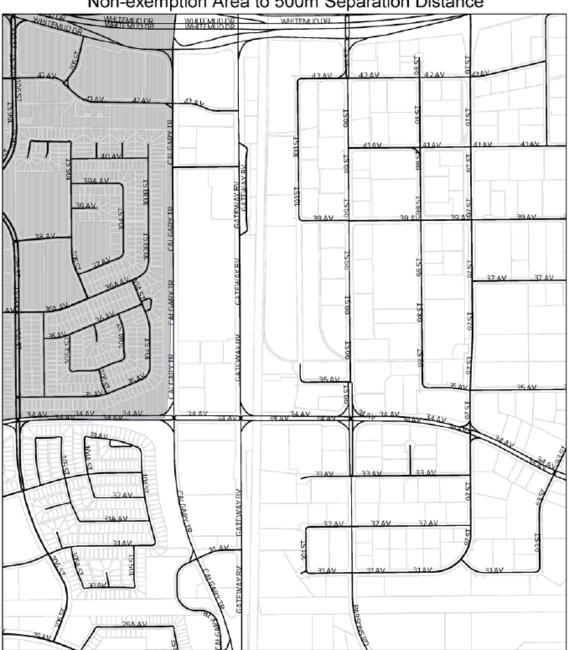
Inset Map 2a: Major Alcohol Sales and Minor Alcohol Sales Non-exemption Area to 500m Separation Distance



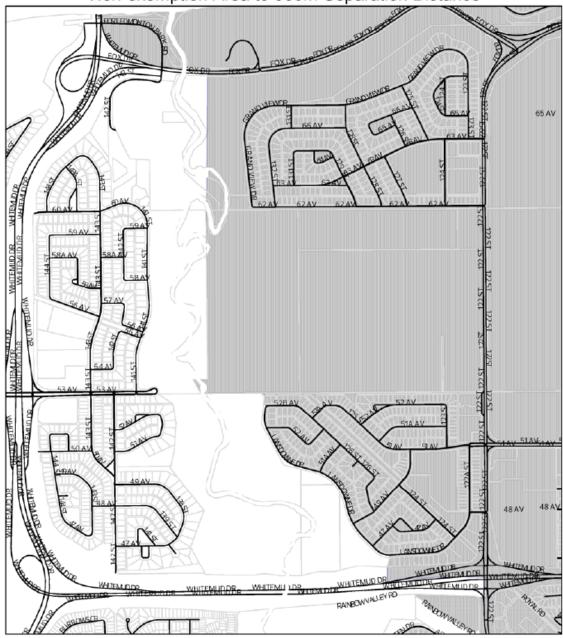
Inset Map 2b: Major Alcohol Sales and Minor Alcohol Sales Non-exemption Area to 500m Separation Distance



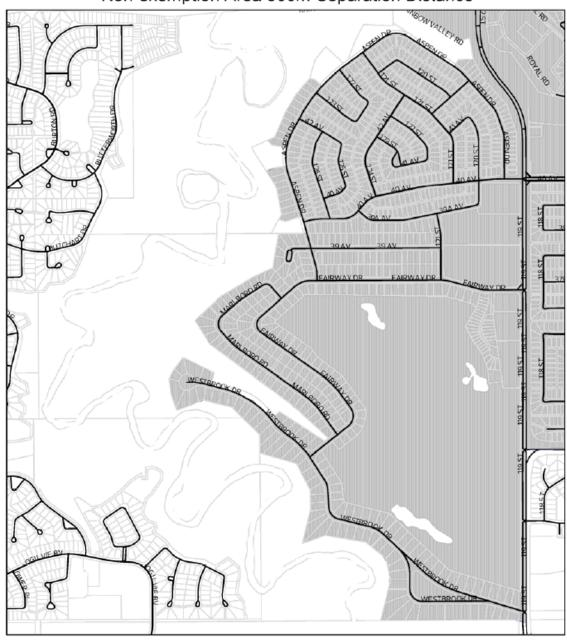
Inset Map 3a: Major Alcohol Sales and Minor Alcohol Sales Non-exemption Area to 500m Separation Distance



Inset Map 3b: Major Alcohol Sales and Minor Alcohol Sales Non-exemption Area to 500m Separation Distance



Inset Map 4a: Major Alcohol Sales and Minor Alcohol Sales Non-exemption Area to 500m Separation Distance



Inset Map 4b: Major Alcohol Sales and Minor Alcohol Sales Non-exemption Area 500m Separation Distance



Inset Map 5: Major Alcohol Sales and Minor Alcohol Sales Non-exemption Area to 500m Separation Distance

86. Secondary Suites

Bylaw 12691 February 4, 2002 Bylaw 14750 December 12, 2007 Bylaw 15036 February 2, 2009 A Secondary Suite shall comply with the following regulations:

- 1. the minimum Site area for a Single Detached Dwelling containing a Secondary Suite is 360 m² except in the case of the RR Zone, where it shall be the same as the minimum Site area for the Zone.
- 2. the maximum Floor Area of the Secondary Suite shall be as follows:
 - a. in the case of a Secondary Suite located completely below the first storey of a Single Detached Dwelling (other than stairways or a common landing), the Floor Area (excluding the area covered by stairways) shall not exceed the Floor Area of the first storey of the associated principal Dwelling.

Bylaw 16733 July 6, 2015

- b. in the case of a Secondary Suite developed completely or partially above grade, the Floor Area (excluding the area covered by stairways) shall not exceed 40% of the total Floor Area above grade of the building containing the associated principal Dwelling, nor 70 m2, whichever is the lesser.
- 3. the minimum Floor Area for a Secondary Suite shall be not less than 30 m^2 .
- 4. a Secondary Suite shall be developed in such a manner that the exterior of the principal building containing the Secondary Suite shall appear as a single Dwelling.
- 5. only one of a Secondary Suite, a Garage Suite or Garden Suite may be developed in conjunction with a principal Dwelling.

Bylaw 17643 May 25, 2016 Bylaw 17831 November 28, 2016

6. a Secondary Suite shall not be developed within the same principal Dwelling containing a Group Home or Limited Group Home, Child Care Services or a Major Home Based Business, unless the Secondary Suite is an integral part of a Bed and Breakfast Operation in the case of a Major Home Based Business;

Bylaw 16126 June 18, 2012

- 7. notwithstanding the definition of Household within this Bylaw, the number of unrelated persons occupying a Secondary Suite shall not exceed three.
- 8. the Secondary Suite shall not be subject to separation from the principal Dwelling through a condominium conversion or subdivision.
- 9. Secondary Suites shall not be included in the calculation of densities in this Bylaw.
- 10. notwithstanding Secondary Suites being listed as Permitted or Discretionary

Uses within any Zone, they shall be subject to the regulations of the Edmonton-Strathcona County Joint Planning Study Area Secondary, Garage and Garden Suites Overlay in Section 822 of this Bylaw.

87. Garage and Garden Suites

Bylaw 14750 December 12, 2007 Bylaw 15036 February 2, 2009

Garage and Garden Suites shall be developed in accordance with the following regulations:

Bylaw 17116 April 13, 2015

- 1. the minimum Site Area shall be as follows:
 - a. Garage Suite (above Grade): the minimum Site area shall be 400.0 m², except in the RR Zone, where it shall be 1.0 ha, the GLD and GLG Zones, where it shall be 370 m², and the TSLR Zone, where it shall be 412 m²; and
 - b. Garden Suite and Garage Suite (at Grade): the minimum Site area shall be 400.0 m² except in the RR Zone, where it shall be 1.0 ha.
- 2. the maximum Height shall be as follows:

Bylaw 17116 April 13, 2015

- a. Garage containing a Garage Suite (above Grade):
 - i. 6.5 m or up to 1.5 m greater than the Height of the principal Dwelling as constructed at the time of the Development Permit Application, whichever is the lesser, where the building containing the Garage Suite has a roof slope of 4/12 (18.4°) or greater.
 - ii. 5.5 m or up to 1.5 m greater than the Height of the principal Dwelling as constructed at the time of the Development Permit Application, whichever is the lesser, where the building containing the Garage Suite has a roof slope of less than 4/12 (18.4°).

Bylaw 17062 July 6, 2015

iii. notwithstanding (i) and (ii) above, in the case of the TSDR, TSLR and the GLG zones, the maximum Height shall be 7.5m.

Bylaw 17062 July 6, 2015

- b. Garden Suite and Garage Suite (at Grade): the maximum Height shall be 4.3 m.
- 3. the maximum Floor Area shall be:
 - a. 60 m2 for a Garage Suite (above Grade).
 - b. 50 m^2 for a Garden Suite and for a Garage Suite (at Grade).

Bylaw 16271 March 18, 2013

- c. notwithstanding (a) and (b) above, the maximum Floor Area may be increased by up to 7.5 m², only where this additional Floor Area comprises the area of a Platform Structure associated with the Garage Suite or Garden Suite.
- 4. the minimum Floor Area of a Garage Suite or Garden Suite shall be 30 m².

Bylaw 17116 April 13, 2015

5. the minimum Site Width for a Garage Suite or Garden Suite shall be the same as the minimum Site Width for the Zone.

Bylaw 15735 June 20, 2011 Bylaw 17422 November 16, 2015 Effective Date: December 1, 2015

- 6. the minimum Side Setback shall be:
 - a. for that portion of a detached Garage that contains a Garage Suite, the same as that for the principal Dwelling; and.
 - b. for a Garden Suite, the same as that for the principal Dwelling.
- 7. the minimum distance between a detached Garage containing a Garage Suite, and a Garden Suite and the principal Dwelling on the same Site, shall be 4 m.

Bylaw 16271 March 18, 2013

- 8. windows contained within the Garage Suite portion of the detached Garage or the Garden Suite shall be placed and sized such that they minimize overlook into Yards and windows of abutting properties through one or more of the following:
 - a. off-setting window placement to limit direct views of abutting rear or side yard amenity areas, or direct view into a Garage Suite or Garden Suite window on an abutting Site;
 - b. strategic placement of windows in conjunction with landscaping or the placement of other accessory buildings; and
 - c. placing larger windows such as living room windows, to face a lane, a flanking street, or the larger of any Side Yard abutting another property.

Bylaw 17556 March 14, 2016 Bylaw 17727 August 22, 2016

- 9. Rooftop Terraces shall not be allowed on Garage Suites or Garden Suites.
- 10. Platform Structures, including balconies, shall be allowed as part of a Garage Suite developed above a detached Garage only where the balcony faces the lane or a flanking roadway.

11. only one of a Secondary Suite, Garage Suite or Garden Suite may be developed in conjunction with a principal Dwelling.

Bylaw 16126 June 18, 2012

- 12. notwithstanding the definition of Household within this Bylaw, the number of unrelated persons occupying a Secondary Suite shall not exceed three.
- 13. a Garage Suite or Garden Suite shall not be allowed within the same Site containing a Group Home or Limited Group Home, or a Major Home Based Business and an associated principal Dwelling, unless the Garage Suite or Garden Suite is an integral part of a Bed and Breakfast Operation in the case of a Major Home Based Business.
- 14. where Garage Suites or Garden Suites are Discretionary within the applicable Zone, the Development Officer may exercise discretion in considering a Garage Suite having regard to:

Bylaw 17277 July 6, 2015

- a. compatibility of the Use with the siting, geodetic elevation, Height, roof slopes and building types and materials characteristic of surrounding low density ground-oriented housing and development;
- b. the effect on the privacy of adjacent properties;
- c. the policies and guidelines for Garage Suites and Garden Suites contained in a Statutory Plan for the area.
- 15. a Garage Suite or Garden Suite shall not be subject to separation from the principal Dwelling through a condominium conversion or subdivision.
- 16. Garage Suites and Garden Suites shall not be included in the calculation of densities in this Bylaw.
- 17. notwithstanding Garage Suites and Garden Suites being listed as Permitted or Discretionary Uses within any Zone, they shall be subject to the regulations of the Edmonton- Strathcona County Joint Planning Study Area Secondary and Garage Suites Overlay in Section 822 of this Bylaw.

88. Uses With Special Siting, Access and Traffic Impact Requirements

Bylaw 16032 March 12, 2012 Bylaw 17831 November 28, 2016

- 1. The siting, vehicular access and traffic movements generated by the development of the following Uses may be reviewed by Transportation Services, to ensure that the traffic impacts generated by these developments are acceptable and do not prejudice safety and traffic movements on adjacent public roadways:
 - a. Child Care Services, where a passenger drop-off area is to be provided;
 - b. General Retail Uses with more than 2 500 m² of Floor Area;
 - c. Hotels;

- d. Major Amusement Establishments;
- e. Bars and Neighbourhood Pubs;
- f. Nightclubs;
- g. Professional, Financial and Office Support Services;
- h. Spectator Entertainment Establishments; and
- i. Warehouse Sales.

Bylaw 16032 March 12, 2012 Bylaw 17831 November 28, 2016

2. The Development Officer, based upon the advice of Transportation Services, may as a condition of approval, limit the gross Floor Area and seating capacity for any of the Uses listed in this section, in order to minimize the adverse traffic impact of the development.

89. Food and Beverage, Hotel and Entertainment Uses

- 1. Any application for a Development Permit for a Hotel, an Indoor Participant Recreation Service, a Neighbourhood Pub and Bar, a Nightclub, a Motel, a Private Club, a Spectator Entertainment Establishment, or any combination thereof, where parking is required pursuant to subsection 54.2 Schedule 1 of this Bylaw for combined seating and/or occupancy by 500 patrons or more, and where the full provision of such parking is not provided for in the application, shall include a comprehensive Parking Demand Study. This Study shall contain, but not be limited to, the following:
 - a. design of the proposed development;

Bylaw 17831 November 28, 2016

- b. the parking requirements of all Uses within the development in accordance with the standards identified in Schedule 1 to Section 54 of this Bylaw;
- c. the amount and location of parking available on the Site and available on nearby Sites; and
- d. the means by which sufficient parking and circulation are to be provided for the proposed development, if not fully available on site.

Bylaw 16032 March 12, 2012

2. The Development Officer shall review such a Parking Demand Study, in consultation with Transportation Services, in order to determine the appropriate number and location of parking spaces for the development. This number may be higher or lower than the standard identified for parking in Section 54.2, Schedule 1 of this Bylaw, at the discretion of the Development Officer, based on the individual circumstances of the application, such as excessive demand for parking during certain hours, the staggered hours of operation of some Uses on the Site, which may allow complementary use of parking stalls, or the availability of guaranteed off site parking.

90. Outdoor Seating Associated With Specialty Food Services, Restaurants, Bars and Neighbourhood Pubs, and Nightclubs

- 1. If any Specialty Food Service, Restaurant, Bar and Neighbourhood Pub or Nightclub abuts or is across a Lane from a Site zoned residential or a Site with a residential development, the Development Officer shall draw a line parallel to the boundary or Lane separating each such residential development or Zone and bisecting the Site containing the Specialty Food Service, Restaurant, Bar and Neighbourhood Pub or Nightclub Uses and shall not allow any outdoor seating on the side of any such line that is closest to the Residential Zone or development.
- 2. Outdoor speakers or amplification systems shall not be allowed on a Site that abuts or is across the Lane from a Site zoned residential.

91. Flea Markets

A Flea Market shall comply with the following regulations:

- 1. no Flea Market shall be developed within 50.0 m of a Residential Zone. This distance shall be measured from the closest portion of the Site containing the Flea Market to the closest portion of a Residential Zone;
- 2. parking shall be provided in accordance with the provisions of Section 54.2, Schedule 1, subject to the following additional regulations:
 - a. no more than 33% of the minimum required on-site parking, as specified in Schedule 1 shall be allowed on nearby properties as prescribed in subsection 54.2(2)(b) of this Bylaw. Parking for Flea Markets provided in excess of the minimum requirement is not subject to this provision;
 - b. for Flea Markets located on Sites where on-site parking is shared with other businesses having space in the same building or complex, the calculation for required parking shall not include parking spaces required for these other businesses, subject to clause (c) below; and
 - c. the Development Officer may allow use of off-site or other on-site parking spaces used by other businesses to fulfil up to 33% of the minimum parking requirement for the Flea Market, if these other businesses have hours of operation that have no overlap with the hours of operation of the Flea Market, and if the applicant can produce a written agreement with the owners/lessees of such other businesses that guarantees the complementary use of these spaces to the satisfaction of the Development Officer; and

Bylaw 16032 March 12, 2012

3. Sites containing Flea Market development should have direct vehicular access to arterial roadways, unless the Site is located within an industrial park. The Development Officer shall consult with Transportation Services to determine if vehicular access to a Flea Market Site is satisfactory.

Bylaw 15038 April 15, 2009 Bylaw 16224 September 10, 2012

92. Live Work Units

Live Work Units shall comply with the following regulations:

- 1. The Dwelling and work components of the Live Work Unit shall not be legally separated through a subdivision or condominium conversion.
- 2. There shall be internal access between the Dwelling and the work components of the Live Work Unit.
- 3. The Dwelling associated with a Live Work Unit shall not contain a Minor Home Based Business or a Major Home Based Business.
- 4. For Live Work Units located at Grade, the Live Work Unit shall contribute to the pedestrian-oriented character of the street or immediate area.
- 5. Neither the Dwelling nor the work component of the Live Work Unit shall be less than 25% of the total floor space of the Live Work Unit.
- 6. Parking shall be provided based upon the activities to be conducted within the Live Work Unit, to the satisfaction of the Development Officer and in consultation with Transportation Services.
- 7. The work component of a Live Work Unit shall be limited to:
 - i. Personal Service Shops,
 - ii. Professional, Financial and Office Support Services,
 - iii. Creation and Production Establishments; and
 - iv. Health Services.

Bylaw 15998 August 27, 2012

93. Inclusive Design

- 1. A Dwelling or Sleeping Unit shall be considered to have Inclusive Design when it is constructed to meet or exceed the following minimum requirements:
 - a. one no-step entry, either at the front, side, or rear of the Dwelling or Sleeping Unit, or through an attached Garage;
 - b. flush or minimal thresholds within the Dwelling or Sleeping Unit;
 - c. all areas of the Dwelling or Sleeping Unit have a minimum turning diameter of 1.5 m, including the kitchen and bathroom;
 - d. all hallways have a minimum width of 1.1 m;
 - e. all doorways into and within the Dwelling or Sleeping Unit have a minimum clearance width of 0.9 m;
 - f. the following is included on the main floor of the Dwelling or Sleeping Unit, including within Dwellings that contain more than one Storey and/or a Basement:
 - i. a bathroom that includes:
 - 1. a sink, toilet, and accessible tub or shower, and
 - 2. reinforced walls for the purpose of installing grab bars at the toilet, and at the tub or shower;
 - ii. laundry facilities, if laundry facilities are contained within the Dwelling or Sleeping Unit; and

- iii. a minimum of one bedroom, unless the Dwelling or Sleeping Unit is designed as a Bachelor Suite or Bed Sitting Room
- g. if the Dwelling contains more than one Storey and/or a Basement, the ability to accommodate the installation of a lift or elevator, such that:
 - i. any stairway providing access between floors is constructed in a straight line, with a minimum width of 1.0 m, and with 3.0 m clearance at the bottom landing; or
 - ii. closets on each floor contain a minimum area of 1.3 m x 1.5 m, are vertically aligned, and are constructed to be able to function as a residential elevator shaft.

Bylaw 15998 August 27, 2012

94. Supportive Community Provisions

The purpose of the Supportive Community Provisions is to facilitate the provision of housing in which care is provided to residents in a permanent, residential setting.

Bylaw 15953 November 13, 2012 Bylaw 17831 November 28, 2016

- 1. The portion of a Development Permit application for Apartment Housing or Lodging Houses that achieves all of the criteria listed in subsection 94(1)(a) Supportive Community Criteria, shall be considered a supportive community and the regulations of subsection 94(1)(b) shall apply.
 - a. Supportive Community Criteria:
 - i. indoor common Amenity Area, separate from entryways, corridors and utility areas, comprises a minimum of 10% of the Floor Area of the development, and has the capacity to seat all residents. Such space shall contain one or more common dining areas;
 - the Landscape Plan identifies activity features designed to enhance the wellness of the residents, such as walking paths or raised beds for gardening;
 - iii. internal common space is designed to facilitate safety, circulation and resident interaction by;
 - 1. containing a minimum corridor clearance width of 1.65 m
 - 2. containing a minimum stairway clearance width of 1.65 m,
 - 3. minimizing the impact of corridor length by including, at regular intervals, areas which could accommodate seating, and
 - 4. allowing visual surveillance of the principal entry area;
 - iv. all Dwellings and Sleeping Units shall have Inclusive Design, in accordance with Section 93 of this Bylaw ;
 - v. the development has undergone and addresses the recommendations of a Crime Prevention Through Environmental Design (CPTED) review in accordance with Section 58 of this Bylaw, General Performance Standards for a Safe Physical Environment;

- vi. the proposed development has been assessed by the Province of Alberta and is eligible to be licensed as a supportive living accommodation, pursuant to provincial legislation ;
- vii. the proposed development addresses requirements for pedestrian amenities on-Site and in the surrounding area, such as sidewalks and pedestrian crossings, in accordance with the recommendations of Transportation Services; and
- viii.the dimensions for parking spaces are shown to be in accordance with subsection 54.2(4)(a)(ii) of this Bylaw.
- b. Supportive Community Regulations:

Bylaw 15953 November 13, 2012

- i. parking for Apartment Housing and Lodging Houses that meet the criteria of Section 94(1)(a) above shall be provided in accordance with Section 54.2 Schedule 1 of this Bylaw; and
- ii. density shall be calculated in accordance with the Zone in which the development is located, except that the maximum density may be increased by 25%. If a Dwelling or Sleeping Unit is designed to convert into a smaller unit, the density and parking shall be calculated based upon the highest number of potential Dwellings or Sleeping Units.

Bylaw 16224 September 10, 2012

95. General Industrial Uses

General Industrial Uses shall comply with the following regulations:

- Any indoor display, office, technical or administrative support areas or any retail sale operations shall be Accessory to the General Industrial Use. The Floor Area devoted to such Accessory activities shall not exceed 33 percent of the total Floor Area of the building(s) devoted to the General Industrial Use, except that this restriction shall not apply where a significant portion of the industrial activity naturally and normally takes place out of doors.
- 2. The Development Officer may approve a facility that is intended to provide temporary sleeping accommodation for employees as an Accessory Use to a General Industrial Use. The proposed Accessory Use shall not be larger than necessary to support industrial activities on the Site, and the design and layout of the accommodation shall not be suitable for use as permanent residence. The following regulations shall apply:
 - Applicant shall, in all cases, conduct a Phase 1 Environmental Site Assessment (ESA) in accordance with the Canadian Standards Association Guide Z-768-94, as amended from time to time and submit those results as part of the application;
 - ii. if the Phase 1 ESA indicates potential contamination, further consideration of the application shall be suspended and the applicant shall conduct a Phase 2 ESA and the Development Officer shall share the results of the Phase 2 ESA with Alberta Environment and Sustainable Resource Development (or its successor) and Alberta Health Services (or its successor);

- iii. taking into account the advice of Alberta Environment and Sustainable Resource Development and Alberta Health Services and all other relevant factors, the Development Officer shall determine whether a Phase 3 ESA is required; and
- iv. the Development Officer shall not issue a Development Permit for this Accessory Use until the Applicant has demonstrated that the required Phase 3 ESA has been completed.

Bylaw 15953 November 13, 2012

96. Fraternity and Sorority Housing, Limited Group Homes, Group Homes, and Lodging Houses Thresholds

1. Special Residential Facilities

For the purpose of this section, Fraternity and Sorority Housing, Group Homes, Limited Group Homes, and Lodging Houses shall be collectively referred to as Special Residential Facilities. Group Homes developed in combination with Apartment Housing either in one building or on one Site, and which meet the criteria of Section 94, Supportive Community Provisions, shall be exempt from the requirements of subsection 96(3)(b) and (c) of this Bylaw.

2. Threshold Purpose

The purpose of the Fraternity and Sorority Housing, Limited Group Homes, Group Homes, and Lodging Houses Thresholds is to:

- a. ensure that the capacity of any neighbourhood to accommodate Special Residential Facilities is not exceeded;
- b. ensure that Special Residential Facilities are available in all neighbourhoods; and
- c. protect existing Special Residential Facilities from concentration that could impair their proper functioning.

3. General Regulations

Special Residential Facilities shall comply with all thresholds contained in this Section in addition to any other regulations in this Bylaw including any relevant Special Land Use Provisions that apply. In all cases, the most restrictive threshold shall apply.

- a. When determining the threshold for the number of Special Residential Facilities per neighbourhood, a maximum of 3 facilities per 1000 persons shall be allowed in any neighbourhood.
- b. When determining the threshold for the number of Special Residential Facilities by Use Class per block,
 - i. a maximum of 2 Special Residential Facilities shall be allowed on a single block in a residential Zone;

- ii. a maximum block length of 150 m measured from the nearest intersection shall be used to determine this threshold.
- c. When determining the threshold for the number of residents of Special Residential Facilities per opposing block face;
 - accommodation for a maximum of 12 residents shall be allowed on an opposing block face in Special Residential Facilities in any residential Zone where either Group Homes or Lodging Houses are a Discretionary Use;
 - accommodation for a maximum of 30 residents shall be allowed on an opposing block face in Special Residential Facilities in any residential Zone where either Group Homes or Lodging Houses are a Permitted Use; and
 - iii. a maximum block face length of 150 m measured from the nearest intersection shall be used to determine this threshold.

4. Density

For the purposes of calculating Density for a Group Home or Lodging House each Sleeping Unit shall be considered a Dwelling when a development contains seven or more Sleeping Units

5. Register

For the purpose of applying these regulations the Development Officer shall maintain a register of all approved Special Residential Facilities. The register shall include the address of the facility, maximum occupancy of the facility, and any other necessary information.

Bylaw 16370 March 18, 2013

97. Body Rub Centres

A Personal Service Shop that is operating as a Body Rub Centre shall comply with the following regulations:

Bylaw 17831 November 28, 2016

> 1. At the time a Development Permit application is made for a Body Rub Centre, the proposed location of the Body Rub Centre shall not be closer than 100.0 metres from any Site having a valid Development Permit for Public Education Services, Private Education Services, Public Park sites, Child Care Services, Temporary Shelter Services, and/or Extended Medical Treatment Services.

For the purpose of this subsection only:

- the 100.0 metre separation distance shall be measured from the closest point of the Body Rub Centre Site boundary to the closest point of another Site boundary, and shall not be measured from Zone boundaries or from the edges of structures;
- b. Public Education Services and Private Education Services are limited to

Edmonton Zoning Bylaw 12800

primary and secondary schools inclusive that have a valid Development Permit; and

- c. the term "Public Park sites" is limited to park Sites zoned as AP Zone, and areas in the river valley that are zoned as the A Zone.
- 2. on a Site having a valid Development Permit for Residential Uses, Residential Related Uses, or Bars and Neighbourhood Pubs at the time of the application for the Development Permit.
- 3. The Development Officer shall consider Crime Prevention Through Environmental Design Criteria (CPTED) when reviewing applications for Personal Service Shop Use Class operating as a Body Rub Centre.
 - a. The Development Officer shall determine whether a CPTED Audit of the business premises is required, and may confer with the Edmonton Police Service for their recommendation;
 - b. If the Development Officer deems that a CPTED Audit is necessary, the Development Officer may include recommendations of the CPTED Audit that, in the Development Officer's opinion, have implications for land use impacts including, but not limited to, exterior illumination, landscaping, screening, signs, and access, as condition(s) of the Development Permit;
 - c. Where a Body Rub Centre is proposed to be located on the First Storey, all glazed surfaces within the Façade shall be transparent, nonreflective and maintain unobstructed visibility into and out of the Public Space of the business establishment.

Bylaw 17831

November 28, 2016

- 4. Signs placed on or within a Personal Service Shop Use operating as a Body Rub Centre shall comply with the applicable Sign Regulations contained in Section 59 of this Bylaw and the applicable Sign Schedule for the Land Use Zone governing the Site on which the Body Rub Centre is located, except that Fascia Signs shall not:
 - a. obstruct clear glazing required in subsection 97(3)(c) of this Bylaw; and
 - b. obstruct clear glazing as required by the Land Use Zone governing the Site on which the Body Rub Centre is located.

Bylaw 17403 October 19, 2015 Effective Date: February 1, 2015 Bylaw 17901 March 6, 2017

98. Urban Agriculture

- 1. In addition to the requirements of Section 13, a Development Permit Application for Urban Outdoor Farms, Urban Gardens, and Urban Indoor Farms shall include a Site plan that shows the location of any growing plots, composting, Fencing, screening, Hen Enclosures, on-Site sales area, Lot grading alterations, outdoor storage and irrigation equipment.
- 2. Hen Enclosures shall comply with Section 50 of this Bylaw.

- 3. Notwithstanding Section 50.3, Hen Enclosures shall not be located less than 18.0 m from the Front Lot Line.
- 4. For Urban Outdoor Farms, Urban Gardens, and Urban Indoor Farms:
 - a. the development shall not generate pedestrian or vehicular traffic, or parking, in excess of that which is characteristic of the Zone in which it is located;
 - b. the development shall not generate odour, waste, or visual impact, in excess of that which is characteristic of the Zone in which it is located;
 - c. notwithstanding the Site Coverage requirements of the underlying Zone, maximum Site Coverage for raised beds and seasonal structures used to extend the growing season such as hoophouses and coldframes shall be as follows:

Height of seasonal structure	Maximum Site Coverage of seasonal structure	Maximum total Site Coverage	
Less than 1.85 m	100%	100%	
1.85 m - 3.2 m	Total Site Coverage in the underlying Zone	Total Site Coverage in the underlying Zone	
Greater than 3.2 m	Site Coverage of principal Dwelling/ building in the underlying Zone	Total Site Coverage in the underlying Zone	

d. storage sheds, cisterns, tool sheds, compost bins, or similar structures, and seasonal structures such as hoophouses, coldframes and similar growing shelters used to extend the growing season shall comply with the following minimum Setbacks:

Height of seasonal structure	Minimum Front Setback	Minimum Side Setback	Minimum Rear Setback	
1.2 m or less	0 m	0 m	0m	
Greater than 1.2 m - 1.85 m	Principal building in underlying Zone or Overlay	0 m	0 m	
Greater than 1.85 m - 3.2 m	Principal building in underlying Zone or Overlay	0.9 m	0.6 m	
Greater than 3.2 m	Principal building in underlying Zone or Overlay			

- e. storage sheds, cisterns, tool sheds, compost bins, or similar structures, and seasonal structures such as hoophouses, coldframes, and similar growing shelters used to extend the growing season shall not exceed 3.2 m in Height in Zones where Single Detached or Semi-Detached Housing are a Permitted Use. In all other Zones, the maximum Height of the Zone or Overlay shall apply;
- f. keeping animals shall be in accordance with Animal Licensing and Control Bylaw 13145; and
- g. the Development Officer may require an applicant for a Development Permit to submit environmental and risk information in accordance with Section 14.9 of this Bylaw to determine that the Site is suitable for the full range of Uses contemplated in the Development Permit Application.
- 5. For Urban Outdoor Farms, Urban Gardens, and Urban Indoor Farms in Residential Zones:
 - a. outdoor storage shall be limited to the materials or equipment associated with the Use;
 - b. compost piles shall be located at least 1.2 m from any property line, except when a suitable barrier, such as a Retaining Wall or compost bin is in place, in which case the compost may be located on the property line.
 - c. compost bins shall have a lid;
 - d. compost piles shall be screened from view of Abutting public roadways; and
 - e. compost may only consist of plant or plant based material, and shall not utilize any mechanized processes

110 (RF1) Single Detached Residential Zone

110.1 General Purpose

Bylaw 14750 December 12, 2007 Bylaw 15036 February 2, 2009 Bylaw 16271 March 18, 2013

The purpose of this Zone is to provide for Single Detached Housing while allowing other forms of small scale housing in the form of Secondary Suites, Semi-detached Housing and Duplex Housing under certain conditions.

110.2 Permitted Uses

1. Limited Group Homes

2. Minor Home Based Business

Bylaw 14750 December 12, 2007 Bylaw 14757 March 10, 2008 Bylaw 15036 February 2, 2009

- 3. Secondary Suites
- 4. Single Detached Housing

Bylaw 17403 October 19, 2015 Effective Date: February 1, 2016

- 5. Urban Gardens
- 6. Fascia On-premises Signs

110.3 Discretionary Uses

1. Child Care Services

Bylaw 16271 March 18, 2013

2. Duplex Housing

Bylaw 14750 December 12, 2007 Bylaw 14757 March 10, 2008 Bylaw 15036 February 2, 2009 Bylaw 16271 March 18, 2013

3. Garage Suites

Bylaw 15036 February 2, 2009 Bylaw 16271 March 18, 2013 4. Garden Suites 5. **Group Homes** Bylaw 15953 November 13, 2012 6. Lodging Houses 7. Major Home Based Business 8. **Religious Assembly** Bylaw 14750 December 12, 2007 Bylaw 16488 July 2, 2013 Residential Sales Centre 9. Bylaw 16271 March 18, 2013 10. Semi-detached Housing Bylaw 17403 October 19, 2015 Effective Date: February 1, 2016

- 11. Urban Outdoor Farms
- 11. Freestanding On-premises Signs
- 12. Temporary On-premises Signs

110.4 Development Regulations for Permitted and Discretionary Uses

Bylaw 17116 April 13, 2015

- 1. Site regulations for Single Detached Housing:
 - a. the minimum Site area shall be 250.8 m^2 ;
 - b. the minimum Site Width shall be 7.6 m; and
 - c. the minimum Site depth shall be 30.0 m.
- 2. Site regulations for Duplex Housing:
 - a. the minimum Site area shall be 300 m^2 ;
 - b. the minimum Site Width shall be 10 m; and
 - c. the minimum Site depth shall be 30.0 m.
- 3. the minimum Site depth shall be 30.0 m
- 4. Site regulations for Semi-detached Housing:
 - a. the minimum Site area shall be 488.4 m^2 ;
 - b. on a non-Corner Site, the minimum Site Width shall be 14.8 m, except that if the Dwellings are arranged along the depth of the Site rather than the width, the minimum Site Width may be 12.0 m;
 - c. on a Corner Site, the minimum Site Width shall be 14.8 m; and

- d. the minimum Site depth shall be 30.0 m.
- 5. Semi-detached Housing and Duplex Housing shall only be located:
 - a. on Corner Sites;
 - b. on Sites abutting an arterial or service road;
 - c. where both Side Lot Lines abut existing Duplex or Semi-detached Housing; or
 - d. where a minimum of one Side Lot Line:
 - i. abuts a Site where Row Housing, Apartment Housing, or a commercial Use is a Permitted Use, or
 - ii. is not separated from a Site where Row Housing, Apartment Housing or a commercial Use is a Permitted Use by a public roadway, including a Lane, more than 10.0 m wide.

Bylaw 17116 April 13, 2015

6.

Garage Suites and Garden Suites shall comply with Section 87 of this Bylaw.

Bylaw 16733

July 6, 2015 **7**.

The maximum Height shall not exceed 10.0 m in accordance with Section 52.

Bylaw 17116 April 13, 2015

Maximum Site Coverage shall be as follows:

	Principal Dwelling /building	Accessory building	Principal building with attached Garage	Total Site Coverage
a. Single Detached Housing – Site area greater than 300 m ²	28%	12%	40%	40%
b. Single Detached Housing – Site area less than 300 m ²	28%	14%	42%	42%
c. Duplex Housing	28%	12%	40%	40%
d. Semi-detached Housing – Site area 600 m ² or greater	28%	12%	40%	40%
e. Semi-detached Housing – Site area less than 600 m ²	28%	14%	42%	42%
f. All other Uses	28%	12%	40%	40%

- 9. The minimum Front Setback shall be 6.0 m.
- 10. The minimum Rear Setback shall be 7.5 m, except on a Corner Site, where a primary Dwelling with an attached Garage faces the flanking public roadway, it may be reduced to 4.5 m.
- 11. Side Setbacks shall be established on the following basis:
 - a. Side Setbacks shall total at least 20% of the Site Width, with a minimum Side Setback of 1.2 m on each side;

- b. where there is no Lane abutting the Site, one Side Setback shall be at least 3.0 m for vehicular access, unless there is an attached Garage or a Garage that is an integral part of a Dwelling;
- c. on a Corner Site where the building faces the Front Lot Line or the Side Lot Line, the minimum Side Setback abutting the flanking Side Lot Line shall be 20% of the Site Width, to a maximum of 4.5 m;
- d. on a Corner Site where the building faces the flanking Side Lot Line and the Dwelling does not have an attached Garage also facing the flanking Side Lot Line, the minimum Side Setback may be reduced to 3.0 m, in order to increase the Private Outdoor Amenity Area in the interior Side Yard; and
- e. On Corner Sites, Side Setbacks for Semi-detached Housing with a Site Area less than 600 m² shall be a minimum of 1.2 m for the interior Side Setback, and a minimum of 2.5 m for the flanking Side Setback. However, if an attached Garage faces the flanking Side Lot Line, the Side Setback from the flanking Side Lot Line to the Garage shall be a minimum of 4.5 m.
- 11. Separation Space shall be provided between two or more Dwellings or portions thereof on the same Site in accordance with Section 48 of this Bylaw, except that it shall not be required between a Garage Suite or a Garden Suite and the associated principal Dwelling on the same Site.
- 12. Private Outdoor Amenity Area shall be provided on Site in accordance with Section 47 of this Bylaw.
- 13. Each Dwelling within Semi-detached Housing shall be individually defined through a combination of architectural features that may include variations in the rooflines, projection or recession of the façade, porches or entrance features, building materials, or other treatments.
- 14. On Corner Sites the façades of a principal building abutting the Front Lot Line and the flanking Side Lot Line shall use consistent building materials and architectural features, and shall include features such as windows, doors, or porches.
- 15. Each Dwelling that has direct access to Grade shall have an entrance door or entrance feature facing a public roadway, other than a Lane. On Corner Sites, the entrance door or entrance feature may face either the Front Lot Line or the flanking Side Lot Line.
- 16. A maximum of one building containing Single Detached Housing, Semidetached Housing, or Duplex Housing per Site shall be allowed.
- 17. Secondary Suites shall comply with Section 86 of this Bylaw.
- 18. Signs shall comply with the regulations of Schedule 59A of this Bylaw.

Bylaw 17403 October 19, 2015 Effective Date: February 1, 2016

- 19. Urban Outdoor Farms shall comply with Section 98 of this Bylaw.
- 20. Urban Gardens shall comply with Section 98 of this Bylaw.

Bylaw 16271 March 18, 2013

110.5 Deleted

115 (RSL) Residential Small Lot Zone

115.1 General Purpose

Bylaw 14750

December 12, 2007

The purpose of this Zone is to provide for smaller lot Single Detached Housing with attached Garages in a suburban setting that provides the opportunity for the more efficient utilization of undeveloped suburban areas and includes the opportunity for Secondary Suites.

115.2 Permitted Uses

- 1. Limited Group Homes
- 2. Minor Home Based Business

Bylaw 14750 December 12, 2007

3.

- Secondary Suites
- 4. Single Detached Housing

Bylaw 17403 October 19, 2015 Effective Date: February 1, 2016

- 5. Urban Gardens
- 6. Fascia On-premises Signs

115.3 Discretionary Uses

1. Child Care Services

Bylaw 14750 December 12, 2007 Bylaw 15509 July 19, 2010

- 2. Garage Suites:
 - a. on corner lots; or
 - b. on lots fronting onto a service road; or
 - c. lots backing onto a lane adjacent to an arterial road that is separated from the lane by a landscaped boulevard; or
 - d. lots where a Side or Rear Lot Line abuts a Site in a Row Housing, Apartment, or Community Services Zone, or any Site in a Zone where Public Parks are a permitted Use, or is not separated from these Sites by a public roadway more than 10.0 m wide.

Bylaw 15036

February 2, 2009

- 3. Garden Suites:
 - a. on corner lots; or
 - b. on lots fronting onto a service road; or

- c. lots backing onto a lane adjacent to an arterial road that is separated from the lane by a landscaped boulevard; or
- d. lots where a Side or Rear Lot Line abuts a Site in a Row Housing, Apartment, or Community Services Zone, or any Site in a Zone where Public Parks are a Permitted Use, or is not separated from these Sites by a public roadway more than 10.0 m wide.
- 4. Group Homes

Bylaw 15953

November 13, 2012

- 5. Lodging Houses
- 6. Major Home Based Business
- 7. Religious Assembly
- 8. Residential Sales Centre

Bylaw 14750

December 12, 2007

9. Semi-detached Housing and Duplex Housing where the Side Lot Line abuts a lot in an Industrial, Commercial, Row Housing, or Apartment Zone, or is not separated from it by a public roadway more than 10.0 m wide

Bylaw 17403 October 19, 2015 Effective Date: February 1, 2016

- 10. Urban Outdoor Farms
- 11. Freestanding On-premises Signs
- 12. Temporary On-premises Signs

115.4 Development Regulations for Permitted and Discretionary Uses

Bylaw 14750 December 12, 2007 Bylaw 15509 July 19, 2010 1. Th

- 1. The minimum Site area shall be 312 m² for each Single Detached Dwelling.
- 2. The minimum Site Width shall be 10.4 m. In the RSL Zone the Site Width on pie shaped lots shall be measured 9 m into the Site from the front property line.
- 3. The minimum Site depth shall be 30.0 m.

Bylaw 16733 July 6, 2015

4. The maximum Height shall not exceed 10.0 m in accordance with Section 52.

Bylaw 16733 July 6, 2015

5. The maximum total Site Coverage shall not exceed 45%, inclusive of the attached Garage and any other Accessory buildings.

Bylaw 15735

June 20, 2011 6.

The minimum Front Setback shall be 5.5 m.

Bylaw 15735 June 20, 2011

7. The minimum Rear Setback shall be 7.5 m, except in the case of a corner Site

it shall be 4.5 m.

Bylaw 15735 June 20, 2011

- 8. Side Setbacks shall be established on the following basis:
 - a. Side Yards shall be a minimum of 1.2 m;
 - b. on a corner Site where the building fronts on the Front Yard, the minimum Side Setback abutting the flanking public roadway other than a Lane shall be 20% of the Site Width, to a maximum of 4.5 m; and
 - c. on a corner Site where the building fronts on a flanking public roadway other than a Lane, the minimum Side Setback abutting the flanking public roadway shall be 4.5 m.
- 9. Single Detached Housing shall be developed in accordance with the following regulations:
 - a. all Dwellings shall include a front attached Garage;
 - identical floor plans with similar front elevations must be separated by a minimum of one lot unless finishing treatments are substantially different;
 - c. the Development Officer may require a graduated transition between different housing styles which shall be accommodated by varied roof lines, architectural projections and the interjection of bi-level or splitlevel designs between bungalow and two Storey designs; and
 - d. Dwellings on corner Sites shall have flanking side treatments similar to the front elevation.

Bylaw 15036

February 2, 2009

10. Separation Space shall be provided in accordance with Section 48 of this Bylaw, except that Separation Space shall not be required:

Bylaw 15735 June 20, 2011

- a. between Dwellings where a minimum Side Setback of 1.2 m has been provided on the abutting Site, and
- b. between a Garage Suite or a Garden Suite and the associated principal Dwelling on the same Site.

Bylaw 14750

December 12, 2007

11. Secondary Suites shall comply with Section 86 of this Bylaw.

Bylaw 15036

February 2, 2009

- 12. Except where Semi-detached Housing, Duplex Housing, Secondary Suites, Garage Suites and Garden Suites are allowed in this Zone, and may thereby constitute two Dwellings on a lot, a maximum of one Dwelling per lot shall be allowed.
- 13. Signs shall comply with the regulations found in Schedule 59A.

Bylaw 15953

November 13, 2012

14. Limited Group Homes, Group Homes, and Lodging Houses shall comply with Section 96 of this Bylaw.

Bylaw 17403 October 19, 2015 Effective Date: February 1, 2016

15. Urban Gardens shall comply with Section 98 of this Bylaw.

115.5 Additional Development Regulations for Discretionary Uses

Bylaw 14750 December 12, 2007

Notwithstanding subsection 115.4, Semi-detached and Duplex Housing in this Zone shall be developed in accordance with the provisions of the RF2 Zone.

Bylaw 15036

February 2, 2009 2.

1.

Garage Suites and Garden Suites shall comply with Section 87 of this Bylaw.

Bylaw 17403 October 19, 2015 Effective Date: February 1, 2016

3. Urban Outdoor Farms shall comply with Section 98 of this Bylaw.

120 (RF2) Low Density Infill Zone

120.1 General Purpose

Bylaw 14750 December 12, 2007 Bylaw 16271 March 18, 2013

The purpose of this Zone is to retain Single Detached Housing, while allowing infill on narrow lots, including Secondary Suites under certain conditions.

Permitted Uses

Bylaw 16271 March 18, 2013

- 1. Duplex Housing
- 2. Limited Group Homes
- 3. Minor Home Based Business

Bylaw 14750 December 12, 2007 Bylaw 14757 March 10, 2008 Bylaw 15036 February 2, 2009 4. Secondary Suites

Bylaw 16271 March 18, 2013

- 5. Semi-detached Housing
- 6. Single Detached Housing

Bylaw 17403 October 19, 2015 Effective Date: February 1, 2016

- 7. Urban Gardens
- 8. Fascia On-premises Signs

120.3 Discretionary Uses

1.

Child Care Services

Bylaw 14750 December 12, 2007 Bylaw 14757 March 10, 2008 Bylaw 15036 February 2, 2009 Bylaw 16271 March 18, 2013 2. Garage Suites Bylaw 15036 February 2, 2009 Bylaw 16271 March 18, 2013 Garden Suites 3. 4. **Group Homes** Bylaw 15953 November 13, 2012 5. Lodging Houses 6. Major Home Based Business 7. **Religious Assembly** Bylaw 16271 March 18, 2013 Bylaw 16488 July 2, 2013 8. **Residential Sales Centre** Bylaw 17403 October 19, 2015 Effective Date: February 1, 2016 9. **Urban Outdoor Farms**

- 10. Freestanding On-premises Signs
- 11. Temporary On-premises Signs

120.4 Development Regulations for Permitted and Discretionary Uses

Bylaw 14750 December 12, 2007 Bylaw 16271 March 18, 2013 1. Sit

- . Site regulations for Single Detached Housing:
 - a. the minimum Site area shall be 250.8 m²;
 - b. the minimum Site Width shall be 7.6 m; and
 - c. the minimum Site depth shall be 30.0 m.
- 2. Site regulations for Duplex Housing:
 - a. The minimum Site area shall be 300 m^2 ;
 - b. the minimum Site Width shall be 10.0 m; and
 - c. the minimum Site depth shall be 30.0 m.

- 3. Site Regulations for Semi-detached Housing:
 - a. the minimum Site area shall be 442.2 m^2 ;
 - b. on a non-Corner Lot, the minimum Site Width shall be 13.4 m, except that if the Dwellings are arranged along the depth of the Site rather than the width, the minimum Site Width may be reduced to 10.0 m;
 - c. on a Corner Lot, the minimum Site Width shall be 14.8 m; and
 - d. the minimum Site depth shall be 30.0 m.
- 4. Semi-detached Housing shall be located:
 - a. on Corner Sites;
 - b. on Sites abutting an arterial or service road;
 - c. where both Side Lot Lines abut existing Duplex or Semi-detached Housing; or
 - d. where a minimum of one Side Lot Line:
 - i. abuts a Site where Row Housing, Apartment Housing, or a commercial Use is a Permitted Use; or
 - ii. is not separated from a Site where Row Housing, Apartment Housing or a commercial Use is a Permitted Use by a public roadway, including a Lane, more than 10.0 m wide.

Bylaw 17116 April 13, 2015

5. Garage Suites and Garden Suites shall comply with Section 87 of this Bylaw.

Bylaw 16733 July 6, 2015

- 6. The maximum Height shall not exceed 10.0 m in accordance with Section 52.
- 7. Maximum Site Coverage shall be as follows:

	Principal Dwelling /building	Accessory building	Principal building with attached Garage	Total Site Coverage
 a. Single Detached and Duplex Housing – Site area 300 m² or greater 	28%	12%	40%	40%
 b. Single Detached and Duplex Housing – Site area less than 300 m² 	28%	14%	42%	42%
c. Semi-detached Housing – Site area 600 m ² or greater	28%	12%	40%	40%
d. Semi-detached Housing – Site area less than 600 m ²	28%	14%	42%	42%
e. All other Uses	28%	12%	40%	40%

8. The minimum Front Setback shall be 6.0 m.

- 9. The minimum Rear Setback shall be 7.5 m, except on a Corner Site, where a primary Dwelling with an attached Garage faces the flanking public roadway, it may be reduced to 4.5 m.
- 10. Side Setbacks shall be established on the following basis:
 - a. Side Setbacks shall total at least 20% of the Site Width, with a minimum Side Setback of 1.2 m on each side;

Bylaw 16945 September 22, 2014

- b. on a Corner Site where the building faces the Front Lot Line the minimum Side Setback flanking the roadway shall be 20% of the Width of the Lot flanking the roadway, to a maximum of 4.5 m;
- c. on a Corner Site where the building faces the flanking Side Lot Line and the Dwelling does not have an attached Garage also facing the flanking Side Lot Line, the minimum Side Setback may be reduced to 3.0 m, in order to increase the Private Outdoor Amenity Area in the interior Side Yard; and
- d. On Corner Sites, Side Setbacks for Semi-detached Housing with a Site area less than 600 m² and for Single Detached and Duplex Housing with a Site area less than 300 m² shall be a minimum of 1.2 m for the interior Side Setback, and a minimum of 2.5 m for the flanking Side Setback. However, if an attached Garage faces the flanking Side Lot Line, the Side Setback from the flanking Side Lot Line to the Garage shall be a minimum of 4.5 m.
- 11. Separation Space shall be provided between two or more Dwellings or portions thereof on the same Site in accordance with Section 48 of this Bylaw, except that it shall not be required between a Garage Suite or a Garden Suite and the associated principal Dwelling on the same Site.
- 12. Private Outdoor Amenity Area shall be provided on Site in accordance with Section 47 of this Bylaw.
- 13. Each Dwelling within Semi-detached Housing shall be individually defined through a combination of architectural features that may include variations in the rooflines, projection or recession of the façade, porches or entrance features, building materials, or other treatments.
- 14. On Corner Sites the façades of a principal building abutting the Front Lot Line and flanking Side Lot Line shall use consistent building materials and architectural features, and shall include features such as windows, doors, or porches.
- 15. Each Dwelling that has direct access to Grade shall have an entrance door or entrance feature facing a public roadway, other than a Lane. On Corner Sites, the entrance door or entrance feature may face either the Front Lot Line or the flanking Side Lot Line.
- 16. A maximum of one building containing Single Detached Housing, Semidetached Housing, or Duplex Housing per Site shall be allowed.
- 17. Secondary Suites shall comply with Section 86 of this Bylaw.
- 18. Signs shall comply with the regulations found in Schedule 59A of this Bylaw.

Bylaw 17403 October 19, 2015 Effective Date: February 1, 2016

- 19. Urban Outdoor Farms shall comply with Section 98 of this Bylaw.
- 20. Urban Gardens shall comply with Section 98 of this Bylaw.

Bylaw 16271 March 18, 2013

120.5 Deleted

130 (RPL) Planned Lot Residential Zone

130.1 General Purpose

Bylaw 14750 December 12, 2007 Bylaw 16180 September 10, 2012

The purpose of this Zone is to provide for small lot Single Detached Housing, serviced by both a Public Roadway and a Lane that provides the opportunity for the more efficient utilization of land in developing neighbourhoods, while maintaining the privacy and independence afforded by Single Detached Housing forms.

130.2 Permitted Uses

- 1. Limited Group Homes
- 2. Minor Home Based Business

Bylaw 14750

- December 12, 2007 3. Secondary Sui
 - . Secondary Suites
 - 4. Single Detached Housing

Bylaw 17403 October 19, 2015 Effective Date: February 1, 2016

- 5. Urban Gardens
- 6. Fascia On-premises Signs

130.3 Discretionary Uses

1. Child Care Services

Bylaw 14750 December 12, 2007 Bylaw 15036 February 2, 2009 Bylaw 16180 September 10, 2012

2. Garage Suites:

Bylaw 15036 February 2, 2009

- 3. Garden Suites:
- 4. Group Homes

Bylaw 15953 November 13, 2012

- 5. Lodging Houses
- 6. Major Home Based Business
- 7. Residential Sales Centre

Bylaw 17403 October 19, 2015 Effective Date: February 1, 2016

- 8. Urban Outdoor Farms
- 9. Freestanding On-premises Signs
- 10. Temporary On-premises Signs

130.4. Development Regulations for Permitted and Discretionary Uses

Bylaw 16180 September 10, 2012

- 1. Site Regulations:
 - a. the minimum Site Area shall be 247 m^2 ;
 - b. the minimum Site Width shall be 7.6 m; and
 - c. the minimum Site depth shall be 30.0 m.

Bylaw 16733 July 6, 2015

- 2. The maximum Height shall not exceed 10.0 m in accordance with Section 52.
- 3. Maximum Site coverage shall be as follows:

	Principal Dwelling /building	Accessory building	Principal building with attached Garage	Total Site Coverage
a. Single Detached Housing	35%	17%	47%	47%
 b. Single Detached Housing – one Side Setback reduced to zero 	38%	17%	53%	53%
c. All other Uses	35%	17%	47%	47%

4.

Bylaw 17973 April 24, 2017

- a. the minimum Front Setback shall be 4.5 m, except that the Front Setback may be less than 4.5 m, to a minimum of 3.0 m when a landscaped boulevard strip between the curb and the Walkway of the road cross section at the front of the lot is provided as per the City of Edmonton Design and Construction Standards.
- b. Substantially identical floor plans with similar front elevations must be separated by a minimum of one lot unless finishing treatments are substantially different.

- 5. the minimum Side Setback shall be 1.2 m, except that:
 - a. the minimum Side Setback abutting a public roadway other than a Lane shall be 20% of the Site Width or 2.4 m, whichever is greater. Where a Garage is attached to the principal building, and the vehicle doors of the Garage face a flanking public roadway other than a Lane, the distance between any portion of these vehicle doors and the flanking public roadway shall be not less than 4.5 m. The minimum Side Setback abutting a Lane shall be 1.2 m.
 - b. one Side Setback may be reduced to 0 m where:
 - i. the other Side Setback is a minimum of 1.5 m;
 - ii. all roof leaders from the Dwelling are connected to the storm sewer service;
 - all roof leaders from Accessory buildings are connected to the storm sewer service or directed to drain directly to an adjacent lane;
 - iv. no roof leader discharge shall be directed to the maintenance easement; and

Bylaw 16488 July 2, 2013

- v. the owner of the adjacent Site register against title, a private maintenance easement a minimum of 1.5 m wide that provides for:
 - a 0.30 m eave encroachment easement with the requirement that the eaves must not be closer than 0.90 m to the eaves on the adjacent building;
 - 2. a 0.60 m footing encroachment easement;
 - 3. a drainage swale, constructed as per the City of Edmonton Design and Construction Standards; and
 - 4. permission to access the easement area for maintenance of both properties.
- 6. The Rear Yard shall be based on a consideration of the requirements of clauses 3, 7, 8 and 9 and in no case shall be less than 4.0 m.
- 7. Separation Space shall be provided in accordance with Section 48 of this Bylaw, except that it shall not be required:
 - a. Between a Garage Suite or Garden Suite and the associated principal Dwelling on the same site; or
 - b. Where side walls of abutting buildings face each other and habitable windows are not located directly opposite each other, such that privacy is not impacted and:
 - i. in the case of Dwellings on separate Sites, each development complies with the minimum Side Setback requirements for each Dwelling; and
 - ii. in the case of Dwellings on the same Site, the separation distance between Dwellings is at least equal to the total of the minimum Side Setback requirements for both Dwellings.

Bylaw 16488 July 2, 2013 Bylaw 16733 July 6, 2015 Bylaw 17422 November 16, 2015 Effective Date: December 1, 2015

- 8. A minimum Private Outdoor Amenity Area of 45 m² per principal Dwelling shall be designated on the Site plan. Neither the width nor length of the Private Amenity Area shall be less than 4.0 m. The Private Outdoor Amenity Area may be located within a required Yard, other than a Front Yard, and shall be permanently retained as open space, unencumbered by an Accessory Building or future additions.
- 9. On-site parking shall be located in accordance with the regulations of Section 50 of this Bylaw, and provided in accordance with the following requirements:
 - a. for Sites with reduced Side Setbacks, including Sites where one Side Setback is reduced to zero, the Garage or Parking Area shall not encroach on the private maintenance easement;

Bylaw 16733 July 6, 2015

- b. Parking Areas shall be developed in accordance with Site Coverage and Setback requirements for Accessory buildings in accordance with Section 50.3 of this Bylaw; and
- c. Parking Areas, Garages and Garage pads must be developed with the following requirements:

Bylaw 17973 April 24, 2017

- i. one Garage or Garage pad shall be clearly demarcated both on the Site and on the plan accompanying any application for a principal building. A hard surface Walkway is required between the Garage or Garage pad and an entry to the Dwelling; or
- a Parking Area shall be developed, the dimensions of which shall conform to the off-street parking space requirements of Section 54.2(4) of this Bylaw. The Parking Area shall include an underground electrical power connection with outlet on a post approximately 1.0 m in Height, located within 1.0 m of the Parking Area.
- 10. All roof drains shall be directed away from buildings and to a public roadway, including a Lane, or to a drainage work. Applications for a Development Permit shall include a detailed drainage plan showing the proposed drainage of the site.
- 11. Where there is no exterior access from a public roadway to a Rear Yard, the Dwelling shall be designed so as to provide adequate access to a Rear Yard for landscaping, gardening, maintenance and other activities typical of a Rear Yard use.
- 12. Individual Development Permit applications shall be evaluated in terms of compatibility with existing structures on the block face, taking into account proposed development Setbacks, Dwelling entrances and orientation, massing, roof-lines, the location of windows and other openings in walls and elevational treatment of wall openings, building façades, and finishing

materials.

Bylaw 16488 July 2, 2013

13. Where several Development Applications are received simultaneously, the Development Officer shall require the submission of Site plans showing Setbacks, Dwelling entrances and orientation, massing, roof-lines, the location and elevational treatment of wall openings, building façades, and finishing materials for all of the developments. The Development Officer shall require that the exteriors of the Dwellings that are the subject of the applications provide individuality and variety of building design in terms of Setbacks, entrances, elevations and finishing materials.

Bylaw 16180

September 10, 2012

- 14. Corner Sites shall have flanking side treatments similar to the front elevation.
- 15. General Site Landscaping shall be developed in accordance with the following:
 - a. one deciduous tree, one coniferous tree and four shrubs shall be required for each Dwelling;

Bylaw 16180 September 10, . Bylaw 16488 July 2, 2013	2012	
	b.	all applications for a Development Permit shall include a Site plan that identifies the location, species and size of landscaping required in subsection 130.4(15)(a);
Bylaw 15735 June 20, 2011 Bylaw 16488 July 2, 2013		
	C.	the required Site plan shall also identify the proposed Landscaping and screening for any required Private Outdoor Amenity Area which is not provided with external access from a Lane, Side Yard or passageway through a Garage; and
Bylaw 17672 June 27, 2016		
June 27, 2010	d.	all required Landscaping shall be consistent with the relevant requirements of subsection 55.
Bylaw 14750 December 12, 2 Bylaw 15036 February 2, 200 Bylaw 17422 November 16, 2 Effective Date: 1	9 2015	r 1, 2015
16.	A max	kimum of one Dwelling per Lot shall be allowed in this Zone. Except

- 16. A maximum of one Dwelling per Lot shall be allowed in this Zone. Except where Secondary Suites, Garage Suites or Garden Suites are allowed, then two Dwellings per Lot shall be allowed.
- 17. Secondary Suites shall comply with Section 86 of this Bylaw.

15036 February 2, 2009 Bylaw 16180 September 10, 2012

- 18. Garage Suites and Garden Suites shall comply with Section 87 of this Bylaw, and may only be located:
 - a. on corner Lots;
 - b. on Lots facing a service road;
 - c. on Lots backing onto a Lane adjacent to an arterial road that is separated from the Lane by a landscaped boulevard; or
 - d. on Lots where a Side or Rear Lot Line abuts a Site in a Row Housing, Apartment, or Community Services Zone, or any Site in a Zone where Public Parks are a Permitted Use, or is not separated from these Sites by a public roadway more than 10.0 m wide.
- 19. Signs shall comply with the regulations found in Schedule 59A.

Bylaw 15953 November 13, 2012

20. Limited Group Homes, Group Homes, and Lodging Houses shall comply with Section 96 of this Bylaw.

Bylaw 17403 October 19, 2015 Effective Date: February 1, 2016

- 21. Urban Outdoor Farms shall comply with Section 98 of this Bylaw.
- 22. Urban Gardens shall comply with Section 98 of this Bylaw.

140 (RF3) Small Scale Infill Development Zone

Bylaw 16271 March18, 2013

140.1 General Purpose

The purpose of this Zone is to provide for Single Detached Housing and Semidetached Housing while allowing small-scale conversion and infill redevelopment to buildings containing up to four Dwellings, and including Secondary Suites under certain conditions.

140.2 Permitted Uses

- 1. Apartment Housing
- 2. Duplex Housing
- 3. Limited Group Homes
- 4. Minor Home Based Business
- 5. Row Housing
- 6. Stacked Row Housing
- 7. Secondary Suites
- 8. Semi-detached Housing
- 9. Single Detached Housing

Bylaw 17403 October 19, 2015 Effective Date: February 1, 2016

- 10. Urban Gardens
- 11. Fascia On-premises Signs

140.3 Discretionary Uses

- 1. Lodging Houses
- 2. Child Care Services
- 3. Fraternity and Sorority Housing
- 4. Garage Suites
- 5. Garden Suites
- 6. Group Homes
- 7. Major Home Based Business
- 8. Religious Assembly
- 9. Residential Sales Centre

Bylaw 17403 October 19, 2015 Effective Date: February 1, 2016

- 10. Urban Outdoor Farms
- 11. Freestanding On-premises Signs
- 12. Temporary On-premises Signs

140.4 Development Regulations for Permitted and Discretionary Uses

- 1. Site regulations for Single Detached Housing:
 - a. the minimum Site area shall be 250.8 m2;
 - b. the minimum Site Width shall be 7.6 m; and
 - c. the minimum Site depth shall be 30.0 m.
- 2. Site regulations for Duplex Housing:
 - a. the minimum Site area shall be 300 m2;
 - b. the minimum Site Width shall be 10.0 m; and
 - c. the minimum Site depth shall be 30.0 m.
- 3. Site regulations for Semi-detached Housing:
 - a. the minimum Site area shall be 442.2 m2;
 - b. on a non-Corner Lot, the minimum Site Width shall be 13.4 m, except that if the Dwellings are arranged along the depth of the Site rather than the width, the minimum Site Width may be reduced to 10.0 m;
 - c. on a Corner Lot, the minimum Site Width shall be 14.8 m; and
 - d. the minimum Site depth shall be 30.0 m.
- 4. Site regulations for Row Housing:

- a. the minimum Site area shall be equal to the sum of:
 - i. 186 m2 for each end Dwelling, plus
 - ii. 150 m2 for each internal Dwelling;
- b. on a non-Corner Site the minimum Site Width shall be equal to the sum of:
 - i. m for each end Dwelling, plus
 - ii. m for each internal Dwelling;
- c. on a Corner Site the minimum Site Width shall be 14.8 m; and
- d. the minimum Site depth shall be 30.0 m.
- 5. Site regulations for Apartment Housing and Stacked Row Housing:
 - a. the minimum Site area shall be 750 m2;
 - b. the minimum Site Width shall be 17.0 m; and
 - c. the minimum Site depth shall be 30.0 m.
- 6. Row Housing shall be located:
 - a. on Corner Sites,

Bylaw 17556 March 14, 2016

- b. on Sites Abutting an arterial or service road, or
- c. where a minimum of one Side Lot Line Abuts a Site where a Commercial Use, or Apartment Housing with a maximum Height greater than four Storeys, is a Permitted Use.
- 7. Apartment Housing or Stacked Row Housing shall be located:
 - a. on Corner Sites,

Bylaw 17556 March 14, 2016

- b. on Sites Abutting an arterial or service road,
- c. where both Side Lot Lines Abut existing Apartment Housing or Stacked Row Housing, or
- d. where a minimum of one Side Lot Line:
 - i. Abuts a Site where a Commercial Use, or Stacked Row Housing or Apartment Housing with a maximum Height greater than four Storeys, is a Permitted Use, or
 - is not separated by a public roadway, including a Lane, more than 10.0 m wide from a Site where a Commercial Use, or Stacked Row Housing or Apartment Housing with a maximum Height greater than four Storeys, is a Permitted Use.

Bylaw 17116 April 13, 2015

8.

Garage Suites and Garden Suites shall comply with Section 87 of this Bylaw.

Bylaw 16733 July 6, 2015

9. The maximum Height shall not exceed 10.0 m in accordance with Section 52.

	Principal Dwelling /building	Accessory building	Principal building with attached Garage	Total Site Coverage
a. Single Detached and Duplex Housing – Site area 300 m2 or greater	28%	12%	40%	40%
 b. Single Detached and Duplex Housing – Site area less than 300 m2 	28%	14%	42%	42%
c. Semi-detached Housing – Site area 600 m2 or greater	28%	12%	40%	40%
d. Semi-detached Housing – Site area less than 600 m2	28%	14%	42%	42%
e. Row Housing	32%	17%	45%	45%
f. All other Uses	28%	12%	40%	40%

10. Maximum Site Coverage shall be as follows:

- 11. The minimum Front Setback shall be 6.0 m.
- 12. The minimum Rear Setback shall be 7.5 m, except on a Corner Site, where a Dwelling with an attached Garage faces the flanking public roadway, it may be reduced to 4.5 m.

Bylaw 17556

March 14, 2016

- 13. Side Setbacks shall be established on the following basis:
 - a. Side Setbacks shall total at least 20% of the Site Width to a maximum total of 6.0 m, with a minimum Side Setback of 1.2 m on each side;
 - b. on a Corner Site where the building faces the Front Lot Line, the minimum Side Setback flanking the roadway shall be 20% of the Width of the Lot flanking the roadway, to a maximum of 3.1 m;
 - c. on a Corner Site where the building faces the flanking Side Lot Line, the minimum Side Setback Abutting the flanking Side Lot Line shall be 2.0 m. However, if a building facing the flanking Side Lot Line has an attached Garage that faces the flanking Side Lot Line, the Side Setback from the flanking Side Lot Line to the Garage shall be a minimum of 4.5 m; and
 - d. on a Corner Site where the building faces the flanking Side Lot Line, Row Housing, Stacked Row Housing and Apartment Housing shall provide a minimum interior Side Setback of 3.0 m.
- 14. Separation Space shall be provided between two or more Dwellings or portions thereof on the same Site in accordance with Section 48 of this Bylaw,

except that it shall not be required between a Garage Suite or a Garden Suite and the associated principal Dwelling on the same Site.

15. Private Outdoor Amenity Area shall be provided on Site in accordance with Section 47 of this Bylaw.

Bylaw 17556 March 14, 2016

- 16. Notwithstanding subsection 47.4 and subsection 47.5 of this Bylaw, on a Corner Site where Row Housing faces the flanking Side Lot Line, Private Outdoor Amenity Area shall be provided as follows:
 - a. a minimum of 15 m² per Dwelling at Grade;

Bylaw 17727 August 22, 2016

- b. Private Outdoor Amenity Area may be provided in the Front Yard, provided that the Front Yard does not Abut an arterial road, and is Setback a minimum of 1.0 m from the Front Lot Line. In the case where Private Outdoor Amenity Area is provided in the Front Yard, the Private Outdoor Amenity Area shall be defined either through a decorative Fence, or through landscaped elements such as planters, hedges and hard and soft surface treatments; and
- c. the width and length of any Private Outdoor Amenity Area shall not be less than 3.0 m.

Bylaw 17556 March 14, 2016 Bylaw 17727 August 22, 2016

Bylaw 17556 March 14, 2016

> 17. Notwithstanding Section 44 of this Bylaw, on a Corner Site where Row Housing, Stacked Row Housing, or Apartment Housing face the flanking Side Lot Line, single Storey Platform Structures, verandas and porches may project into the flanking Side Setback a maximum of 1.5 m, provided a Tree Lined Boulevard is present along the roadway adjacent to the flanking Side Lot Line. Where eaves are designed as an integral part of a veranda or porch, eaves may project an additional 0.3 m into a required flanking Side Setback.

Bylaw 17556 March 14, 2016

- 18. In addition to the Landscaping regulations of Section 55 of this Bylaw, where new development consists of replacement or infill within areas of existing housing, Landscaping shall be implemented as a component of such new development in order to:
 - a. replace vegetation removed during construction;
 - b. reinforce an established Landscaping context in the area;
 - c. soften edges and transitions between the street and the structure; and
 - d. for Row Housing, Stacked Row Housing and Apartment Housing screen the portion of the building facing an interior Side Lot Line.
- 19. The maximum number of Dwellings per Site shall be as follows:
 - a. a maximum of one Single Detached Dwelling per Site, and, where the

provisions of this Bylaw are met, up to one Secondary Suite, Garage Suite, or Garden Suite;

- a. where Semi-detached Housing or Duplex Housing are allowed in this Zone, a maximum of two Dwellings per Site shall be allowed; and
- b. where Apartment Housing, Stacked Row Housing, or Row Housing are allowed in this Zone, a maximum of four Dwellings per Site shall be allowed.

Bylaw 17556

March 14, 2016

21. Each Dwelling within Semi-detached Housing and Row Housing shall be individually defined on all Façades through a combination of architectural features that may include variations in the rooflines, non-repetitive window spacing, projection or recession of the Façade, porches or entrance features, building materials, colour, or other treatments.

Bylaw 17556

March 14, 2016

22. On Corner Sites the Façades of a principal building Abutting the Front Lot Line and flanking Side Lot Line shall use consistent building materials and architectural features, and shall include features such as windows, doors, or porches.

Bylaw 17556

March 14, 2016

23. On Corner Sites, where Row Housing, Stacked Row Housing, and Apartment Housing face the flanking Side Lot Line, the Façade of the principal building facing the interior Side Lot Line shall include design techniques including, but not limited to, the use of varied roof lines, variations in building Setbacks and articulation of building Façades, in order to minimize the perception of massing, eliminate large uninterrupted expanses of wall and provide visual interest when the structure is viewed from an adjacent Lot.

Bylaw 17556

March 14, 2016

- 24. Each Dwelling that has direct access to Grade shall have an entrance door or entrance feature facing a public roadway, other than a Lane. On Corner Sites, the entrance door or entrance feature may face either the Front Lot Line or the flanking Side Lot Line. However, Row Housing and Stacked Row Housing shall orient a minimum of one entrance door or entrance feature towards each adjacent public roadway, other than a Lane. Sliding patio doors shall not serve as the entrance door or entrance feature.
- 25. Secondary Suites shall comply with Section 86 of this Bylaw.
- 26. For Lodging Houses, the following regulations shall apply:
 - a. no more than four Sleeping Units may be developed, whether or not in combination with a Dwelling;
 - b. the minimum Site area shall be 360 m2 in all cases and the Site area shall be comprised of the aggregate of 200 m2 for each Sleeping Unit, or for each of the Dwelling and each Sleeping Unit when they are in combination; and
 - c. the Development Officer shall exercise discretion with respect to the number of Sleeping Units developed, having regard to the character and density of existing Residential Uses.

- 27. Fraternity and Sorority Housing shall only be located on a Site within the Garneau Area Redevelopment Plan area where lawfully existing at the effective date of Bylaw 6220.
- 28. Signs shall comply with the regulations of Schedule 59A of this Bylaw.

Bylaw 17403 October 19, 2015 Effective Date: February 1, 2016

- 29. Urban Outdoor Farms shall comply with Section 98 of this Bylaw.
- 30. Urban Gardens shall comply with Section 98 of this Bylaw.

150 (RF4) Semi-detached Residential Zone

150.1 General Purpose

Bylaw 16271 March 18, 2013

The purpose of this Zone is to provide a zone primarily for Semi-detached Housing and Duplex Housing.

150.2.Permitted Uses

Bylaw 16271 March 18, 2013

- 1. Duplex Housing
- 2. Limited Group Homes
- 3. Minor Home Based Business

Bylaw 14750

- December 12, 2007 4. Secondary Suites
 - 5. Semi-detached Housing
 - 6. Single Detached Housing

Bylaw 17403 October 19, 2015 Effective Date: February 1, 2016

- 7. Urban Gardens
- 8. Fascia On-premises Signs

150.3 Discretionary Uses

1. Child Care Services

Bylaw 14750 December 12, 2007 Bylaw 15036 February 2, 2009 Bylaw 16223 September 10, 2012 2. Garage Suites Bylaw 15036 February 2, 2009 Bylaw 16223 September 10, 2012 Bylaw 16271 March 18, 2013 3. Group Homes

Bylaw 15953

- November 13, 2012 4. Lo
 - Lodging Houses
 - 5. Major Home Based Business
 - 6. Religious Assembly
 - 7. Residential Sales Centre

Bylaw 17403 October 19, 2015 Effective Date: February 1, 2016

- 8. Urban Outdoor Farms
- 9. Freestanding On-premises Signs
- 10. Temporary On-premises Signs

150.4 Development Regulations for Permitted and Discretionary Uses

Bylaw 12923 March 15, 2002 Bylaw 14444 May 1, 2007 Bylaw 16223 September 10, 2012 Bylaw 16271 March 18, 2013

- 1. Site regulations for Single Detached Housing:
 - a. the minimum Site area shall be 250.8 m^2 ;
 - b. the minimum Site Width shall be 7.6 m, where a lane exists;
 - c. the minimum Site Width shall be 12.0 m, where no lane exists; and
 - d. the minimum Site depth shall be 30.0 m;
- 2. Site regulations for Duplex Housing and Semi-detached Housing:
 - a. the minimum Site area shall be 442.2 m^2 ;
 - b. the minimum Site Width shall be 13.4 m, where a lane exists;
 - c. the minimum Site Width shall be 15.0 m, where no lane exists;
 - d. the minimum Site depth shall be 30.0 m; and

Bylaw 17116 April 13, 2015

3.

Garage Suites and Garden Suites shall comply with Section 87 of this Bylaw.

Bylaw 17062 July 6, 2015 Bylaw 16733 July 6, 2015 4.

The maximum Height shall not exceed 10.0 m in accordance with Section 52.

	Principal Dwelling /building	Accessory building	Principal building with attached Garage	Total Site Coverage
a. Single Detached Housing – Site area 300 m ² or greater	28%	12%	40%	40%
b. Single Detached Housing – Site area less than 300 m ²	28%	14%	42%	42%
c. Semi-detached and Duplex Housing – Site area 600 m ² or greater	28%	12%	40%	40%
d. Semi-detached and Duplex Housing – Site area less than 600 m ²	32%	17%	45%	45%
e. All other Uses	28%	12%	40%	40%

5. Maximum Site coverage shall be as follows:

6. The minimum Front Setback shall be established on the following basis:

- a. 5.5 m for Single Detached Housing, Semi-detached Housing or Duplex Housing with front or flanking access to required off-street parking space or an attached Garage or a Garage that is an integral part of the Dwelling; and
- b. 4.5 m for Single Detached Housing, Semi-detached Housing or Duplex Housing with rear access to required off-street parking space or a Garage, except that:

Bylaw 17973 April 24, 2017

- i. the Front Setback may be less than 4.5 m, to a minimum of 3.0 m when a landscaped boulevard strip between the curb and the Walkway of the road cross section at the front of the Site is provided as per the City of Edmonton Design and Construction Standards
- 7. The minimum Rear Setback shall be 7.5 m, except on a Corner Site, where a Dwelling with an attached Garage faces the flanking public roadway, it may be reduced to 4.5 m.
- 8. Side Setbacks shall be established on the following basis:
 - a. Side Setbacks shall be a minimum of 1.2 m on each side;
 - b. where there is no Lane abutting the Site, one Side Setback shall be at least 3.0 m for vehicular access, unless there is an attached Garage or a Garage that is an integral part of the Dwelling;

Bylaw 16945 September 22, 2014

- c. on a Corner Site where the building faces the Front Lot Line or the Side Lot Line, the minimum Side Setback abutting the Side Lot Line flanking the public roadway shall be 20% of the Width of the Lot flanking the roadway, to a maximum of 4.5 m; and
- d. on a Corner Site where the building faces the flanking Side Lot Line

and the Dwelling does not have an attached Garage also facing the flanking Side Lot Line, the minimum flanking Side Setback may be reduced to 3.0 m, in order to increase the Private Outdoor Amenity Area in the interior Side Yard.

Bylaw 17133 March 16, 2015 Bylaw 17831 November 28, 2016

e. Side Setbacks shall be established on the following basis: Notwithstanding Section 50.3.4(b), a Garage or Accessory building or structure may be located not less than 0.6 m from the Side Lot Line, where the vehicle doors of the Garage face a Lane Abutting the Site.

9. On-Site parking shall be located in accordance with Section 50 of this Bylaw. On-Site parking shall be provided by means of one of the following options:

- a. on-Site parking may be provided within a Garage. A mutual Garage may be constructed on the common property line to the satisfaction of the Development Officer;
- b. on-Site parking may be provided by means of a Garage pad. A Garage pad shall not be constructed over a common property line; or
- c. on-Site parking may be provided by means of a Parking Area, the dimensions of which shall conform to the off-street parking space requirements of subsection 54.2(4) of this Bylaw. The Parking Area shall include an underground electrical power connection with outlet on a post approximately 1.0 m in Height, located within 1.0 m of the Parking Area.

Bylaw 17973 April 24, 2017

A hard surface Walkway is required between the Garage, Garage pad, or Parking Area and an entry to the Dwelling.

- 10. General Site Landscaping shall be developed in accordance with the following:
 - a. one deciduous tree or one coniferous tree, and two shrubs shall be required in the Front Yard for each Dwelling, except where the Front Setback is 4.5 m or less, and a landscaped boulevard is provided in accordance with subsection 150.4(6)(b)(i) of this Bylaw, the tree may be placed within the Rear or Side Yard, rather than the Front Yard;
 - b. all applications for a Development Permit shall include a Site plan that identifies the location, species and size of Landscaping required in subsection 150.4(10)(a) of this Bylaw; and

Bylaw 17672 June 27, 2016

- c. all required Landscaping shall be consistent with the relevant requirements of subsection 55 of this Bylaw.
- 11. Separation Space shall be provided in accordance with Section 48 of this Bylaw, except that it shall not be required:
 - a. between a Garage Suite or a Garden Suite and the associated principal Dwelling on the same Site; or
 - b. where side walls of abutting buildings face each other and habitable windows are not located directly opposite each other, such that privacy

is not impacted and:

- i. in the case of Dwellings on separate Sites, each development complies with the minimum Side Setback requirements for each Dwelling; and
- ii. in the case of Dwellings on the same Site, the separation distance between Dwellings is at least equal to the total of the minimum Side Setback requirements for both Dwellings.
- 12. Private Outdoor Amenity Area shall be provided on Site in accordance with Section 47 of this Bylaw.
- 13. The maximum number of Dwellings per Site shall be as follows:
 - a. where Semi-detached Housing and Duplex Housing are allowed in this Zone, a maximum of two Dwellings per Site shall be allowed; and
 - b. where Single Detached Housing is developed in this Zone, a maximum of one Dwelling per Site, and, where the provisions of this Bylaw are met, up to one Secondary Suite, Garage Suite or Garden Suite shall be allowed.
- 14. Notwithstanding subsection 150.4(13) of this Bylaw, for Multi-unit Project Development on Sites 750 m2 or greater, the maximum number of Dwellings shall be 34 Dwellings/hectare.
- 15. Each Dwelling within Semi-detached Housing shall be individually defined through a combination of architectural features that may include variations in the rooflines, projection or recession of the façade, porches or entrance features, building materials, or other treatments.
- 16. On Corner Sites the façades of a principal building abutting the Front Lot Line and flanking Side Lot Line shall use consistent building materials and architectural features, and shall include features such as windows, doors, or porches.
- 17. Each Dwelling that has direct access to Grade shall have an entrance door or entrance feature facing a public roadway, other than a Lane. On Corner Sites, the entrance door or entrance feature may face either the Front Lot Line or the flanking Side Lot Line.
- 18. Secondary Suites shall comply with Section 86 of this Bylaw.
- 19. Notwithstanding the other regulations of this Zone, where a Multi-unit Project Development abuts a Site zoned to allow Single Detached Housing as a Permitted Use or the RF5 Row Housing Zone, the following regulations shall apply along the said property line:
 - a. a minimum Setback of 7.5 m shall be required. The Development Officer may reduce this Setback to a minimum of 3.0 m only where the proposed façade is a flanking wall and where an acceptable landscaped buffer is provided;
 - b. no outdoor parking, garbage collection, common amenity areas, or outdoor storage areas shall be developed within 3.0 m;

Bylaw 17727 August 22, 2016

c. a solid screen Fence, 1.83 m in height, shall be installed, except for

along common flanking Front Yard boundaries;

- design techniques including, but not limited to, the use of sloped roofs, variations in building Setbacks and articulation of building façades, shall be employed in order to minimize the perception of massing of the building when viewed from adjacent residential areas and roadways;
- e. building finishes shall be compatible with the exterior finishing materials and colours typical of adjacent development; and
- f. the Development Officer may require information regarding the location of windows and Amenity Areas on adjacent properties, to ensure the windows or Amenity Areas of the proposed development are placed to minimize overlook into adjacent properties.
- 20. Signs shall comply with the regulations found in Schedule 59A.

Bylaw 17403 October 19, 2015 Effective Date: February 1, 2016

- 21. Urban Outdoor Farms shall comply with Section 98 of this Bylaw.
- 22. Urban Gardens shall comply with Section 98 of this Bylaw.

155 (RMD) Residential Mixed Dwelling Zone

Bylaw 16476 July 15, 2013

155.1.General Purpose

The purpose of this Zone is to provide for a range of dwelling types and densities including Single Detached, Semi-detached and Row Housing that provides the opportunity for more efficient utilization of land in developing neighbourhoods, while encouraging diversity in built form.

155.2 Permitted Uses

- 1. Limited Group Homes
- 2. Minor Home Based Business
- 3. Row Housing
- 4. Secondary Suites
- 5. Semi-detached Housing
- 6. Single Detached Housing

Bylaw 17403 October 19, 2015 Effective Date: February 1, 2016

- 7. Urban Gardens
- 8. Fascia On-premises Signs

155.3.Discretionary Uses

- 1. Child Care Services
- 2. Garage Suites

- 3. Garden Suites
- 4. Group Homes
- 5. Major Home Based Business
- 6. Residential Sales Centre

Bylaw 17403 October 19, 2015 Effective Date: February 1, 2016

- 7. Urban Outdoor Farms
- 8. Temporary On-premises Signs

Bylaw 17617 April 18, 2016

155.4.Development Regulations for Permitted and Discretionary Uses

- 1. This Zone shall only be applied to a contiguous area of at least 1.0 ha.
- 2. Row Housing Dwellings shall not exceed 25% of the total estimated number of Dwellings within each contiguous area of this Zone.
- 3. Row Housing shall not exceed five Dwellings per building.
- 4. The maximum block face Frontage shall be 150 m per Permitted Use, except that:
 - a. it shall be 300 m if the adjacent public roadway forms a corner that is at least 60 degrees and at most 90 degrees; or if a Treed Landscaped Boulevard is provided; or if the Lot Width is greater than 7.6 m.
- 5. Except for Zero Lot Line Development, the minimum Site Area per Dwelling shall be in accordance with Table 155.4(5) as follows:

Table 155.4(5) – Minimum Lot Area				
	Primary vehicular access is not from a Lane	Primary vehicular access is from a Lane		
(a) Single Detached Housing	247 m ²	247 m ²		
(b) Semi-detached Housing	221 m ²	201 m ²		
(c) Row Housing – internal Dwelling	150 m ²	150 m ²		
(d) Row Housing – end Dwelling	186 m ²	186 m ²		

6. The minimum Site Area per Dwelling in a Zero Lot Line Development shall be in accordance with Table 155.4(6) as follows:

Table 155.4(6) – Minimum Site Area in a Zero Lot Line Development				
	Primary vehicular access is not from a Lane	Primary vehicular access is from a Lane		
(a) Single Detached Housing	247 m ²	247 m ²		
(b) Semi-detached Housing – Dwelling on a Lot with Side Site Setback reducted to 0 m	183 m²	165 m²		
(c) Semi-detached Housing – Dwelling on a Lot Abutting a Lot with Side Site Setback reduced to 0 m	228 m ²	210 m ²		
(d) Row Housing – Internal Dwelling	150 m ²	150 m ²		
(e) Row Housing – end Dwelling on a Lot with Side Site Setback reduced to 0 m	150 m²	150 m²		
(f) Row Housing – end Dwelling on a Lot Abutting a Lot with Side Site Setback reduced to 0 m	195 m²	195 m²		

7. Except for Zero Lot Line Developments, the minimum Site Width per Dwelling shall be in accordance with Table 155.4(7) as follows:

Table 155.4(7) – Minimum Site Width				
	Primary vehicular access is not from a Lane	Primary vehicular access is from a Lane		
(a) Single Detached Housing	7.6 m	7.6 m		
(b) Semi-detached Housing	7.5 m	6.7 m		
(c) Row Housing – internal Dwelling	5.0 m	5.0 m		
(d) Row Housing – end Dwelling	6.2 m	6.2 m		

The minimum Site Width per Dwelling in a Zero Lot Line Development shall be 8. in accordance with Table 155.4(8) as follows:

Table 155.4(8) – Minimum Site Width in a Zero Lot Line Development				
	Primary vehicular access is not from a Lane	Primary vehicular access is from a Lane		
(a) Single Detached Housing	7.6 m	7.6 m		
(b) Semi-detached Housing – Dwelling on a Lot with Side Site Setback reduced to 0 m	6.1 m	5.5 m		
(c) Semi-detached Housing – Dwelling on a Lot Abutting a Lot with Side Site Setback reduced to 0 m	7.6 m	7.0 m		
(d) Row Housing – internal Dwelling	5.0 m	5.0 m		
(e) Row Housing – end Dwelling on a Lot with Side Site Setback reduced to 0 m	5.0 m	5.0 m		
(f) Row Housing – end Dwelling on a Lot Abutting a Lot with Side Site Setback reduced to 0 m	6.5 m	6.5 m		

- 9. For Single Detached Housing, the Site Width on pie shaped lots shall be measured 9.0 m into the Site from the Front Lot Line.
- 10. The Front Setback shall be established on the following basis:
 - a minimum of 4.5 m, where primary vehicular access to required offa. street parking is provided to the rear or flanking part of the Lot except that it shall be:
 - i. a minimum of 3.0 m where a Treed Landscaped Boulevard is provided at the front part of the Site; or
 - b. a minimum of 5.5 m where primary vehicular access to required offstreet parking is provided to the front of the Lot, including when a front attached Garage forms an integral part of the Dwelling, except that it shall be:
 - **i**. a minimum of 6.0 m where the primary vehicular access is from a private roadway.
- 11. The minimum Rear Setback shall be 7.5m, except in the case of a Corner Site, it may be reduced to 4.5 m.

Bylaw 17062 July 6, 2015 Bylaw 16733 July 6, 2015	
12.	The maximum building Height shall not exceed:
	a. 12.0 m for Row Housing, and
Bylaw 17831 November 28, 2	 b. 10.0 m for all other Uses, in accordance with Section 52
13.	A maximum differential of one Storey shall be allowed between the principal buildings on Abutting Sites or between principal buildings on the same Site.
14.	The maximum total Site Coverage shall be in accordance with Table 155.4(13) as follows:
Bylaw 16733 July 6, 2015	
15.	Except for Zero Lot Line Development, the maximum Site Coverage per Dwelling shall be in accordance with Table 155.4(15) as follows:

Table 155.4(15) – Maximum Site Coverage					
	Total Maximum Site Coverage	Principal building	Accessory building	Principal building with attached Garage	
(a) Single Detached Housing	47%	35%	17%	47%	
(b) Semi-detached Housing	45%	32%	17%	45%	
(c) Row Housing – End Dwelling	55%	35%	20%	55%	
(d) Row Housing – Internal Dwelling	45%	30%	15%	45%	

16. The maximum Site Coverage per Dwelling in a Zero Lot Line Development shall be in accordance with Table 155.4(16) as follows:

Table 155.4(16) – Maximum Site Coverage in a Zero Lot Line Development						
	Total Maximum Site Coverage	Principal Building	Accessory Building	Principal building with attached Garage		
(a) Single Detached Housing	53%	38%	17%	53%		
(b) Semi-detached Housing 55% –Dwelling on a Lot with Side Site Setback reduced to 0 m		38%	20%	55%		

(c) Semi-detached Housing –Dwelling on a Lot Abutting a Lot with Side Site Setback reduced to 0 m	45%	32%	17%	45%
(d) Row Housing – internal Dwelling	55%	35%	20%	55%
(e) Row Housing – end Dwelling on a Lot with Side Site Setback reduced to 0 m	55%	35%	20%	55%
(f) Row Housing – end Dwelling Abutting a Lot with Side Site Setback reduced to 0 m in a Zero Lot Line Development	45%	30%	15%	45%

17. Excluding Zero Lot Line Development, the Side Setback shall be in accordance with Table 155.4(17) as follows:

Table 155.4(17) – Minimum Side Setback						
	Interior Sites	Corner Sites where the principal building faces the Front Lot Line	Corner Sites where the principal building faces the flanking Side Lot Line			
(a) Single Detached Housing		1.2 m for the interior Side Setback	1.2 m for the interior Side Setback			
(b) Semi-detached Housing	1.2 m	2.4 m for the Side Setback Abutting a flanking public roadway,	3.0 m for a Side Setback Abutting a Treed Landscaped Boulevard			
(c) Row Housing		other than a Lane.	Lanuscapeu boulevalu			
		1.2 m for the Side Setback Abutting a Lane	In all other cases, 4.5 m			

- 18. For Single Detached Housing, Semi-detached Housing, and Row Housing, the Development Officer may reduce one Site Side Setback to 0 m, in which case the application shall be a Class B Development.
- 19. Site Side Setbacks for Single Detached Housing, Semi-detached Housing, and Row Housing where vehicular access is not from the Lane, shall be reduced to 0 m only on one side of a public roadway, other than a Lane, and shall not be allowed on collector roadways.
- 20. A Zero Lot Line Development of Row Housing with vehicular access to a Lane shall only be permitted on one side of a Lane within a block
- 21. A Zero Lot Line Development shall only be permitted where:
 - a. The other Site Side Setback is a minimum of 1.5 m, except that:

- i. the minimum Site Side Setback Abutting a public roadway other than a Lane shall be 20% of the width of the Lot abutting the flanking public roadway or 2.4 m, whichever is greater;
- ii. where a Garage is attached to the principal building, and the vehicle doors of the Garage face a flanking public roadway other than a Lane, the distance between any portion of these vehicle doors and the flanking public roadway shall not be less than 4.5 m;
- iii. the minimum Site Side Setback Abutting a Lane shall be 1.2 m; or
- iv. the minimum Site Side Setback Abutting a Treed Landscaped Boulevard, where the principal building faces the flanking Side Lot Line, shall be 3.0 m.
- b. all roof leaders from the Dwellings are connected to the individual storm sewer service for each lot;
- c. no roof leader discharge shall be directed to the maintenance easement; and
- d. the owner of a Lot within a development proposed for the Zero Lot Line Development and the owner of the adjacent Lot shall register, on titles for all adjacent lots, a 1.5 m private maintenance easement that provides for:
 - i. a 0.30 m eave encroachment easement with the requirement that the eaves must not be closer than 0.90 m to the eaves of the building on an adjacent parcel;
 - ii. a 0.60 m footing encroachment easement; and
 - iii. permission to access the easement area for maintenance of the properties.
- e. except for Sites proposed for a Zero Lot Line Development of Single Detached Housing, the owner of the Site proposed for the Zero Lot Line Development shall register on all titles within the Zero Lot Line Development Site as well as all titles on the adjacent Site a restrictive covenant and easement that:
 - i. requires a drainage swale constructed to City of Edmonton Design and Construction Standards; and
 - ii. provides for the protection of drainage of the Site, including the right for water to flow across Lots and the requirement not to inhibit the flow of water across Lots.
- f. except for Sites proposed for a Zero Lot Line Development of Single Detached Housing, the owner of the Site proposed for the Zero Lot Line Development shall register a utility easement(s) on, where necessary, all Lots within the Zero Lot Line development and the Abutting Lots to ensure adequate access for utility maintenance.
- 22. The Site Side Setback for a Garage in a Zero Lot Line Development may only be reduced to zero where:

- a. a 1.5 m private maintenance easement identical to that registered for the principal building is provided; and
- b. all roof leaders from Accessory buildings are connected to the individual storm sewer service for each Lot or directed to drain directly to an adjacent Lane; and
- c. no roof leader discharge shall be directed to the maintenance easement.
- 23. On-Site parking shall be provided in accordance with the following regulations:
 - a. Where a Site has primary vehicular access not from a Lane, the following regulations shall apply:
 - i. a front or side attached Garage shall be provided;
 - ii. two parking spaces per Dwelling that may be in tandem and may include one Garage space shall be provided; and
 - iii. where a driveway provides access to a parking space that is not within the Front Yard, the Development Officer may consider the driveway as a second parking space that is in tandem to the parking space.
 - b. Where a Site has primary vehicular access from a Lane, the following regulations shall apply:
 - i. a Garage, or a Hardsurfaced parking pad shall be provided;
 - ii. the minimum distance from the Rear Lot Line to a Garage or Hardsurfaced parking pad shall be 2.75 m;

Bylaw 17973 April 24, 2017

- iii. a Hardsurfaced Walkway between the Garage or Hardsurfaced parking pad and an entry to the Dwelling shall be provided;
- iv. where no Garage is proposed, a Hardsurfaced parking pad to support a future Garage with a minimum width of 4.88 m and depth of 6.10 m shall be constructed a minimum distance of 2.75 m from the Rear Lot Line;
- v. for Semi-detached Dwellings or Row Housing, where no Garage is proposed, a Hardsurfaced parking pad to support a future Garage with a minimum width of 4.88 m and depth of 5.49 m shall be constructed a minimum distance of 2.75m from the Rear Lot Line; and

Bylaw 17062 July 6, 2015

- vi. any Hardsurfaced parking pad shall include an underground electrical power connection with an outlet on a post approximately 1.0 m in Height, located within 1.0 m of the Hardsurfaced parking pad.
- 24. For Abutting Lots with Semi-detached Housing and Row Housing an Accessory building or structure shall be located not less than 0.60 m from the Side Lot Line, except where a Garage may be erected on the common property line to the satisfaction of the Development Officer.

- 25. For Abutting Lots, including Lots within a Zero Lot Line Development Site, with Semi-detached Housing and Row Housing an Accessory building or structure shall be located not less than 0.60 m from the Side Lot Line, except where a Garage may be erected on the common property line to the satisfaction of the Development Officer.
- 26. For Row Housing Sites, including a Zero Lot Line Development Site, with detached rear Garages, the maximum width of the building containing the Garage(s) shall not exceed 30 m and the building shall not contain more than five separate Garages.
- 27. Each Dwelling within Semi-detached Housing and Row Housing, including a Zero Lot Line Development Site, shall be individually defined through a combination of architectural features that may include variations in the rooflines, projection or recession of the façade, porches or entrance features, building materials, or other treatments.
- 28. General Site Landscaping shall be in accordance with the following:

Bylaw 17672 June 27, 2016

- a. all required Landscaping shall be consistent with the relevant requirements of subsection 55 of this Bylaw; and
- b. notwithstanding 155.24(a), where primary vehicular access is from a Lane, General Site Landscaping shall be developed in accordance with the following:
 - i. one deciduous, one coniferous tree and four shrubs shall be required for each principal dwelling; and
 - ii. all applications for a Development Permit shall include a Site Plan that identifies:
 - A. the location, species and size of the required landscaping ; and
 - B. the proposed Landscaping and screening for any required Private Outdoor Amenity that does not have access from a Lane, Site Setback or passageway through a Garage.
- 29. The following minimum Private Outdoor Amenity Area regulations shall apply:
 - a. for Row Housing:
 - i. the Private Outdoor Amenity Area shall be permanently retained as open space, unencumbered by any buildings;
 - ii. a maximum of 50% of the required Private Outdoor Amenity Area, including a front veranda, may be located in the Front Setback provided that it is setback a minimum of 1.0 m from the Front Lot Line; and
 - a maximum of 50% of the required Private Outdoor Amenity Area may be provided above Grade, provided that it shall be at least 10 m² in area, with neither the width or depth less than 2.0 m.
 - b. for all other Uses:

- i. a minimum Private Outdoor Amenity Area of 45 m² per Dwelling shall be designated on the Site Plan;
- ii. the Private Outdoor Amenity Area shall be located immediately adjacent to, and with direct access from, the Dwelling it is intended to serve;
- iii. neither the width nor length of the Private Outdoor Amenity Area shall be less than 4.0 m;
- iv. the Private Outdoor Amenity Area may be located within a required Setback, other than a Front Setback; and
- v. the Private Outdoor Amenity Area shall be permanently retained as open space, unencumbered by any buildings.
- 30. Signs shall comply with the regulations found in Schedule 59A.

Bylaw 17403 October 19, 2015 Effective Date: February 1, 2016

- 31. Urban Outdoor Farms shall comply with Section 98 of this Bylaw.
- 32. Urban Gardens shall comply with Section 98 of this Bylaw.

160 (RF5) Row Housing Zone

Bylaw 15632 December 13, 2010

160.1 General Purpose

The purpose of this Zone is to provide for relatively low to medium density housing, generally referred to as Row Housing.

160.2 Permitted Uses

- 1. Limited Group Homes
- 2. Minor Home Based Business
- 3. Row Housing, on a Site of 1.4 ha or less
- 4. Semi-detached Housing, on a Site of 1.4 ha or less

Bylaw 17403 October 19, 2015 Effective Date: February 1, 2016

- 5. Urban Gardens
- 6. Fascia On-premises Signs

160.3 Discretionary Uses

- 1. Child Care Services
- 2. Garage Suites
- 3. Garden Suites
- 4. Group Homes

Bylaw 15953 November 13, 2012

- 5. Lodging Houses
- 6. Major Home Based Business
- 7. Religious Assembly
- 8. Residential Sales Centre
- 9. Row Housing, on a Site larger than 1.4 ha.
- 10. Semi-detached Housing, on a Site larger than 1.4 ha.
- 11. Secondary Suites, where developed within a Single Detached Housing form
- 12. Single Detached Housing
- 13. Stacked Row Housing, provided that each Dwelling has individual access to Grade

Bylaw 17403 October 19, 2015 Effective Date: February 1, 2016

- 14. Urban Outdoor Farms
- 15. Freestanding On-premises Signs
- 16. Temporary On-premises Signs

160.4 Development Regulations for Permitted and Discretionary Uses

Bylaw 16733 July 6, 2015

- 1. The maximum Density for Multi-unit Project Developments shall be 42 Dwellings/ha; provided that this shall be increased by 1 Dwelling/ha for every 6 required resident parking spaces and associated manoeuvring aisles which are provided underground, up to a maximum density of 54 Dwellings/ha. For the purpose of this clause, underground parking shall be covered so as to provide useful Site area that would not otherwise be available. Any projection above the Grade of the surface covering such parking shall be less than 1.0 m; shall not be located in a Front Yard; and, shall be integrated with the design of buildings and landscaping so as to be unobtrusive. The maximum Height shall not exceed 10.0 m nor 2½ Storeys.
- 2. Site Area and Site Dimensions for individual Dwellings shall be in accordance with Table 160.4(2).

Table 160.4(2) Site Area and Site Dime	nsions		
	Minimum	Minimum	Minimum
	Site Area ¹	Site Width	Site Depth ¹
(a) Row Housing internal Dwelling	150 m ²	5.0 m	30.0 m
(b) Row Housing end Dwelling	186 m ²	6.2 m	30.0 m
(c) Semi-detachedHousing, each Dwelling	210 m ²	6.7 m	30.0 m
(c) Stacked Row Housing Development	740 m ²	20.0 m	30.0 m

(d) Single Detached Housing with Lane access parking – outside the boundaries of	258 m2	8.6 m	30.0 m
the Mature Neighbourhhod Overlay (e) Single Detached Housing with Lane access parking – within the boundaries of	270 m2	9.0 m	30.0m
the Mature Neighbourhhod Overlay (f) Single Detached Housing with Front attached Garage	312 m2	10.4 m	30.0 m

1. <u>Note</u>: Exceptions may apply to Bare Land Condominium Units as part of a Multi-unit Project Development. See Section 160.4(16).

Bylaw 17062 July 6, 2015 Bylaw 16733 July 6, 2015

- 3. The maximum Height shall not exceed 10.0 m in accordance with Section 52.
- 4. The maximum total Site Coverage shall be:

Bylaw 16945 September 22, 2014

- a. for Multi-unit Project Developments 40% with a maximum of 28% for a principal building and a maximum of 12% for Accessory buildings. Where parking is provided underground or Garages are attached to or designed as an integral part of Dwellings, the maximum for principal buildings shall be 40%; or
- b. for lots not part of a Multi-unit Project Development, maximum Site Coverage shall be in accordance with Table 160.4(4):

Table 160.4(4) Max	imum Site C	overage – In	dividual Lots
	Principal Dwelling/ building	Accessory building	Principal building with attached Garage or where parking is provided underground ¹
(a) Row Housing – internal Dwelling	35%	20%	55%
(b) Row Housing – end Dwelling	28%	17%	45%
(c) Row Housing or Semi-detached Housing, or Single Detached Housing – corner Dwelling	28%	15%	40%
(d) Semi-detached Housing – internal (non Corner) Dwelling	30%	17%	45%
(e) Stacked Row Housing Development	28%	15%	40%
(f) Single Detached Housing – not a corner Dwelling	28%	15%	43%

The Front Setback shall be established on the following basis:

		5
	а.	a minimum of 5.5 m, where access to required off-street parking is provided to the rear or flanking part of the Lot except that it shall be:
	i.	a minimum of 3.0 m where a treed landscaped boulevard is provided;
	b.	a minimum of 5.5 m where a front attached Garage forms an integral part of the Dwelling, except in the case of a private roadway, the minimum shall be 6.0 m; or
	C.	notwithstanding 160.4(5) (a) and (b), the Development Officer, having regard for the siting and appearance of adjoining residences and other residences within the block face, may increase the Front Yard requirement to improve sunlight exposure, views, privacy and to add general interest to the streetscape.
Bylaw 15735 June 20, 2011		
6.		inimum Rear Setback shall be 7.5 m, except the Rear Setback may be d to 5.5 m where an attached rear Garage is provided.
Bylaw 15735 June 20, 2011 ד	Minim	in Side Setheske shall be provided, on the following basic.
7.		um Side Setbacks shall be provided, on the following basis:
	а.	1.2 m except where the Side Yard abuts a flanking roadway;
	b.	4.5 m where the Side Yard abuts a flanking public roadway other than a Lane, except that this may be reduced to 3.0 m where:
		 there is a treed landscaped boulevard along the flanking roadway;
		ii. the depth of the Side Setback would be consistent with other development on the flanking block face; and
		iii. the flanking side of the building is not a Blank Wall, and is articulated through architectural elements such as recesses or projections, including but not limited to, windows, a side entrance, a porch, or other architectural element that would be compatible with adjacent development; or
Bylaw 16945	2014	
September 22, 2	C.	in the case of Multi-unit Project Developments, as prescribed in 160.4(14).
8.	-	ation Space shall be provided in accordance with Section 48 of this except that it shall not be required:
Bylaw 15735 June 20, 2011 Bylaw 16945 September 22, 2	2014	
,	а.	between a Garage Suite or a Garden Suite and the associated principal Dwelling on the same Site; or
	b.	where side walls of abutting buildings face each other and habitable windows are not located directly opposite each other, such that privacy is not impacted and:

Bylaw 15735 June 20, 2011

5.

- i. in the case of Dwellings on separate Sites, each development complies with the minimum Side Setback requirements for each welling;
- ii. in the case of Dwellings on the same Site, the separation distance between Dwellings is at least equal to the total of the minimum Side Setback requirements for both Dwellings.
- 9. Minimum Private Outdoor Amenity Areas, shall be provided as follows:
 - a. a minimum of 30 m2 per Dwelling unit, at Grade, shall be provided;
 - b. the Outdoor Amenity Area shall be permanently retained as open space, unencumbered by an Accessory building or future additions; and
 - c. notwithstanding Sections 46 and 47 of this Bylaw and 160.4(9)(a) above, where a rear attached Garage is provided and where:
 - a minimum outdoor communal recreational space of not less than 50 m2 is provided in accordance with 160.4(10) below, whether or not the development has Frontage on a public roadway and whether or not the development has less than 20 Dwellings; or
 - ii. a public Park is adjacent to the Dwelling or where the Dwelling is not separated from the Park by a roadway, other than a Lane;

Bylaw 17727 August 22, 2016

- A. a maximum of 50 percent of the required minimum Private Outdoor Amenity Area may be provided in the Front Yard, provided that the Private Amenity Area is setback a minimum of 1.0 m from the Front Property Line. In this case, this area shall be defined either through a decorative Fence, or through landscaped elements such as hedges;
- B. a maximum of 50 percent of the required Private Outdoor Amenity Area may be provided above Grade, provided that it shall be at least 10 m2 in area, with neither the width nor the depth less than 2.0 m.
- Except for developments where all Dwellings have Frontage on a public roadway, or those which contain less than 20 Dwellings, a minimum of 2.5 m2 of Amenity Area per Dwelling shall be provided as outdoor communal recreational space, and be aggregated into areas of not less than 50 m2.
- 11. Dwellings shall be Family Oriented, in accordance with the requirements of this Bylaw.
- 12. Maintenance and/or drainage and utility easement(s) may be required between abutting buildings and/or through private yards of one or more Dwellings to ensure adequate access for property, drainage and utility maintenance.
- 13. Where detached rear parking Garages are developed, the maximum width of the building containing the Garage(s) shall not exceed:

- a. 24 m, provided that the building does not contain more than four separate Garages, outside of the boundaries of the Mature Neighbourhood Overlay (MNO), unless exempted under subsection 160.4(16)(b) of this Zone; or
- b. 12 m, provided that the building does not contain more than two separate Garages, within the boundaries of the Mature Neighbourhood Overlay (MNO).
- 14. Notwithstanding the other regulations of this Zone, where a Multi-unit Project Development abuts a Site zoned to allow Single Detached Housing as a Permitted Use or the RF5 Row Housing Zone, the following regulations shall apply along the said property line:

Bylaw 15735 June 20, 2011

- a. a minimum Setback of 7.5 m shall be required. The Development Officer may reduce this Setback to a minimum of 3.0 m only where the proposed façade is a flanking wall and an acceptable landscaped buffer is provided;
- b. no outdoor parking, garbage collection, outdoor amenity areas, or outdoor storage areas shall be developed within 3.0 m;

Bylaw 17062 July 6, 2015 Bylaw 17727 August 22, 2016 C.

- a solid screen Fence, 1.83 m in Height, shall be installed, except along common flanking Front Yard boundaries;
- d. design techniques including, but not limited to, the use of sloped roofs, variations in building Setbacks and articulation of building façades, shall be employed in order to minimize the perception of massing of the building when viewed from adjacent residential areas and roadways;
- e. building finishes shall be compatible with the exterior finishing materials and colours typical of adjacent development; and
- f. the Development Officer may require information regarding the location of windows and Amenity Areas on adjacent properties, to ensure the windows or Amenity Areas of the proposed development are placed to minimize overlook into adjacent properties.
- 15. No outdoor parking, trash collection or outdoor storage areas shall be developed within 3.0 m of any property line that abuts a Site zoned to allow Single Detached Housing as a Permitted Use.
- 16. Notwithstanding the other regulations in this Zone, in the case of Multi-unit Project Developments:
 - a. the minimum Site Area and Site Depth for individual Dwellings that are Bare Land Condominium Units may be reduced, provided that the density of the development does not exceed the density as prescribed in subsection 160.4(1) of this Zone;
 - b. a building containing a rear detached Garages may exceed the maximum width and total number of Garages allowed as specified under subsection 160.4(13)(a)of this Zone, outside the boundaries of

the Mature Neighbourhood Overlay (MNO).

- 17. Except where modified through the regulations in this Zone:
 - a. Single Detached Housing with rear access parking in this Zone shall be developed in accordance with the provisions of the (RPL) Planned Lot Residential Zone;
 - b. Single Detached Housing with front attached Garages shall be developed in accordance with the provisions of the (RSL) Residential Small Lot Zone; and
 - c. Semi-detached Housing, Secondary Suites, Garage Suites and Garden Suites in this Zone shall be developed in accordance with the provisions of the (RF4) Semi-detached Housing Zone.
- 18. Signs shall comply with the regulations found in Schedule 59A.

Bylaw 15953

November 13, 2012

19. Limited Group Homes, Group Homes, and Lodging Houses shall comply with Section 96 of this Bylaw.

Bylaw 16271

- March 18, 2013
 - 20. Each Dwelling within Semi-detached Housing and Row Housing shall be individually defined through a combination of architectural features that may include variations in the rooflines, projection or recession of the façade, porches or entrance features, building materials, or other treatments.
 - 21. On Corner Sites the façades of a principal building abutting the Front Lot Line and flanking Side Lot Line shall use consistent building materials and architectural features, and shall include features such as windows, doors, or porches.
 - 22. Row Housing shall not repeat the same architectural features more than six times on a block face.

Bylaw 17727

- August 22, 2016
 - 23. Site design for Row Housing developments of six or more attached Dwellings shall include entry transitions such as steps, decorative Fences, gates, hedges, low walls, and planting beds in the Front Yard.
 - 24. Each Dwelling that has direct access to Grade shall have an entrance door or entrance feature facing a public roadway, other than a Lane. On Corner Sites, the entrance door or entrance feature may face either the Front Lot Line or the flanking Side Lot Line.

Bylaw 17403 October 19, 2015 Effective Date: Febru

- Effective Date: February 1, 2016
 - 25. Urban Outdoor Farms shall comply with Section 98 of this Bylaw.
 - 26. Urban Gardens shall comply with Section 98 of this Bylaw.

165 (UCRH) Urban Character Row Housing Zone

Bylaw 15632 December 13, 2010

165.1 General Purpose

The purpose of this Zone is to provide for medium density Row Housing in a manner that is characteristic of urban settings and can include more intensive development in the form of, but not limited to, smaller yards, greater Height, orientation to a public street, and greater attention to architectural detail. This Zone is intended as a transition zone between low and higher density housing.

165.2 Permitted Uses

- 1. Limited Group Homes
- 2. Minor Home Based Business
- 3. Row Housing, except those with a rear attached Garage in neighbourhoods located within the boundaries of the Mature Neighbourhood Overlay
- 4. Semi-detached Housing

Bylaw 17403 October 19, 2015 Effective Date: February 1, 2016

- 5. Urban Gardens
- 6. Fascia On-premises Signs

165.3 Discretionary Uses

- 1. Child Care Services
- 2. Group Homes

Bylaw 15953

November 13, 2012

- 3. Lodging Houses
- 4. Major Home Based Business
- 5. Residential Sales Centre
- 6. Row Housing with a rear attached Garage in neighbourhoods located within the boundaries of the Mature Neighbourhood Overlay
- 7. Stacked Row Housing

Bylaw 17403 October 19, 2015 Effective Date: February 1, 2016

- 8. Urban Outdoor Farms
- 9. Freestanding On-premises Signs
- 10. Temporary On-premises Signs

165.4 Development Regulations for Permitted and Discretionary Uses

- 1. Density Regulations
 - a. In the case of lotted subdivisions on Sites 1,700 m2 or smaller,

Density shall be determined by individual Site Area regulations for individual Dwellings as indicated in Table 165.4(2).

- b. In the case of lotted subdivisions with a Site Area exceeding 1,700 m2, and in the case of Multi-unit Project Developments not served by a private roadway, the density shall be a minimum of 35 Dwellings/hectare, to a maximum of 63 Dwellings/hectare.
- c. In the case of Multi-unit Project Developments served by a private roadway, the density shall be a minimum of 30 Dwellings/hectare, to a maximum of 54 Dwellings/ha with a private, shared common roadway.
- 2. Site Area, Site dimensions, building Height shall be in accordance with Table 165.4(2).

Bylaw 16733 Julv 6, 2015

Table 165.4(2) Site A Building Height	rea, site Dime	nsions		
	(i) minimum Site Area ¹	(ii) minimum Site Width	(iii) minimum Site Depth ¹	(iv) maximum building Height
(a) Row Housing internal Dwelling	150 m ²	5.0 m	30.0 m	12.0 m
(b) Row Housing end Dwelling	186 m ²	6.2 m	30.0 m	12.0 m
(c) Semi-detached Housing, per Dwelling	210 m ²	6.7 m	30.0 m	12.0 m
(d) Stacked Row Housing Development	740 m ²	20.0 m	30.0 m	12.0 m

<u>Note</u>: exceptions may apply to Bare Land Condominium Units as part of a Multi-unit Project Development. See Section 165.5.

Bylaw 15735 June 20, 2011

3. Front Setbacks shall be in accordance with Table 165.4(3).

Table 165.4(3) Front Setback Regulations				
	(a) rear Lane a	ccess	(b) no rear La	ane access
	(i) Treed Landscaped	(ii) No Treed	(iii) front atta	ached Garage
	Boulevard	Landscaped Boulevard	A. public roadway	B. private roadway
Front Setback, subject to 165.4(4)	3.0 m minimum 6.0 m maximum	4.5 m minimum 6.0 m maximum	5.5 m minimum 6.5 m maximum	6.0 m minimum 6.5 m maximum

Bylaw 15735

June 20, 2011

4. Notwithstanding Table 165.4(3), the Development Officer, having regard for the siting and appearance of adjoining residences and other residences within the block face, may increase the Front Setback requirement to improve

sunlight exposure, views, privacy and to add general interest to the streetscape.

Bylaw 15735 June 20, 2011

5. Side Setback shall be in accordance with Table 165.4(5).

Table 165.4	4(5) Minimu	m Side Setba	ck Regulations		
	(i) Side Setback building up	(ii) Side Setback – building exceeding two Storeys, not to exceed or		(iii) Side Setback – flanking public roadway	
	to two Storeys, not to exceed 8.6 m in Height ¹	8.6 m in Heic (A) internal Side Setback	(B) Side Setback abutting a Zone with Single Detached as Permitted Use or RF5 Row Housing Zone ¹	(A) Without Treed Landscaped Boulevard	(B) With Treed Landscaped Boulevard, subject to 165.4(6)
(a) Side Setback	1.2 m	2.2 m	3.0 m	4.5 m	3.0 m
(b) Option to (a) above: Side Setback and Stepback option	1.2 m first two Storeys not to exceed 8.6 m in Height	1.2 m first two Storeys up to 8.6 m in Height plus 1.0 m Stepback above two Storeys or exceeding 8.6 m in Height	1.2 m first two Storeys up to 8.6 m in Height plus 1.8 m Stepback above two Storeys or exceeding 8.6 m in Height	4.5 m	3.0 m

 <u>Note</u>: Increased Setback requirement applies to Multi-unit Project Developments, whether or not the Height exceeds two Storeys, in accordance with 160.4(14) of the RF5 Row Housing Zone

Bylaw 15735 June 20, 2011

une 20, 201 6.

- Notwithstanding 165.4(5)(a)(ii) in Table 165.4(5), a reduced Side Setback flanking a Public Roadway shall be allowed where:
 - a. the depth of the Side Setback would be consistent with other development on the flanking block face; and
 - b. the flanking side of the building is not a Blank Wall, and is articulated through architectural elements such as recesses or projections, including but not limited to, windows, a side entrance, a porch, or other architectural element that would be compatible with adjacent development.

Bylaw 15735 June 20, 2011

7. Rear Setback shall be in accordance with Table 165.4(7).

Table 165.4	4(7) Minim	um Rear Se	tback Regulations	
	(a) Rear Setback	(b) Rear Setback – Corner Lot	(c) Rear Setback – with attached rear Garage ¹	(d) Rear Setback in neighbourhoods located within, or abutting, a Site within, the Mature Neighbourhood Overlay (except with an attached rear Garage, where (c) applies)
Rear Setback	7.5 m	4.5 m	5.5 m	30% of lot depth

1. <u>Notes</u>:

- a. Row Housing with a rear attached Garage: this Use is a Discretionary Development in neighbourhoods located within the boundaries of the Mature Neighbourhood Overlay.
- b. Increased Setback requirement applies to Multi-unit Project Developments, whether or not the Height exceeds two Storeys, in accordance with 160.4(14) of the RF5 Row Housing Zone.
- 8. Site Coverage shall be in accordance with Table 165.4(8).

Table 165.4(8) Site Coverage	Regulations		
Site Coverage – Individual Units			
	(i) Principal Dwelling/ building	(ii) Accessory building	(iii) Principal building with attached Garage or where parking is provided below Grade
(a) Row Housing – internal Dwelling	35%	20%	55%
(b) Row Housing – end Dwelling	28%	17%	45%
(c) Row Housing or Semi- detached Housing – corner Dwelling	28%	15%	40%
(d) Semi-detached Housing – internal (non corner) Dwelling	30%	17%	45%
(e) Stacked Row Housing Development	28%	15%	40%

Site Coverage – Multi-unit Project Developments	Site Coverage for Project Site
(f) Bare Land Condominium Projects	The Development Officer will calculate Site Coverage for individual Units at the standards indicated in Table 165.4(5)(a) to (e) above.
(g) Standard Condominium Project (not Bare Land)	The Development Officer will calculate on a project basis: the maximum total shall not exceed 40%, with maximum of 28% for the principal buildings and 15% for Accessory buildings. Where parking is provided in an attached Garage, or parking is provided below Grade, the maximum for the principal building shall be 40%.

9. On-Site parking shall be accessed from a rear or side Lane only, in accordance with subsection 165.4(10), except as follows:

- a. where there is no Lane access, parking may be located at the rear of the building, provided that where three or more Dwellings are attached, access from the public roadway shall be via a single common driveway;
- b. where there is no Lane access and the Dwelling has a width of 6.5 m or greater, a front attached Garage may be developed in accordance with subsection 165.4(11);
- c. notwithstanding 165.4(9)(a) and (b) above, in no case shall parking be accessed directly from a collector roadway, or accessed via the front of lots or Dwellings that front onto a road located directly across from or adjacent to a school or public park Site.
- 10. Where the required off-street parking spaces are located at the rear of any Dwelling the following requirements apply:

Bylaw 16312 January 21, 2013 Bylaw 17973 April 24, 2017

- a. one Garage, or Site for one Garage shall be clearly demarcated both on the Site and on the plan accompanying any application for a principal building, located in accordance with the regulations of this Bylaw. A Hardsurfaced Walkway is required between the Garage or Garage Site and an entry to the Dwelling;
- b. where detached rear parking Garages are developed, the maximum width of the building containing the Garage(s) shall not exceed:
 - i. 24 m, provided that the building does not contain more than four separate Garages, outside of neighbourhoods located within the boundaries of the Mature Neighbourhood Overlay (MNO), unless exempted under subsection 165.5(5) of this Zone;
 - ii. 12 m, provided that the building does not contain more than two separate Garages, in neighbourhoods located within the boundaries of the Mature Neighbourhood Overlay (MNO);"
- c. parking area shall be developed in accordance with the following:

Bylaw 16312 January 21, 2013

- i. where no Garage is developed, a Hardsurfaced parking area to accommodate required parking to a minimum depth of 4.88 m, and otherwise in accordance with the requirements of subsection 54.2 and Schedule 55.4 of this Bylaw, shall be constructed at the rear of each Lot;
- Tandem parking shall be allowed in accordance with Section 54.2 Schedule 1, provided that at least one tandem parking space has a minimum depth of 5.5 m;
- Such Hardsurfaced parking area shall include an underground electrical power connection with outlet on a post 1.0 m in Height, located within 1.0 m of the parking area.
- 11. Where a front attached Garage is allowed in accordance with subsection 165.4(9)(b), it shall be developed in accordance with the following regulations:
 - a. the width of the Garages shall be developed in accordance with Table 165.4(11):

Table 165.4(11) Maximum	Table 165.4(11) Maximum Front or Side Garage widths		
Width of front of DwellingMaximum width front or side attacheat ground-level:Garage			
(i) ≥ 6.5m < 8.0 m	3.7 m, except that it may be increased, provided that it does not exceed 50 percent of the width of the front of the Dwelling		
(ii) ≥ 8.0m < 9.2 m	4.2 m, provided that it does not to exceed 50 percent of the width of the front of the Dwelling		
(iii) ≥ 9.2 m	6.0 m, provided that it does not to exceed 45 percent of the width of the front of the Dwelling		

- b. the Garage may protrude a maximum of 1.5 m beyond the front wall of the Dwelling and a maximum of 1.5 m beyond the front entry, or, where there is a front porch, a maximum of 1.5 m beyond the extent of the front porch;
- c in the case of a side attached Garage, the Garage may protrude a maximum of 1.5 m beyond the side wall of the Dwelling;
- d. the maximum Height of a front or side attached Garage Door shall be 2.45 m.
- e. front attached Garages must be designed such that the Garage is attached to a shared common wall and includes adjoining shared driveway aprons, unless, in the case of a Row Housing or Stacked Row Housing end unit, the abutting Dwelling already has a driveway shared with another abutting Dwelling;

Bylaw 17973 April 24, 2017

- f.
- driveway widths, including abutting Walkways, shall be no wider than

the width of the Garage, and subject to the following additional limitations:

- i. single wide Garage: the width of the driveway including abutting Walkway where it meets a public or private roadway shall not exceed 3.1 m;
- ii. double Garage: the width of the driveway including abutting Walkway where it meets a public or private roadway shall not exceed 5.2 m.
- 12. Separation Space shall be provided in accordance with Section 48 of this Bylaw, except that Separation Space shall not be required where side walls of abutting buildings face each other and habitable windows are not located directly opposite each other, such that privacy is not impacted and:
 - a. in the case of Dwellings on separate Sites, each development complies with the minimum Side Yard requirements for each Dwelling;
 - b. in the case of Dwellings on the same Site, the total separation distance between Dwellings is the total of the minimum Side Yard requirements for both Dwellings.
- 13. Minimum Private Outdoor Amenity Areas, at Grade, directly accessible to each Dwelling, shall be provided in accordance with Section 47 of this Bylaw, and as follows:
 - a. Row Housing Dwelling: 30 m2 per Dwelling;
 - b. Stacked Row Housing Dwelling: 30 m2 per Dwelling with livable floor space on the first floor; 15 m2 per Dwelling with all livable floor space contained above the first floor;
 - c. Semi-detached Housing Dwelling: 45 m2 per Dwelling;
 - d. the Outdoor Amenity Area shall be permanently retained as open space, unencumbered by an Accessory building or future additions;
 - e. notwithstanding the above and Sections 46 and 47 of this Bylaw, in the case of a Row Housing Dwelling with a rear attached Garage:

Bylaw 17727 August 22, 2016

- a maximum of 50 percent of the required Private Outdoor Amenity Area may be located within the Front Yard, including a front veranda, provided that it is setback a minimum of 1.0 m from the Front Property Line. In this case, this area shall be defined either through a decorative Fence, or through landscaped elements such as planters, hedges and hard and soft surface treatments;
- ii. a maximum of 50 percent of the required Private Outdoor Amenity Area may be provided above Grade, provided that it shall be at least 10 m2 in area, with neither the width nor the depth less than 2.0 m.
- 14. Site Landscaping shall be developed in accordance with the following:
 - a. Row Housing, Stacked Row Housing attached horizontally (front to back as well as to the side) and Semi-detached Housing: one deciduous tree or one coniferous tree, and two shrubs shall be

required in the Front Yard of each Dwelling, except where the Front Yard is 4.5 m or less, and a Treed Landscaped Boulevard is provided in accordance with Table 165.4(3), the tree may be placed within the rear or Side Yard, rather than the Front yard;

Stacked Row Housing attached vertically (two deep, where Dwellings are placed over others): one deciduous tree or one coniferous tree, and two shrubs shall be required for each 6 m of linear Site Frontage, except where the Front Yard is 4.5 m or less, and a Treed Landscaped Boulevard is provided in accordance with Table 165.4(3), the trees may be placed within the rear or Side Yard, as applicable, rather than the Front yard;

Bylaw 17672 June 27, 2016

- c. all applications for a Development Permit shall include a Landscape Plan in accordance with the requirements of subsection 55.4 of this Bylaw that identifies the location, species and size of Landscaping required in subsection 165.4(14)(a) or (b) as applicable; and
- d. all required Landscaping shall comply with the relevant requirements of Section 55 of this Bylaw.

Bylaw 17403 October 19, 2015 Effective Date: February 1, 2016

- 15. Urban Outdoor Farms shall comply with Section 98 of this Bylaw.
- 16. Urban Gardens shall comply with Section 98 of this Bylaw.

165.5 Multi-unit Project Development Regulations

Where a Multi-unit Project Development is proposed within this Zone, it must adhere to all the regulations in the following subsection, as well as all other regulations within this Zone, unless exempted within this subsection, as follows.

- 1. All Dwellings must front onto a public roadway.
- 2. Notwithstanding Table 165.4(2), the minimum Site Area for individual Bare Land Condominium Units may be reduced, provided that the Multi-unit Project Development complies with the density regulations contained in subsection 165.4(1) of this Zone.
- 3. Notwithstanding Table 165.4(2), the minimum Site Depth may be reduced to not less than 22.5 m for Bare Land Condominium Units.

Bylaw 15735 June 20, 2011

> 4. Notwithstanding the Setback regulations of this Zone, where a Multi-unit Project Development abuts a Site Zoned to allow Single Detached Housing as a Permitted Use, or the RF5 Row Housing Zone, any increased Setback requirements in subsection 160.4(14) of the RF5 Zone shall apply.

Bylaw 17727 August 22, 2016

> 5. Where a Multi-unit Project Development abuts a Site zoned to allow Single Detached Housing as a Permitted Use or the RF5 Row Housing Zone, a solid screen fence, a minimum of 1.83 m in Height, shall be installed along all shared property lines, except for common flanking Front Yard boundaries.

- 6. Notwithstanding Section 165.4(10)(b)(i), a building containing rear detached Garages may exceed the maximum width and total number of Garages specified outside of the boundaries of the Mature Neighbourhood Overlay (MNO).
- 7. Notwithstanding Section 165.4(14), the Landscape Plan shall address the entire Multi-unit Site Project Development, including individual Bare Land Condominium Units and common areas in accordance with the regulations of Section 55 of this Bylaw.

165.6 Additional Regulations for Specific Uses

- 1. Row Housing, Stacked Row Housing and Semi-detached Housing shall be developed in accordance with the following regulations:
 - each Dwelling shall have individual front door access to a public roadway, except in the case of Stacked Row Housing access to Dwellings above the first Storey may be shared by two Dwellings;
 - b. each Dwelling shall be oriented toward the street such that front and flanking facades and yards include design elements such as windows, covered porches, varied building articulation and landscaping as the dominant elements facing the public streetscape;

Bylaw 17727 August 22, 2016

C.

a transition area between the public street and semi-private area in front of dwellings should be defined using landscape features such as decorative Fencing, change in Grade, shrub beds or rock gardens and/or built elements such as stairs, private entrance features and verandas or porches;

Bylaw 15735 June 20, 2011

- d. notwithstanding subsection 44(1)(a) of this Bylaw, unenclosed steps leading to a front entry way may project into a Front Setback, up to the Front Lot Line.
- 2. Row Housing and Stacked Row Housing shall be developed in accordance with the following regulations:
 - a. the maximum width of the front façade of a building containing Row Housing shall be 48 m, with no more than eight attached Dwellings along any one block face;
 - b. the maximum width of the frontage of the front façade of a building containing Stacked Row Housing shall be 48 m;
 - c. a generally similar unit form and design shall not be repeated more than six times on a block face;
 - d. design techniques including, but not limited to, the use of sloped roofs, variations in building Setbacks, articulation of building façades, and varied architectural designs shall be employed in order to minimize the perception of massing of the building when viewed from adjacent residential areas and roadways;
 - e. building finishes shall be compatible with the exterior finishing materials and colours typical of adjacent development;

- f. maintenance and/or drainage and utility easement(s) may be required between abutting buildings and/or through private yards of one or more Dwellings to ensure adequate access for property, drainage and utility maintenance.
- 3. Semi-detached Housing shall be developed in accordance with the following regulations:
 - Dwellings within a single building may include symmetrical and asymmetrical designs, provided that a consistent architectural style applies to both Dwellings;
 - b. where there are more than two buildings along a block face, design elements such as varied roof lines, articulation of building facades, and variations of window and door treatments shall be employed so as to prevent more than two identical building facades.
- 4. Signs shall comply with the regulations found in Schedule 59A.

Bylaw 15953

November 13, 2012

5. Limited Group Homes, Group Homes, and Lodging Houses shall comply with Section 96 of this Bylaw.

170 (RF6) Medium Density Multiple Family Zone

170.1 General Purpose

Bylaw 16733 July 6, 2015

The purpose of this Zone is to provide for medium density housing, where some units may not be at Grade.

170.2 Permitted Uses

- 1. Limited Group Homes
- 2. Minor Home Based Business
- 3. Stacked Row Housing, including Row Housing, Semi-detached Housing and Duplex Housing, on a Site 1.4 ha or less

Bylaw 17403 October 19, 2015 Effective Date: February 1, 2016

- 4. Urban Gardens
- 5. Fascia On-premises Signs

170.3 Discretionary Uses

- 1. Child Care Services
- 2. Fraternity and Sorority Housing, where lawfully existing on a site within the Garneau Area Redevelopment Plan area at the effective date of Bylaw 6220

Bylaw 14750 December 12, 2007

3. Garage Suites

Bylaw 15036 February 2, 2009

- 4. Garden Suites
- 5. Group Homes

Bylaw 15953 November 13, 2012

- 6. Lodging Houses
- 7. Major Home Based Business

Bylaw 17831 November 28, 2016

- 8. Personal Service Shops and Convenience Retail Stores, when designed as an integral and secondary component of a residential development
- 9. Religious Assembly
- 10. Residential Sales Centre
- 11. Secondary Suites, where developed within a Single Detached House
- 12. Single Detached Housing
- 13. Stacked Row Housing, including Row Housing, Semi-detached Housing and Duplex Housing, on a Site larger than 1.4 ha

Bylaw 17403 October 19, 2015 Effective Date: February 1, 2016

- 14. Urban Outdoor Farms
- 15. Freestanding On-premises Signs
- 16. Temporary On-premises Signs

170.4 Development Regulations for Permitted and Discretionary Uses

Bylaw 15735 June 20, 2011 Bylaw 16733 July 6, 2015

1. The maximum Density shall be 80 Dwellings/ha; provided that this shall be increased by one Dwelling/ha for every six required resident parking spaces and associated manoeuvring aisles which are provided underground, up to a maximum density of 105 Dwellings/ha. For the purpose of this clause, underground parking shall be covered so as to provide useful Site area that would not otherwise be available. Any projection above Grade of the surface covering such parking shall be less than 1.0 m; shall not be located in a Front Yard; and shall be integrated with the design of buildings and landscaping so as to be unobtrusive.

Bylaw 16733 July 6, 2015 2.

The maximum Height shall not exceed 14.5 m for flat, mansard and gambrel roofs, or 16.0 m for a roof type with a pitch of 4/12 (18.4 degrees) or greater, in accordance with Section 52.

Bylaw 16733 July 6, 2015

3. The maximum total Site Coverage shall be 40%, with a maximum of 28% for

a principal building and a maximum of 12% for Accessory buildings. Where parking is provided underground or Garages are attached or designed as an integral part of Dwellings, the maximum for principal buildings shall be 40%.

Bylaw 15735 June 20, 2011 4.

The minimum Front Setback shall be 6.0 m.

Bylaw 15735 June 20, 2011

5.

The minimum Rear Setback shall be 7.5 m.

Bylaw 15735 June 20, 2011

6. Minimum Side Setback of 1.0 m for each Storey or partial Storey shall be provided, except that a total of at least 2.0 m shall be provided in all cases. A Side Yard shall be not less than 4.5 m where it abuts a flanking public roadway, other than a Lane.

Bylaw 14750 December 12, 2007 Bylaw 15036 February 2, 2009

- 7. Separation Space shall be provided in accordance with Section 48 of this Bylaw, except that it shall not be required between a Garage Suite or a Garden Suite and the associated principal Dwelling on the same Site.
- 8. Minimum Private Outdoor Amenity Area of 30 m² per Dwelling for Dwellings any part of which is contained in the lowest Storey, and 15 m² per Dwelling for Dwellings no part of which is contained in the lowest Storey shall be provided.
- 9. Except for developments where all Dwellings have Frontage on a public roadway, or those that contain less than 20 Dwellings, a minimum of 2.5 m² of Amenity Area per Dwelling shall be provided and be developed as communal recreational space and be aggregated into areas of not less than 50 m².

Bylaw 16126

June 18, 2012

10. Dwellings shall be Family Oriented, in accordance with the requirements of the definition within this Bylaw.

Bylaw 15359 March 23, 2010 Bylaw 16733 July 6, 2015

11. Notwithstanding the other regulations of this Zone, where any building exceeds 10.0 m in height, or is a Multi-unit Project Development, and abuts a Site zoned to allow Single Detached Housing as a Permitted Use, or the RF5 Row Housing Zone, the following regulations shall apply along the said property line:

Bylaw 15735 June 20, 2011

- a. a minimum Setback of 7.5 m shall be required. The Development Officer may reduce this Setback to a minimum of 3.0 m only where the proposed façade is a flanking wall and an acceptable landscaped buffer is provided;
- b. no outdoor parking, garbage collection, common amenity areas, or

outdoor storage areas shall be developed within 3.0 m;

Bylaw 17062 July 6, 2015 Bylaw 17727 August 22, 2016

- c. a solid screen Fence, 1.83 m in Height, shall be installed along all shared property lines, except along flanking Front Yard boundaries;
- design techniques including, but not limited to, the use of sloped roofs, variations in building Setbacks and articulation of building façades, shall be employed in order to minimize the perception of massing of the building when viewed from adjacent residential areas and roadways;
- e. building finishes shall be compatible with the exterior finishing materials and colours typical of adjacent development;
- f. The Development Officer shall require information regarding the location of windows and Amenity Areas on adjacent properties to ensure the windows or Amenity Areas of the proposed development are placed to minimize overlook into adjacent properties.
- 12. Signs shall comply with the regulations found in Schedule 59A.

Bylaw 15359

- March 23, 2010
 - 13. Notwithstanding the other regulations in this Zone, Single detached Housing in this Zone shall be developed in accordance with the provisions of the RF1 Zone, and Duplex and Semi-detached Housing, Secondary Suites, Garage Suites and Garden Suites in this Zone shall be developed in accordance with the provisions of the RF4 Zone.

Bylaw 15953

November 13, 2012

14. Fraternity and Sorority Housing, Limited Group Homes, Group Homes, and Lodging Houses shall comply with Section 96 of this Bylaw.

Bylaw 17403 October 19, 2015 Effective Date: February 1, 2016

15. Urban Gardens shall comply with Section 98 of this Bylaw.

170.5 Additional Development Regulations for Discretionary Uses

Bylaw 14750 December 12, 2007 Bylaw 15036 February 2, 2009 Bylaw 15359 March 23, 2010

- 1. The following regulations shall apply to Personal Service Shops and Convenience Retail Stores developments:
 - a. the total Floor Area of these Uses on any Site shall not exceed 275 $m^{2}; \\ and$
 - b. these Uses shall not be permitted in any freestanding structure separate from a structure containing Residential Uses. Their principal entrance shall be a separate, outside entrance.

Bylaw 17403 October 19, 2015 Effective Date: February 1, 2016

2. Urban Outdoor Farms shall comply with Section 98 of this Bylaw.

210 (RA7) Low Rise Apartment Zone

210.1 General Purpose

To provide a Zone for Low Rise Apartments.

210.2 Permitted Uses

Bylaw 15998 August 27, 2012

1. Apartment Housing

Bylaw 15953 November 13, 2012

- 2. Group Homes
- 3. Limited Group Homes

Bylaw 15953 November 13, 2012

- 4. Lodging Houses
- 5. Minor Home Based Business
- 6. Row Housing
- 7. Stacked Row Housing

Bylaw 17403 October 19, 2015 Effective Date: February 1, 2016

- 8. Urban Gardens
- 9. Fascia On-premises Signs
- 10. Projecting On-premises Signs

210.3 Discretionary Uses

Bylaw 15998 August 27, 2012

- 1. Child Care Services
- 2. Convenience Retail Stores
- 3. Conversion of Single Detached, Semi-detached and Duplex Dwellings to Professional, Financial and Office Support Services
- 4. Duplex Housing
- 5. Fraternity and Sorority Housing

Bylaw 14750

December 12, 2007

6. Garage Suites

Bylaw 15036 February 2, 2009

- 7. Garden Suites
- 8. Health Services
- 9. Major Home Based Business
- 10. Personal Service Shops
- 11. Religious Assembly
- 12. Residential Sales Centre
- 13. Secondary Suites
- 14. Semi-detached
- 15. Single Detached Housing

Bylaw 17403 October 19, 2015 Effective Date: February 1, 2016

- 16. Urban Outdoor Farms
- 17. Freestanding On-premises Signs
- 18. Temporary On-premises Signs

210.4 Development Regulations for Permitted and Discretionary Uses

- 1. The maximum Density shall be 125 Dwellings/ha.
- 2. The minimum Site Area shall be 800 m^2 .
- 3. The minimum Site Width shall be 20.0 m.

Bylaw 13117 July 8, 2002 Bylaw 16733 July 6, 2015

- 4. The maximum Height shall not exceed 14.5 m for flat, mansard and gambrel roofs, or 16.0 m for a roof type with a pitch of 4/12 (18.4 degrees) or greater, in accordance with Section 52.
- 5. The maximum Floor Area Ratio shall be 1.3. The maximum Floor Area Ratio may be increased to 1.4 when underground parking is provided. In such a case, the application will be a Discretionary Development.

Bylaw 15735 June 20, 2011

The minimum Front Setback shall be 6.0 m.

Bylaw 15735 June 20, 2011

6.

7. The minimum Rear Setback shall be 7.5 m.

Bylaw 15735 June 20, 2011

8. The minimum Side Setback shall be 1.0 m for each Storey or partial Storey, except that a total of at least 2.0 m shall be provided in all cases. A Side Setback shall be not less than 4.5 m when it abuts a flanking public roadway

other than a Lane.

Bylaw 14750 December 12, 2007 Bylaw 15036 February 2, 2009 Bylaw 15998 August 27, 2012

- 9. Separation Space shall be provided in accordance with Section 48 of this Bylaw, except that it shall not be required where side walls of abutting buildings face each other and habitable windows are not located directly opposite each other, such that privacy is not impacted and:
 - a. in the case of buildings on separate Sites, each development complies with the Setback requirements for the building;
 - b. in the case of buildings on the same Site, the separation distance between buildings is at least equal to the total of the minimum Side Setback requirements for both buildings.
- 10. A minimum Amenity Area of 7.5 m² per Dwelling shall be provided.

Bylaw 15359 March 23, 2010 Bylaw 17062 July 6, 2015 Bylaw 16733 July 6, 2015

11. Notwithstanding the other regulations of this Zone, where any building exceeds 10.0 m in Height, or is a Multi-unit Project Development, and abuts a Site zoned to allow Single Detached Housing as a Permitted Use, or the RF5 Row Housing Zone, the following regulations shall apply along the said property line:

Bylaw 15735 June 20, 2011

a.

Bylaw 17062 July 6, 2015 Bylaw 16733 July 6, 2015

- a minimum Setback of 7.5 m shall be required except that:
 - i. where a building exceeds 10.0 m in Height, the portion of the building exceeding the said Height shall have a minimum 10.0 m Stepback from the property line;
 - the Development Officer may reduce this Setback to a minimum of 1.0 m per Storey or partial Storey only where the proposed façade is a flanking or end wall, and an acceptable landscaped buffer is provided. In no case, shall the Setback be less than 3.0 m, nor shall the Setback be reduced where the proposed building abuts the south property line of a neighbouring site;
 - iii. where a Stepback is provided, it shall be a minimum of 2.5 m.
- b. The Development Officer may reduce the minimum Stepback where:
 - i. A sun shadow study, prepared by a qualified, registered Professional Engineer or Architect, demonstrates the shadow impact is minimal, using March 21 and September 21 as the

benchmark; or

- Variations in Setbacks and Stepbacks, recessed balconies, or other design techniques minimize building massing and/or shadow impacts, and provide architechural interest, complimentary to the surrounding development;
- c. no outdoor parking, trash collection or outdoor storage areas shall be developed within 3.0 m;

Bylaw 17062 July 6, 2015 Bylaw 17727 August 22, 2016

- d. a solid screen Fence, 1.83 m in Height, shall be installed, except along common flanking Front Yard boundaries;
- e. design techniques including, but not limited to, the use of sloped roofs, variations in building setbacks and articulation of building façades, shall be employed in order to minimize the perception of massing of the building when viewed from adjacent residential areas and roadways;
- f. building finishes shall be compatible with the exterior finishing materials and colours typical of adjacent development; and
- g. the Development Officer may require information regarding the location of windows and Amenity Areas on adjacent properties to ensure the windows or Amenity Areas of the proposed development are placed to minimize overlook into adjacent properties.

Bylaw 15998 August 27, 2012 Bylaw 15953 November 13, 2012

12. Apartment Housing, Lodging Houses, Row Housing and Stacked Row Housing shall be located on Sites of 1.4 ha or less. The Development Officer may exercise discretion in those cases in which Apartment Housing, Lodging Houses, Row Housing and Stacked Row Housing would be located on Sites greater than 1.4 ha, having regard for Site design, building massing and scale.

Bylaw 15998 August 27, 2012 Bylaw 15953 November 13, 2012

- 13. Apartment Housing, Lodging Houses, Row Housing and Stacked Row Housing shall not isolate another Site within this Zone of less than 800 m2. The Development Officer may exercise discretion in those cases which would isolate another Site within this Zone of less than 800 m2, having regard to the location, age and nature of the Use or Uses on the Site that would be isolated.
- 14. Signs shall comply with the regulations found in Schedule 59B.

Bylaw 15953 November 13, 2012

15. Fraternity and Sorority Housing, Limited Group Homes, Group Homes, and Lodging Houses shall comply with Section 96 of this Bylaw.

Bylaw 17403 October 19, 2015 Effective Date: February 1, 2016

16. Urban Gardens shall comply with Section 98 of this Bylaw.

210.5 Additional Development Regulations for Discretionary Uses

Bylaw 14750 December 12, 2007 Bylaw 15036 February 2, 2009

1. Notwithstanding subsection 170.4, Single Detached Housing in this Zone shall be developed in accordance with the provisions of the RF1 Zone, and Duplex and Semi-detached Housing. Secondary Suites, Garage Suites and Garden Suites in this Zone shall be developed in accordance with the provisions of the RF4 Zone.

Bylaw 15998 August 27, 2012

- 2. The following regulations shall apply to Personal Service Shops, Convenience Retail Stores, and Health Services:
 - a. the total Floor Area of these Uses on any Site shall not exceed 275 $m^2; \\ and$
 - b. these Uses shall not be permitted in any freestanding structure separate from a structure containing Residential Uses. Their principal entrance shall be a separate, outside entrance.
- Conversion of Single Detached, Semi-detached and Duplex Dwellings to Professional, Financial and Office Support Services shall be in accordance with Section 77 of this Bylaw.

Bylaw 17403 October 19, 2015 Effective Date: February 1, 2016

4. Urban Outdoor Farms shall comply with Section 98 of this Bylaw.

220 (RA8) Medium Rise Apartment Zone

220.1 General Purpose

The purpose of this Zone is to provide for Medium Rise Apartments.

220.2 Permitted Uses

Bylaw 15787 June 20, 2011

1. Apartment Housing

Bylaw 15953 November 13, 2012

- 2. Group Homes
- 3. Limited Group Homes

Bylaw 15953 November 13, 2012

- 4. Lodging Houses
- 5. Minor Home Based Business

Bylaw 15787 June 20, 2011

6. Row Housing

Bylaw 15787 June 20, 2011

7. Stacked Row Housing, excluding Semi-detached and Duplex Housing

Bylaw 17403 October 19, 2015 Effective Date: February 1, 2016

- 8. Urban Gardens
- 9. Fascia On-premises Signs
- 10. Projecting On-premises Signs

220.3 Discretionary Uses

Bylaw 15787 June 20, 2011

- 1. Child Care Services
- 2. Conversion of Single Detached, Semi-detached and Duplex Dwellings to Professional, Financial and Office and Support Services
- 3. Fraternity and Sorority Housing

Bylaw 14750 December 12, 2007

4. Garage Suites

Bylaw 15036 February 2, 2009

- 5. Garden Suites
- 6. Major Home Based Business

Bylaw 15787 June 20, 2011

- 7. Personal Service Shops
- 8. Religious Assembly
- 9. Residential Sales Centre

Bylaw 15787 June 20, 2011

- 10. Secondary Suites
- 11. Single Detached, Semi-detached and Duplex Housing

Bylaw 17403 October 19, 2015 Effective Date: February 1, 2016

- 12. Urban Outdoor Farms
- 13. Freestanding On-premises Signs
- 14. Temporary On-premises Signs

220.4 Development Regulations for Permitted and Discretionary Uses

Bylaw 15787 June 20, 2011

1.	The maximum Density shall be 224 Dwellings/ha.
2.	The minimum Site Area shall be 800 m ² .
3.	The minimum Site Width shall be 20.0 m.
Bylaw 15787 June 20, 2011	
4.	The maximum Floor Area Ratio shall be 2.5.
5.	The maximum Site coverage shall be 50%.
D. J 1 (700	

Bylaw 16733 July 6, 2015

6. The maximum Height shall not exceed 23.0 m in accordance with Section 52.

Bylaw 15735 June 20, 2011

The minimum Front Setback shall be 6.0 m.

Bylaw 15735 June 20, 2011

7.

8.

The minimum Rear Setback shall be 7.5 m.

Bylaw 15735 June 20, 2011

9. The minimum Side Setback shall be 1.0 m for each Storey or partial Storey, up to a maximum of 4.5 m, except that a total of at least 2.0 m shall be provided in all cases. A Side Setback shall be not less than 4.5 m when it abuts a flanking public roadway, other than a Lane.

Bylaw 14750 December 12, 2007 Bylaw 15036 February 2, 2009 Bylaw 15787 June 20, 2011

- 10. Separation Space shall be provided in accordance with Section 48 of this Bylaw, except that it shall not be required where side walls of abutting buildings face each other and habitable windows are not located directly opposite each other, such that privacy is not impacted and:
 - a. in the case of buildings on separate Sites, each development complies with the Setback requirements for the building;
 - b. in the case of buildings on the same Site, the separation distance between buildings is at least equal to the total of the minimum Side

Setback requirements for both buildings.

11. A minimum Amenity Area of 7.5 m^2 per Dwelling shall be provided.

Bylaw 15787 June 20, 2011

> 12. Apartment Housing, Row Housing and Stacked Row Housing shall be located on Sites of 1.0 ha or less. The Development Officer may exercise discretion in those cases in which Apartment Housing, Row Housing and Stacked Row Housing would be located on Sites greater than 1.0 ha, having regard for Site design, building massing and scale.

Bylaw 15953 November 13, 2012

13. Apartment Housing, Lodging Houses, Row Housing and Stacked Row Housing shall not isolate another Site within this Zone of less than 800 m². The Development Officer may exercise discretion in those cases which would isolate another Site within this Zone of less than 800 m², having regard to the location, age and nature of the Use or Uses on the Site that would be isolated.

Bylaw 15359 March 23, 2010 Bylaw 16733 July 6, 2015 Bylaw 17062 July 6, 2015

14. Notwithstanding the other regulations of this Zone, where any building exceeds 10.0 m in Height, or is a Multi-unit Project Development, and abuts a Site zoned to allow Single Detached Housing as a Permitted Use, or the RF5 Row Housing Zone, the following regulations shall apply along the said property line:

Bylaw 15735 June 20, 2011 Bylaw 16733 July 6, 2015

a. a minimum Setback of 7.5 m shall be required except that:

Bylaw 17062 July 6, 2015

- i. where a building exceeds 10.0 m in Height, the portion of the building exceeding the said Height shall have a minimum 10.0 m Stepback from the property line;
- the Development Officer may reduce this Setback to a minimum of 1.0 m per Storey or partial Storey only where the proposed façade is a flanking or end wall, and an acceptable landscaped buffer is provided. In no case, shall the Setback be less than 3.0 m, nor shall the Setback be reduced where the proposed building abuts the south property line of a neighbouring site;
- iii. where a Stepback is provided, it shall be a minimum of 2.5 m.
- b. The Development Officer may reduce the minimum Stepback where:
 - A sun shadow study, prepared by a qualified, registered Professional Engineer or Architect, demonstrates the shadow impact is minimal, using March 21 and September 21 as the benchmark; or

- Variations in Setbacks and Stepbacks, recessed balconies, or other design techniques minimize building massing and/or shadow impacts, and provide architectural interest, complimentary to the surrounding development;
- c. no outdoor parking, trash collection or outdoor storage areas shall be developed within 3.0 m;

Bylaw 17062 July 6, 2015 Bylaw 17727 August 22, 2016

- d. a solid screen Fence, 1.83 m in Height, shall be installed, except along common flanking Front Yard boundaries;
- e. design techniques including, but not limited to, the use of sloped roofs, variations in building setbacks and articulation of building façades, shall be employed in order to minimize the perception of massing of the building when viewed from adjacent residential areas and roadways;
- f. building finishes shall be compatible with the exterior finishing materials and colours typical of adjacent development; and
- g. the Development Officer may require information regarding the location of windows and Amenity Areas on adjacent properties to ensure the windows or Amenity Areas of the proposed development are placed to minimize overlook into adjacent properties.
- 15. Signs shall comply with the regulations found in Schedule 59B.

Bylaw 15953 November 13, 2012

16. Fraternity and Sorority Housing, Limited Group Homes, Group Homes, and Lodging Houses shall comply with Section 96 of this Bylaw.

Bylaw 17403 October 19, 2015 Effective Date: February 1, 2016

- 17. Urban Outdoor Farms shall comply with Section 98 of this Bylaw.
- 18. Urban Gardens shall comply with Section 98 of this Bylaw.

Bylaw 17831

November 28, 2016

19. The Development Officer may exercise discretion in considering Apartment Housing or Lodging Houses, which would isolate another Site within this Zone that is less than 800 m2, having regard to the location, age and nature of the Use or Uses on the Site that would be isolated.

220.5 Special Height Regulation

Bylaw 17831 November 28, 2016

1. On any Site in this Zone which was zoned RA8h under the Edmonton Land Use Bylaw 5996, at the Effective Date of this Bylaw, and which is designated as such on the Zoning Map, the maximum Height shall be 45 m.

220.6 Additional Development Regulations for Discretionary Uses

Bylaw 14750 December 12, 2007 Bylaw 15036 February 2, 2009

- 1. Notwithstanding subsection 220.4, Single Detached, Semi-detached, and Duplex Housing, Secondary Suites, Garage Suites and Garden Suites in this Zone shall be developed in accordance with the provisions of the RF4 Zone.
- 2. The following regulations shall apply to Personal Service Shops and Convenience Retail Stores:
 - a. the total Floor Area of these Uses on any Site shall not exceed 275 m^2 ;
 - b. these Uses shall not be permitted in any freestanding structure separate from a structure containing Residential Uses. The principal entrance to these Uses shall be a separate, outside entrance.

Bylaw 15787 June 20, 2011

3. Secondary Suites shall be developed within a Single Detached Housing Form.

Bylaw 15953 November 13, 2012 Bylaw 17831 November 28, 2016

Bylaw 17403 October 19, 2015 Effective Date: February 1, 2016

4. Urban Outdoor Farms shall comply with Section 98 of this Bylaw.

Bylaw 15787 June 20, 2011

220.7 Additional Development Regulations for Multi-unit Project Development on Sites Greater than 1 ha

1. Buildings shall address all street frontages, and may be configured in shapes such as an "L" or "U" in order to reduce the perceived massing of any particular elevation.

Bylaw 17973 April 24, 2017

- 2. On-Site pedestrian circulation shall be encouraged by ensuring that Walkways, Amenity Areas and parking areas are connected.
- 3. Perceived massing shall be minimized through the following design elements:
 - a. building setback variations, building orientation, window placement, awnings, articulation around entranceways, roof treatment, and the choice of exterior materials and colors;
 - b. landscaping situated so as to mitigate the perceived mass of the street façade;
 - c. the total length of any building façade shall be limited to 48.0 m.

230 (RA9) High Rise Apartment Zone

230.1 General Purpose

Bylaw 16733 July 6, 2015

The purpose of this Zone is to provide for High Rise Apartment buildings.

230.2 Permitted Uses

1. Apartment Housing on a Site of 1.0 ha or less, that does not isolate another Site within this Zone of less than 800 m²

Bylaw 15953 November 13, 2012

- 2. Group Homes, on a Site which does not isolate another Site within this Zone of less than 800 m²
- 3. Limited Group Homes

Bylaw 15953 November 13, 2012

- 4. Lodging Houses, on a Site which does not isolate another Site within this Zone of less than 800 m²
- 5. Minor Home Based Business
- 6. Stacked Row Housing including Row Housing but excluding Semi-detached and Duplex Housing, on a Site of 1.0 ha or less, which does not isolate another Site within this Zone of less than 800 m²

Bylaw 17403 October 19, 2015 Effective Date: February 1, 2016

- 7. Urban Gardens
- 8. Fascia On-premises Signs
- 9. Projecting On-premises Signs

230.3 Discretionary Uses

- 1. Apartment Housing, on a Site larger than 1.0 ha
- 2. Apartment Hotels
- 3. A Permitted Use listed in this Zone, the Site of which isolates another Site within this Zone of less than 800 m²
- 4. Child Care Services
- 5. Conversion of Single Detached, Semi-detached or Duplex Dwellings to Professional, Financial and Office Support Services
- 6. Convenience Retail Stores
- 7. Fraternity and Sorority Housing

Bylaw 14750 December 12, 2007

8. Garage Suites

Bylaw 15036 February 2, 2009

9. Garden Suites

Bylaw 15953 November 13, 2012

- 10. Health Services
- 11. Major Home Based Business
- 12. Personal Service Shops
- 13. Private Clubs

Bylaw 13228 December 5, 200

December 5, 2002

- 14. Professional, Financial and Office Support Services
- 15. Religious Assembly
- 16. Residential Sales Centre
- 17. Secondary Suites, where developed within a Single Detached Housing form
- 18. Single Detached Housing, Semi-detached and Duplex Housing

Bylaw 17831 November 28, 2016

> Specialty Food Services, for less than maximum seating of 40 occupants and 48 m² of Public Space

Bylaw 17403 October 19, 2015 Effective Date: February 1, 2016

- 20. Urban Outdoor Farms
- 21. Freestanding On-premises Signs
- 22. Temporary On-premises Signs

230.4 Development Regulations for Permitted and Discretionary Uses

- 1. The maximum Density shall be:
 - a. 225 Dwellings/ha for any Site less than 1 350 m²; or
 - b. 325 Dwellings/ha for any Site of 1 350 m² or greater; and
 - c. 125 Dwellings/ha for any Site less than 885 m².
- 2. The minimum Site Area shall be 800 m².

Bylaw 17831

November 28, 2016

3. The maximum Floor Area Ratio shall be 3.0, except that the Development Officer may use their variance power to increase this maximum for developments with larger individual unit floor plates and additional indoor Amenity Areas and facilities, and which comply with the density provisions of this Section. Any application for a development proposed to exceed 3.0 F.A.R. shall be a Class B Development.

Bylaw 17062 July 6, 2015 Bylaw 17831 November 28, 2	016
4.	The maximum Building Height shall be 45.0 m, except that the Development Officer may use their variance power to increase this maximum for developments with individual Dwellings ceiling Heights over 2.75 m, and that comply with the density provisions of this Section. Any application for a development proposed to exceed 45.0 m in Height shall be processed as a Class B Development.
Bylaw 15735 June 20, 2011	
5.	The minimum Front Setback shall be 6.0 m.
Bylaw 15735 June 20, 2011	
6.	The minimum Rear Setback shall be 7.5 m.
Bylaw 15735 June 20, 2011	
7.	The minimum Side Setback shall be 1.0 m for each Storey or partial Storey, up to a maximum of 7.5 m, except that a total of at least 2.0 m shall be provided in all cases. A Side Setback shall be not less than 4.5 m where it abuts a flanking public roadway other than a Lane.
Bylaw 14750 December 12, 2 Bylaw 15036 February 2, 200	
8.	Separation Space shall be provided in accordance with Section 48 of this Bylaw, except that it shall not be required between a Garage Suite or a Garden Suite and the associated principal Dwelling on the same Site.
â	

- 9. A minimum Amenity Area of 7.5 m² per Dwelling shall be provided.
- 10. Signs shall comply with the regulations found in Schedule 59B.

Bylaw 15953 November 13, 2012

11. Fraternity and Sorority Housing, Limited Group Homes, Group Homes, and Lodging Houses shall comply with Section 96 of this Bylaw.

Bylaw 17403 October 19, 2015 Effective Date: February 1, 2016

12. Urban Gardens shall comply with Section 98 of this Bylaw.

230.5 Additional Development Regulations for Discretionary Uses

Bylaw 14750 December 12, 2007 Bylaw 15036 February 2, 2009

- 1. Notwithstanding subsection 220.4, Single Detached, Semi-detached, and Duplex Housing, Secondary Suites, Garage Suites and Garden Suites in this Zone shall be developed in accordance with the provisions of the RF4 Zone.
- 2. Personal Service Shops, Convenience Retail Stores, Professional Financial and Office Support Services, Health Services and Specialty Food Services shall not be in any freestanding structure separate from a structure containing

Residential Uses, and shall not be developed above the lowest Storey, except in the case of the Conversion of Dwellings.

Bylaw 15953 November 13, 2012 Bylaw 17831 November 28, 2016

> 3. The Development Officer may exercise discretion in considering Apartment Housing or Lodging Houses, which would isolate another Site within this Zone that is less than 800 m2 having regard to the location, age, and nature of the Use or Uses on the Site that would be isolated.

Bylaw 17403 October 19, 2015 Effective Date: February 1, 2016

4. Urban Outdoor Farms shall comply with Section 98 of this Bylaw.

240 (RR) Rural Residential Zone

240.1 General Purpose

The purpose of this Zone is to provide for Single Detached Residential development of a permanent nature in a rural setting, generally without the provision of the full range of urban utility services. The RR Zone is intended to regulate rural residential development within existing rural residential subdivisions that existed prior to the passage of this Bylaw, and is not intended to facilitate future rural residential development and subdivision, which is contrary to the Municipal Development Plan.

240.2 Permitted Uses

- 1. Limited Group Homes
- 2. Minor Home Based Business

Bylaw 14750 December 12, 2007

- 3. Secondary Suites
- 4. Single Detached Housing

Bylaw 17901 March 6, 2017

- 5. Urban Gardens
- 6. Fascia On-premises Signs

240.3 Discretionary Uses

1. Child Care Services

Bylaw 14750 December 12, 2007

2. Garage Suites

Bylaw 15036 February 2, 2009

- 3. Garden Suites
- 4. Group Homes

Bylaw 15953 November 13, 20	012
5.	Lodging Houses
6.	Major Home Based Business
Bylaw 17901 March 6, 2017 7 .	Recreational Acreage Farms
Bylaw 17901 March 6, 2017	Small Animal Broading and Boarding Establishments
8. 9.	Small Animal Breeding and Boarding Establishments
	Veterinary Services
10.	Temporary On-premises Signs
11.	Freestanding On-premises Signs
240.4 Devel	opment Regulations for Permitted and Discretionary Uses
1.	The minimum Site Area shall be 1.0 ha.
2.	The maximum Site Area shall be 4 ha.
3.	The minimum Mean Width shall be 30.5 m.
Bylaw 16733 July 6, 2015	
4.	The maximum building Height shall not exceed 10.0 m in accordance with Section 52.
Bylaw 15735 June 20, 2011	
5.	The minimum Front Setback shall be 7.5 m.
Bylaw 15735 June 20, 2011	
6.	The minimum Rear Setback shall be 7.5 m.
Bylaw 15735 June 20, 2011	
7.	The minimum Side Setback shall be 5.0 m.
8.	Water supply and sewage disposal shall be provided in accordance with the Public Health Act regulations.
Bylaw 14750 December 12, 20 Bylaw 15036 February 2, 2009	
9.	The maximum number of Dwellings per Site shall be one Single Detached

- 9. The maximum number of Dwellings per Site shall be one Single Detached Dwelling, and, where the provisions of this Bylaw are met, up to one of either a Secondary Suite, Garage Suite, or Garden Suite per Site shall be allowed.
- 10. Secondary Suites shall comply with Section 86 of this Bylaw.
- 11. Signs shall comply with the regulations found in Schedule 59A.

Bylaw 15953 November 13, 2012

12. Limited Group Homes, Group Homes, and Lodging Houses shall comply with Section 96 of this Bylaw.

240.5 Additional Development Regulations for Discretionary Uses

1. Non-commercial Farms, Small Animal Breeding and Boarding Establishments and Veterinary Services shall be located and developed on a Site in such a manner that the keeping of animals does not interfere with the Use and enjoyment of adjacent residential Sites.

Bylaw 14750 December 12, 2007 Bylaw 15036 February 2, 2009

2. Garage Suites and Garden Suites shall comply with Section 87 of this Bylaw.

250 (RMH) Mobile Home Zone

250.1 General Purpose

The purpose of this Zone is to provide for Mobile Homes developed within a Mobile Home Park or Mobile Home Subdivision.

250.2 Permitted Uses

- 1. Limited Group Homes
- 2. Minor Home Based Business
- 3. Mobile Homes

Bylaw 17403 October 19, 2015 Effective Date: February 1, 2016

- 4. Urban Gardens
- 5. Fascia On-premises Signs

250.3 Discretionary Uses

- 1. Child Care Services
- 2. Major Home Based Business
- 3. Residential Sales Centre
- 4. Single Detached Housing, not including Mobile Homes when in a Mobile Home Subdivision

Bylaw 17403 October 19, 2015 Effective Date: February 1, 2016

- 5. Urban Outdoor Farms
- 6. Freestanding On-premises Signs
- 7. Temporary On-premises Signs

250.4 Development Regulations for Permitted and Discretionary Uses

- 1. The following regulations shall apply to all Permitted Uses:
 - a. each Mobile Home Lot shall have an area of not less than 400 m²;
 - b. the maximum Height shall not exceed 5.0 m;
 - c. the maximum total Site Coverage shall be 45% with the coverage of a principal building not to exceed 35%;

Bylaw 15735 June 20, 2011

d. the minimum Front Setback shall be 4.5 m, which may, in the case of a Mobile Home Park, be reduced to 3.0 m where the Front Yard abuts an internal access road;

Bylaw 15735 June 20, 2011

e. the minimum Rear Setback shall be 3.0 m, provided that where the Rear Yard abuts a public roadway other than a Lane, the Rear Setback shall not be less than 4.5 m;

Bylaw 15735 June 20, 2011

f.

- the minimum Side Setback shall be established as follows:
- i. Dwellings shall be separated from each other by a minimum of 4.5 m, provided that the minimum Side Setback shall be 1.2 m;
- the minimum Side Setback for an addition to a Dwelling shall not be less than 1.2 m. Where the addition contains a Habitable Room Window, which faces any opposing Habitable Room Window of a Dwelling or an addition thereto, the addition shall be separated from such Dwelling or addition to it by not less than 4.5 m; and
- iii. where the Side Yard abuts a public roadway other than a Lane, the Side Setback shall not be less than 4.5 m;
- g. the undercarriage of each Mobile Home shall be completely screened from view by the foundation or skirting, within 60 days of the placement of the Mobile Home;
- h. all accessory structures, such as steps, patios, porches, additions, skirting and storage facilities shall be factory pre-fabricated units or of an equivalent quality so that design and construction shall complement the Dwelling. Additions to a Mobile Home shall have a foundation and skirting equivalent to the finish of the Mobile Home;
- i. the Mobile Home Park or Subdivision shall be designed to accommodate Dwelling units of different sizes, including expandable and double wide units, with variety in the street design and the placement of individual units to avoid monotony; and
- j. any application to develop a Mobile Home Park shall be subject to Section 55 the Landscaping Regulations of this Bylaw.
- 2. The following regulations apply to Mobile Homes when developed as a Mobile Home Park:
 - a. the minimum Site Area for a Mobile Home Park shall be 2 ha;

- b. each lot in a Mobile Home Park shall be clearly marked off by permanent markers or other suitable means;
- c. each Mobile Home Park lot shall provide a hardsurfaced, durable base on that the Mobile Home shall be placed;

Bylaw 17973 April 24, 2017

- d. all roads in a Mobile Home Park shall be hardsurfaced, well drained and maintained. The Mobile Homes and all community facilities in a Mobile Home Park shall be connected by a safe, convenient, hardsurfaced pedestrian Walkway that shall be at least 1.0 m in width;
- e. at least 5% of the gross Site area of the Mobile Home Park shall be devoted to outdoor communal amenity space and recreational Uses, and shall be provided in a convenient and accessible location;

Bylaw 17727 August 22, 2016

f.

- in a Mobile Home Park, adequate common storage areas, separate from the Mobile Home Lot, shall be provided for the storage of seasonal recreational equipment and other equipment the Mobile Home Lot is not capable of storing. Such storage areas shall be enclosed or screened by trees, landscape features or Fences; and
- g. all utility lines shall be placed underground.
- 3. The following regulations apply to Mobile Homes when developed as a Mobile Home Subdivision:

Bylaw 16733 July 6, 2015

> a. a permanent foundation shall be provided for each Mobile Home. The Height of the finished level of the floor that is directly above Grade of the Mobile Home Lot, and the Grade of the Mobile Home Lot within a Mobile Home Subdivision shall not exceed 1.0 m; and

Bylaw 12961 February 4, 2002

- b. where the Development Officer conditionally approves an application to develop a Mobile Home on a Mobile Home Subdivision Lot, where such conditions are required to ensure compliance with the provisions of subsections 250.4(1)(f) and (g), the Development Officer may require, as a further condition, that the applicant deliver to the Development Officer an irrevocable Letter of Credit in a sum to be fixed by the Development Officer, naming as surety a corporation licensed as such in Alberta, the condition of the letter being that, if the development is completed but is not in accordance with subsections 250.4(1)(f) and (g) of this Bylaw, and any conditions of approval arising from them, then the surety shall pay to the City, for its use absolutely, the sum fixed.
- 4. Signs shall comply with the regulations found in Schedule 59A.

Bylaw 17403 October 19, 2015

Effective Date: February 1, 2016

- 5. Urban Outdoor Farms shall comply with Section 98 of this Bylaw.
- 6. Urban Gardens shall comply with Section 98 of this Bylaw.

250.5 Additional Development Regulations for Discretionary Uses

Bylaw 12961 February 4, 2002

1. Notwithstanding subsection 250.4, Single Detached Housing in this Zone shall be developed in accordance with the provisions of the RF1 Zone only.

300 Commercial Zones

310 (CNC) Neighbourhood Convenience Commercial Zone

310.1 General Purpose

The purpose of this Zone is to provide for convenience commercial and personal service uses, which are intended to serve the day-to-day needs of residents within residential neighbourhoods.

310.2 Permitted Uses

- 1. Convenience Retail Stores
- 2. Health Services
- 3. Personal Service Shops
- 4. Professional, Financial and Office Support Services
- 5. Specialty Food Services, for less than 100 occupants and 120 m² of Public Space

Bylaw 17403 October 19, 2015 Effective Date: February 1, 2016

- 6. Urban Gardens
- 7. Fascia On-premises Signs
- 8. Freestanding On-premises Signs
- 9. Projecting On-premises Signs
- 10. Temporary On-premises Signs

310.3 Discretionary Uses

- 1. Apartment Housing
- 2. Bars and Neighbourhood Pubs, for less than 100 occupants and 120 m² of Public Space
- 3. Child Care Services
- 4. Commercial Schools

Bylaw 16224 September 10, 2012

- 5. Creation and Production Establishments
- 6. Drive-in Food Services
- 7. Gas Bars
- 8. General Retail Stores
- 9. Individual business premises for a Permitted Use having a Floor Area greater than 275 $m^{\rm 2}$
- 10. Indoor Participant Recreation Services

Bylaw 16224 September 10, 2012

11. Live Work Units

Bylaw 16224 September 10, 2012

- 12. Major Home Based Business
- 13. Minor Amusement Establishments

Bylaw 16224 September 10, 2012

- 14. Minor Home Based Business
- 15. Minor Service Stations
- 16. Public Libraries and Cultural Exhibits
- 17. Rapid Drive-through Vehicle Services
- 18. Religious Assemblies
- 19. Residential Sales Centre
- 20. Restaurants, for less than 100 occupants and 120 m² of Public Space

Bylaw 16224 September 10, 2012 Bylaw 17831 November 28, 2016

Bylaw 17403 October 19, 2015 Effective Date: February 1, 2016

- 21. Urban Indoor Farms
- 22. Urban Outdoor Farms
- 23. Veterinary Services

Bylaw 15735 June 20, 2011

24. Freestanding Off-premises Signs, in a location where such Signs lawfully existed as of the Effective Date of this Bylaw, and that such Signs shall not be subject to the Setback provisions of this Zone

Bylaw 15892 October 11, 2011

- 25. Minor Digital Off-premises Signs, in a location where such Signs lawfully existed as of the effective date of Bylaw 15892
- 26. Minor Digital On-premises Off-premises Signs, in a location where such Signs lawfully existed as of the effective date of Bylaw 15892
- 27. Minor Digital On-premises Signs, in a location where such Signs lawfully existed as of the effective date of Bylaw 15892
- 28. Roof On-premises Signs

310.4 Development Regulations for Permitted and Discretionary Uses

1. The maximum Floor Area of any individual business premises for a Permitted

Use shall not exceed 275 m².

- 2. The maximum Floor Area of any individual business premises for a Discretionary Use shall not exceed 1 000 m², except that a grocery store or supermarket may be permitted a Floor Area of up to 2 500 m².
- 3. The maximum Site Area shall be 2.0 ha.
- 4. The maximum Floor Area Ratio shall be 1.0.

Bylaw 15735 June 20, 2011

5. A minimum Setback of 4.5 m shall be required where a Site abuts a public roadway, other than a Lane.

Bylaw 15735 June 20, 2011

6. A minimum Setback of 3.0 m shall be required where the Rear or Side Lot Line of the Site abuts the lot line of a Site in a Residential Zone.

Bylaw 15735 June 20, 2011 Bylaw 17672 June 27, 2016

7. No parking, loading, storage, trash collection, outdoor service or display area shall be permitted within a Setback. Loading, storage and trash collection areas shall be located to the rear or sides of the principal building and shall be screened from view from any adjacent Sites, public roadways or LRT line in accordance with the provisions of subsection 55.5 of this Bylaw. If the rear or sides of a Site are used for parking, an outdoor service display area or both, and abut a Residential Zone or a Lane serving a Residential Zone, such areas shall be screened in accordance with the provisions of subsection 55.4 of this Bylaw.

Bylaw 16733 July 6, 2015

8. The maximum building Height shall not exceed 10.0 m in accordance with Section 52.

Bylaw 17831 November 28, 2016

- 9. Where Uses, that may in the opinion of the Development Officer, create negative impacts such as noise, light or odours which may be noticeable on adjacent properties, and where the Site containing such Use Classes is directly adjacent to Sites used or zoned for residential activities, the Development Officer may, at the Development Officer's discretion, require that these potential impacts be minimized or negated. This may be achieved through a variety of measures including: Landscaping; berming or screening, which may exceed the requirements of Section 55 of this Bylaw; noise attenuation measures such as structural soundproofing; downward direction of all exterior lighting on to the proposed development; and any other measures as the Development Officer may deem appropriate.
- 10. Signs shall comply with the regulations found in Schedule 59D.

Bylaw 17403 October 19, 2015 Effective Date: February 1, 2016

11. Urban Gardens shall comply with Section 98 of this Bylaw.

310.5 Additional Development Regulations for Discretionary Uses

- 1. The following regulations shall apply to Apartment Housing developments:
 - a. Apartment Housing shall be permitted only in buildings where the first Storey is used for commercial purposes;

Bylaw 16733 July 6, 2015

- b. the housing component shall have access at Grade, which is separate from the access for the commercial premises; and
- c. if a development contains two or more Dwellings, a minimum of 7.5 m² of Amenity Area is required per Dwelling, in accordance with the provisions of Section 46 of this Bylaw.
- 2. The following regulations shall apply to Rapid Drive-through Vehicle Services developments:
 - a. the total number of bays shall not exceed one for any given Site; and

Bylaw 17831 November 28, 2016

b. all operations and mechanical equipment associated with this Use shall be located within an enclosed building.

Bylaw 17403 October 19, 2015 Effective Date: February 1, 2016

- 3. Urban Indoor Farms shall comply with Section 98 of this Bylaw.
- 4. Urban Outdoor Farms shall comply with Section 98 of this Bylaw.

320 (CSC) Shopping Centre Zone

320.1 General Purpose

The purpose of this Zone is to provide for larger shopping centre developments intended to serve a community or regional trade area. Residential, office, entertainment and cultural uses may also be included within such shopping complexes.

320.2 Permitted Uses

- 1. Bars and Neighbourhood Pubs, for less than 200 occupants and 240 m² of Public Space
- 2. Business Support Services
- 3. Child Care Services
- 4. Commercial Schools
- 5. Convenience Retail Stores
- 6. Drive-in Food Services

- 7. Gas Bars
- 8. General Retail Stores
- 9. Government Services
- 10. Health Services
- 11. Indoor Participant Recreation Services
- 12. Major Alcohol Sales, on a Site of 2 ha or larger
- 13. Major Amusement Establishments, on a Site of 2 ha or larger
- 14. Minor Alcohol Sales, on a Site of 2 ha or larger
- 15. Minor Amusement Establishments

Bylaw 15892 October 11, 2011

- 16. Minor Digital Off-premises Signs, in a location where such Signs lawfully existed as of the effective date of Bylaw 15892
- 17. Minor Digital On-premises Off-premises Signs, in a location where such Signs lawfully existed as of the effective date of Bylaw 15892
- 18. Minor Digital On-premises Signs, in a location where such Signs lawfully existed as of the effective date of Bylaw 15892
- 19. Minor Service Stations
- 20. Nightclubs, for less than 200 occupants and 240 m² of Public Space, on a Site 2 ha or larger
- 21. Personal Service Shops
- 22. Professional, Financial and Office Support Services
- 23. Public Libraries and Cultural Exhibits
- 24. Restaurants, for less than 200 occupants and 240 m² of Public Space
- 25. Specialty Food Services, for less than 100 occupants and 120 m² of Public Space
- 26. Spectator Entertainment Establishments

Bylaw 17901

March 6, 2017

- 27. Urban Gardens
- 28. Fascia On-premises Signs
- 29. Freestanding On-premises Signs
- 30. Projecting On-premises Signs
- 31. Temporary On-premises Signs

320.3 Discretionary Uses

- 1. Apartment Housing
- 2. Apartment Hotels
- 3. Automotive and Equipment Repair Shops, on a Site of 2 ha or larger

- 4. Bars and Neighbourhood Pubs, for more than 200 occupants and 240 m² of Public Space, on a Site 2 ha or larger
- 5. Carnivals

Bylaw 16224 September 10, 2012

6. Creation and Production Establishments

Bylaw 13117 July 8, 2002

- 7. Equipment Rentals, provided that all equipment and goods for rent are contained within an enclosed building
- 8. Flea Markets
- 9. Hotels

Bylaw 16224 September 10, 2012

- 10. Live Work Units
- 11. Major Alcohol Sales, on a Site of less than 2 ha
- 12. Major Amusement Establishments, on a Site of less than 2 ha

Bylaw 16224 September 10, 2012

13. Major Home Based Business

Bylaw 16224 September 10, 2012

- 14. Media Studios
- 15. Minor Alcohol Sales, on a Site of less than 2 ha

Bylaw 16224

September 10, 2012

- 16. Minor Home Business
- 17. Mobile Catering Food Services
- Nightclubs, for less than 200 occupants and 240 m² of Public Space, on a site 2 ha or smaller
- Nightclubs, for more than 200 occupants and 240 m² of Public Space, on a site 2 ha or larger
- 20. Private Clubs
- 21. Rapid Drive-through Vehicle Services
- 22. Recycled Materials Drop-off Centres
- 23. Religious Assembly
- 24. Residential Sales Centre
- 25. Restaurants, for more than 200 occupants and 240 m² of Public Space, on a Site 2 ha or larger

Bylaw 16224 September 10, 2012

- 26. Secondhand Stores
- Specialty Food Services, for more than 100 occupants and 120 m² of Public Space

Bylaw 17901 March 6, 2017

28. Urban Indoor Farms

Bylaw 17403 October 19, 2015 Effective Date: February 1, 2016

- 29. Urban Outdoor Farms
- 30. Warehouse Sales
- 31. Veterinary Services
- 32. Fascia Off-premises Signs
- 33. Freestanding Off-premises Signs

Bylaw 15892 October 11, 2011

- 34. Major Digital Signs
- 35. Minor Digital Off-premises Signs
- 36. Minor Digital On-premises Off-premises Signs
- 37. Minor Digital On-premises Signs
- 38. Roof On-premises Signs

Bylaw 16313 January 21, 2013

39. Temporary Off-premises Signs

320.4 Development Regulations for Permitted and Discretionary Uses

- 1. The minimum Site Area shall be 2 ha.
- 2. The maximum Floor Area Ratio shall be 1.0.

Bylaw 15735 June 20, 2011

3. A minimum Setback of 6.0 m shall be required where a Site abuts a public roadway, other than a Lane, or the property line of a Site in a Residential Zone.

Bylaw 15735 June 20, 2011 Bylaw 16733 July 6, 2015 Bylaw 17727 August 22, 2016

4. In addition to the minimum Setback required by clause (3) above, a minimum building Setback of 15.0 m shall be required for all buildings, structures and Accessory Parking Garages other than at-Grade parking lots where a Site abuts a Site zoned residential. This minimum Setback may be reduced to the

minimum Setback requirements at the discretion of the Development Officer, where, in the opinion of the Development Officer, the provision of Landscaping, Fencing, berming, building façade treatment or other design features adequately protect the amenities of nearby residential areas.

Bylaw 12961 Feb. 4, 2002 Bylaw 15735 June 20, 2011 Bylaw 17672 June 27, 2016

5. No parking, loading, storage, trash collection, outdoor service or display area shall be permitted within a Setback. Loading, storage and trash collection areas shall be located to the rear or sides of the principal building and shall be screened from view from any adjacent Sites, public roadways or LRT line, in accordance with the provisions of subsection 55.5 of this Bylaw. If the rear or sides of a Site are used for parking, an outdoor service or display area, or both, and abut a Residential Zone or a Lane serving a Residential Zone, such areas shall be screened in accordance with the provisions of subsection 55.4 of this Bylaw.

Bylaw 16733 July 6, 2015

- 6. The maximum building Height shall not exceed 14.5 m for flat, mansard and gambrel roofs, or 16.0 m for a roof type with a pitch of 4/12 (18.4 degrees) or greater, in accordance with Section 52.
- 7. All Uses shall be part of a purpose-designed shopping centre.
- 8. Signs shall comply with the regulations found in Schedule 59E.

320.5 Additional Development Regulations for Discretionary Uses

 Apartment Housing shall be permitted only above the office or retail component of a shopping centre. Where a development contains two or more Dwellings, a minimum of 7.5 m² of Amenity Area per Dwelling is required in accordance with the provisions of Section 46 of this Bylaw. The housing component of the development shall be designed and sited so as to minimize any impacts from the commercial component of the development related to noise, traffic circulation or loss of privacy.

Bylaw 17403 October 19, 2015 Effective Date: February 1, 2016

2. Urban Outdoor Farms shall comply with Section 98 of this Bylaw.

330 (CB1) Low Intensity Business Zone

330.1 General Purpose

The purpose of this Zone is to provide for low intensity commercial, office and service uses located along arterial roadways that border residential areas. Development shall be sensitive and in scale with existing development along the commercial street and any surrounding residential neighbourhood.

330.2 Permitted Uses

1. Bars and Neighbourhood Pubs, for less than 200 occupants and 240 m² of

Public Space.

- 2. Business Support Services
- 3. Commercial Schools
- 4. Convenience Retail Stores
- 5. Equipment Rentals, provided that all equipment and goods for rent are contained within an enclosed building
- 6. General Retail Stores, up to a maximum Floor Area of 1 000 m²
- 7. Health Services
- 8. Household Repair Services
- 9. Minor Amusement Establishments
- 10. Personal Service Shops
- 11. Professional, Financial and Office Support Services

Bylaw 16224 September 10, 2012

- 12. Public Libraries and Cultural Exhibits
- 13. Restaurants, for less than 200 occupants and 240 m² of Public Space
- 14. Specialty Food Services, for less than 100 occupants and 120 m² of Public Space

Bylaw 17403 October 19, 2015 Effective Date: February 1, 2016

- 15. Urban Gardens
- 16. Veterinary Services
- 17. Fascia On-premises Signs
- 18. Freestanding On-premises Signs
- 19. Projecting On-premises Signs
- 20. Temporary On-premises Signs

330.3 Discretionary Uses

- 1. Apartment Housing
- 2. Auctioneering Establishments, provided that all goods and equipment to be auctioned are stored and displayed within an enclosed building
- 3. Automotive and Minor Recreation Vehicle Sales/Rentals
- 4. Bars and Neighbourhood Pubs, for more than 200 occupants and 240 m² of Public Space, provided the Site is not adjacent to or across the Lane from a Site zoned residential
- 5. Child Care Services
- 6. Convenience Vehicle Rentals

Bylaw 16224 September 10, 2012

- 7. Creation and Production Establishments
- 8. Drive-in Food Services
- 9. Funeral, Cremation and Interment Services
- 10. Gas Bars
- 11. General Retail Stores with a Floor Area greater than 1 000 m²

Bylaw 17403 October 19, 2015 Effective Date: February 1, 2016

- 12. Greenhouses, Plant Nurseries and Garden Centres
- 13. Hotels
- 14. Indoor Participant Recreation Services
- 15. Limited Contractor Services

Bylaw 16224 September 10, 2012

- 16. Live Work Units
- 17. Major Amusement Establishments

Bylaw 16224 September 10, 2012

18. Major Home Based Business

Bylaw 16224 September 10, 2012

- 19. Media Studios
- 20. Minor Alcohol Sales

Bylaw 16224 September 10, 2012

- 21. Minor Home Based Business
- 22. Minor Service Stations
- 23. Mobile Catering Food Services
- 24. Nightclubs, but not to exceed 200 occupants and 240 m² of Public Space, if the site is adjacent to or across a lane from a Site zoned residential
- 25. Non-accessory Parking

Bylaw 16224 September 10, 2012

- 26. Pawn Stores
- 27. Private Clubs
- 28. Rapid Drive-through Vehicle Services
- 29. Recycling Depots, within an enclosed building
- 30. Recycled Materials Drop-off Centres
- 31. Residential Sales Centres

32. Restaurants, for more than 200 occupants and 240 m² of Public Space, provided the Site is not adjacent to or across the Lane from a Site zoned residential

Bylaw 16224 September 10, 2012

- 33. Secondhand Stores
- 34. Spectator Entertainment Establishments

Bylaw 17831 November 28, 2016

35. Specialty Food Services

Bylaw 17403 October 19, 2015 Effective Date: February 1, 2016

- 36. Urban Indoor Farms
- 37. Urban Outdoor Farms
- 38. Fascia Off-premises Signs
- 39. Freestanding Off-premises Signs

Bylaw 15892 October 11, 2011

- 40. Major Digital Signs
- 41. Minor Digital Off-premises Signs
- 42. Minor Digital On-premises Off premises Signs
- 43. Minor Digital On-premises Signs
- 44. Roof Off-premises Signs
- 45. Roof On-premises Signs

Bylaw 16313 January 21, 2013

44. Temporary Off-premises Signs

330.4 Development Regulations for Permitted and Discretionary Uses

Bylaw 17831 November 28, 2016

- 1. The maximum Floor Area for a Permitted Use shall be 2500 m²; otherwise the Use shall be discretionary.
- 2. The maximum Floor Area Ratio shall be 2.0.

Bylaw 15735 June 20, 2011

- 3. A minimum Setback of 3.0 m shall be required where a Site abuts a public roadway, other than a Lane except:
 - a. where adjacent commercial buildings abut the property line to form a pedestrian-oriented shopping street, buildings shall be built at the property line of the Site;

Bylaw 15735 June 20, 2011

4. A minimum Setback of 3.0 m shall be required where the Rear or Side Lot Line of the Site abuts the lot line of a Site in a Residential Zone;

Bylaw 15735 June 20, 2011 Bylaw 17672 June 27, 2016

- 5. No parking, loading, storage, trash collection, outdoor service or display area shall be permitted within a Setback. Vehicular parking, loading, storage and trash collection areas shall be located to the rear or sides of the principal building and shall be screened from view from any adjacent Sites, public roadways or LRT line in accordance with the provisions of subsection 55.5 of this Bylaw. If the rear or sides of a Site are used for parking, an outdoor service or display area or both, and abut a Residential Zone or a Lane serving a Residential Zone, such areas shall be screened in accordance with the provisions of subsection 55.4 of this Bylaw.
- 6. Any business premises or multiple occupancy building having a Floor Area greater than 2 000 m² or a single wall length greater than 20.0 m that is visible from a public road, shall comply with the following criteria:
 - a. the roof line and building façade shall include design elements and add architectural interest; and
 - b. Landscaping adjacent to exterior walls shall be used to minimize the perceived mass of the building and to create visual interest.
- 7. All mechanical equipment, including roof mechanical units, shall be concealed by screening in a manner compatible with the architectural character of the building or concealed by incorporating it within the building.
- 8. Where the Site is part of a pedestrian oriented shopping street, the following regulations shall apply, at the discretion of the Development Officer:
 - a. the architectural treatment of the building shall include features such as:
 - i. placement of windows to allow for viewing in the building by pedestrians;
 - ii. entrance features;
 - iii. canopies;
 - iv. features that lend visual interest and create a human scale; and
 - v. on corner Sites, the façade treatment shall wrap around the side of the building to provide a consistent profile;
 - b. vehicular access shall be from the abutting Lane. In the event there is no abutting Lane, the vehicular access shall be designed in a manner that has minimal impact on the pedestrian-oriented shopping street; and
 - c. vehicular parking, loading and facilities shall be located at the rear of the building.

Bylaw 16733 July 6, 2015

9. The maximum building Height shall not exceed 12.0 m in accordance with Section 52.

10. Signs shall comply with the regulations found in Schedule 59F.

Bylaw 17403 October 19, 2015 Effective Date: February 1, 2016

11. Urban Gardens shall comply with Section 98 of this Bylaw.

330.5 Additional Development Regulations for Discretionary Uses

- 1. The following regulations shall apply to Apartment Housing developments:
 - a. Apartment Housing shall be permitted only in buildings where the first Storey is used for commercial purposes;

Bylaw 16733 July 6, 2015

- b. the housing component shall have access at Grade, which is separate from the access for the commercial premises;
- c. where a development contains two or more Dwellings, a minimum of 7.5 m² of Amenity Area per Dwelling is required, in accordance with the provisions of Section 46 of this Bylaw; and
- d. The maximum Floor Area Ratio of Apartment Housing shall be 1.5.
- 2. The following regulations shall apply to Automotive and Minor Recreational Vehicle Sales/Rentals and Convenience Vehicle Rentals developments:
 - a. the maximum Site Area for a business shall be 2 000 m²;
 - b. servicing and repair operations shall be permitted only as Accessory Uses;
 - c. all storage, display or parking areas shall be hardsurfaced in accordance with subsection 54.6(1) of this Bylaw;

Bylaw 17062 July 6, 2015 Bylaw 17672 June 27, 2016

- all outdoor display areas that abut a Residential Zone or a Lane serving a Residential Zone shall be obscured from direct view by providing a visual screen at least 1.8 m in Height, in accordance with the provisions of subsection 55.4(6) of this Bylaw; and
- e. lighting for the display area shall be mounted on lamp standards and no exposed bulbs or strings of lights shall be used.
- 3. The following regulations shall apply to Rapid Drive-through Vehicle Services developments:
 - a. the total number of bays shall not exceed four for any given Site; and
 - b. all operations and mechanical equipment associated with this Use Class shall be located within an enclosed building.

Bylaw 17403 October 19, 2015 Effective Date: February 1, 2016

- 4. Urban Indoor Farms shall comply with Section 98 of this Bylaw.
- 5. Urban Outdoor Farms shall comply with Section 98 of this Bylaw.

340 (CB2) General Business Zone

340.1 General Purpose

The purpose of this Zone it to provide for businesses that require large Sites and a location with good visibility and accessibility along, or adjacent to, major public roadways.

340.2 Permitted Uses

Bylaw 16733 July 6, 2015

- 1. Apartment Hotel
- 2. Automotive and Equipment Repair Shops
- Bars and Neighbourhood Pubs, for less than 200 occupants and 240 m² of Public Space
- 4. Business Support Services
- 5. Commercial Schools

Bylaw 17831 November 28, 2016

6. Convenience Retail Stores

Bylaw 16224 September 10, 2012

- 7. Creation and Production Establishments
- 8. Drive-in Food Services
- 9. Equipment Rentals
- 10. Gas Bars
- 11. General Retail Stores

Bylaw 17403 October 19, 2015 Effective Date: February 1, 2016

- 12. Greenhouses, Plant Nurseries and Market Gardens
- 13. Health Services

Bylaw 16733 July 6, 2015

- 14. Hotels
- 15. Household Repair Services
- 16. Indoor Participant Recreation Services
- 17. Limited Contractor Services

Bylaw 16224

September 10, 2012

18. Major Amusement Establishments

Bylaw 16224 September 10, 2012

- 19. Minor Amusement Establishments
- 20. Minor Service Stations
- 21. Personal Service Shops
- 22. Professional, Financial and Office Support Services

Bylaw 16224 September 10, 2012

- 23. Public Libraries and Cultural Exhibits
- 24. Recycling Depots
- 25. Restaurants, for less than 200 occupants and 240 m² of Public Space
- 26. Specialty Food Services, for less than 100 occupants and 120 m² of Public Space

Bylaw 17901

- March 6, 2017
 - 27. Urban Gardens

Bylaw 17403

October 19, 2015 Effective Date: February 1, 2016

Bylaw 17901

March 6, 2017

- 28. Veterinary Services
- 29. Warehouse Sales
- 30. Fascia On-premises Signs
- 31. Freestanding On-premises Signs
- 32. Projecting On-premises Signs
- 33. Temporary On-premises Signs

340.3 Discretionary Uses

1. Animal Hospitals and Shelters

Bylaw 16733 July 6, 2015

- 0, 2015
 - 2. Apartment Housing
 - 3. Automotive/Minor Recreation Vehicle Sales/Rentals
 - 4. Auctioneering Establishments
 - Bars and Neighbourhood Pubs, for more than 200 occupants and 240 m² of Public Space, provided the Site is not adjacent to or across a lane from a Site zoned Residential
 - 6. Carnivals
 - 7. Child Care Services
 - 8. Convenience Vehicle Rentals
 - 9. Flea Markets

- 10. Fleet Services
- 11. Funeral, Cremation and Interment Services
- 12. Government Services

Bylaw 16733 July 6, 2015 Bylaw 16224 September 10, 2012

- 13. Live Work Units
- 14. Major Alcohol Sales

Bylaw 16224 September 10, 2012

- 15. Major Home Based Business
- 16. Major Service Stations

Bylaw 16224 September 10, 2012

- 17. Media Studios
- 18. Minor Alcohol Sales

Bylaw 16224 September 10, 2012

- 19. Minor Home Based Business
- 20. Mobile Catering Food Services
- 21. Motels

Bylaw 13117 July 8, 2002

- 22. Nightclubs, for less than 200 occupants and 240 m² of Public Space, if the Site is adjacent to or across a lane from a Site zoned Residential
- 23. Non-accessory Parking
- 24. Outdoor Amusement Establishments

Bylaw 16224 September 10, 2012

- 25. Pawn Stores
- 26. Private Clubs
- 27. Rapid Drive-through Vehicle Services
- 28. Recycled Materials Drop-off Centres
- 29. Religious Assembly
- 30. Residential Sales Centre
- Restaurants, for more than 200 occupants and 240 m² of Public Space, provided the Site is not adjacent to or across a lane from a Site zoned residential

Bylaw 16224 September 10, 2012

32. Secondhand Stores

- 33. Spectator Sports Establishments
- 34. Specialty Food Services, for more than 100 occupants and 120 m² of Public Space
- 35. Spectator Entertainment Establishments
- 36. Truck and Mobile Home Sales/Rentals

Bylaw 17901

March 6, 2017

37. Urban Indoor Farms

Bylaw 17403 October 19, 2015 Effective Date: February 1, 2016

- 38. Urban Outdoor Farms
- 39. Fascia Off-premises Signs
- 40. Freestanding Off-premises Signs

Bylaw 15892 October 11, 2011

- 41. Major Digital Signs
- 42. Minor Digital Signs
- 43. Minor Digital On-premises Off-premises Signs
- 44. Minor Digital On-premises Signs
- 45. Roof Off-premises Signs
- 46. Roof On-premises Signs

Bylaw 16313 January 21, 2013

45. Temporary Off-premises Signs

340.4 Development Regulations for Permitted and Discretionary Uses

- 1. The minimum Site Frontage shall be 30.0 m unless access is provided from a service road.
- 2. The maximum Floor Area Ratio shall be 3.5.

Bylaw 15735 June 20, 2011

3. A minimum Setback of 4.5 m shall be required where a Site abuts a public roadway, other than a Lane. Where adjacent commercial buildings abut the property line to form a pedestrian-oriented shopping street, no Setback shall be required.

Bylaw 15735 June 20, 2011 Bylaw 16224 September 10, 2012

4. A minimum Setback of 6.0 m shall be required where the Rear or Side Lot Line of the Site abuts the Lot line of a residential Zone.

Bylaw 15735 June 20, 2011 Bylaw 17672 June 27, 2016

5. No parking, loading, storage, trash collection, outdoor service or display area shall be permitted within a Setback. Loading, storage and trash collection areas shall be located to the rear or sides of the principal building and shall be screened from view from any adjacent Sites, public roadways or LRT line in accordance with the provisions of subsection 55.5 of this Bylaw. If the rear or sides of a Site are used for parking, an outdoor service or display area or both, and abut a Residential Zone or a Lane serving a Residential Zone, such areas shall be screened in accordance with the provisions of subsection 55.4 of this Bylaw.

Bylaw 16733 July 6, 2015 Bylaw 17831 November 28, 2016

- 6. The maximum building Height shall not exceed 14.5 m for flat, mansard and gambrel roofs, or 16.0 m for a roof type with a pitch of 4/12 (18.4 degrees) or greater, except the maximum Height for a Hotels or Apartment Hotels Use shall not exceed 30.0 m, in accordance with Section 52. Hotels or Apartment Hotels exceeding 16.0 m in Height shall be a Class B Discretionary Development.
- 7. Any business premises or multiple occupancy building having a Floor Area greater than 3 000 m² or a single wall length greater than 25.0 m visible from a public road, shall comply with the following criteria:
 - a. the roof line and building façade shall include design elements that reduce the perceived mass of the building and add architectural interest; and
 - b. Landscaping adjacent to exterior walls shall be used to minimize the perceived mass of the building and to create visual interest.
- 8. All mechanical equipment, including roof mechanical units, shall be concealed by screening in a manner compatible with the architectural character of the building or concealed by incorporating it within the building.
- 9. Signs shall comply with the regulations found in Schedule 59F.

Bylaw 17403 October 19, 2015 Effective Date: February 1, 2016

10. Urban Indoor Farms shall comply with Section 98 of this Bylaw.

340.5 Additional Development Regulations for Discretionary Uses

- 1. The following regulations shall apply to Automotive and Minor Recreational Vehicle Sales/Rentals, Convenience Vehicle Rentals and Truck and Mobile Home Sales/Rentals developments:
 - a. all storage, display and parking areas shall be hardsurfaced in accordance with subsection 54.6(1) of this Bylaw;
 - all display areas that abut a Residential Zone or a Lane serving a Residential Zone shall be screened in accordance with the provisions of subsection 55.4(4) of this Bylaw; and

c. lighting for the display areas shall be mounted on lamp standards and no exposed bulbs or strings of lights shall be used.

Bylaw 17831 November 28, 2016

- 2. The following regulations shall apply to Hotel and Apartment Hotels:
 - a. the maximum building Height shall be 30.0 m; and
 - b. in addition to the Setback requirements of subsection 340.4(3), the Development Officer may, as a condition of approval, require an additional Setback for that portion of a Hotel that exceeds 16.0 m in Height in order to protect the amenity and privacy of development in any adjacent Residential Zone. The Development Officer shall not require a total Setback greater than the Height of the building.
- 3. The following regulations shall apply to Apartment Housing developments:
 - a. Apartment Housing shall be permitted only in buildings where the first Storey is used for commercial purposes;

Bylaw 16733 July 6, 2015

- b. the housing component shall have access at Grade, which is separate from the access for the commercial premises;
- c. where a development contains two or more Dwellings, a minimum of 7.5 m² of Amenity Area per Dwelling is required, in accordance with the provisions of Section 46 of this Bylaw; and
- d. the maximum Floor Area Ratio of Apartment Housing shall be 2.0.

Bylaw 17403 October 19, 2015 Effective Date: February 1, 2016

4. Urban Outdoor Farms shall comply with Section 98 of this Bylaw.

350 (CHY) Highway Corridor Zone

350.1 General Purpose

The purpose of this Zone is to provide for high quality commercial development along those public roadways, which serve as entrance routes to the City or along limited access public roadways intended to provide a connection to entrance routes.

350.2 Permitted Uses

- Bars and Neighbourhood Pubs, for less than 200 occupants and 240 m² of Public Space, provided the Site is not adjacent to or across a Lane from a Site zoned residential
- 2. Business Support Services
- 3. Convenience Retail Stores
- 4. Convenience Vehicle Rentals
- 5. Drive-in Food Services
- 6. Gas Bars
- 7. Hotels

- 8. Minor Alcohol Sales
- 9. Minor Amusement Establishments
- 10. Minor Service Stations
- 11. Motels
- 12. Personal Service Shops
- 13. Rapid Drive-through Vehicle Services
- 14. Restaurants, for less than 200 occupants and 240 m² of Public Space
- Specialty Food Services, for less than 100 occupants and 120 m² of Public Space

Bylaw 17901 March 6, 2017

16. Urban Gardens

Bylaw 17403 October 19, 2015 Effective Date: February 1, 2016 Bylaw 17901 March 6, 2017

- 17. Fascia On-premises Signs
- 18. Freestanding On-premises Signs
- 19. Projecting On-premises Signs
- 20. Temporary On-premises Signs

350.3 Discretionary Uses

- 1. Apartment Hotels
- 2. Automotive and Equipment Repair Shops
- 3. Bars and Neighbourhood Pubs, for less than 200 occupants and 240 m² of Public Space, if the Site is adjacent to or across a Lane from a Site zoned residential
- Bars and Neighbourhood Pubs, for more than 200 occupants and 240 m² of Public Space, provided the Site is not adjacent to or across a Lane from a Site zoned residential

Bylaw 16224 September 10, 2012

- 5. Creation and Production Establishments
 - 6. Government Services
 - 7. Indoor Participant Recreation Services
 - 8. Major Alcohol Sales
 - 9. Major Amusement Establishments
 - 10. Major Service Stations

Bylaw 16224 September 10, 2012

11. Media Studios

Bylaw 13117 July 8, 2002

- 12. Nightclubs, for less than 200 occupants and 240 m² of Public Space, if the Site is adjacent to or across a Lane from a Site zoned residential
- 13. Professional, Financial and Office Support Services
- 14. Recycled Materials Drop-off Centres
- 15. Residential Sales Centre
- Restaurants, for more than 200 occupants and 240 m² of Public Space, provided the Site is not adjacent to or across a Lane from a Site zoned residential
- Specialty Food Services, for more than 100 occupants and 120 m² of Public Space

Bylaw 16224 September 10, 2012

- 18. Spectator Entertainment Establishments
- 19. Tourist Campsites

Bylaw 17901

March 6, 2017 20. Urban Indoor Farms

Bylaw 17403 October 19, 2015

Effective Date: February 1, 2016

- 21. Urban Outdoor Farms
- 22. Veterinary Services
- 23. Fascia Off-premises Signs
- 24. Freestanding Off-premises Signs

Bylaw 15892 October 11, 2011

- 25. Major Digital Signs
- 26. Minor Digital Off-premises Signs
- 27. Minor Digital On-premises Off-premises Signs
- 28. Minor Digital On-premises Signs
- 29. Roof Off-premises Signs
- 30. Roof On-premises Signs

Bylaw 16313 January 21, 2013

29. Temporary Off-premises Signs

350.4 Development Regulations for Permitted and Discretionary Uses

- 1. The minimum Site Frontage shall be 30.0 m, unless access is provided from a service road.
- 2. The maximum Floor Area Ratio shall be 1.5.

Bylaw 15735 June 20, 2011

3. A minimum Setback of 7.5 m shall be required where a Site abuts a public roadway including a Lane that serves a Residential Zone, or where a Site abuts the lot line of a Site zoned Residential;

Bylaw 15735 June 20, 2011

> 4. In addition to the Setback requirements of clause (3) above, the Development Officer may, as a condition of approving a Discretionary Use, require an additional Setback for that portion of any development that exceeds 14.0 m in Height in order to protect the privacy of any adjacent residential development. The Development Officer shall not require a total Setback greater than the Height of the building.

Bylaw 15735 June 20, 2011 Bylaw 17672 June 27, 2016

5. No parking, loading, storage, trash collection, outdoor service or display area shall be permitted within a Setback. Loading, storage and trash collection areas shall be located to the rear or sides of the principal building and shall be screened from view from any adjacent Sites, public roadways or LRT line in accordance with the provisions of subsection 55.5 of this Bylaw. If the rear or sides of a Site are used for parking, an outdoor service or display area or both, and abut a Residential Zone or a Lane serving a Residential Zone, such areas shall be screened in accordance with the provisions of subsection 55.4 of this Bylaw;

Bylaw 16733 July 6, 2015 Bylaw 17831 November 28, 2016

- 6. The maximum building Height shall not exceed 14.5 m for flat, mansard and gambrel roofs, or 16.0 m for a roof type with a pitch of 4/12 (18.4 degrees) or greater, except the maximum Height for a Hotels or Apartment Hotels Use shall not exceed 30.0 m, in accordance with Section 52. Hotels or Apartment Hotels exceeding 16.0 m in Height shall be a Class B Discretionary Development.
- Any business premises or multiple occupancy building having a Floor Area of 3 000 m² or a single wall length greater than 25.0 m visible from a public road shall comply with the following:
 - a. the roof line and the building façade shall include design elements that reduce the perceived mass of the building; and
 - b. Landscaping adjacent to exterior walls shall be used to reduce the perceived mass of the building and provide visual interest.
- 8. All mechanical equipment, including roof mechanical units, shall be screened in a manner compatible with the architectural character of the building or concealed by incorporating it within the building.
- 9. All exposed building faces shall have consistent and harmonious exterior finishing materials.
- 10. Signs shall comply with the regulations found in Schedule 59F.

Bylaw 17403 October 19, 2015 Effective Date: February 1, 2016

11. Urban Indoor Farms shall comply with Section 98 of this Bylaw.

350.5 Additional Development Regulations for Permitted and Discretionary Uses

Bylaw 17831 November 28, 2016

- Convenience Retail Stores, Convenience Vehicle Rentals and Personal Service Shops may be developed only for Uses ancillary to a Professional, Financial and Office Support Service, Motel, Hotel, Gas Bar, or Minor or Major Service Station development.
- 2. Indoor Participant Recreation Services may be developed only for a Use ancillary to a Hotel, Motel or to a Professional, Financial, and Office Support Service development.
- 3. The following regulations shall apply to Convenience Vehicle Rentals developments:
 - a. all storage, display or parking areas shall be hardsurfaced in accordance with subsection 54.6(1) of this Bylaw;
 - all display areas that abut a Residential Zone or a Lane serving a Residential Zone shall be screened in accordance with the provisions of subsection 55.4 of this Bylaw; and
 - c. lighting for the display areas shall be mounted on lamp standards and no exposed bulbs or strings of lights shall be used.

Bylaw 17403 October 19, 2015 Effective Date: February 1, 2016

4. Urban Outdoor Farms shall comply with Section 98 of this Bylaw.

360 (CO) Commercial Office Zone

360.1 General Purpose

The purpose of this Zone is to provide for medium intensity office, commercial and residential development in the inner city, around Light Rail Transit station areas or other locations offering good accessibility by both private automobile and transit.

360.2 Permitted Uses

- Bars and Neighbourhood Pubs, for less than 200 occupants and 240 m² of Public Space, provided the Site is not adjacent to or across a Lane from a Site zoned Residential
- 2. Business Support Services
- 3. Commercial Schools
- 4. Government Services
- 5. Health Services
- 6. Minor Alcohol Sales

7. Minor Amusement Establishments

Bylaw 16224 September 10, 2012

- 8. Public Libraries and Cultural Exhibits
- 9. Professional, Financial and Office Support Services
- 10. Restaurants, for less than 200 occupants and 240 m² of Public Space
- Specialty Food Services, for less than 100 occupants and 120 m² of Public Space

Bylaw 17403 October 19, 2015 Effective Date: February 1, 2016

- 12. Urban Gardens
- 13. Fascia On-premises Signs
- 14. Freestanding On-premises Signs
- 15. Projecting On-premises Signs
- 16. Temporary On-premises Signs

360.3 Discretionary Uses

- 1. Apartment Hotels
- 2. Apartment Housing
- Bars and Neighbourhood Pubs, for less than 200 occupants and 240 m² of Public Space, if the Site is adjacent to or across a Lane from a Site zoned residential
- 4. Bars and Neighbourhood Pubs, for more than 200 occupants and 240 m² of Public Space, provided the Site is not adjacent to or across a Lane from a Site zoned residential

Bylaw 16224 September 10, 2012

- 5. Creation and Production Establishments
- 6. Child Care Services
- 7. Convenience Retail Stores
- 8. Funeral, Cremation and Interment Services
- 9. General Retail Stores
- 10. Hotels
- 11. Indoor Participant Recreation Services

Bylaw 16224 September 10, 2012

- 12. Live Work Units
- 13. Major Alcohol Sales

Bylaw 16224 September 10, 2012

14. Major Home Based Business

Bylaw 16224 September 10, 2012

15. Media Studios

Bylaw 16224 September 10, 2012

16. Minor Home Based Business

Bylaw 13117 July 8, 2002

- 17. Nightclubs, for less than 200 occupants and 240 m² of Public Space, if the Site is adjacent to or across a Lane from a Site zoned residential
- 18. Personal Service Shops
- 19. Private Clubs
- 20. Restaurants, for more than 200 occupants and 240 m² of Public Space, provided the Site is not adjacent to or across a Lane from a Site zoned residential
- 21. Specialty Food Services, for more than 100 occupants and 120 m² of Public Space

Bylaw 16224 September 10, 2012

22. Spectator Entertainment Establishments

Bylaw 17403 October 19, 2015 Effective Date: February 1, 2016

- 23. Urban Outdoor Farms
- 24. Fascia Off-premises Signs
- 25. Freestanding Off-premises Signs

Bylaw 15892 October 11, 2011

- 25. Minor Digital Off-premises Signs
- 26. Minor Digital On-premises Off-premises Signs
- 27. Minor Digital On-premises Signs
- 28. Roof Off-premises Signs
- 29. Roof On-premises Signs

Bylaw 16313 January 21, 2013

30. Temporary Off-premises Signs

360.4 Development Regulations for Permitted and Discretionary Uses

1. The maximum Floor Area Ratio shall be 4.0 for office and commercial development. This may be increased to a maximum Floor Area Ratio of 7.0 if

the development includes Apartment Housing, provided the office and commercial development shall not exceed a Floor Area Ratio of 4.0.

Bylaw 15735 June 20, 2011

- 2. A minimum Setback of 4.5 m shall be required where a Site abuts a public roadway, other than a Lane, and where the Site abuts the lot line of a Site zoned residential except:
 - a. where adjacent commercial buildings abut the property line to form a pedestrian-oriented shopping street, no Yard shall be required.

Bylaw 15735 June 20, 2011 Bylaw 16733 July 6, 2015

> 3. In addition to the Setback requirements in clause (2), above, the Development Officer may, as a condition of approval of a Discretionary Use, require an additional Setback for that portion of the development that exceeds 16.0 m in Height. The Development Officer shall consider privacy and a Sun Shadow Impact Study when any development is adjacent to a Residential Zone.

Bylaw 15735 June 20, 2011 Bylaw 17672 June 27, 2016

4. No parking, loading, storage, trash collection, outdoor service or display area shall be permitted within a Setback. Loading, storage and trash collection areas shall be located to the rear or sides of the principal building and shall be screened from view from any adjacent Sites, public roadways or LRT line in accordance with the provisions of subsection 55.5 of this Bylaw. If the rear or sides of a Site are used for parking, an outdoor service or display area and abut a Residential Zone or a Lane serving a Residential Zone, such areas shall be screened in accordance with the provisions of subsection 55.4 of this Bylaw.

Bylaw 16733 July 6, 2015 Bylaw 17831 November 28, 2016

- 5. The maximum building Height shall not exceed 23.0 m in accordance with Section 52, except that the Development Officer may, at their discretion, allow a greater Height, not to exceed a maximum of 40.0 m where this would not adversely affect the privacy and amenity of development in any adjacent Residential Zone. Any development exceeding 23.0 m in Height shall be a Class B Development.
- 6. Signs shall comply with the regulations found in Schedule 59F.

Bylaw 17403 October 19, 2015 Effective Date: February 1, 2016

7. Urban Gardens shall comply with Section 98 of this Bylaw.

360.5 Additional Development Regulations for Discretionary Uses

- 1. The following regulations shall apply to Apartment Housing developments:
 - a. Apartment Housing shall be permitted only in buildings where the first

Storey is used for commercial purposes;

Bylaw 16733 July 6, 2015

- b. the housing component shall have access at Grade that is separate from the access for the commercial premises; and
- c. if a development contains two or more Dwellings, a minimum of 7.5 m² of Amenity Area per Dwelling is required, in accordance with the provisions of Section 46 of this Bylaw.

Bylaw 17403 October 19, 2015 Effective Date: February 1, 2016

2. Urban Outdoor Farms shall comply with Section 98 of this Bylaw.

Bylaw 15446 July 21, 2010 Bylaw 15834 July 18, 2011

370 (CB3) Commercial Mixed Business Zone

370.1 General Purpose

Bylaw 17831

November 28, 2016

The purpose of this Zone is to create a mixed-use zone to provide for a range of medium intensity Commercial Uses as well as enhance opportunities for residential development in locations near high capacity transportation nodes, including Transit Avenues or other locations offering good accessibility. This Zone is not intended to accommodate "big box" style commercial development that utilizes significant amounts of surface parking, nor is it intended to be located abutting any Zone that allows Single Detached Housing as a Permitted Use, without appropriate site interface provisions.

370.2 Permitted Uses

- 1. Apartment Housing
- 2. Bars and Neighbourhood Pubs
- 3. Business Support Services
- 4. Child Care Services
- 5. Commercial Schools
- 6. Convenience Retail Stores

Bylaw 16224 September 10, 2012

- 7. Creation and Production Establishments
- 8. General Retail Stores
- 9. Government Services
- 10. Health Services
- 11. Household Repair Services

Bylaw 15953 November 13, 2012

12. Lodging Houses

Bylaw 16224 September 10, 2012

- 13. Media Studios
- 14. Minor Alcohol Sales
- 15. Minor Amusement Establishments
- 16. Minor Home Based Business
- 17. Personal Service Shops
- 18. Private Education Services
- 19. Professional, Financial and Office Support Services
- 20. Public Education Services
- 21. Public Libraries and Cultural Exhibits
- 22. Restaurants

Bylaw 16224 September 10, 2012

- 23. Secondhand Stores
- 24. Specialty Food Services

Bylaw 17403 October 19, 2015 Effective Date: February 1, 2016

- 25. Urban Gardens
- 26. Fascia On-premises Signs
- 27. Freestanding On-premises Signs
- 28. Projecting On-premises Signs
- 29. Temporary On-premises Signs

370.3 Discretionary Uses

- 1. Apartment Hotels
- 2. Extended Medical Treatment Centre
- 3. Hotels
- 4. Indoor Participant Recreation Services
- 5. Live Work Unit
- 6. Major Alcohol Sales
- 7. Major Amusement Establishments
- 8. Major Home Based Business
- 9. Minor Impact Utility Services
- 10. Nightclubs

11. Non-accessory Parking

Bylaw 16224 September 10, 2012

- 12. Pawn Stores
- 13. Private Clubs
- 14. Residential Sales Centre
- 15. Spectator Entertainment Establishments

Bylaw 17901 March 6, 2017

16. Urban Indoor Farms

Bylaw 17403 October 19, 2015 Effective Date: February 1, 2016

- 17. Urban Outdoor Farms
- 18. Veterinary Services
- 19. Warehouse Sales
- 20. Fascia Off-premises Signs
- 21. Freestanding Off-premises Signs

Bylaw 15892 October 11, 2011

- 22. Major Digital Signs
 - 23. Minor Digital Off-premises Signs
 - 24. Minor Digital On-premises Off-premises Signs
 - 25. Minor Digital On-premises Signs

370.4 Development Regulations

Bylaw 17831 November 28, 2016

- 1. Residential, Residential Related and Basic Service Uses shall only be allowed:
 - a. where they are located primarily above Grade; and
 - b. as part of a mixed Use development combined with Commercial or Community, Educational, Recreational and Cultural Service Uses.
- 2. Dwellings and Sleeping Units may be located at Grade provided they are developed:
 - a. at the rear of the building, adjacent to a Lane; or
 - b. in the case of a corner Site, at the rear of the building or on the flanking public roadway.
- 3. If Apartment Housing contains two or more Dwellings, a minimum Amenity Area of 7.5 m² per Dwelling shall be provided.
- Restaurants and Bars and Neighbourhood Pubs shall not exceed a capacity of 417 Occupants or 500 m² of Public Space, and shall be located on and oriented toward a public roadway where practical, other than a Lane.

- Specialty Food Services shall not exceed a capacity of 167 Occupants or 200 m² of Public Space, and shall be located on and oriented toward a public roadway where practical, other than a Lane.
- 6. Nightclubs shall not exceed a capacity of 250 Occupants or 300 m² of Public Space, and shall not share a Site with, or a Site that is abutting, adjacent to, or across a Lane from, a Residential Zone.
- 7. General Retail Stores or Warehouse Sales shall not exceed a Floor Area of 2000 m². The Development Officer must consider, among other factors, building massing and scale as well as the pedestrian-oriented nature of an area when considering any request to vary the maximum Floor Area.

```
Bylaw 16224
September 10, 2012
Bylaw 17831
November 28, 2016
```

- 8. Any development with a drive-through service window shall conform to the following regulations:
 - a. the drive-through component shall form part of a mixed Use building and shall not be-located in a freestanding building onto itself;
 - b. the location, orientation and Setback of drive-through service windows shall be to the satisfaction of the Development Officer and shall minimize the onsite and off-site traffic impacts and have regard for safety and the pedestrian environment of local shopping streets;
 - c. drive-through service windows shall be oriented away from the Front Yard and placed, wherever possible, at the rear of the building;
 - the design, finishing and siting of such development shall achieve a compatible relationship with surrounding development and a high standard of appearance when viewed from adjacent roadways;
 - e. a minimum of six in-bound queuing spaces shall be provided for vehicles approaching the drive-through service window. One out-bound queuing space shall be provided on the exit side of each service position and this space shall be located so as not to interfere with service to the next vehicle;
 - f. Landscaping shall be used to screen and soften the impact of the drivethrough service window.

Bylaw 17831

November 28, 2016

9. Floor Area Ratio:

The maximum Floor Area Ratio for non-Residential Uses shall be 4.0, and the maximum Floor Area Ratio for Residential and Residential-Related Uses shall be 6.0. In mixed Use buildings, the total Floor Area Ratio for all Uses shall not exceed 7.0.

10. Building Height:

Bylaw 16733 July 6, 2015

- a. The maximum building Height shall not exceed 6.0 m;
- b. Notwithstanding the above, the Development Officer may increase the building Height to a maximum of 45.0 m if the additional Height

accommodates Residential or Residential-Related Uses and:

- i. Adjacent buildings abut the Lot line to form a pedestrian-oriented shopping street; or
- ii. the development consists of a podium that forms part of an existing or future pedestrian-oriented shopping street; or
- iii. the Site is located on a Transit Avenue.

Adverse environmental impacts such as sun shadow and wind shall be minimized in accordance with Section 14 of this Bylaw. Any development exceeding 36.0 m or ten Storeys in Height shall become a Class B Development.

11. Building Setback:

A minimum Setback of 3.0 m shall be required from all Lot lines except that there shall be no Setback from the Front or Side Lot Lines where:

- a. adjacent buildings abut the Lot line to form a pedestrian-oriented shopping street; or
- b. the development consists of a podium that forms part of an existing or future pedestrian-oriented shopping street; or
- c. the Site is located on a Transit Avenue.

If any of the criteria in 12(a), (b), or (c) above are met, the Development Officer may allow a maximum Setback of 2.5 m on the Front or Side Lot Lines to accommodate street related activities, such as sidewalk cafes, architectural features and Landscaping that contribute to the pedestrian-oriented shopping character of the area. Where no Setback is provided, development shall be subject to an encroachment agreement in accordance with Section 15(7) of this Bylaw.

- 12. A minimum Setback of 7.5 m shall be provided where the Rear Lot Line or Side Lot Line abuts a Zone that allows Single Detached Housing as a Permitted Use. This Setback may be reduced to 3.0 m where the new development consists of a commercial podium that forms part of a pedestrian-oriented shopping street and adverse environmental impacts such as sun shadow and wind are minimized, in accordance with Section 14 of this Bylaw.
- 13. Signs shall comply with the regulations of Schedule 59F.
- 14. Wherever feasible, vehicular access shall be from the flanking roadway or abutting Lane. In the event there is no abutting Lane or flanking roadway, the vehicular access shall be designed in a manner that has minimal impact on abutting public roadways.
- 15. Vehicular parking, loading and facilities shall be located at the rear of the building.
- 16. On Sites where surface parking is provided, a concept plan shall be provided demonstrating how a minimum Floor Area Ratio of 0.8 could be achieved through future phases of development. Such concept plans are intended to illustrate how future densification could be accommodated without prejudicing future development, and shall not imply a commitment or obligation to such future development.

Bylaw 17831 November 28, 2016

- 17. Non-accessory parking shall not be located at Grade, and shall not interfere with a pedestrian-oriented, mixed-Use area.
- 18. No parking, loading, storage, trash collection, outdoor service or display area shall be permitted within a Setback area.

Bylaw 17672 June 27, 2016

- 19. Loading, storage and trash collection areas shall be located to the rear or sides of the principal building and shall be screened from view from any adjacent Sites, public roadways or LRT line in accordance with the provisions of subsection 55.4 of this Bylaw. If the rear or sides of a Site are used for parking or an outdoor service or display area and abut a Residential Zone or a Lane serving a Residential Zone, such areas shall be screened in accordance with the provisions of 5 of this Bylaw.
- 20. Service function areas, such as loading docks, truck parking, and utility meters, shall be incorporated into the overall design theme of the building and/or landscape.

Bylaw 17403 October 19, 2015 Effective Date: February 1, 2016

- 21. Urban Outdoor Farms shall comply with Section 98 of this Bylaw.
- 22. Urban Gardens shall comply with Section 98 of this Bylaw.

370.5 Urban Design Regulations

- 1. Any development with a Floor Area greater than 3000 m² or a single wall length greater than 25.0 m visible from a public road, shall comply with the following criteria:
 - a. the roof line and building façade shall include design elements that reduce the perceived mass of the building and add architectural interest; and
 - b. Landscaping adjacent to exterior walls shall be used to minimize the perceived mass of the building and to create visual interest.
- 2. Where a building exceeds 14.0 m or four Storeys and abuts a Zone that allows Single Detached Housing as a Permitted Use, a minimum stepback of 1.0 m per Storey, to a maximum of 6.0 m, shall be required for that portion of the building exceeding 14.0 m or four Storeys.
- 3. Any development with a building Height greater than 23.0 m or six Storeys shall address massing and building articulation in accordance with the following regulations:
 - a. Podium

Bylaw 17062 July 6, 2015

- i. A podium shall be required, the maximum Height of which shall not exceed 3 Storeys or 13.0 m.
- ii. The podium shall include design elements that create a pedestrian oriented built form, such as but not limited to articulation around

Edmonton Zoning Bylaw 12800

entrance ways, roof treatment, setbacks and stepbacks in the building mass, building articulation, and the architectural treatment of the facades.

- iii. The podium shall incorporate weather protection in the form of a wide canopy or any other architectural element on façades wherever active commercial frontages exist.
- b. Tower
 - i. The tower shall be differentiated from the podium, but should reinforce some of the design details, materials, and architectural expression from the podium.
 - ii. Towers shall stepback from the front podium wall a minimum of <u>3.0 m</u>.
 - iii. The minimum distance between non-residential towers shall be 20.0 m.
 - iv. The minimum distance between a residential tower and any other tower shall be 25.0 m
- 4. All mechanical equipment, including roof mechanical units, shall be concealed by screening in a manner compatible with the architectural character of the building or concealed by incorporating it within the building.
- 5. Where the Site is part of a pedestrian oriented shopping street or a Transit Avenue, the following regulations shall apply, at the discretion of the Development Officer:
 - a. The architectural treatment of the building shall include features such as:
 - i. Entrance features;
 - ii. Canopies; and
 - iii. Features that lend visual interest and create a human scale.
 - b. A minimum of 60% of ground floor commercial façades fronting onto a public roadway other than a Lane shall have clear glazing on the exterior.
 - c. Building entrances and windows shall be oriented toward a public roadway, other than a Lane.
 - d. On corner Sites, the façade treatment shall wrap around the side of the building to provide a consistent profile.
- 6. Principal building entrances for any Use shall be designed for universal accessibility. Level changes from the sidewalk to entrances of buildings shall be minimized. Sidewalk furniture and other elements shall be located out of the travel path to ensure they are not obstacles to building access.
- 7. Residential and Residential-Related Uses shall have a separate entrance at Grade from non-Residential Uses. Entrances shall be differentiated through distinct architectural treatment.

400 Industrial Zones_

400 (IB) Industrial Business Zone

Bylaw 14127 January 11, 2006

400.1 General Purpose

The purpose of this Zone is to provide for industrial businesses that carry out their operations such that no nuisance is created or apparent outside an enclosed building and such that the Zone is compatible with any adjacent non-industrial Zone, and to accommodate limited, compatible non-industrial businesses. This Zone should normally be located on the periphery of industrial areas and adjacent to arterial or major collector roadways.

400.2 Permitted Uses

1. Business Support Services

Bylaw 16224 September 10, 2012

- 2. Creation and Production Establishments
- 3. Equipment Rentals, provided that all equipment and goods for rent are contained within an enclosed building
- 4. Gas Bars
- 5. General Industrial Uses
- 6. Major Alcohol Sales

Bylaw 16224 September 10, 2012

- 7. Major Service Stations
- 8. Minor Alcohol Sales

Bylaw 16224 September 10, 2012

- 9. Minor Service Stations
- 10. Professional, Financial and Office Support Services
- Specialty Food Services, for less than 100 occupants and 120 m² of Public Space

Bylaw 17901 March 6, 2017

- 12. Fascia On-premises Signs
- 13. Freestanding On-premises Signs
- 14. Projecting On-premises Signs
- 15. Temporary On-premises Signs

400.3 Discretionary Uses

- 1. Animal Hospitals and Shelters
- 2. Auctioneering Establishments, provided that all goods and equipment to be

Edmonton Zoning Bylaw 12800

auctioned are stored and displayed within an enclosed building

- 3. Automotive and Equipment Repair Shops
- 4. Automotive and Minor Recreation Vehicle Sales/Rentals

Bylaw 13117 July 8, 2002

5. Bars and Neighbourhood Pubs, for less than 200 occupants and 240 m² of Public Space if adjacent to or across a Lane from a Site zoned residential

Bylaw 17643 May 25, 2016

- 6. Child Care Services
- 7. Commercial Schools
- 8. Convenience Retail Stores
- 9. Convenience Vehicle Rentals
- 10. Drive-in Food Services
- 11. Flea Markets
- 12. Fleet Services
- 13. Funeral, Cremation and Interment Services

Bylaw 17403

October 19, 2015 Effective Date: February 1, 2016

- 14. Greenhouses, Plant Nurseries and Gardens Centres
- 15. Health Services
- 16. Indoor Participant Recreation Services
- 17. Limited Contractor Services

Bylaw 16224 September 10, 2012

- 18. Media Studios
- 19. Minor Amusement Establishments
- 20. Mobile Catering Food Services

Bylaw 13117 July 8, 2002

- 21. Nightclubs, for less than 200 occupants and 240 m² of Public Space, if adjacent to or across a Lane from a Site zoned residential
- 22. Outdoor Participant Recreation Services
- 23. Personal Service Shops
- 24. Private Clubs
- 24. Rapid Drive-through Vehicle Services
- 25. Recycling Depots
- 26. Recycled Materials Drop-off Centres
- 27. Religious Assembly, excluding rectories, manses, dormitories, convents,

monasteries and other residential buildings

28. Residential Sales Centres

Bylaw 13117 July 8, 2002

- 29. Restaurants, for less than 200 occupants and 240 m² of Public Space, if adjacent to or across a Lane from a Site zoned residential
- Specialty Food Services, for more than 100 occupants and 120 m² of Public Space
- 31. Truck and Mobile Home Sales/Rentals

Bylaw 17901 March 6, 2017

32. Urban Gardens

Bylaw 17403 October 19, 2015 Effective Date: February 1, 2016

- 33. Urban Indoor Farms
- 34. Urban Outdoor Farms
- 33. Vehicle and Equipment Sales/Rentals
- 34. Veterinary Services
- 35. Warehouse Sales
- 36. Fascia Off-premises Signs
- 37. Freestanding Off-premises Signs

Bylaw 15892 October 11, 2011

- 38. Major Digital Signs
- 39. Minor Digital Off-premises Signs
- 40. Minor Digital On-premises Off-premises Signs
- 41. Minor Digital On-premises Signs
- 41. Roof On-premises Signs

Bylaw 16313 January 21, 2013

42. Temporary Off-premises Signs

400.4 Development Regulations for Permitted and Discretionary Uses

- 1. Where this Zone is applied along a major collector or higher standard public roadway, the minimum Site Frontage shall be 30.0 m, unless access is provided from a service road.
- 2. The maximum Floor Area Ratio shall be 1.2.

Bylaw 15735 June 20, 2011

3. A minimum Setback of 6.0 m shall be required where any lot line of a Site abuts a public roadway, other than a Lane, or abuts the property line of a Site zoned residential.

Bylaw 15735 June 20, 2011

4. No parking, loading, storage, trash collection, outdoor service or display area shall be permitted within a Setback.

Bylaw 16733 July 6, 2015 Bylaw 17832 November 28, 2016

- 5. The maximum Height shall not exceed 12.0 m in accordance with Section 52, except that the Development Officer may, notwithstanding Section 11.3, grant a variance to permit a greater Height for a building housing a General Industrial Use up to a maximum of 14.0 m, where this is required to facilitate the industrial development of the Use involved.
- 6. Signs shall comply with the regulations found in Schedule 59F.

Bylaw 17403 October 19, 2015 Effective Date: February 1, 2016

7. Urban Gardens shall comply with Section 98 of this Bylaw.

400.5 Additional Development Regulations for Discretionary Uses

- 1. The following regulations shall apply to Convenience Vehicle Rentals developments:
 - a. all storage, display or parking areas shall be hardsurfaced in accordance with subsection 54.6 of this Bylaw;

Bylaw 17672 June 27, 2016

- all display areas that abut a Residential Zone or a Lane serving a Residential Zone shall be screened, in accordance with the provisions of subsection 55.4(6) of this Bylaw; and
- c. lighting for the display areas shall be mounted on lamp standards and no exposed bulbs or strings of lights shall be used.
- 2. Automotive and Minor Recreational Vehicle Sales/Rentals, Vehicle and Equipment Sales/Rentals shall comply with provisions of this Zone for Convenience Vehicle Rentals developments. The Development Officer may attach conditions to this Discretionary Use regarding the size, location, screening and landscaping of the outdoor vehicular display areas, to ensure that development is compatible with the appearance of surrounding developments.
- 3. The minimum Floor Area for a Warehouse Sales establishment shall not be less than 1 000 m² unless at least 50% of the Floor Area of the establishment is used for warehousing or storage of the goods sold or distributed from the establishment.

Bylaw 17403 October 19, 2015 Effective Date: February 1, 2016

- 4. Urban Indoor Farms shall comply with Section 98 of this Bylaw.
- 5. Urban Outdoor Farms shall comply with Section 98 of this Bylaw.

Bylaw 17643 May 25, 2016

6. Child Care Services shall comply with Section 80 of this Bylaw.

410 (IL) Light Industrial Zone

Bylaw 14127 January 11, 2006

410.1 General Purpose

Bylaw 17831 November 28, 2016

The primary purpose of this Zone is to provide for high quality, light industrial developments that operate in such a manner that no nuisance factor is created or apparent outside an enclosed building. Limited outdoor activities (loading, service, storage, etc.) that are accessory to a principal Use may occur providing the scale of such activities does not unduly conflict with the primary purpose of this Zone or dominate the use of the site. This Zone is intended for sites located on, or in proximity to, arterial or collector roadways within an industrial area; or wherever required to implement the objectives of a Plan or land use study.

410.2 Permitted Uses

- 1. Animal Hospitals and Shelters
- 2. Business Support Services

Bylaw 16224 September 10, 2012

- 3. Creation and Production Establishments
- 4. Fleet Services
- 5. General Industrial Uses
- 6. Limited Contractor Services

Bylaw 16224 September 10, 2012

- 7. Media Studios
- 8. Professional, Financial and Office Support Services
- 9. Special Industrial Uses

Bylaw 17901

March 6, 2017

- 10. Urban Indoor Farms
- 11. Veterinary Services
- 12. Fascia On-premises Signs
- 13. Freestanding On-premises Signs
- 14. Projecting On-premises Signs
- 15. Temporary On-premises Signs

410.3 Discretionary Uses

1. Auctioneering Establishments

Bylaw 17643 May 25, 2016

- 2. Child Care Services
- 3. Convenience Retail Stores
- 4. Convenience Vehicle Rentals
- 5. Equipment Rentals

Bylaw 16224 September 10, 2012

- 6. Flea Market
- 7. Funeral, Cremation and Interment Services

Bylaw 17403 October 19, 2015 Effective Date: February 1, 2016

- 8. Greenhouses, Plant Nurseries and Garden Centres
- 9. Recycling Depots
- 10. Specialty Food Services

Bylaw 17901 March 6, 2017

11. Urban Gardens

Bylaw 17403 October 19, 2015 Effective Date: February 1, 2016

- 12. Urban Outdoor Farms
- 13. Fascia Off-premises Signs
- 14. Freestanding Off-premises Signs

Bylaw 15892 October 11, 2011

- 15. Major Digital Signs
- 16. Minor Digital Off-premises Signs
- 17. Minor On-premises Off-premises Signs
- 18. Minor Digital On-premises Signs
- 19. Roof On-premises Signs

Bylaw 16313 January 21, 2013

17. Temporary Off-premises Signs

410.4 Development Regulations for Permitted and Discretionary Uses

- 1. Where this Zone is applied along a major collector or higher standard public roadway, the minimum Site Frontage shall be 30 m, unless access is provided from a service road.
- 2. The maximum Floor Area Ratio shall be 1.2. The maximum FAR may be increased to 1.6 where underground parking is provided. In such a case, the application shall be considered a Discretionary Use.

Bylaw 15735 June 20, 2011

3. A minimum Setback of 6.0 m shall be required where any lot line of a Site abuts a public roadway, other than a Lane, or abuts the property line of a Site zoned residential.

Bylaw 15735 June 20, 2011

4. No parking, loading, storage, trash collection, outdoor service or display area shall be permitted within a Setback.

Bylaw 17832

November 28, 2016

5. The maximum Height shall not exceed 14.0 m, except that the Development Officer may, notwithstanding Section 11.3, grant a variance to permit a greater Height for a building housing a General Industrial Use up to a maximum of 18.0 m, where this is required to facilitate the industrial development of the Use involved.

Bylaw 17062 July 6, 2015

6. Notwithstanding the other regulations of this Zone, where this Zone abuts a residentially zoned Site with a maximum Height of 14 m or less, the following regulations shall apply:

Bylaw 15735 June 20, 2011

a. a minimum Setback of 7.5 m shall be required from any building to any property line common with a residential Zone. No surface parking or loading facilities shall be located within this Setback area. The Development Officer may use variance power to reduce this Setback to a minimum of 3.0 m where an acceptable combination of screening and berming is provided to screen the parking and loading area from the abutting site;

Bylaw 16224 September 10, 2012

b. no outdoor parking, trash collection or outdoor storage areas shall be developed within 3.0 m of any property line that abuts a residential Zone;

Bylaw 16224 September 10, 2012 Bylaw 17727 August 22, 2016

- c. a solid screen Fence, 1.83 m in Height, shall be installed along all property lines that abut a residential Zone, except for common flanking Front Yard boundaries; and
- d. design techniques including, but not limited to, the use of sloped roofs, variations in building setbacks and articulation of building façades, shall be employed in order to minimize the perception of massing of the building when viewed from adjacent residential areas and roadways.

Bylaw 17831 November 28, 2016

7. Convenience Retail Stores and Specialty Food Services shall not be allowed in any freestanding structure that is separate from a principal building and must be integrated with, and Accessory to, a Permitted or Discretionary Use within

this Zone.

8. Signs shall comply with the regulations found in Schedule 59F.

Bylaw 17403 October 19, 2015

Effective Date: February 1, 2016

- 9. Urban Indoor Farms shall comply with Section 98 of this Bylaw.
- 10. Urban Outdoor Farms shall comply with Section 98 of this Bylaw.
- 11. Urban Gardens shall comply with Section 98 of this Bylaw.

Bylaw 17643 May 25, 2016

12. Child Care Services shall comply with Section 80 of this Bylaw.

420 (IM) Medium Industrial Zone

Bylaw 14127 January 11, 2006

420.1 General Purpose

The purpose of this Zone is to provide for manufacturing, processing, assembly, distribution, service and repair Uses that carry out a portion of their operation outdoors or require outdoor storage areas. Any nuisance associated with such Uses should not generally extend beyond the boundaries of the Site. This Zone should normally be applied on the interior of industrial areas adjacent to collector and local industrial public roadways such that Uses are separated from any adjacent residential areas by a higher quality Industrial or Commercial Zone.

420.2 Permitted Uses

- 1. Animal Hospitals and Shelters
- 2. Equipment Rentals
- 3. Fleet Services
- 4. General Contractor Services
- 5. General Industrial Uses
- 6. Vehicle and Equipment Sales/Rentals
- 7. Land Treatment
- 8. Recycling Depots
- 9. Recycled Materials Drop-off Centres
- 10. Temporary Storage

Bylaw 17403 October 19, 2015 Effective Date: February 1, 2016

- 11. Urban Gardens
- 12. Urban Indoor Farms
- 13. Fascia On-premises Signs
- 14. Fascia Off-premises Signs, where they are not within 100.0 m of a Residential

Zone

- 15. Freestanding On-premises Signs
- 16. Freestanding Off-premises Signs, where they are not within 100.0 m of a Residential Zone
- 17. Projecting On-premises Signs
- 18. Roof On-premises Signs, where they are not within 100.0 m of a Residential Zone
- 19. Temporary On-premises Signs

420.3 Discretionary Uses

- 1. Auctioneering Establishments
- 2. Automotive and Equipment Repair Shops

Bylaw 16224 September 10, 2012

eptember 10, 2012

- 3. Creation and Production Establishments
- 4. Flea Markets
- 4. Natural Resource Developments
- 5. Residential Sales Centres
- 6. Fascia Off-premises Signs, where they are within 100.0 m of a Residential Zone
- 7. Freestanding Off-premises Signs, where they are within 100.0 m of a Residential Zone

Bylaw 17403 October 19, 2015 Effective Date: February 1, 2016

8. Urban Outdoor Farms

Bylaw 15892 October 11, 2011

- 9. Major Digital Signs
- 10. Minor Digital Off-premises Signs
- 11. Minor On-premises Off-premises Signs
- 12. Minor Digital On-premises Signs
- 13. Roof Off-premises Signs
- 14. Roof On-premises Signs, where they are within 100.0 m of a Residential Zone

Bylaw 16313 January 21, 2013

14. Temporary Off-premises Signs

420.4 Development Regulations for Permitted and Discretionary Uses

1. The maximum Floor Area Ratio shall be 2.0.

Bylaw 15735 June 20, 2011

2. A minimum Setback of 3.0 m shall be required where any lot line of a Site abuts a public roadway, other than a Lane. If any lot line of the Site abuts a property line of a Residential Zone, a minimum Setback of 6.0 m shall be required.

Bylaw 15735 June 20, 2011

3. No parking, loading, storage, trash collection, outdoor service or display area shall be permitted within a Setback.

Bylaw 16733 July 6, 2015

- 4. The maximum building Height shall be 18.0 m.
- 5. Signs shall comply with the regulations found in Schedule 59G.

Bylaw 17403 October 19, 2015 Effective Date: February 1, 2016

- 6. Urban Indoor Farms shall comply with Section 98 of this Bylaw.
- 7. Urban Outdoor Farms shall comply with Section 98 of this Bylaw.
- 8. Urban Gardens shall comply with Section 98 of this Bylaw.

430 (IH) Heavy Industrial Zone

Bylaw 14127 January 11, 2006

430.1 General Purpose

Bylaw 17831 November 28, 2016

The purpose of this Zone is to provide for industrial Uses that, due to their appearance, noise, odour, risk of toxic emissions, or fire and explosion hazards are incompatible with residential, commercial, and other land Uses. This Zone should normally be located on the interior of industrial or agricultural areas, such that it does not interfere with the safety, Use, amenity or enjoyment of any surrounding Zones.

430.2 Permitted Uses

- 1. General Industrial Uses that are characterized by one or more of the following features:
 - a. large land requirements for storage, outdoor service, assembly, processing or fabricating operations;
 - b. the creation of nuisances that extend beyond the boundaries of the Site and that may have a deleterious effect on other Zones due to their appearance, noise, or odour; and
 - c. the use of materials or processing operations that requires separation from

other developments, due to risk of toxic emissions or fire and explosion hazards.

- 2. Land Treatment
- 3. Fascia On-premises Signs
- 4. Fascia Off-premises Signs, where they are not within 100.0 m of a Residential Zone
- 5. Freestanding On-premises Signs
- 6. Freestanding Off-premises Signs, where they are not within 100.0 m of a Residential Zone
- 7. Projecting On-premises Signs
- 8. Roof On-premises Signs, where they are not within 100.0 m of a Residential Zone
- 9. Temporary On-premises Signs

430.3 Discretionary Uses

- 1. Adult Mini-Theatres
- 2. Flea Markets
- 3. General Contractor Services
- 4. General Industrial Uses, other than those listed as Permitted Uses
- 5. Natural Resource Developments
- 6. Recycled Materials Drop-off Centres
- 7. Residential Sales Centres
- 8. Temporary Storage

Bylaw 17901 March 6, 2017

9. Urban Gardens

Bylaw 17901

March 6, 2017

10. Urban Indoor Farms

Bylaw 17901

March 6, 2017

- 11. Urban Outdoor Farms
- 12. Fascia Off-premises Signs, where they are within 100.0 m of a Residential Zone
- 13. Freestanding Off-premises Signs, where they are within 100.0 m of a Residential Zone

Bylaw 15892 October 11, 2011

- 14. Major Digital Signs
- 15. Minor Digital Off-premises Signs
- 16. Minor On-premises Off-premises Signs
- 17. Minor Digital On-premises Signs

- 18. Roof Off-premises Signs
- 19. Roof On-premises Signs, where they are within 100.0 m of a Residential Zone

Bylaw 16313 January 21, 2013

20. Temporary Off-premises Signs

430.4 Development Regulations for Permitted and Discretionary Uses

- 1. The minimum Site Area shall be 1 ha.
- 2. The maximum Floor Area Ratio shall be 2.0.

Bylaw 15735 June 20, 2011

3. A minimum Setback of 3.0 m shall be required where any lot line of a Site abuts a public roadway, other than a Lane.

Bylaw 15735 June 20, 2011

- 4. No parking, loading, storage, trash collection, outdoor service or display area shall be permitted within a Setback.
- 5. Notwithstanding clause (3) above, the Development Officer may require a greater Setback for those components of an industrial development that may interfere with the safety or amenity of developments upon abutting lands, having particular regard to any Separation Spaces required by Provincial regulations.

Bylaw 16733 July 6, 2015

6. The maximum building Height shall be 30.0 m.

Bylaw 12808 May 30, 2001

- 7. Notwithstanding Clause (6), above, the Development Officer, using discretion, may vary Height to a maximum of 75.0m to accommodate building features necessary to the operation of an existing Industrial Use where the Height of the structure is consistent with the Height of existing development. This shall apply to additions to existing development but not to new development.
- 8. Signs shall comply with the regulations found in Schedule 59G.

500 Urban Service Zones_

510 (US) Urban Services Zone

510.1 General Purpose

The purpose of this Zone is to provide for publicly and privately owned facilities of an institutional or community service nature.

510.2 Permitted Uses

- 1. Cemeteries
- 2. Child Care Services
- 3. Community Recreation Services
- 4. Government Services
- 5. Public Education Services and Private Education Services
- 6. Public Libraries and Cultural Exhibits

Bylaw 16831 June 9, 2014

- 7. Public Parks
- 8. Religious Assembly

Bylaw 17403 October 19, 2015 Effective Date: February 1, 2016

9. Urban Gardens

Bylaw 17901

- March 6, 2017 10. Fascia On-premises Signs
 - 11. Projecting On-premises Signs
 - 12. Temporary On-premises Signs

510.3 Discretionary Uses

Bylaw 15953

November 13, 2012

- 1. Commercial Schools, only when a temporary or part time use of an existing Permitted Use development
- 2. Detention and Correction Services
- 3. Exhibition and Convention Centres
- 4. Extended Medical Treatment Services

Bylaw 15404

April 26, 2010

5. Funeral, Cremation and Interment Services

Bylaw 15953

- November 13, 2012
 - 6. Group Homes
 - 7. Group Homes for Senior Citizens, where integrated with any other Permitted or Discretionary Use of this Zone

- 8. Health Services
- 9. Indoor Participant Recreation Services

Bylaw 15953

November 13, 2012

- 9. Lodging Houses for Senior Citizens, where integrated with any other Permitted or Discretionary Use of this Zone
- 10. Natural Science Exhibits
- 11. Outdoor Participant Recreation Services
- 12. Private Clubs
- 13. Protective and Emergency Services
- 14. Recycled Materials Drop-off Centres
- 15. Specialty Foods Services, Restaurants, and Bars and Neighbourhood Pubs may be considered as Accessory Uses when integrated with another Permitted or Discretionary Use development provided they are for less than 100 occupants and 120 m² of Public Space and that the Site location is not adjacent to or across from a Site zoned residential
- 16. Spectator Entertainment Establishments
- 17. Spectator Sports Establishments
- 18. Temporary Shelter Services

Bylaw 17901 March 6, 2017

19. Urban Indoor Farms

Bylaw 17901

March 6, 2017

20. Urban Outdoor Farms

Bylaw 15735

June 20, 2011

- 19. Freestanding Off-premises Signs, in a location where such Signs lawfully existed as of the Effective Date of this Bylaw, and that such Signs shall not be subject to the Setback provisions of this Zone
- 20. Freestanding On-premises Signs

Bylaw 15892

October 11, 2011

- 21. Minor Digital Off-premises Signs
- 22. Minor On-premises Off-premises Signs
- 23. Minor Digital On-premises Signs

510.4 Development Regulations for Permitted and Discretionary Uses

Bylaw 15735

June 20, 2011

1. The minimum Front Setback shall be 6.0 m.

Bylaw 15735

June 20, 2011

2. The minimum Rear Setback shall be 7.5 m.

Bylaw 15735 June 20, 2011

3.

The minimum Side Setback shall be 4.5 m.

Bylaw 16733 July 6, 2015

- 4. The maximum building Height shall be 10.0 m.
- 5. Where, in the opinion of the Development Officer, it is unreasonable for a development to comply with clause (1), (2), (3) or (4) due to characteristics fundamental to the nature of the Use, the Development Officer may relax the conditions of clause (1), (2), (3) or (4), as required. In such cases, a Permitted Use shall become a Discretionary Use.
- 6. Signs shall comply with the regulations found in Schedule 59C.

Bylaw 17403 October 19, 2015 Effective Date: February 1, 2016

7. Urban Gardens shall comply with Section 98 of this Bylaw.

510.5 Additional Development Regulations for Discretionary Uses

1. Where development does not comply with the requirements of subsection 510.4 (1), its design, siting, landscaping, screening and buffering shall minimize and compensate for any objectionable aspects or potential incompatibility with development in abutting Zones.

Bylaw 16032 March 12, 2012 Bylaw 17831 November 28, 2016

2. Where this Zone abuts the A Zone, the Development Officer, in consultation with the General Manager of the Citizen Services, may require an environmental review, in accordance with subsection 540.4(5) of this Bylaw.

Bylaw 17403 October 19, 2015 Effective Date: February 1, 2016

3. Urban Outdoor Farms shall comply with Section 98 of this Bylaw.

520 (PU) Public Utility Zone

520.1 General Purpose

The purpose of this Zone is to provide for a system or works that is used to provide for public consumption, benefit, convenience or use such as water or steam, sewage disposal, public transportation, irrigation, drainage, fuel, electric power, heat, waste management and telecommunications.

520.2 Permitted Uses

- 1. Land Treatment
- 2. Minor Impact Utility Services
- 3. Protective and Emergency Services

Edmonton Zoning Bylaw 12800

Bylaw 17403 October 19, 2015 Effective Date: February 1, 2016

- 4. Urban Gardens
- 5. Fascia On-premises Signs
- 6. Projecting On-premises Signs
- 7. Temporary On-premises Signs

520.3 Discretionary Uses

- 1. Major Impact Utility Services
- 2. Public Parks
- 3. Recycled Materials Drop-off Centres

Bylaw 17901

March 6, 2017

4. Urban Indoor Farms

Bylaw 17403 October 19, 2015 Effective Date: February 1, 2016

5. Urban Outdoor Farms

Bylaw 15735

June 20, 2011

- 6. Freestanding Off-premises Signs, in a location where such Signs lawfully existed as of the Effective Date of this Bylaw, and that such Signs shall not be subject to the Setback provisions of this Zone
- 7. Freestanding On-premises Signs

Bylaw 15892

- October 11, 2011
 - 8. Minor Digital Off-premises Signs, in a location where such Signs lawfully existed as of the effective date of Bylaw 15892
 - 9. Minor Digital On-premises Off-premises Signs, in a location where such Signs lawfully existed as of the effective date of Bylaw 15892
 - 10. Minor Digital On-premises Signs, in a location where such Signs lawfully existed as of the effective date of Bylaw 15892

520.4 Development Regulations for Permitted and Discretionary Uses

Bylaw 15735 June 20, 2011 1. The minimum Front Setback shall be 6.0 m. Bylaw 15735 June 20, 2011 2. The minimum Rear Setback shall be 7.5 m. Bylaw 15735 June 20, 2011 3. The minimum Side Setback shall be 4.5 m. Bylaw 15888

September 26, 2011

4. The maximum building Height shall be 10.0 m, except that the maximum

building Height shall be 18.0 m on Sites of 0.75 ha or greater. Where a building exceeds 10.0 m in Height, the subject Site shall be designed, landscaped, screened and buffered and the building shall be located so as to minimize and compensate for any objectionable aspects or potential incompatibility with development in abutting Zones.

- 5. Except as provided for in clause (6), developments in this Zone shall comply with the Industrial Performance Standards applicable to the IB Zone.
- 6. Notwithstanding clause (5), if this Zone is located in the interior of an industrial area mainly abutting the IM or IH Zone for the most part and does not abut any Residential Zone, it shall comply with the Performance Standards applicable to the IM and IH Zone.
- 7. Where it is unreasonable for a development to comply with clause (1), (2), (3), (4) or (5) because of characteristics fundamental to the provision of infrastructure services, the Development Officer may relax requirements of clause (1), (2), (3) or (4), as required, and he may relax the requirements of clause (5), provided the development complies with the Performance Standards of the IM and IH Zones. In either case, a Permitted Use shall become a Discretionary Use.
- 8. Signs shall comply with the regulations found in Schedule 59C.

Bylaw 17403 October 19, 2015 Effective Date: February 1, 2016

9. Urban Gardens shall comply with Section 98 of this Bylaw.

520.5 Additional Development Regulations for Discretionary Uses

 Where a development does not comply with the requirements of subsections 520.4(1) and (2), its design, siting, landscaping, screening and buffering shall minimize and compensate for any objectionable aspects or potential incompatibility with development in abutting Zones.

Bylaw 16032 March 12, 2012 Bylaw 17831 November 28, 2016

- Where this Zone abuts the A Zone, the Development Officer, in consultation with the General Manager of Citizen Services, may require an Environmental Impact Assessment in accordance with the requirements of subsection 540.4(5) of this Bylaw.
- 3. Public Parks shall be developed in this Zone only in conjunction with and on the same Site as a Permitted or another Discretionary Use in this Zone.

Bylaw 17403 October 19, 2015 Effective Date: February 1, 2016

4. Urban Outdoor Farms shall comply with Section 98 of this Bylaw.

530 (AP) Public Parks Zone

530.1 General Purpose

Bylaw 16831 June 9, 2014 Bylaw 17831 November 28, 2016

The purpose of this Zone is to provide an area of public land for active and passive recreational Uses, and allow for an opportunity for public schools.

530.2 Permitted Uses

- 1. Carnivals, for periods not exceeding four days
- 2. Child Care Services
- 3. Community Recreation Services
- 4. Indoor Participant Recreation Services
- 5. Outdoor Participant Recreation Services
- 6. Public Park

Bylaw 17403 October 19, 2015 Effective Date: February 1, 2016

- 7. Urban Gardens
- 8. Fascia On-premises Signs
- 9. Projecting On-premises Signs
- 10. Temporary On-premises Signs

530.3 Discretionary Uses

1. Natural Science Exhibits

Bylaw 16831

June 9, 2014

- 2. Public Education Services
- 3. Public Libraries and Cultural Exhibits
- 4. Restaurants, for less than 100 occupants and 120 m² of Public Space
- Specialty Foods Services, for less than 100 occupants and 120 m² of Public Space
- 6. Spectator Entertainment Establishments
- 7. Spectator Sports Establishments
- 8. Tourist Campsites
- 9. Freestanding On-premises Signs

530.4 Development Regulations for Permitted and Discretionary Uses

Bylaw 15735 June 20, 2011

1. The minimum Front Setback shall be 6.0 m.

Bylaw 15735

June 20, 2011 2. T

The minimum Rear Setback shall be 7.5 m.

Bylaw 15735 June 20, 2011

- 3. The minimum Side Setback shall be 4.5 m.
- 4. The maximum building Height shall be 10.0 m unless otherwise approved by the Development Officer where deemed appropriate for the Use and having regard to the Height allowed in adjacent Zones.

Bylaw 16831 June 9, 2014

- When reviewing Development Permit applications for any Discretionary Use in this Zone, the Development Officer shall consider any impacts that these Uses may have on the capacity of the park system to meet public needs.
- 6. Signs shall comply with the regulations in Schedule 59C.

Bylaw 17403 October 19, 2015 Effective Date: February 1, 2016

7. Urban Gardens shall comply with Section 98 of this Bylaw.

531 (NA) Natural Areas Protection Zone

Bylaw 14679 August 28, 2007

531.1.General Purpose

The purpose of this Zone is to conserve, preserve and restore identified natural areas, features and ecological processes.

531.2.Permitted Uses

a. Natural Areas

531.3. Discretionary Uses

- a. Fascia On-premises Signs
- b. Freestanding On-premises Signs

531.4. Development Regulations for Permitted and Discretionary Uses

- a. The boundary of this Zone shall include the extent of the Natural Area and buffer in accordance with the information requirements from the Natural Area Management Plan as addressed in subsection 14.8(4)(a).
- b. A Natural Area Management Plan shall be prepared to assess the proposed land use activities on both the site and on adjacent sites and the potential impacts of such activities on the management of the natural area, as per the provisions of Section 14.8.

Bylaw 16733 July 6, 2015

c. Accessory buildings are permitted on lands classified as Natural Areas and may

Edmonton Zoning Bylaw 12800

be approved by the Development Officer, where deemed appropriate, as per the Natural Area Management Plan, for the specific purpose of servicing the Natural Area in accordance with the provisions in Sections 14.8(4)(b) and 50.4.

d. Signs shall comply with the regulations in Schedule 59K.

540 (A) Metropolitan Recreation Zone

540.1 General Purpose

The purpose of this Zone is to preserve natural areas and parkland along the river, creeks, ravines and other designated areas for active and passive recreational uses and environment protection in conformance with Plan Edmonton and the North Saskatchewan River Valley Area Redevelopment Plan.

540.2 Permitted Uses

Bylaw 17403 October 19, 2015 Effective Date: February 1, 2016

1. Urban Gardens

Bylaw 17901 March 6, 2017

- 2. Minor Home Based Business
- 3. Public Park
- 4. Fascia On-premises Signs
- 5. Projecting On-premises Signs
- 6. Temporary On-premises Signs

540.3 Discretionary Uses

- 1. Carnivals
- 2. Child Care Services
- 3. Community Recreation Services
- 4. Exhibition and Convention Facilities

Bylaw 17403 October 19, 2015 Effective Date: February 1, 2016

- 5. Greenhouses, Plant Nurseries and Garden Centres
- 6. Indoor Participant Recreation Services
- 7. Major Home Based Business
- 8. Minor Impact Utility Services
- 9. Natural Resource Development
- 10. Natural Science Exhibits
- 11. Outdoor Participant Recreation Services
- 12. Protective and Emergency Services
- 13. Public Libraries and Cultural Exhibits

- 14. Single Detached Dwelling
- 15. Spectator Entertainment Establishments
- 16. Spectator Sports Establishments
- 17. Tourist Campsites
- 18. Freestanding On-premises Signs

540.4 Development Regulations for Permitted and Discretionary Uses

Bylaw 15735 June 20, 2011

1. The minimum Front Setback shall be 7.5 m.

Bylaw 15735 June 20, 2011

2.

The minimum Rear Setback shall be 7.5 m.

Bylaw 15735 June 20, 2011

3. The minimum Side Setback shall be 7.5 m.

Bylaw 16733 July 6, 2015

- 4. The maximum building Height shall be 10.0 m unless otherwise approved by the Development Officer where deemed appropriate for the Use.
- 5. An environmental review for all developments may be required prior to the issuance of a Development Permit at the discretion of the Development Officer.
- 6. Where a Single Detached Dwelling is developed in this Zone, a maximum of one Dwelling per lot shall be allowed.

Bylaw 12961

Feb. 4, 2002 7.

Signs shall comply with the regulations found in Schedule 59H.

Bylaw 17403 October 19, 2015

Effective Date: February 1, 2016

- 8. Urban Gardens shall comply with Section 98 of this Bylaw.
- 9. Urban Outdoor Farms shall comply with Section 98 of this Bylaw.

541 (AN) River Valley Activity Node Zone

Bylaw 12835 September 5, 2001

541.1 General Purpose

The purpose of this Zone is to allow for limited commercial development within activity nodes in designated areas of parkland along the river, creeks and ravines, for active and passive recreational uses, tourism uses, and environmental protection in conformance with Plan Edmonton, the Ribbon of Green Master Plan, and the North Saskatchewan River Valley Area Redevelopment Plan.

541.2 Permitted Uses

- 1. Community Recreation Services
- 2. Exhibition and Convention Facilities

Bylaw 17403 October 19, 2015 Effective Date: February 1, 2016

3. Urban Gardens

Bylaw 17901 March 6, 2017

Bylaw 17403 October 19, 2015 Effective Date: February 1, 2016

- 4. Greenhouses, Plant Nurseries and Garden Centres
- 5. Natural Science Exhibits
- 6. Outdoor Participant Recreation Services
- 7. Public Libraries and Cultural Exhibits
- 8. Public Park
- 9. Fascia On-premises Signs
- 10. Projecting On-premises Signs
- 11. Temporary On-premises Signs

541.3 Discretionary Uses

Discretionary Uses are listed in the Appendices.

541.4 Development Regulations for Permitted and Discretionary Uses

- 1. No development, except essential sewer utility crossings, shall be allowed in the Environmental Protection Sector as shown on the Maps in the Appendices.
- 2. The maximum building Height shall be 10.0 m unless otherwise approved by the Development Officer, where deemed appropriate for the Use.

Bylaw 17831 November 28, 3016

3. The Development Officer shall require the submission of an environmental review for all major facility permits, as defined by the North Saskatchewan River Valley Area Redevelopment Plan Bylaw, and all major Development Permits, and recommendations contained within the review shall be met as a condition of the issuance of a Development Permit, to the satisfaction of the Development Officer.

Bylaw 17831 November 28, 2016

- 4. The Development Officer may require the submission of an environmental review for other Uses, and recommendations contained within the review shall be met as a condition of the issuance of a Development Permit, to the satisfaction of the Development Officer.
- 5. A parking impact assessment shall be required for all major facility and major

Edmonton Zoning Bylaw 12800

development permit applications, and recommendations for the provision of parking facilities contained within the review shall be met as a condition of the issuance of a Development Permit, to the satisfaction of the Development Officer.

6. Development Permits for signs shall be reviewed both independently and as a component of the general streetscape of the applicable portion of the park to ensure that the sign is compatible with the general intent of the Master Plan, to the satisfaction of the Development Officer.

Bylaw 17403 October 19, 2015 Effective Date: February 1, 2016

- 7. Urban Gardens shall comply with Section 98 of this Bylaw
- 8. Urban Outdoor Farms shall comply with Section 98 of this Bylaw.

541.5 Development Regulations for Discretionary Uses

1. As listed on the individual attached Appendices.

Appendix I

Fort Edmonton Park

1. Area of Application

The Fort Edmonton Park, located on Lot Block A, Plan 852 1469, north of Brander Drive and 66 Avenue and west of Whitemud Drive, is a unique historical, recreational, educational and cultural attraction nestled in the North Saskatchewan River Valley in Edmonton. The Park is divided into two Sectors, as shown on the attached map. The Environmental Protection Sector includes environmentally sensitive areas which will be preserved in their natural state, with development permitted only in the Activity Sector with such development to be guided by Council approved Master Plans.

2. Discretionary Uses

- 1. Carnivals
- 2. Child Care Services
- 3. Indoor Participant Recreation Services
- 4. Minor Impact Utility Services
- 5. Natural Resource Development
- 6. Single Detached Dwelling
- 7. Spectator Entertainment Establishments
- 8. Spectator Sports Establishments
- 9. Freestanding On-premises Signs and all other types of Signs
- 10. Specialty Foods Services, not to exceed 100 occupants nor 120 m² of public space for establishments approved after the date of this Bylaw
- 11. Restaurants, not to exceed 100 occupants nor 120 m² of public space for establishments approved after the date of this Bylaw

Bylaw 17831 November 28, 2016

- 12. Bars and Neighbourhood Pubs, only as accessory Use to a Hotel, and not to exceed 100 occupants nor 120 m² of public space for establishments approved after the date of this Bylaw
- 13. Hotels, not to exceed 85 rooms

Bylaw 17831

November 28, 2016

- 14. General Retail Stores, as accessory Use to a permitted Use
- 15. Automotive and Equipment Repair Shops

Bylaw 17901

March 6, 2017

16. Urban Indoor Farms

Bylaw 17901

March 6, 2017

17. Urban Outdoor Farms

Bylaw 17831 November 28, 2016

18. Such accessory Uses as required for the operation, administration, maintenance, customer information and service, temporary storage, and visitor amenities for the park, to the satisfaction of the Development Officer

3. Additional Development Regulations for Discretionary Uses

Bylaw 17831

November 28, 2016

- 1. Development Permits shall only be issued for Specialty Food Services, Restaurants and Hotels Uses contained in either buildings listed on the *Register of Historical Resources in Edmonton* or modern reproductions of such Heritage Buildings.
- 2. Where a Single Detached Dwelling is developed in this Zone, a maximum of one Dwelling per lot shall be allowed.

Bylaw 17831

November 28, 2016

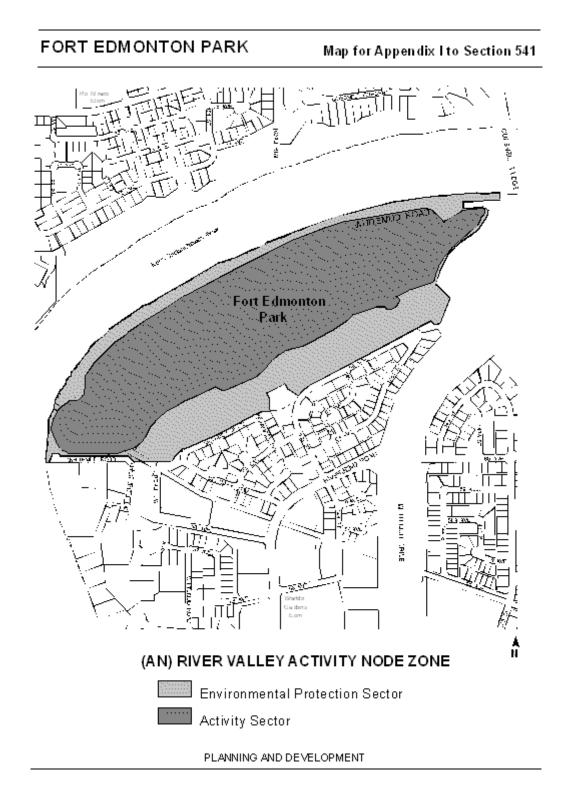
3. Where an Equipment Repair Shop is developed in this Zone, this Use is limited to servicing the vehicular and equipment repair and maintenance needs of other uses within the site.

Bylaw 17831 November 28, 2016

4. The Development Officer may approve a custom brewery and up to two custom bakery facilities on the site as accessory to the General Retail Stores Uses.

Bylaw 17831 November 28, 2016

- 5. The following Uses will be limited on this site, for establishments approved after the date of this Bylaw, as described below:
 - a. the number of Hotels shall not exceed 3;
 - b. the number of Specialty Food Services will not exceed 5;
 - c. the number of Restaurants will not exceed 5; and
 - d. the number of Bars and Neighbourhood Pubs will not exceed 1 per Hotel.



Appendix II

MUTTART CONSERVATORY

1. Area of Application

The Muttart Conservatory, located on portions of River Lots 17 and 19, Plan Edmonton, and Block A, Plan 1096EO, south of 98 Avenue and west of 96A Street, is a unique recreational and educational attraction nestled in the North Saskatchewan River Valley in Edmonton. The site is divided into two Sectors, as shown on the attached map. The Environmental Protection Sector will be preserved in its current state, with development permitted only in the Activity Area Sector with such development to be guided by Council approved Master Plans.

2. Discretionary Uses

- 1. Child Care Services
- 2. Indoor Participant Recreation Services
- 3. Minor Impact Utility Services
- 4. Natural Resource Development
- 5. Spectator Entertainment Establishments
- 6. Freestanding On-premises Signs and all other types of Signs
- 7. Specialty Foods Services, not to exceed 100 occupants nor 120 m² of public space for establishments approved after the date of this Bylaw
- 8. Restaurants, not to exceed 225 occupants nor 270m² of public space for establishments approved after the date of this Bylaw

Bylaw 17831

November 28, 2016

9. General Retail Stores, as accessory to a permitted Use

Bylaw 17831

November 28, 2016

10. Such accessory Uses as required for the operation, administration, maintenance, customer information and service, temporary storage, and visitor amenities for the park, to the satisfaction of the Development Officer

Bylaw 17901 March 6, 2017

11. Urban Indoor Farms

Bylaw 17901

March 6, 2017

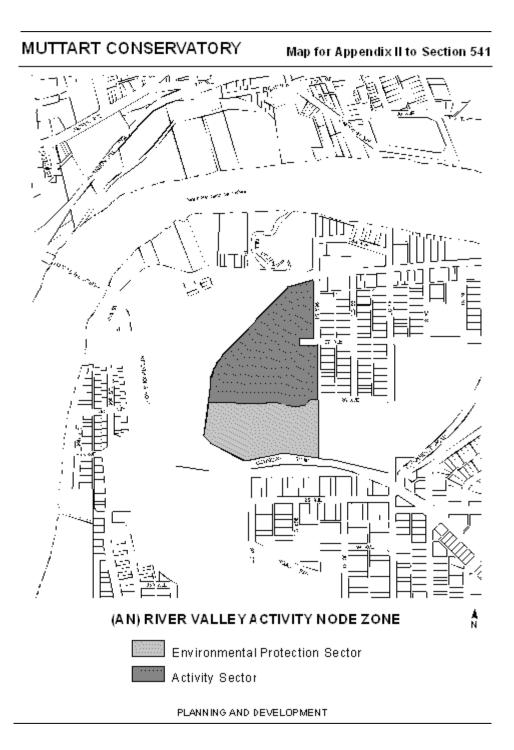
12. Urban Outdoor Farms

2. Additional Development Regulations for Discretionary Uses

Bylaw 17831

November 28, 2016

1. Specialty Food Services and Restaurants shall be accessory to the community, recreational, educational and cultural Uses, and limited to one of each type of establishment for the site.



Appendix III

Bylaw 14704 August 24, 2007

LOUISE MCKINNEY RIVERFRONT

1. Area of Application

The Louise McKinney Riverfront is a unique recreational, cultural and educational attraction nestled in the North Saskatchewan River Valley in Edmonton. The objective of the Louise McKinney open space development is to preserve and conserve the natural beauty of the river valley in a balanced context with development.

2. Discretionary Uses

- 1. Child Care Services
- 2. Carnivals
- 3. Equipment Rentals
- 4. General Retail Stores
- 5. Indoor Participant Recreation Services
- 6. Outdoor Amusement Establishments
- 7. Private Clubs
- 8. Restaurants, for less than 200 occupants and 240 m² of Public Space
- Specialty Foods Services for less than 100 occupants and 120 m² of Public Space
- 10. Spectator Entertainment Establishments
- 11. Such accessory uses as required for the operation, administration, maintenance, customer information and service, temporary storage, and visitor amenities for the park, to the satisfaction of the Development Officer

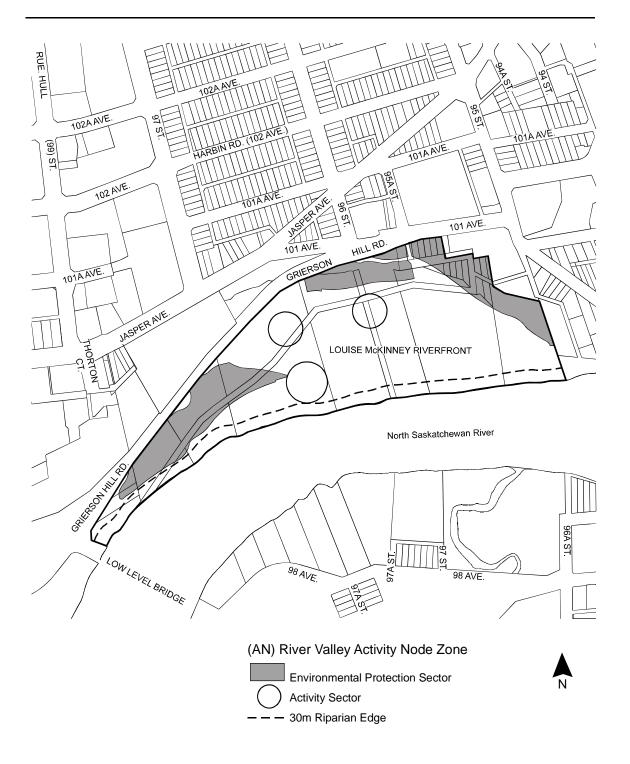
3. Additional Development Regulations for Discretionary Uses

Bylaw 17831 November 28, 2016

- 1. The following Uses will be limited on this site, for establishments approved after the date of this Bylaw, as described below:
 - a. the number of Specialty Food Services will not exceed 3;
 - b. the number of Restaurants will not exceed 2.

Louise McKinney Park

Map for Appendix III to Section 541



Appendix IV

Bylaw 16176 July 16 2012

THE EDMONTON VALLEY ZOO

1. Area of Application

The Edmonton Valley Zoo, located on Lot 13R Block 30, Plan 450MC,NW-24-52-25-4, NE-24-52-25-4, south of Buena Vista Road and east of 139 Street, offers a unique opportunity for the citizens of Edmonton and out-of-town visitors to view animals, plants and other objects in nature through live animal displays, interpretation and conservation practices. Development of the Valley Zoo is to be guided by the Council approved Master Plan.

2. Discretionary Uses

- 1. Carnivals
- 2. Child Care Services
- 3. Equipment Rentals
- 4. General Retail Stores, as accessory use to a permitted use
- 5. Indoor Participant Recreation Services
- 6. Outdoor Amusement Establishments
- 7. Outdoor Participant Recreation Services
- 8. Private Education Services
- 9. Minor Impact Utility Services
- 10. Spectator Entertainment Establishments
- 11. Spectator Sports Establishments
- 12. Restaurants, not to exceed 225 occupants nor 270 m² of public space for establishments approved after the date of this Bylaw
- 13. Specialty Foods Services, not to exceed 100 occupants nor 120 m² of public space for establishments approved after the date of this Bylaw

Bylaw 17901 March 6, 2017

14. Urban Indoor Farms

Bylaw 17901

March 6, 2017

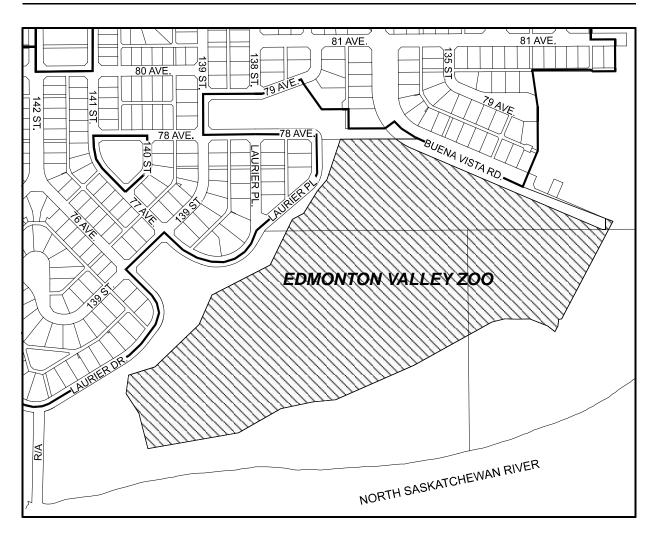
- 15. Urban Outdoor Farms
- 16. Such accessory uses as required for the operation, administration, maintenance, customer information and service, temporary storage, and visitor amenities for the park, to the satisfaction of the Development Officer
- 17. Freestanding On-premises Signs and all other types of Signs

3. Development Regulations for Discretionary Uses

- 1. The following uses will be limited on this site, for establishments approved after the date of this Bylaw, as described below:
 - The maximum number of permanent food services associated with any combination of Restaurants and Specialty Food Services shall not exceed 3.

The Edmonton Valley Zoo

Map for Appendix IV to Section 541



(AN) River Valley Activity Node Zone

Activity Sector

Last Revised –May 2017

550 (MA) Municipal Airport Zone

550.1 General Purpose

The purpose of this Zone is to provide for the operations of the Municipal Airport.

550.2 Permitted Uses

- 1. Aircraft Sales/Rentals
- 2. The following Use Classes, provided they directly serve the operations or users of the Municipal Airport or are directly related to the maintenance or operation of private and commercial aircraft:
 - a. General Industrial Uses; and
 - b. Government Services
- 3. Fascia On-premises Signs
- 4. Freestanding On-premises Signs
- 5. Projecting On-premises Signs
- 6. Temporary On-premises Signs

550.3 Discretionary Uses

- 1. The following Use Classes, provided they directly service the operation or users of the Municipal Airport:
 - a. Convenience Vehicle Rentals
 - b. Fleet Services
 - c. Hotels
 - Specialty Foods Services, Restaurants, Bars and Neighbourhood Pubs, for less than 100 occupants and 120 m² of Public Space, when integrated with another Permitted or Discretionary Use
- 2. Spectator Sports Establishments
- 3. Train Stations

Bylaw 15735 June 20, 2011

4. Freestanding Off-premises Signs, in a location where such Signs lawfully existed as of the Effective Date of this Bylaw, and that such Signs shall not be subject to the Setback provisions of this Zone

Bylaw 15892 October 11, 2011

- 5. Minor Digital Off-premises Signs, in a location where such Signs lawfully existed as of the effective date of Bylaw 15892
- 6. Minor Digital On-premises Off-premises Signs, in a location where such Signs lawfully existed as of the effective date of Bylaw 15892
- 7. Minor Digital On-premises Signs, in a location where such Signs lawfully existed as of the effective date of Bylaw 15892

Bylaw 16313 January 21, 2013

- 8. Temporary Off-premises Signs
- 9. Temporary On-premises Signs

550.4 Development Regulations for Permitted and Discretionary Uses

1. The maximum Floor Area Ratio shall be 2.0.

Bylaw 15735 June 20, 2011

2. A minimum Setback of 6.0 m shall be required where any lot line of a Site abuts a public roadway other than a Lane, or abuts the property line of a Site zoned residential.

Bylaw 15735 June 20, 2011

3. No parking, loading, storage, trash collection, outdoor service or display area shall be permitted within a Setback.

Bylaw 16859 June 24, 2014 Bylaw 17832 November 28, 2016

- 4. The maximum building Height shall be 14.0 m, except that the Development Officer may, notwithstanding Section 11.3, grant a variance to permit a greater Height for: General Industrial Uses used for the storage, maintenance and servicing of aircraft; Aircraft Sales or Rentals; and Hotels.
- 5. All General Industrial Uses shall comply with the Industrial Performance Standards for the IB Zone.
- 6. Signs shall comply with the regulations found in Schedule 591.

550.5 Additional Development Regulations for Discretionary Uses

- 1. Notwithstanding any other provision of this Bylaw, the following regulations shall apply to Spectator Sports Establishments:
 - a. this Use Class shall be limited to Auto Racing;
 - b. the location of the use shall be generally contained to the northern half of the Site, within an area bound on the north by the Yellowhead Highway, bound on the east by 109 Street, bound on the south by the projection of 120 Avenue, and bound on the west by the projection of 120 Street;
 - c. this Use Class shall be restricted to a single event per calendar year, of no greater duration than four (4) days, inclusive of set up and removal time, and a Development Permit must be obtained for each event;
 - d. race vehicles shall only be allowed to operate between the hours of 10:00 and 18:00;
 - e. the Development Officer may apply conditions that, are necessary to ensure compatibility with airport operations, community interests and race requirements;
 - f. in addition to the notification requirements of this Bylaw, notification of the issuance of a Development Permit for this Use Class shall also be sent to

the Presidents of the following Community Leagues and Business Associations:

- Calder;
- Central McDougall;
- Inglewood;
- Lauderdale;
- Prince Charles;
- Prince Rupert;
- Queen Mary Park;
- Sherbrooke;
- Spruce Avenue;
- Westwood;
- Inglewood Business Association; and
- Kingsway Business Association;
- g. each applicant for a Development Permit shall monitor noise at distances set by the Development Officer, and shall submit the results of this monitoring to the Development Officer within two weeks of the event for which the Development Permit has been issued.

551 (MA1) Municipal Airport Airfield Zone

551.1 General Purpose

The purpose of this Zone is to provide for the operation of the municipally owned airport (Edmonton City Centre Airport), which carries over the development rights of the former MA Zone and allows additional opportunity for airport related office development.

Bylaw 15847 August 29, 2011

551.2 Permitted Uses

- 1. Aircraft Sales/Rentals
- 2. General Industrial Uses
- 3. Government Services
- 4. Non-accessory Parking
- 5. Professional, Financial and Office Support Services
- 6. Fascia On-premises Signs
- 7. Freestanding On-premises Signs

- 8. Projecting On-premises Signs
- 9. Temporary On-premises Signs

Bylaw 15847 August 29, 2011

551.3 Discretionary Uses

- 1. Bars and Neighbourhood Pubs
- 2. Convenience Vehicle Rentals
- 3. Fleet Services
- 4. Hotels
- 5. Restaurants
- 6. Specialty Foods Services
- 7. Spectator Sports Establishments
- 8. Freestanding Off-premises Signs

Bylaw 15892 October 11, 2011

- 11. Minor Digital Off-premises Signs, in a location where such Signs lawfully existed as of the effective date of Bylaw 15892
- 12. Minor Digital On-premises Off-premises Signs, in a location where such Signs lawfully existed as of the effective date of Bylaw 15892
- 13. Minor Digital On-premises Signs, in a location where such Signs lawfully existed as of the effective date of Bylaw 15892

Bylaw 16313

January 21, 2013

14. Temporary Off-premises Signs

551.4 Development Regulations for Permitted and Discretionary Uses

- 1. In considering any application for development, the Development Officer shall have regard for the Edmonton City Centre Airport Concept Plan, originally approved July 27, 1998, as it may be amended from time to time.
- 2. The maximum Floor Area Ratio shall be 2.0.

Bylaw 15735 June 20, 2011

3. A minimum Setback of 6.0 m shall be required where any lot line of a Site abuts a public roadway, other than a Lane.

Bylaw 15735

June 20, 2011

4. No parking, loading, storage, trash collection, outdoor service or display area shall be permitted within a Setback.

Bylaw 16859 June 24, 2014 Bylaw 17832 November 28, 2

November 28, 2016

5. The maximum building Height shall be 14.0 m, except that the Development Officer may, notwithstanding Section 11.3, grant a variance to permit a greater Height for General Industrial Uses used for the storage, maintenance and servicing of aircraft; Aircraft Sales or Rentals; and Hotels. Bylaw 15847 August 29, 2011

- 6. All General Industrial Uses shall:
 - a. comply with the Industrial Performance Standards for the IB Zone.
 - i. directly serve the operations or users of the Edmonton City Centre Airport; or
 - ii. be directly related to the maintenance or operation of private and commercial aircraft.
- 7. Signs shall comply with the regulations found in Schedule 591.

551.5 Additional Development Regulations for Discretionary Uses

- 1. Notwithstanding any other provision of this Bylaw, the following regulations shall apply to Spectator Sports Establishments:
 - a. this Use Class shall be limited to Auto Racing;
 - b. the location of the Use shall be generally contained to the northern half of the Site, within an area bound on the north by the Yellowhead Highway, bound on the east by 109 Street, bound on the south by the projection of 120 Avenue, and bound on the west by the projection of 120 Street;
 - c. this Use Class shall be restricted to a single event per calendar year, of no greater duration than four (4) days, inclusive of set up and removal time, and a Development Permit must be obtained for each event;
 - d. race vehicles shall only be allowed to operate between the hours of 10:00 and 18:00;
 - e. the Development Officer may apply conditions that are necessary to ensure compatibility with airport operations, community interests and race requirements;
 - f. in addition to the notification requirements of this Bylaw, notification of the issuance of a Development Permit for this Use Class shall also be sent to the Presidents of the following Community Leagues and Business Associations:
 - Calder;
 - Central McDougall;
 - Inglewood;
 - Lauderdale;
 - Prince Charles;
 - Prince Rupert;
 - Queen Mary Park;
 - Sherbrooke;

- Spruce Avenue;
- Westwood;
- Inglewood Business Association; and
- Kingsway Business Association;
- g. each applicant for a Development Permit shall monitor noise at distances set by the Development Officer, and shall submit the results of this monitoring to the Development Officer within two weeks of the event for the Development Permit has been issued.

Bylaw 15847

August 29, 2011

- 2. Convenience Vehicle Rentals, Fleet Services, Hotels, Specialty Foods Services, Restaurants, and Bars and Neighbourhood Pubs shall directly service the operations or users of the Edmonton City Centre Airport.
- 3. Specialty Foods Services, Restaurants and Bars and Neighbourhood Pubs shall:
 - a. have a capacity of not more than 100 occupants or 120 m² of Public Space, and
 - b. be integrated with another Permitted or Discretionary Use
- 4. Freestanding Off-premises Signs shall be located only where such Signs lawfully existed as of the Effective Date of this Bylaw 15847, and shall not be subject to the Setback provisions of this Zone.

552 (MA2) Municipal Airport Business Industrial Zone

552.1 General Purpose

The purpose of this Zone is to establish a Zone adjacent to the runways and taxiways of the (Edmonton City Centre Airport), which carries over the development rights of the former MA Zone and allows some additional business industrial opportunities, based on the IB Zone.

552.2 Permitted Uses

- 1. Aircraft Sales/Rentals
- 2. Business Support Services
- 3. Commercial Schools
- 4. Equipment Rentals
- 5. Gas Bars
- 6. General Industrial Uses
- 7. Government Services
- 8. Non-accessory Parking
- 9. Professional, Financial and Office Support Services
- 10. Recycling Depots

- 11. Fascia On-premises Signs
- 12. Freestanding On-premises Signs
- 13. Projecting On-premises Signs
- 14. Temporary On-premises Signs

552.3 Discretionary Uses

- 1. The following Use Classes, provided they directly service the operations or users of the Edmonton City Centre Airport:
 - a. Convenience Vehicle Rentals
 - b. Fleet Services
 - c. Hotels
 - Specialty Foods Services, Restaurants and Bars and Neighbourhood Pubs, of less than 100 seats and less than 120 m² of Public Space when integrated with another Permitted or Discretionary Use
- 2. Auctioneering Establishments
- 3. Automotive and Equipment Repair Shops
- 4. Automotive and Minor Recreation Vehicle Sales/Rentals
- 5. Convenience Retail Stores
- 6. Drive-in Food Services
- 7. Health Services
- 8. Indoor Participant Recreation Services
- 9. Limited Contractor Services

Bylaw 16224

September 10, 2012

- 10. Media Studios
- 11. Mobile Catering Food Services
- 12. Personal Service Shops
- 13. Rapid Drive-through Vehicle Services
- 14. Spectator Sports Establishments
- 15. Veterinary Services
- 16. Warehouse Sales

Bylaw 15735

June 20, 2011

17. Freestanding Off-premises Signs, in a location where such Signs lawfully existed as of the Effective Date of this Bylaw, and that such Signs shall not be subject to the Setback provisions of this Zone

Bylaw 15892

October 11, 2011

- 18. Minor Digital Off-premises Signs, in a location where such Signs lawfully existed as of the effective date of Bylaw 15892
- 19. Minor Digital On-premises Off-premises Signs, in a location where such Signs

lawfully existed as of the effective date of Bylaw 15892

20. Minor Digital On-premises Signs, in a location where such Signs lawfully existed as of the effective date of Bylaw 15892

Bylaw 16313

January 21, 2013

21. Temporary Off-premises Signs

552.4 Development Regulations for Permitted and Discretionary Uses

- 1. In considering any application for development, the Development Officer shall have regard for the Edmonton City Centre Airport Concept Plan, originally approved July 27, 1998, as it may be amended from time to time.
- 2. Where this Zone is applied along a major collector or higher standard public roadway, the minimum Site Frontage shall be 30.0 m, unless access is provided from a service road.
- 3. The maximum Floor Area Ratio shall be 1.2.

Bylaw 15735 June 20, 2011

- 4. A minimum Setback of 6.0 m shall be required where any lot line of a Site
 - abuts a public roadway, other than a Lane.

Bylaw 15735 June 20, 2011

- ne 20, 2011 5.
 - No parking, loading, storage, trash collection, outdoor service or display area shall be permitted within a Setback.

Bylaw 16859 June 24, 2014 Bylaw 17832 November 28, 2016

- 6. The maximum building Height shall be 14.0 m, except that the Development Officer may, notwithstanding Section 11.3, grant a variance to permit a greater Height for General Industrial Uses used for the storage, maintenance and servicing of aircraft; and Aircraft Sales or Rentals.
- 7. All developments shall comply with the Performance Standards of the IB Zone.
- 8. Signs shall be developed in accordance with Schedule 59I of this Bylaw.

552.5 Additional Development Regulations for Discretionary Uses

- 1. The following regulations shall apply to Convenience Vehicle Rentals developments:
 - a. all storage, display or parking areas shall be hardsurfaced, in accordance with subsection 54.6 of this Bylaw; and
 - b. lighting for the display areas shall be mounted on lamp standards and no exposed bulbs or strings of lights shall be used.
- 2. Automotive and Minor Recreational Vehicle Sales/Rentals shall comply with provisions of this Zone for Convenience Vehicle Rentals developments and the size, locations, screening and landscaping of the outdoor vehicular display areas. The Development Officer may attach conditions so as to achieve compatibility with the appearance of surrounding developments.
- 3. The minimum Floor Area for a Warehouse Sales establishment shall not be less

than 1 000 m^2 , unless at least 50% of the Floor Area of the establishment is used for warehousing or storage of the goods sold or distributed from the establishment.

- 4. Notwithstanding any other provision of this Bylaw, the following regulations shall apply to Spectator Sports Establishments:
 - a. this Use Class shall be limited to Auto Racing;
 - b. the location of the Use shall be generally contained to the northern half of the Site, within an area bound on the north by the Yellowhead Highway, bound on the east by 109 Street, bound on the south by the projection of 120 Avenue, and bound on the west by the projection of 120 Street;
 - c. this Use Class shall be restricted to a single event per calendar year, of no greater duration than four (4) days, inclusive of set up and removal time, and a Development Permit must be obtained for each event;
 - d. race vehicles shall only be allowed to operate between the hours of 10:00 and 18:00;
 - e. the Development Officer may apply conditions which are necessary to ensure compatibility with airport operations, community interests and race requirements;
 - f. in addition to the notification requirements of this Bylaw, notification of the issuance of a Development Permit for this Use Class shall also be sent to the Presidents of the following Community Leagues and Business Associations:
 - Calder;
 - Central McDougall;
 - Inglewood;
 - Lauderdale;
 - Prince Charles;
 - Prince Rupert;
 - Queen Mary Park;
 - Sherbrooke;
 - Spruce Avenue;
 - Westwood;
 - Inglewood Business Association; and
 - Kingsway Business Association;
 - g. each applicant for a Development Permit shall monitor noise at distances set by the Development Officer and shall submit the results of this monitoring to the Development Officer within two weeks of the event for

which the Development Permit has been issued.

553 (MA3) Municipal Airport General Business Zone

553.1 General Purpose

The purpose of this Zone is to establish a Zone for Sites with good visibility and accessibility along, or adjacent to, major public roadways at the Edmonton City Centre Airport, which carries over the development rights of the former MA Zone, and that allows some additional general business opportunities, based on the CB2 Zone.

553.2 Permitted Uses

- 1. The following Use Classes, provided they directly serve the operations or users of the Edmonton City Centre Airport or are directly related to the maintenance or operation of private and commercial aircraft:
 - a. General Industrial Uses; and
 - b. Government Services
- 2. Aircraft Sales/Rentals
- 3. Business Support Services
- 4. Commercial Schools
- 5. Drive-in Food Services
- 6. Fleet Services
- 7. Gas Bars
- 8. General Retail Stores, up to a maximum Floor Area of 2 500 m²
- 9. Health Services
- 10. Indoor Participant Recreation Services
- 11. Minor Amusement Establishments and Major Amusement Establishments
- 12. Minor Service Stations and Major Service Stations
- 13. Personal Service Shops
- 14. Professional, Financial and Office Support Services

Bylaw 16733 July 6, 2015

- 15. Public Education Services, when the location of this Use is contained within the Edmonton City Centre Airport Air Terminal building and within the location shown in Schedule 553A.
- 16. Rapid Drive-through Vehicle Services
- 17. Restaurants
- 18. Specialty Foods Services
- 19. Train Stations
- 20. Veterinary Services
- 21. Warehouse Sales, up, to a maximum Floor Area of 2 500 m²

- 22. Fascia On-premises Signs
- 23. Freestanding On-premises Signs
- 24. Projecting On-premises Signs
- 25. Temporary On-premises Signs

553.3 Discretionary Uses

- 1. The following Use Classes, provided they directly service the operations or users of the Edmonton City Centre Airport:
 - a. Convenience Vehicle Rentals; and
 - b. Hotels
- 2. Automotive and Minor Recreation Vehicle Sales/Rentals
- 3. Bars and Neighbourhood Pubs
- 4. General Retail Stores with a Floor Area greater than 2 500 m²
- 5. Major Alcohol Sales and Minor Alcohol Sales

Bylaw 16224 September 10, 2012

- 6. Media Studios
- 7. Nightclubs
- 8. Mobile Catering Food Services
- 9. Motels
- 10. Non-accessory Parking
- 11. Warehouse Sales, with a Floor Area greater than 2 500 m²
- 12. Roof On-premises Signs
- 13. Freestanding Off-premises Signs
- 14. Fascia Off-premises Signs
- 15. Roof Off-premises Signs

553.4 Development Regulations for Permitted and Discretionary Uses

- 1. In considering any application for development, the Development Officer shall have regard to the Edmonton City Centre Airport Concept Plan, originally approved July 27, 1998, as it may be amended from time to time.
- 2. The minimum Site Frontage shall be 30.0 m, unless access is provided from a service road. For the purposes of this section, Site shall refer to the leased developable area.
- 3. The maximum Floor Area Ratio shall be 3.0.

Bylaw 15735 June 20, 2011

- 4. A minimum Setback of 4.5 m shall be required where a Site abuts a public roadway, other than a Lane, except:
 - a. where adjacent commercial buildings abut the property line to form a

pedestrian-oriented shopping street, no Setback shall be required; and

b. where there is no vehicular access to the Site from the public roadway, the minimum Setback shall be not less than 3.0 m.

Bylaw 15735 June 20, 2011 Bylaw 17672 June 27, 2016

5. No parking, loading, storage, trash collection, outdoor service or display area shall be permitted within a Setback. Loading, storage and trash collection areas shall be located to the rear or sides of the principal building and shall be screened from view from any adjacent Sites, public roadways or LRT line, in accordance with the provisions of subsection 55.5 of this Bylaw.

Bylaw 16859 June 24, 2014 Bylaw 17832 November 28, 2016

- 6. The maximum building Height shall be 14.0 m, except that the Development Officer may, notwithstanding Section 11.3, grant a variance to permit a greater Height for General Industrial Uses used for the storage, maintenance and servicing of aircraft; Aircraft Sales or Rentals; and Hotels.
- 7. Signs shall be developed in accordance with Section 59F of this Bylaw.
- 8. The following regulations shall apply to Public Education Services:
 - a. shall be limited to high school and adult education only;

Bylaw 17062 July 6, 2015 Bylaw 17727 August 22, 2016

- b. shall ensure the safety of students and maintain the integrity of the general aviation activities at the City Centre Airport through the installation of a "double containment" security system consisting of an outer perimeter chain link Fence (Primary Containment Fence), 2.4 m in Height topped with 3 strands of barbed wire, and an inner Fence (Secondary Containment Fence), a minimum of 2.4 m in Height. There will be no gates permitted in the Primary Containment Fence. Secured access gates will be permitted in the Secondary Containment Fence;
- c. shall provide a safe outdoor environment adjacent to the Terminal Building by constructing earth berms, a maximum of 2.4 m in Height. The final design and configuration of these berms shall be consistent with the recommendations of a Professional Acoustic Engineer;

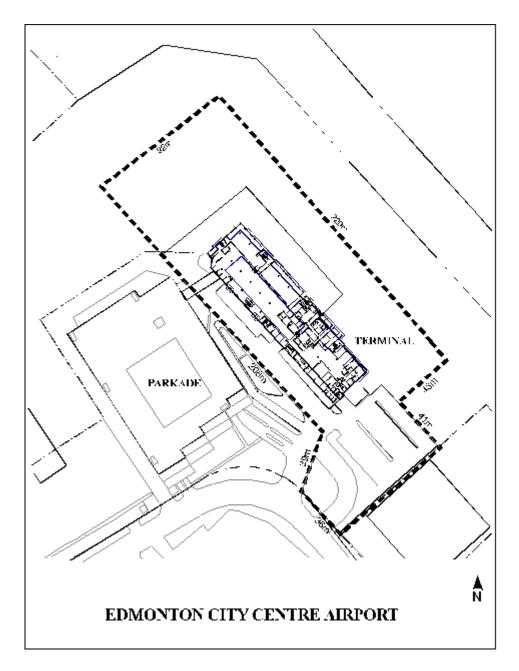
Bylaw 16859 June 24, 2014

- d. Landscaping located between the Terminal Building and the Secondary Containment Fence may include the planting of native short grasses and shrubs. No Landscaping shall be permitted in the area between the Primary and Secondary Containment Fences; and
- e. in addition to the regulations contained in this Bylaw, all development must comply with Federal and Provincial regulations as they pertain to the operation of the Edmonton City Centre Airport including those of Transport Canada, NAVCAN and the Edmonton Regional Airports Authority's Facility Alteration Permit (FAP) process.

553.5 Additional Development Regulations for Discretionary Uses

- 1. The following regulations shall apply to Automotive and Minor Recreation Vehicle Sales/Rentals, Convenience Vehicle Rentals and Truck and Mobile Home Sales/Rentals developments:
 - a. all storage, display or parking areas shall be hardsurfaced in accordance with subsection 54.6 of this Bylaw.

Schedule 553A



560 (AJ) Alternative Jurisdiction Zone

560.1 General Purpose

The purpose of this Zone is to provide for lands that do not require a Development Permit when operating under the jurisdiction of federal legislation, provincial legislation or the Constitution Act, and to prescribe land uses and regulations for these lands if the legal status of these lands change and they become subject to this Bylaw.

560.2 Permitted Uses

1. Any Use that is consistent with those Uses, activities and operations prescribed in the appropriate superior legislation.

560.3 Discretionary Uses

1. All Uses listed in the most restrictive Zone adjacent to the Site.

560.4 Development Regulations for Permitted and Discretionary Uses

1. A Development Permit is not required for Permitted Uses

Bylaw 17831

November 28, 2016

- 2. If for any reason (including a change in Use, ownership or legislation) lands to which this Zone applies become subject to this Bylaw, the most restrictive Zone on the adjacent lands shall apply. Any development shall be considered a Class B Discretionary Development.
- 3. In addition to the information normally required for a Development Application under this Bylaw, the applicant shall submit a narrative explaining how the proposed Use or development would be consistent with Plan Edmonton, any other applicable Statutory Plan, existing surrounding development and abutting Zones.

Bylaw 12961

February 4, 2002

4. Signs shall comply with regulations found in Schedule 59H.

570 (CS1) Community Services 1 Zone

Bylaw 14440 December 12, 2006

570.1 General Purpose

The purpose of this zone is to provide for publicly and privately owned facilities of an institutional or community service nature, and to provide for relatively low to medium density housing generally referred to as row housing on lands that have become surplus to public education needs.

570.2 Uses

Bylaw 17831 November 28, 2016

The Uses listed under Sections 570.2.1 and 570.2.2 are only applicable to those lands owned by either the City of Edmonton or by a School Authority.

570.2.1.Permitted Uses

- 1. Cemeteries
- 2. Child Care Services
- 3. Community Recreation Services
- 4. Government Services
- 5. Public Education Services and Private Education Services
- 6. Public Libraries and Cultural Exhibits
- 7. Religious Assembly

Bylaw 17403 October 19, 2015 Effective Date: February 1, 2016

8. Urban Gardens

Bylaw 17901 March 6, 2017

- 9. Fascia On-premises Signs
- 10. Projecting On-premises Signs
- 11. Temporary On-premises Signs

570.2.2 Discretionary Uses

Bylaw 15953

November 13, 2012

- 1. Commercial Schools, only when a temporary or part time use of an existing Permitted Use development
- 2. Detention and Correction Services
- 3. Exhibition and Convention Centres
- 4. Extended Medical Treatment Services

Bylaw 15953

November 13, 2012

- 5. Group Homes for Senior Citizens, where integrated with any other Permanent or Discretionary Use of this Zone
- 6. Health Services
- 7. Indoor Participant Recreation Services

Bylaw 15953

November 13, 2012

- 8. Lodging Houses for Senior Citizens, where integrated with any other Permanent or Discretionary Use of this Zone
- 9. Natural Science Exhibits
- 10. Outdoor Participant Recreation Services
- 11. Private Clubs
- 12. Protective and Emergency Services
- 13. Recycled Materials Drop-off Centres
- 14. Specialty Foods Services, Restaurants, and Bars and Neighbourhood Pubs may be considered as Accessory Uses when integrated with another Permitted or Discretionary Use development provided they are for less than 100 occupants and 120 m² of Public Space and that the Site location is not adjacent to or across from a Site zoned residential
- 15. Spectator Entertainment Establishments
- 16. Spectator Sports Establishments
- 17. Temporary Shelter Services

Bylaw 15735

June 20, 2011

- 18. Freestanding Off-premises Signs, in a location where such Signs lawfully existed as of the Effective Date of the Bylaw, and that such Signs shall not be subject to the Setback Provisions of this Zone.
- 19. Freestanding On-premises Signs

Bylaw 15892

October 11, 2011

- 20. Minor Digital Off-premises Signs
- 21. Minor On-premises Off-premises Signs
- 22. Minor Digital On-premises Signs

570.2.3 Permitted Uses

- 1. Minor Home Based Business
- 2. Row Houses, on a Site of less than 1.4 ha

Bylaw 17403 October 19, 2015 Effective Date: February 1, 2016

3. Urban Gardens

Bylaw 17901 March 6, 2017

4. Fascia On-premises Signs

570.2.4 Discretionary Uses

Bylaw 17831 November 28, 2016

- 1. Child Care Services accessory to a Residential Use
- 2. Major Home Based Business
- 3. Residential Sales Centre
- 4. Row Housing, on a Site larger than 1.4 ha

Bylaw 16733 July 6, 2015

5. Stacked Row Housing, provided that each building contain not more than four Dwellings, with each Dwelling having Habitable Rooms in the lowest Storey of the building in which the Dwelling is located and individual access to Grade.

Bylaw 17901 March 6, 2017

- 6. Urban Outdoor Farms
- 7. Freestanding On-premises Signs
- 8. Temporary On-premises Signs

570.3.1 Development Regulations for Uses Listed Under Sections 570.2.1 and 570.2.2

Bylaw 15735 June 20, 2011 1.	The minimum Front Setback shall be 6.0 m.
Bylaw 15735 June 20, 2011 2 .	The minimum Rear Setback shall be 7.5 m.
Bylaw 15735 June 20, 2011 3 .	The minimum Side Setback shall be 4.5 m.
Bylaw 16733 July 6, 2015 4.	The maximum building Height shall be 10.m.

- 5. Where, in the opinion of the Development Officer, it is unreasonable for a development to comply with clause (1), (2), (3) or (4) due to characteristics fundamental to the nature of the Use, the Development Officer may relax the conditions of clause (1), (2), (3) or (4) as required. In such cases, a Permitted Use shall become a Discretionary Use.
- 6. Signs shall comply with the regulations found in Schedule 59C.

570.3.2 Development Regulations for Uses Listed Under Section 570.2.2

1. Where development does not comply with the requirements of subsection

570.3.(1), its design, siting, landscaping, screening and buffering shall minimize and compensate for any objectionable aspects or potential incompatibility with development in abutting Zones.

Bylaw 16032 March 12, 2012 Bylaw 17831 November 28, 2016

2. Where this Zone abuts the A Zone, the Development Officer, in consultation with the General Manager of Citizen Services, may require an environmental review, in accordance with subsection 540.4(5) of this Bylaw.

570.4.1 Development Regulations for Uses Listed Under Sections 570.2.3 and 570.2.4

Bylaw 15735 June 20, 2011 Bylaw 16733 July 6, 10`5	
1.	The maximum Density shall be 42 Dwellings/ha; provided that this shall be increased by 1 Dwelling/ha for every 6 required resident parking spaces and associated manoeuvring aisles which are provided underground, up to a maximum density of 54 Dwellings/ha. For the purpose of this clause, underground parking shall be covered so as to provide useful Site area that would not otherwise be available. Any projection above the Grade of the surface covering such parking shall be less than 1.0 m; shall not be located in a Front Yard; and, shall be integrated with the design of buildings and landscaping so as to be unobtrusive.
Bylaw 16733 July 6, 2015	
2. Bylaw 16733	The maximum Height shall not exceed 10.0 m in accordance with Section 52.
July 6, 2015	
3.	The maximum total Site Coverage shall be 40% with a maximum of 28% for a principal building and a maximum of 12% for Accessory buildings. Where parking is provided underground or Garages are attached to or designed as an integral part of Dwellings, the maximum for principal buildings shall be 40%.
Bylaw 15735 June 20, 2011 4.	The minimum Front Setback shall be 6.0 m.
4. Bylaw 15735	me minimum ront Setback shall be 0.0 m.
June 20, 2011 5.	The minimum Rear Setback shall be 7.5 m.
Bylaw 15735	
June 20, 2011 6.	Minimum Side Setbacks of 2.0 m each shall be provided, except that where the Side Yard abuts a flanking public roadway other than a Lane, not less than 4.5 m shall be provided.
7.	Separation Space shall be provided in accordance with Section 48 of this Bylaw.

Bylaw 16733 July 6, 2015

- 8. Minimum Private Outdoor Amenity Areas, at Grade, of 30 m2 per Dwelling unit shall be provided.
- 9. Except for developments where all Dwellings have Frontage on a public roadway, or those which contain less than 20 Dwellings, a minimum of 2.5 m2 of Amenity Area per Dwelling shall be provided as communal recreational space, and be aggregated into areas of not less than 50 m2.
- 10. Dwellings shall be Family Oriented, in accordance with the requirements of this Bylaw.
- 11. Notwithstanding the other regulations of this Zone, where Stacked Row Housing or Row Housing developments abut a Site zoned to allow Single Detached Housing as a Permitted Use, the following regulations shall apply:

Bylaw 15735 June 20, 2011

- a. a minimum Setback of 7.5 m shall be required from any Stacked Row House or Row House unit to any property line common with Single Detached Housing. No surface parking or loading facilities shall be located within this Setback area. The Development Officer may use variance power to reduce this Setback to a minimum of 3.0 m against the flanking wall of a Stacked Row House or Row House unit where:
 - i. the unit is part of an infill redevelopment in an inner city area of existing development; and
 - ii. where lot dimensions prevent large Setbacks within such infill projects.

The Development Officer shall not reduce the 7.5 m minimum Setback for Stacked Row Housing or Row Housing in new suburban developments;

b. no outdoor parking, trash collection or outdoor storage areas shall be developed within 3.0 m of any property line that abuts a Site zoned to allow Single Detached Housing as a Permitted Use;

Bylaw 17062 July 6, 2015 Bylaw 17727 August 22, 2016

- c. a solid screen Fence, 1.83 m in Height, shall be installed along all property lines that abut a Site zoned to allow Single Detached Housing as a Permitted Use, except for common flanking Front Yard boundaries;
- d. design techniques including, but not limited to, the use of sloped roofs, variations in building Setbacks and articulation of building façades, shall be employed in order to minimize the perception of massing of the building when viewed from adjacent residential areas and roadways; and building finishes shall be compatible with the exterior finishing materials and colours typical of adjacent Single Detached Housing.

Bylaw 17831 November 28, 2016

12. Notwithstanding Section 20 of this Bylaw, the Development Officer shall not issue any notices of a Development Permit for a Row House Use, even if it is a

Class B Development.

Bylaw 17831 November 28, 2016

- 13. Where a Site has this Zone and another Community Services Zone applied to it, the Subdivision Authority and the Development Officer shall treat the site as though the residential opportunity and regulations were uniform to the site. The Subdivision Authority may approve a subdivision to create a residential lot or lots even if a proposed property line does not align with the boundary between two Community Services Zones. The Development Officer may approve a permit for a Residential Use that straddles two or more Community Services Zones.
- 14. Signs shall comply with the regulations found in Schedule 59A.

570.4.2 Additional Development Regulations for all Uses Listed in this Zone

1. An environmental review for all developments may be required prior to the issuance of a Development Permit at the discretion of the Development Officer.

Bylaw 17403 October 19, 2015 Effective Date: February 1, 2016

2. Urban Gardens shall comply with Section 98 of this Bylaw.

571 (CS2) Community Services 2 Zone

Bylaw 14440 December 12, 2006

571.1 General Purpose

Bylaw 17831 November 28, 2016

The purpose of this zone is to provide an area of public land for active and passive recreation Uses, and to provide for relatively low to medium density housing generally referred to as row housing on lands that have become surplus to public education needs.

571.2 Uses

Bylaw 17831 November 28, 2016

The Uses listed under Sections 571.2.1 and 571.2.2 are only applicable to those lands owned by either the City of Edmonton or by a School Authority.

571.2.1 Permitted Uses

- 1. Carnivals, for periods not exceeding four days
- 2. Child Care Services
- 3. Community Recreation Services
- 4. Indoor Participant Recreation Services
- 5. Outdoor Participant Recreation Services

6. Public Park

Bylaw 17403 October 19, 2015 Effective Date: February 1, 2016

- 7. Urban Gardens
- 8. Fascia On-premises Signs
- 9. Projecting On-premises Signs
- 10. Temporary On-premises Signs

571.2.2 Discretionary Uses

- 1. Natural Science Exhibits
- 2. Public Libraries and Cultural Exhibits
- 3. Restaurants, for less than 100 occupants and 120 m² of Public Space
- 4. Specialty Foods Services, for less than 100 occupants and 120 m² of Public Space
- 5. Spectator Entertainment Establishments
- 6. Spectator Sports Establishments
- 7. Tourist Campsites
- 8. Freestanding Off-premises Signs

Bylaw 15892

- October 11, 2011 9. Minor Digital Off-premises Signs

 - 10. Minor On-premises Off-premises Signs
 - 11. Minor Digital On-premises Signs

571.2.3 Permitted Uses

- 1. Minor Home Based Business
- 2. Row Houses, on a Site of less than 1.4 ha

Bylaw 17403 October 19, 2015 Effective Date: February 1, 2016

- 3. Urban Gardens
- 4. Fascia On-premises Signs

571.2.4 Discretionary Uses

- 1. Child Care Services accessory to a residential use
- 2. Major Home Based Business
- 3. Residential Sales Centre
- 4. Row Housing, on a Site larger than 1.4 ha

Bylaw 16733 July 6, 2015

- 5. Stacked Row Housing, provided that each building contain not more than four Dwellings, with each Dwelling having Habitable Rooms in the lowest Storey of the building in which the Dwelling is located and individual access to Grade.
- 6. Freestanding On-premises Signs
- 7. Temporary On-premises Signs

571.3.1 Development Regulations for Uses Listed Under Sections 571.2.1 and 571.2.2

Bylaw 15735

June 20, 2011 1.	The minimum Front Setback shall be 6.0 m.
Bylaw 15735 June 20, 2011 2 .	The minimum Rear Setback shall be 7.5 m.
Bylaw 15735 June 20, 2011 3 .	The minimum Side Setback shall be 4.5 m.
Bylaw 17832 November 28, 2 4.	016 The maximum building Height shall 10.0 m in ad

- The maximum building Height shall 10.0 m in accordance with Section 52. The Development Officer may, notwithstanding Section 11.3, grant a variance to permit a greater Height for a building where deemed appropriate for the proposed Use and having regard to the Height allowed in adjacent Zones.
- 5. Signs shall comply with the regulations found in Schedule 59C.

571.4.1 Development Regulations for Uses Listed Under Sections 571.2.3 and 571.2.4

Bylaw 15735 June 20, 2011 Bylaw 16733 July 6, 2015

1. The maximum Density shall be 42 Dwellings/ha; provided that this shall be increased by 1 Dwelling/ha for every 6 required resident parking spaces and associated manoeuvring aisles which are provided underground, up to a maximum density of 54 Dwellings/ha. For the purpose of this clause, underground parking shall be covered so as to provide useful Site area that would not otherwise be available. Any projection above the Grade of the surface covering such parking shall be less than 1.0 m; shall not be located in a Front Yard; and, shall be integrated with the design of buildings and landscaping so as to be unobtrusive.

Bylaw 16733

July 6, 2015 2.

The maximum Height shall not exceed 10.0 m in accordance with Section 52.

Bylaw 16733 July 6, 2015

3. The maximum total Site Coverage shall be 40% with a maximum of 28% for a principal building and a maximum of 12% for Accessory buildings. Where

parking is provided underground or Garages are attached to or designed as an integral part of Dwellings, the maximum for principal buildings shall be 40%.

Bylaw 15735 June 20, 2011

4. The minimum Front Setback shall be 6.0 m.

Bylaw 15735

June 20, 2011 5.

The minimum Rear Setback shall be 7.5 m.

Bylaw 15735 June 20, 2011

- 6. Minimum Side Setbacks of 2.0 m each shall be provided, except that where the Side Yard abuts a flanking public roadway other than a Lane, not less than 4.5 m shall be provided.
- 7. Separation Space shall be provided in accordance with Section 48 of this Bylaw.

Bylaw 16733 July 6, 2015

- 8. Minimum Private Outdoor Amenity Areas, at Grade, of 30 m2 per Dwelling unit shall be provided.
- 9. Except for developments where all Dwellings have Frontage on a public roadway, or those which contain less than 20 Dwellings, a minimum of 2.5 m2 of Amenity Area per Dwelling shall be provided as communal recreational space, and be aggregated into areas of not less than 50 m2.
- 10. Dwellings shall be Family Oriented, in accordance with the requirements of this Bylaw.
- 11. Notwithstanding the other regulations of this Zone, where Stacked Row Housing or Row Housing developments abut a Site zoned to allow Single Detached Housing as a Permitted Use, the following regulations shall apply:

Bylaw 15735 June 20, 2011

- a. a minimum Setback of 7.5 m shall be required from any Stacked Row House or Row House unit to any property line common with Single Detached Housing. No surface parking or loading facilities shall be located within this Setback area. The Development Officer may use variance power to reduce this Setback to a minimum of 3.0 m against the flanking wall of a Stacked Row House or Row House unit where:
 - i. the unit is part of an infill redevelopment in an inner city area of existing development; and
 - ii. where lot dimensions prevent large Setbacks within such infill projects.

The Development Officer shall not reduce the 7.5 m minimum Setback for Stacked Row Housing or Row Housing in new suburban developments;

b. no outdoor parking, trash collection or outdoor storage areas shall be developed within 3.0 m of any property line that abuts a Site zoned to allow Single Detached Housing as a Permitted Use;

Bylaw 17062 July 6, 2015 Bylaw 17727 August 22, 2016

- c. a solid screen Fence, 1.83 m in Height, shall be installed along all property lines that abut a Site zoned to allow Single Detached Housing as a Permitted Use, except for common flanking Front Yard boundaries;
- d. design techniques including, but not limited to, the use of sloped roofs, variations in building Setbacks and articulation of building façades, shall be employed in order to minimize the perception of massing of the building when viewed from adjacent residential areas and roadways; and
- e, building finishes shall be compatible with the exterior finishing materials and colours typical of adjacent Single Detached Housing.

Bylaw 17831

November 28, 2016

12. Notwithstanding Section 20 of this Bylaw, the Development Officer shall not issue any notices of a Development Permit for a Row House Use, even if it is a Class B Development.

Bylaw 17831 November 28, 2016

- 13. Where a Site has this Zone and another Community Services Zone applied to it, the Subdivision Authority and the Development Officer shall treat the site as though the residential opportunity and regulations were uniform to the site. The Subdivision Authority may approve a subdivision to create a residential lot or lots even if a proposed property line does not align with the boundary between two Community Services Zones. The Development Officer may approve a permit for a Residential Use that straddles two or more Community Services Zones.
- 14. Signs shall comply with the regulations found in Schedule 59A.

571.4.2 Additional Development Regulations for all Uses Listed in this Zone

1. An environmental review for all developments may be required prior to the issuance of a Development Permit at the discretion of the Development Officer.

Bylaw 17403 October 19, 2015 Effective Date: February 1, 2016

2. Urban Gardens shall comply with Section 98 of this Bylaw.

572 (CS3) Community Services 3 Zone

Bylaw 14440 December 12, 2006

572.1 General Purpose

Bylaw 17831 November 28, 2016

The purpose of this Zone is to allow for agricultural and rural Uses and a limited range of other Uses, that do not prejudice the future use of these lands for urban use, and to provide for relatively low to medium density housing generally referred to as row housing on lands that have become surplus to public education needs.

572.2 Uses

Bylaw 17831 November 28, 2016

The Uses listed under Sections 572.2.1 and 572.2.2 are only applicable to those lands owned by either the City of Edmonton or by a School Authority.

572.2.1 Permitted Uses

Bylaw 17403 October 19, 2015 Effective Date: February 1, 2016

1. Rural Farms

Bylaw 17901 March 6, 2017

2. Urban Gardens

Bylaw 17901 March 6, 2017

- 3. Urban Outdoor Farms
- 4. Fascia On-premises Signs

572.2.2 Discretionary Uses

1. Drive-in Motion Picture Theatres

Bylaw 17403 October 19, 2015 Effective Date: February 1, 2016

- 2. Greenhouses, Plant Nurseries and Garden Centres
- 3. Major Home Based Businesses
- 4. Minor Home Based Businesses
- 5. Minor Impact Utility Services
- 6. Natural Resource Development
- Outdoor Participant Recreation Services, where lawfully existing on June 14, 2001, the effective dates of the Edmonton Zoning Bylaw 12800, on the same site only

- 8. Public Education Services, where the Site is designated as a school/park site by the Neighbourhood Structure Plan
- 9. Public Park

Bylaw 17896

March 20, 2017

- 10. Religious Assembly
- 11. Residential Sales Centre
- 12. Single Detached Housing
- 13. Small Animal Breeding and Boarding Establishments
- 14. Tourist Campsites

Bylaw 17403 October 19, 2015 Effective Date: February 1, 2016

- 15. Urban Outdoor Farms
- 16. Freestanding Off-premises Signs
- 17. Temporary On-premise Signs

572.2.3 Permitted Uses

- 1. Minor Home Based Business
- 2. Row Houses, on a Site of less than 1.4 ha

Bylaw 17901 March 6, 2017

- 3. Urban Gardens
- 4. Fascia On-premises Signs

572.2.4 Discretionary Uses

Bylaw 17831 November 28, 2016

- 1. Child Care Services accessory to a Residential Use
- 2. Major Home Based Business
- 3. Residential Sales Centre
- 4. Row Housing, on a Site larger than 1.4 ha

Bylaw 16733 July 6, 2015

5. Stacked Row Housing, provided that each building contain not more than four Dwellings, with each Dwelling having Habitable Rooms in the lowest Storey of the building in which the Dwelling is located and individual access to Grade.

Bylaw 17901 March 6, 2016

- 6. Urban Outdoor Farms
- 7. Freestanding On-premises Signs

8. Temporary On-premises Signs

572.3.1 Development Regulations for Uses Listed Under Sections 572.2.1 and 572.2.2

1. The minimum Site Area shall be 8 ha.

Bylaw 15735 June 20, 2011 2.

Bylaw 15735 June 20, 2011

3.

Bylaw 15735

June 20, 2011 4 Tł

The minimum Side Setback shall be 7.5 m.

The minimum Front Setback shall be 7.5 m.

The minimum Rear Setback shall be 7.5 m.

Bylaw 16733 July 6, 2015

- Height is not restricted for buildings or structures for Agricultural and Natural Resource Development Uses. Excluding buildings or structures for Agricultural and Natural Resource Development Uses, the maximum building Height shall not exceed 10.0 m, in accordance with Section 52.
 - 6. Signs shall comply with the regulations found in Schedule 59A.

572.3.2 Development Regulations for Uses Listed Under Section 572.2.2

1. The Development Officer shall not approve Discretionary Uses that would be prejudicial to the future economical subdivision, servicing and development of such lands for future urban use on a planned basis.

Bylaw 17831 November 28, 2016

2. The Development Officer may specify the length of time a Use is permitted in this Zone, having regard to the intent of clause (1) above, and the staging of servicing and general residential development of the subject land.

572.4.1 Development Regulations for Uses Listed Under Sections 572.2.3 and 572.2.4

Bylaw 15735 June 20, 2011

1. The maximum Density shall be 42 Dwellings/ha; provided that this shall be increased by 1 Dwelling/ha for every 6 required resident parking spaces and associated manoeuvring aisles which are provided underground, up to a maximum density of 54 Dwellings/ha. For the purpose of this clause, underground parking shall be covered so as to provide useful Site area that would not otherwise be available. Any projection above the grade of the surface covering such parking shall be less than 1.0 m; shall not be located in a Front Yard; and, shall be integrated with the design of buildings and landscaping so as to be unobtrusive.

Bylaw 16733 July 6, 2015

- 2. The maximum Height shall not exceed 10.0 m in accordance with Section 52.
- 3. The maximum total Site Coverage shall be 40% with a maximum of 28% for a principal building and a maximum of 12% for Accessory Buildings. Where parking is provided underground or Garages are attached to or designed as an integral part of Dwellings, the maximum for principal buildings shall be 40%.

Bylaw 15735

June 20, 2011

4. The minimum Front Setback shall be 6.0 m.

Bylaw 15735 June 20, 2011 5.

The minimum Rear Setback shall be 7.5 m.

Bylaw 15735 June 20, 2011

- 6. Minimum Side Setbacks of 2.0 m each shall be provided, except that where the Side Yard abuts a flanking public roadway other than a Lane, not less than 4.5 m shall be provided.
- 7. Separation Space shall be provided in accordance with Section 48 of this Bylaw.
- 8. Minimum Private Outdoor Amenity Areas, at grade, of 30 m2 per Dwelling unit shall be provided.
- 9. Except for developments where all Dwellings have Frontage on a public roadway, or those which contain less than 20 Dwellings, a minimum of 2.5 m2 of Amenity Area per Dwelling shall be provided as communal recreational space, and be aggregated into areas of not less than 50 m2.
- 10. Dwellings shall be Family Oriented, in accordance with the requirements of this Bylaw.
- 11. Notwithstanding the other regulations of this Zone, where Stacked Row Housing or Row Housing developments abut a Site zoned to allow Single Detached Housing as a Permitted Use, the following regulations shall apply:

Bylaw 15735 June 20, 2011

- a. a minimum Setback of 7.5 m shall be required from any Stacked Row House or Row House unit to any property line common with Single Detached Housing. No surface parking or loading facilities shall be located within this Setback area. The Development Officer may use variance power to reduce this Setback to a minimum of 3.0 m against the flanking wall of a Stacked Row House or Row House unit where:
 - i. the unit is part of an infill redevelopment in an inner city area of existing development; and
 - ii. where lot dimensions prevent large Setbacks within such infill projects.

The Development Officer shall not reduce the 7.5 m minimum Setback

for Stacked Row Housing or Row Housing in new suburban developments;

 b. no outdoor parking, trash collection or outdoor storage areas shall be developed within 3.0 m of any property line that abuts a Site zoned to allow Single Detached Housing as a Permitted Use;

Bylaw 17062 July 6, 2015 Bylaw 17727 August 22, 2016

- c. a solid screen Fence, 1.83 m in Height, shall be installed along all property lines that abut a Site zoned to allow Single Detached Housing as a Permitted Use, except for common flanking Front Yard boundaries;
- d. design techniques including, but not limited to, the use of sloped roofs, variations in building Setbacks and articulation of building façades, shall be employed in order to minimize the perception of massing of the building when viewed from adjacent residential areas and roadways; and
- e, building finishes shall be compatible with the exterior finishing materials and colours typical of adjacent Single Detached Housing.

Bylaw 17831 November 28, 2014

- November 28, 2016
 - 12. Notwithstanding Section 20 of this Bylaw, the Development Officer shall not issue any notices of a Development Permit for a Row House Use, even if it is a Class B Development.

Bylaw 17831 November 28, 2016

- 13. Where a Site has this Zone and another Community Services Zone applied to it, the Subdivision Authority and the Development Officer shall treat the site as though the residential opportunity and regulations were uniform to the site. The Subdivision Authority may approve a subdivision to create a residential lot or lots even if a proposed property line does not align with the boundary between two Community Services Zones. The Development Officer may approve a permit for a Residential Use that straddles two or more Community Services Zones.
- 14. Signs shall comply with the regulations found in Schedule 59A.

572.4.2 Additional Development Regulations for all Uses Listed in this Zone

1. An environmental review for all developments may be required prior to the issuance of a Development Permit at the discretion of the Development Officer.

Bylaw 17403 October 19, 2015 Effective Date: February 1, 2016

2. Urban Outdoor Farms shall comply with Section 98 of this Bylaw.

573 (CS4) Community Services 4 Zone

Bylaw 14440 December 12, 2006

573.1 General Purpose

Bylaw 17831 November 28, 2016

> The purpose of this Zone is to conserve agricultural and rural Uses, and to provide for relatively low to medium density housing generally referred to as row housing on lands that have become surplus to public education needs.

573.2 Uses

The Uses listed under Sections 573.2.1 and 573.2.2 are only applicable to those lands owned by either the City of Edmonton or by a School Authority.

573.2.1 Permitted Uses

Bylaw 17403 October 19, 2015 Effective Date: February 1, 2016

1. Rural Farms

Bylaw 17901 March 6, 2017

2. Urban Gardens

Bylaw 17901 March 6, 2017

- 3. Urban Outdoor Farms
- 4. Fascia On-premises Signs

573.2.2 Discretionary Uses

1. Community Recreation Services

Bylaw 17403 October 19, 2015 Effective Date: February 1, 2016

- 2. Greenhouses, Plant Nurseries and Garden Centres
- 3. Major Home Based Businesses
- 4. Minor Home Based Businesses
- 5. Minor Impact Utility Services
- 6. Natural Resource Development
- 7. Outdoor Participant Recreation Services, where lawfully existing on the effective date of the Edmonton Zoning Bylaw 12800, on the same site only.
- 8. Protective and Emergency Services

Bylaw 17896 March 20, 2016

9. Religious Assembly

- 10. Single Detached Housing
- 11. Small Animal Breeding and Boarding Establishments

Bylaw 17901 March 6, 2017

12. Urban Indoor Farms

Bylaw 17901

March 6, 2016

- 13. Freestanding Off-premises Signs
- 14. Temporary On-premise Signs

573.2.3 Permitted Uses

- 1. Minor Home Based Business
- 2. Row Houses, on a Site of less than 1.4 ha

Bylaw 17901 March 6, 2017

- 3. Urban Gardens
- 4. Fascia On-premises Signs

573.2.4 Discretionary Uses

Bylaw 17831 November 28, 2016

- 1. Child Care Services accessory to a Residential Use
- 2. Major Home Based Business
- 3. Residential Sales Centre
- 4. Row Housing, on a Site larger than 1.4 ha

Bylaw 16733 July 6, 2015

5. Stacked Row Housing, provided that each building contain not more than four Dwellings, with each Dwelling having Habitable Rooms in the lowest Storey of the building in which the Dwelling is located and individual access to Grade.

Bylaw 17403 October 19, 2015 Effective Date: February 1, 2016

- 6. Urban Outdoor Farms
- 7. Freestanding On-premises Signs
- 8. Temporary On-premises Signs

573.3.1 Development Regulations for Uses Listed Under Sections 573.2.1 and 573.2.2

1. The minimum Site Area shall be 32 ha.

Bylaw 15735 June 20, 2011

2. The minimum Front Setback shall be 7.5 m.

Bylaw 15735 June 20, 2011

3. The minimum Rear Setback shall be 7.5 m.

Bylaw 15735 June 20, 2011

4. The minimum Side Setback shall be 7.5 m.

Bylaw 16733 July 6, 2015

- 5. The maximum building Height shall be 10.m, except in the case of buildings or structures Accessory to a Farm, other than a single detached Dwelling.
- 6. Signs shall comply with the regulations found in Schedule 59A.

573.4.1 Development Regulations for Uses Listed Under Sections 573.2.3 and 573.2.4

Bylaw 15735 June 20, 2011

1. The maximum Density shall be 42 Dwellings/ha; provided that this shall be increased by 1 Dwelling/ha for every 6 required resident parking spaces and associated manoeuvring aisles which are provided underground, up to a maximum density of 54 Dwellings/ha. For the purpose of this clause, underground parking shall be covered so as to provide useful Site area that would not otherwise be available. Any projection above the grade of the surface covering such parking shall be less than 1.0 m; shall not be located in a Front Yard; and, shall be integrated with the design of buildings and landscaping so as to be unobtrusive.

Bylaw 16733 July 6, 2015

2. The maximum Height shall not exceed 10.0 m in accordance with Section 52.

Bylaw 16733 July 6, 2015

3. The maximum total Site Coverage shall be 40% with a maximum of 28% for a principal building and a maximum of 12% for Accessory buildings. Where parking is provided underground or Garages are attached to or designed as an integral part of Dwellings, the maximum for principal buildings shall be 40%.

Bylaw 15735 June 20, 2011

4. The minimum Front Setback shall be 6.0 m.

Bylaw 15735 June 20, 2011

5. The minimum Rear Setback shall be 7.5 m.

Bylaw 15735 June 20, 2011

- 6. Minimum Side Setbacks of 2.0 m each shall be provided, except that where the Side Yard abuts a flanking public roadway other than a Lane, not less than 4.5 m shall be provided.
- 7. Separation Space shall be provided in accordance with Section 48 of this Bylaw.
- 8. Minimum Private Outdoor Amenity Areas, at grade, of 30 m2 per Dwelling unit shall be provided.
- 9. Except for developments where all Dwellings have Frontage on a public roadway, or those which contain less than 20 Dwellings, a minimum of 2.5 m2 of Amenity Area per Dwelling shall be provided as communal recreational space, and be aggregated into areas of not less than 50 m2.
- 10. Dwellings shall be Family Oriented, in accordance with the requirements of this Bylaw.
- 11. Notwithstanding the other regulations of this Zone, where Stacked Row Housing or Row Housing developments abut a Site zoned to allow Single Detached Housing as a Permitted Use, the following regulations shall apply:

Bylaw 15735 June 20, 2011

- a. a minimum Setback of 7.5 m shall be required from any Stacked Row House or Row House unit to any property line common with Single Detached Housing. No surface parking or loading facilities shall be located within this Setback area. The Development Officer may use variance power to reduce this Setback to a minimum of 3.0 m against the flanking wall of a Stacked Row House or Row House unit where:
 - i. the unit is part of an infill redevelopment in an inner city area of existing development; and
 - ii. where lot dimensions prevent large Setbacks within such infill projects.

The Development Officer shall not reduce the 7.5 m minimum Setback for Stacked Row Housing or Row Housing in new suburban developments;

 no outdoor parking, trash collection or outdoor storage areas shall be developed within 3.0 m of any property line that abuts a Site zoned to allow Single Detached Housing as a Permitted Use;

Bylaw 17062 July 6, 2015 Bylaw 17727 August 22, 2016

c. a solid screen Fence, 1.83 m in Height, shall be installed along all property lines that abut a Site zoned to allow Single Detached Housing as a Permitted Use, except for common flanking Front Yard boundaries;

- design techniques including, but not limited to, the use of sloped roofs, variations in building Setbacks and articulation of building façades, shall be employed in order to minimize the perception of massing of the building when viewed from adjacent residential areas and roadways; and
- e. building finishes shall be compatible with the exterior finishing materials and colours typical of adjacent Single Detached Housing.

Bylaw 17831 November 28, 2016

12. Notwithstanding Section 20 of this Bylaw, the Development Officer shall not issue any notices of a Development Permit for a Row House Use, even if it is a Class B Development.

Bylaw 17831

November 28, 2016

- 13. Where a Site has this Zone and another Community Services Zone applied to it, the Subdivision Authority and the Development Officer shall treat the site as though the residential opportunity and regulations were uniform to the site. The Subdivision Authority may approve a subdivision to create a residential lot or lots even if a proposed property line does not align with the boundary between two Community Services Zones. The Development Officer may approve a permit for a Residential Use that straddles two or more Community Services Zones.
- 14. Signs shall comply with the regulations found in Schedule 59A.

573.4.2 Additional Development Regulations for all Uses Listed in this Zone

1. An environmental review for all developments may be required prior to the issuance of a Development Permit at the discretion of the Development Officer.

Bylaw 17403 October 19, 2015 Effective Date: February 1, 2016

2. Urban Outdoor Farms shall comply with Section 98 of this Bylaw.

574. (UI) Urban Institutional Zone

Bylaw 16258 October 29, 2012

574.1 General Purpose

Bylaw 17831 November 28, 2016

The purpose of this Zone is to provide for facilities of an educational or institutional nature, within mature areas of the city, that could include additional Uses that would complement the institutional development.

574.2 Permitted Uses

- 1. Apartment Hotels, for less than 100 units and no more than 1 establishment
- Bars and Neighbourhood Pubs, for less than 100 occupants and 140 m² of Public Space, and no more than 1 establishment
- 3. Business Support Services
- 4. Child Care Services
- 5. Convenience Retail Stores

Bylaw 16314 January 21, 2013

- 6. Exhibition and Convention Facilities
- 7. Extended Medical Treatment Services
- 8. General Retail Stores, for less than 500 m² of Public Space
- 9. Government Services
- 10. Indoor Participant Recreation Services
- 11. Health Services
- 12. Natural Science Exhibits
- 13. Outdoor Participant Recreation Services
- 14. Personal Service Shops
- 15. Private Clubs
- 16. Private Education Services
- 17. Professional, Financial, and Office Support Services
- 18. Public Education Services
- 19. Public Libraries and Cultural Exhibits
- 20. Restaurants, for less than 200 occupants and 240 m² of Public Space
- 21. Specialty Food Services
- 22. Spectator Entertainment Establishments
- 23. Spectator Sports Establishments

Bylaw 17403 October 19, 2015 Effective Date: February 1, 2016

24. Urban Gardens

Bylaw 17901 March 6, 2017

- 25. Urban Outdoor Farms
- 26. Fascia On-premises Signs
- 27. Minor Digital On-premises Signs
- 28. Projecting On-premises Signs
- 29. Roof On-premises Signs

Bylaw 16314 January 21, 2013

- 30. Freestanding On-premises Signs, limited to institutional purposes
- 31. Temporary On-premises Signs, excluding portable signs

574.3 Discretionary Uses

Discretionary Uses are listed in the Appendices.

574.4 Development Regulations for Permitted and Discretionary Uses

1. Whenever this Zone is to be applied to a property not currently zoned UI, a new site-specific Appendix shall be amended to this Zone that provides Discretionary Uses and any additional development regulations to the satisfaction of the City of Edmonton.

Bylaw 16314 January 21, 2013

- 2. Bars and Neighbourhood Pubs, Media Studios, Business Support Services, Convenience Retail Stores, Extended Medical Treatment Services, General Retail Stores, Government Services, Health Services, Personal Service Shops, Professional Financial and Office Support Services, Restaurants and Specialty Food Services shall:
 - a. not comprise more than 20% of the Gross Floor Area of an individual building;
 - b. not comprise more than 10% of the Gross Floor Area of the Site; and
 - c. be separated by a minimum 10 m from a property line abutting a Residential Zone.
- 3. Vehicular-oriented or Drive-Through Uses are prohibited.
- 4. Buildings shall be built to the Front and Side Lot Lines. Where, in the opinion of the Development Officer, additional building setbacks are warranted due to characteristics fundamental to the nature of the Use, the Development Officer may relax this condition as required.
- 5. Notwithstanding subsection 574.4.4, a minimum Setback of 7.5 m shall be required where the Rear or Side Lot Line of a Site abuts the lot line of a Site in a Residential Zone.

6. Notwithstanding subsection 574.4.4, a minimum Setback of 1.5 m shall be required where the Rear or Side Lot Line is separated from a Site in a Residential Zone by a lane.

Bylaw 17062 July 6, 2015

- 7. The maximum building Height shall be 55 m. Where, in the opinion of the Development Officer, additional height is warranted due to characteristics fundamental to the nature of the Use, the Development Officer may relax this condition as required in consideration of the following:
 - a. The visual, sun/shadowing, and other microclimatic impacts on adjacent residential development; and
 - b. The recommendations, and mitigative measures specified in any required technical studies.
- 8. The maximum Floor Area Ratio (FAR) shall be 10.0.
- 9. A minimum of 3% of Non-residential Floor Area shall be required to provide amenity area which may include courtyards, interior landscaped open space, arcades, plazas, atriums, gardens and seating areas. Amenity areas shall be exempt from FAR calculations.

Bylaw 17403 October 19, 2015 Effective Date: February 1, 2016

10. Urban Gardens shall comply with Section 98 of this Bylaw.

574.5 Urban Design Regulations

- 1. All new development and major renovations shall create a pedestrian-friendly environment on public streets, which may include such things as entrance features, outdoor sitting areas, canopies, landscaping and other features that lend visual interest and a human scale to development along the street.
- 2. Architectural treatment of new developments and substantial renovations shall ensure that each Storey has windows on the front façade of the building, and that the placement and type of windows shall allow viewing into the building to promote a positive pedestrian-oriented public street.
- 3. Buildings shall be designed and oriented to face the Front Lot Line with entrances that are clearly visible, except on Corner Lots where the building shall be designed and oriented to front onto both public roadways with entrances that are clearly visible and the façade treatment shall wrap around the side of the building to provide a consistent profile facing both public roadways.

Bylaw 16733 July 6, 2015

- 4. The ground floor elevation shall not exceed the elevation of the abutting public sidewalk by more than 0.3 m, at the discretion of the Development Officer where the grade or other site conditions require greater Grade separation.
- 5. Buildings at corners shall provide courtyards, major entry ways or distinctive architectural features consistent with the style of the building or influences on

the other corners of the intersection to enhance pedestrian circulation and, where applicable, enhance axial views.

- 6. Building façades shall be articulated at regular increments to add variety, rhythm, and a human-scaled dimension along the block face.
- 7. Building materials shall be of high quality, durable, compatible with, and appropriate for the development within the context of site. The contextual fit, design, proportion, quality, texture and application of various finishing materials shall be to the satisfaction of the Development Officer.
- 8. All minor mechanical equipment on a roof of any building shall be concealed by incorporating it within the building to the satisfaction of the Development Officer.
- 9. For all new development and expansions to existing structures of more than 500 m2, the development shall provide enhancements to improve rooftop aesthetics wherever roofs are visible from adjacent developments. Enhancements may include patios, gardens, green roofs, other Amenity Areas, architectural treatments or other measures that in the opinion of the Development Officer serve to enhance rooftop aesthetics.
- 10. Signs shall comply with the regulations found in Section 59 and Schedule 59H of the Zoning Bylaw.

Appendix I

Bylaw 16888 August 25, 2014

MacEwan University — Downtown Campus

1. Area of Application

The lands legally described as:

- Plan 1025859, Block 20, Lot 100;
- Plan 2656HW, Block 11, Lots A, B and C;
- Plan 5665CL, Block 10, Lots 157 and 158;
- Plan 0828645, Block 9C, Lot 2;
- Plan 4506HW, Block 8, Lot 158; and
- Plan 0421753, Block 8, Lots 1 and 2;

generally bounded by 105 Street NW, 112 Street NW,104 Avenue NW and 105 Avenue NW, as illustrated on Map 1.

2. Discretionary Uses

- 1. Apartment Housing
- 2. Apartment Hotels, for 100 units or more
- 3. Bars and Neighbourhood Pubs, for 100 occupants and 140 m2 of Public Space or more, or more than 1 establishment
- 4. Lodging Houses
- 5. Convenience Retail Stores
- 6. General Retail Stores, for 500 m2 of Public Space or more
- 7. Hotels
- 8. Major Digital On-premises Signs
- 9. Media Studios
- 10. Non-accessory parking
- 11. Restaurants, for more than 200 occupants and 240 m2 of Public Space

Bylaw 17901 March 6, 2017

- 12. Urban Indoor Farms
- 13. Temporary On-Premises Signs, , where an application includes a trailer mounted sign and/or signs with changeable copy

3. Site Specific Development Regulations for Permitted and Discretionary Uses

- 1. Section 574.4.2 of the Zoning Bylaw shall apply to this Appendix, except that for lands legally described in Section 3.1(b) of this Appendix:
 - Bars and Neighbourhood Pubs, Media Studios, Business Support Services, Convenience Retail Stores, Extended Medical Treatment Services, General Retail Stores, Government Services, Health Services,

Personal Service Shops, Professional Financial and Office Support Services, Restaurants and Specialty Food Services:

- i. shall be permitted to comprise up to 100% of the gross Floor Area of any building existing prior to August 25, 2014; and
- ii. if the Floor Area is greater than 10% of the gross Floor Area of the Site and/or 20% of the gross Floor Area of an individual building, such Floor Area shall be developed on a temporary basis only, with the validity of an approved Development Permit limited to a maximum period of 10 years.
- b. These requirements shall apply to the following titled parcels:
 - i. Plan 5665CL, Block 10, Lots 157 and 158;
 - ii. Plan 4506HW, Block 8, Lot 158; and
 - iii. Plan 0421753, Block 8, Lots 1 and 2.
- 2. Notwithstanding section 574.4.4 of the Zoning Bylaw, the following building Setbacks shall apply:
 - a. A minimum Setback of 10.0 m shall be required where the Site abuts 104 Avenue NW.

Bylaw 17831 November 28, 2016

b.

- A minimum Setback of 3.0 m shall be required where the Site abuts 105 Avenue NW. The Development Officer may increase this Setback to a maximum of 9.0 m where an active-Use space is provided in front of the building (i.e., plaza, café seating, etc.) within the Setback area, or in locations where a main building entrance is provided. The portion of the building which is set back more than 3.0 from the property line shall be a maximum of 30% of the building Façade.
- c. A minimum Setback of 3.0 m shall be required where the Site abuts 105 Street NW, 109 Street NW and 112 Street NW. If required to maintain adequate sightlines through the 112 Street NW shared use path corridor, an additional 3.0 m setback may be required along the west property line of Plan 2656HW, Block 11, Lots A & B, at the discretion of the Development Officer.
- d. Notwithstanding the above, the Development Officer shall have regard for the architectural expression of individual buildings in determination of the block face Setback. The Owner shall enter into appropriate encroachment agreements with the City of Edmonton, where applicable
- 3. Off-street Vehicular parking shall be provided in accordance with Section 54 of the Zoning Bylaw, except that:
 - a. Vehicular parking shall be provided to a minimum of 1,500 and a maximum of 3,000 spaces.
 - b. Any Development Permit for a Non-accessory Parking Use shall be for a temporary period of ten (10) years from the date of third reading of this Bylaw amendment. For greater clarity, after August 25, 2024, Non-accessory Parking shall no longer be an allowable Use. Where

Non-accessory Parking is developed, the following regulations shall apply:

- i. A minimum 3 m landscaped Setback shall be required from any property line Abutting a public roadway, other than a Lane;
- ii. Every off-street parking space and access provided or required, including the area contained within City-owned land from which access or egress is obtained, shall be Hardsurfaced;
- iii. All parking facilities shall be clearly demarcated, have adequate storm water drainage and storage facilities;
- iv. Every off-street Parking Area shall incorporate landscaped open space within the Parking Area, calculated on the basis of 2.0 m² of landscaped island area per parking space provided. This shall be landscaped in accordance with the Zoning Bylaw. Landscaped islands shall be placed to provide visual relief, to assist vehicular circulation and to organize large areas of parking into smaller cells. The number of islands provided shall be to the satisfaction of the Development Officer;
- v. The storage of materials inclusive of accumulated snow on nonaccessory parking surface lots shall be in a location away from the public roadway to improve safety and visibility; and

Bylaw 17831 November 28, 2016

- vi. Lighting of off-street parking facilities shall be provided, and the lighting shall be arranged, installed and maintained to deflect, shade and focus light away from any adjacent land Uses as well as provide a safely lit pedestrian environment.
- c. Access to vehicular Parking Garages or Parking Areas from 105 Avenue NW shall be in accordance with the 105 Avenue Corridor Study and to the satisfaction of the Development Officer in consultation with Transportation Services.
- d. No portion of an above Grade Parking Garage on the ground floor shall be allowed for a minimum depth of 10.0 m from any building Façade facing 105 Avenue NW.
- e. No portion of an above Grade Parking Garage above the ground floor of the podium portion of a building shall be allowed for a minimum depth of 6.0 m from any building Façade facing 105 Avenue NW.
- 4. Bicycle Parking shall be provided in accordance with Section 54.3 of the Zoning Bylaw, except that:
 - a. Bicycle Parking spaces shall be provided to a minimum of 10% of the number of vehicular parking spaces provided on Site, or 200 Bicycle Parking spaces, whichever is greater.
 - b. A minimum of 25% of the total number of Bicycle Parking spaces shall be provided as secure parking within a building or accessory parking areas. Secure parking may include any of the following: bicycle storage rooms, bike lockers, bike cages, or other similar bicycle storage areas that provide limited access.

- 5. Off-street Vehicular Loading Facilities shall be provided in accordance with Section 54 of the Zoning Bylaw, except that:
 - a. A centralized loading facility shall be provided with a minimum of 4 offstreet loading spaces.

Bylaw 17831 November 28, 2016

- b. For new building construction, or the expansion of existing structures, vehicular loading requirements may be assessed at the Development Permit stage at the request of the Development Officer. Where the applicant for a Development Permit can demonstrate through a vehicular loading demand study prepared and submitted with respect to the proposed development, that by virtue of the Use and capacity of existing loading facilities, the vehicular loading requirement for the proposed development is less than any minimum set out in Section 54.4, the Development Officer may allow a reduction from the minimum number of loading spaces. The Development Officer shall submit the demand study to Transportation Services for analysis, and the proposed reduction may be approved by the Development Officer in consultation with Transportation Services.
- 6. Landscaping shall be provided in accordance with Section 55 of the Zoning Bylaw, except that:
 - a. Within the required Setback along 104 Avenue NW, a minimum 2.5 m sidewalk with flanking rows of deciduous boulevard trees shall be provided. These shall be coordinated with sidewalk and tree planting within the adjacent public right-of-way. The overall intent is to develop and maintain the tree-lined esplanade as a continuous pedestrian open space between 105 Street NW and 112 Street NW.
 - b. The proportion of deciduous to coniferous trees and shrubs shall be approximately 3:1.
 - c. One tree for each 25 m² shall be required in a Yard or Setback at Grade.
- 7. Where the street vista of 106 Street NW, 107 Street NW, 108 Street NW or 111 Street NW terminates on a building, special architectural design of the building shall be provided on axis to the satisfaction of the Development Officer.
- 8. Direct, major north-south pedestrian connections shall be provided through the site at 106 Street NW, 107 Street NW, 108 Street NW and 111 Street NW to the satisfaction of the Development Officer. The Owner shall enter into appropriate public access agreements with the City of Edmonton, where applicable.
- 9. A north-south shared use path connection shall be provided through the site from 104 Avenue NW to 105 Avenue NW between 109 Street NW and 112 Street NW, to the satisfaction of the Development Officer and Transportation Services. The specific route of this connection shall be determined with consideration for the ability of pedestrians and cyclists to cross 104 Avenue NW.
- 10. Where applicable, the Site Plan submitted with a Development Permit application shall indicate the coordination between development on the

subject Site and the adjacent 105 Avenue NW corridor, in accordance with the 105 Avenue Corridor Study.

Bylaw 16733 July 6, 2015

- 11. A minimum of 30% of the building Façade abutting 105 Avenue NW shall step back a minimum of 3.0 m above the fourth storey. Such Stepback space may be utilized to create outdoor above-Grade Amenity Area.
- 12. Where a Commercial Use is provided at ground level Abutting 105 Avenue NW, the principal entrance to the unit shall have direct external access to the adjacent public sidewalk.
- 13. A minimum of 50% of the ground floor level portion of the Façade abutting 105 Avenue NW shall be comprised of clear, non-reflective glazing to promote pedestrian interaction and safety.

Bylaw 17831 November 28, 2016

- 14. All new buildings located along 105 Avenue NW shall be designed to strengthen the pedestrian character of the street through Uses and spaces at the ground floor that allow viewing into the building, passive surveillance of the street and/or direct pedestrian access to the street. This shall be achieved by a combination of any or all of the following:
 - a. Retail uses that open to the street rather than an internal atrium;
 - b. Building entrances and atria;
 - c. Hallways and circulation spaces;
 - d. Administrative offices;
 - e. Teaching spaces; and
 - f. Any other suitable design strategies or Uses, at the discretion of the Development Officer.
- 15. Development abutting 105 Avenue NW shall incorporate functional and decorative lighting to enhance the appearance of the building during the winter months, and to provide additional lighting for the 105 Avenue NW Corridor. Main building entrances for any Use shall be designed for universal accessibility. Level changes from the sidewalk to entrances of buildings shall be minimized. Sidewalk furniture and other elements shall be located out of the travel path to ensure they are not obstacles to building access.

4. Environmental Site Assessment and Risk Management Regulations

- 1. For Sub-Area 1, as depicted on Maps 2a and 2b, the following regulations shall apply:
 - a. A Risk Management Plan for Polycyclic Aromatic Hydrocarbons shall be submitted, reviewed and approved to the satisfaction of the Development Officer in consultation with the Environmental Planning Unit prior to the issuance of any Development Permit within the subarea.

Bylaw 16733 July 6, 2015

- Required remediation work, as described in the Thurber January 13, 2011 Phase I Environmental Site Assessment, and further described in the August 29, 2012 Addendum No. 1 to that report, shall be undertaken and verified to the satisfaction of the Development Officer in consultation with the Environmental Planning Unit prior to the issuance of any building Permit within the sub-area, excepting any excavation building Permit. The Development Officer shall not release the Development Permit for the purposes of a building Permit other than an excavation building Permit until this regulation has been adequately satisfied.
- 2. For Sub-Area 2, as depicted on Maps 2a and 2b, the following regulations shall apply:

Bylaw 16733 July 6, 2015

- a. Required remediation work, as described in the Thurber Engineering January 13, 2011 Phase I Environmental Site Assessment, and further described in the August 29, 2012 Addendum No. 1 to that report, shall be undertaken and verified to the satisfaction of the Development Officer in consultation with the Environmental Planning Unit prior to the issuance of any building Permit within the sub-area, excepting any excavation building Permit. The Development Officer shall not release the Development Permit for the purposes of a building Permit other than an excavation building Permit until this regulation has been adequately satisfied.
- 3. For Sub-Area 3, as depicted on Maps 2a and 2b, the following regulations shall apply:

Bylaw 16733 July 6, 2015

- a. A Phase II Environmental Site Assessment shall be submitted, reviewed and approved to the satisfaction of the Development Officer in consultation with the Environmental Planning Unit for any development within this sub-area that creates a new building footprint or expands an existing building footprint by more than 250 m², prior to the issuance of any building Permit within the sub-area, excepting any excavation building Permit. The Development Officer shall not release the Development Permit for the purposes of a building Permit other than an excavation building Permit until this regulation has been adequately satisfied. The Phase II Environmental Site Assessment shall encompass the area of the proposed building footprint or building footprint expansion plus an additional 5 m from the edge of the proposed building footprint or building footprint expansion.
- 4. For Sub-Area 4, as depicted on Maps 2a and 2b and legally described in Section 4.4(c) of this Appendix, the following regulations shall apply:
 - a. A Risk Management Plan to address those substances that do not meet Alberta Environment and Sustainable Resource Development remediation requirements shall be submitted, reviewed and approved to the satisfaction of the Development Officer in consultation with the Environmental Planning Unit prior to the issuance of any Development

Permit for Non-accessory Parking on any titled parcel within the subarea.

Bylaw 16733 July 6, 2015

- Required remediation work, as described in the Thurber May 5, 2014 Master Environmental Document, and further described in the July 7, 2014 Addendum No. 1 to that report, shall be undertaken and verified to the satisfaction of the Development Officer in consultation with the Environmental Planning Unit prior to the issuance of any building Permit within the sub-area, excepting any excavation building Permit or any Non-accessory Parking building Permit. The Development Officer shall not release the Development Permit for the purposes of a building Permit other than an excavation building Permit or Nonaccessory Parking building Permit until this regulation has been adequately satisfied.
- c. These requirements shall apply to the following titled parcels within the sub-area:
 - i. Plan 0828645, Block 9C, Lot 2 (Thurber Parcel 5);
 - ii. Plan 2656HW, Block 11, Lot C (Thurber Parcel 7);
 - iii. Plan 2656HW, Block 11, Lots A & B (Thurber Parcel 8)'
 - iv. 111 Street NW segment south of 105 Avenue NW (Thurber Parcel 9); and
 - v. Lane segment between 108 Street NW and 109 Street NW south of 105 Avenue NW (Thurber Parcel 10).
- 5. For Sub-Area 5, as depicted on Maps 2a and 2b and legally described in Section 4.5(c) of this Appendix, the following regulations shall apply;
 - a. A Risk Management Plan to address those substances that do not meet Alberta Environment and Sustainable Resource Development remediation requirements shall be submitted, reviewed and approved to the satisfaction of the Development Officer in consultation with the Environmental Planning Unit prior to the issuance of any Development Permit for Non-accessory Parking on any titled parcel within the subarea.

Bylaw 16733 July 6, 2015 Bylaw 17831 November 28, 2016 b.

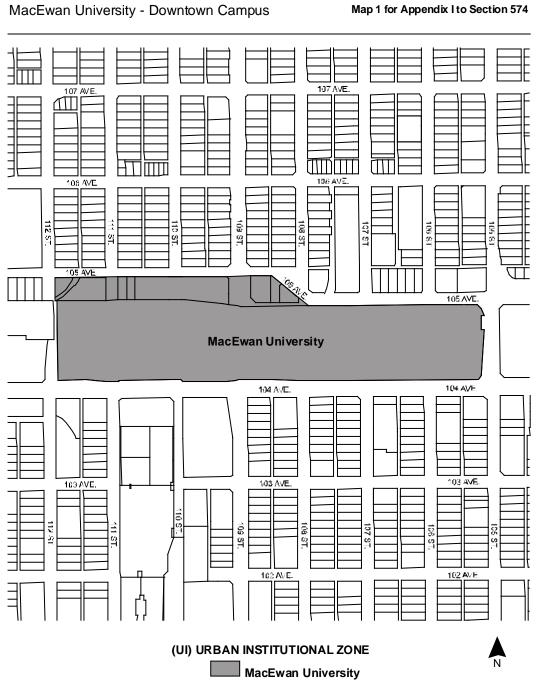
Required remediation work, as described in the Thurber May 5, 2014 Master Environmental Document, and further described in the July 7, 2014 Addendum No. 1 to that report, shall be undertaken and verified to the satisfaction of the Development Officer in consultation with the Environmental Planning Unit prior to the issuance of any building Permit within the sub-area, excepting any excavation building Permit, any Non-accessory Parking building Permit or any building Permit for Uses contained within the footprint of a building existing on the site prior to January 1, 2014. The Development Officer shall not release the Development Permit for the purposes of a building Permit other than an excavation building Permit, Non-accessory Parking building Permit or building Permit for Uses contained within the footprint of a

building existing on the site prior to January 1, 2014 until this regulation has been adequately satisfied.

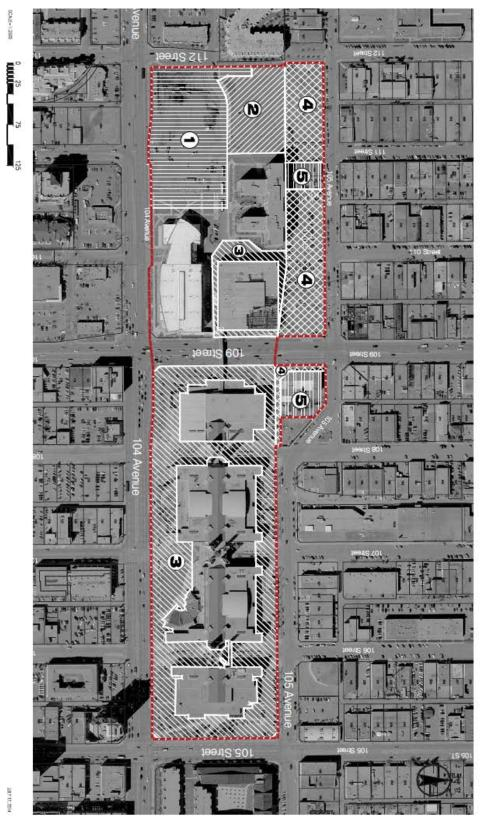
- c. These requirements shall apply to the following titled parcels within the sub-area:
 - i. Plan 0421753, Block 8, Lot 1 (Thurber Parcel 3);
 - ii. Plan 4506HW, Block 8, Lot 158 (Thurber Parcel 4); and
 - iii. Plan 5665CL, Block 10, Lots 157 & 158 (Thurber Parcel 6).

Bylaw 16733 July 6, 2015

6. For the purposes of this Appendix, building footprint shall mean the surface space occupied by a building at or below Grade.

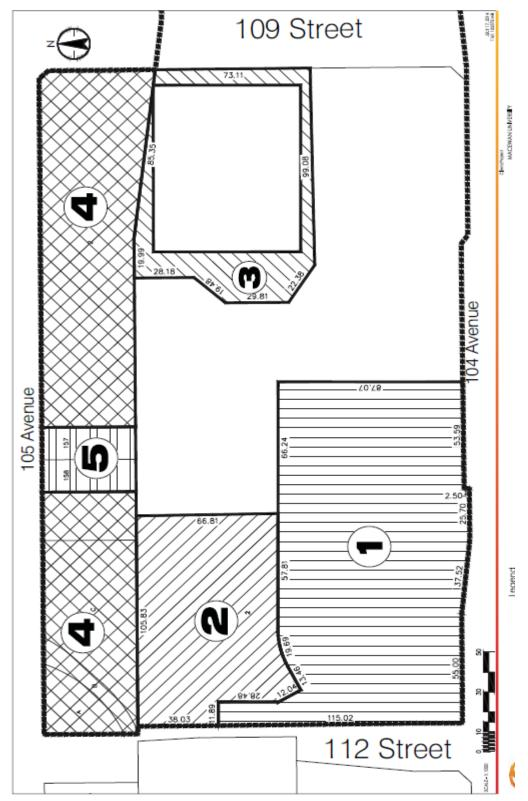


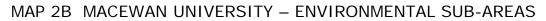
Bylaw 16958 October 6, 2014





Bylaw 16888 – August 25, 2014





Bylaw 16888 – August 25, 2014

Appendix II

Concordia University College

1. Area of Application

The lands legally described as Plan 7196ET, Block 3, Lots 11, 12, and 13, located southwest of 112 Avenue NW and 73 Street NW, as illustrated on Map 3.

2. Discretionary Uses

- 1. Apartment Housing
- 2. Lodging Houses
- 3. Religious Assembly

Bylaw 17901 March 6, 2017

4. Urban Indoor Farms

3. Site Specific Development Regulations for Permitted and Discretionary Uses

- 1. Notwithstanding section 574.4.5 of the Zoning Bylaw, a minimum side setback of 4.5 m shall be required where the site abuts a residential zone and landscaped screening is provided to the discretion of the Development Officer.
- 2. Notwithstanding section 574.5.3 of the Zoning Bylaw, only one entrance shall be required where a building fronts onto two public roadways. If a building fronts onto a public roadway and has no entrance the following features shall be provided:
 - a. ground floor windows that are clearly visible from the adjacent public sidewalk; and
 - b. façade articulation at a minimum of every 10 m to break up the massing.
- 3. Vehicle and Bicycle parking shall be provided in accordance with Section 54 of the Zoning Bylaw except that:
 - a. A minimum of 12 off-street vehicular parking spaces shall be provided; and
 - b. A minimum of 1 bicycle parking space per unit shall be provided. A minimum of 75% of the spaces shall be provided in a secure bicycle storage room within the building.
- 4. Notwithstanding section 574.4.7 of the Zoning Bylaw, the maximum Height shall not exceed 14.0 m nor 4 Storeys.

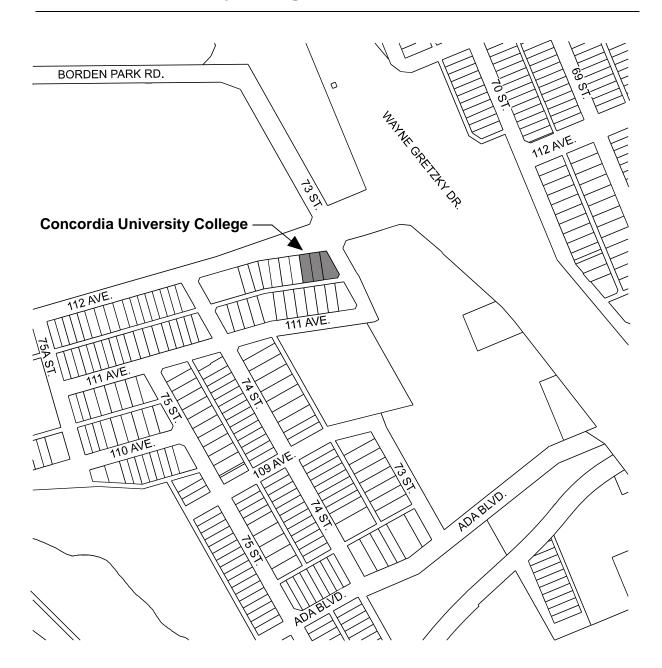
Bylaw 17727 August 22, 2016

- 5. Screening, such as a Fence or landscaping, shall be provided along the west side of the property.
- 6. Landscaping shall be provided in accordance with Section 55 of the Zoning Bylaw.

Bylaw 17831 November 28, 2016

- 7. Non-Residential Use Classes shall only be permitted in buildings that also contain Residential or Residential-Related Uses.
- 8. Only Residential or Residential-Related Use Classes shall be permitted above the first Storey of any building.





(UI) URBAN INSTITUTIONAL ZONE

C

Concordia University College

600 Agriculture and Reserve Zones

610 (AG) Agricultural Zone

610.1 General Purpose

Bylaw 17831 November 28, 2016

The purpose of this Zone is to conserve agricultural and rural Uses.

610.2 Permitted Uses

Bylaw 17403 October 19, 2015 Effective Date: February 1, 2016

1. Rural Farms

Bylaw 17901 March 6, 2017 2. Urban Gardens

Bylaw 17901 March 6, 2017

- 3. Urban Outdoor Farms
- 4. Fascia On-premises Signs

610.3 Discretionary Uses

1. Community Recreation Services

Bylaw 17403 October 19, 2015 Effective Date: February 1, 2016

- 2. Greenhouses, Plant Nurseries and Garden Centres
- 3. Major Home Based Business
- 4. Minor Home Based Business
- 5. Minor Impact Utility Services
- 6. Natural Resource Development
- 7. Protective and Emergency Services
- 8. Single Detached Housing
- 9. Small Animal Breeding and Boarding Establishments

Bylaw 17901 March 6, 2017

- 10. Urban Indoor Farms
 - 11. Freestanding On-premises Signs
 - 12. Temporary On-premises Signs

Bylaw 14240

March 23, 2006

12. Outdoor Participant Recreation Services, where lawfully existing on the effective date of the Edmonton Zoning Bylaw 12800, on the same site only.

610.4 Development Regulations for Permitted and Discretionary Uses

The minimum Site Area shall be 32 ha.

Bylaw 15735 June 20, 2011

1.

2. The minimum Front Setback shall be 7.5 m.

Bylaw 15735 June 20, 2011

3. The minimum Rear Setback shall be 7.5 m.

Bylaw 15735 June 20, 2011

4. The minimum Side Setback shall be 7.5 m.

Bylaw 16733 July 6, 2015

- 5. Height is not restricted for Buildings or structures for Agricultural and Natural Resource Development Uses. Excluding buildings or structures for Agricultural and Natural Resource Development Uses, the maximum building Height shall not exceed 10.0 m, in accordance with Section 52.
- 6. Signs shall comply with the regulations found in Schedule 59A.

620 (AGU) Urban Reserve Zone

620.1 General Purpose

Bylaw 17831 November 23, 2016

The purpose of this Zone is to allow for agricultural and rural Uses and a limited range of other Uses, that do not prejudice the future use of these lands for urban use.

620.2 Permitted Uses

Bylaw 17403 October 19, 2015 Effective Date: February 1, 2016

1. Rural Farms

Bylaw 17901 March 6, 2017 2. Urb

Urban Gardens

Bylaw 17901 March 6, 2017

- 3. Urban Outdoor Farms
- 4. Fascia On-premises Signs

620.3 Discretionary Uses

1. Drive-in Motion Picture Theatres

Bylaw 17403 October 19, 2015 Effective Date: February 1, 2016

2. Greenhouses, Plant Nurseries and Garden Centres

- 3. Major Home Based Business
- 4. Minor Home Based Business
- 5. Minor Impact Utility Services
- 6. Natural Resource Development
- 7. Public Education Services, where the Site is designated as a school/park Site by a Neighbourhood Structure Plan
- 8. Public Park
- 9. Residential Sales Centre
- 10. Single Detached Housing
- 11. Small Animal Breeding and Boarding Establishments
- 12. Tourist Campsites
- 13. Freestanding On-premises Signs
- 14. Temporary On-premises Signs

Bylaw 14240 March 23, 2006

> Outdoor Participant Recreation Services, where lawfully existing on June 14, 2001, the effective date of the Edmonton Zoning Bylaw 12800, on the same site only.

620.4 Development Regulations for Permitted and Discretionary Uses

1. The minimum Site Area shall be 8 ha.

Bylaw 15735 June 20, 2011

2. The minimum Front Setback shall be 7.5 m.

Bylaw 15735 June 20, 2011

3. The minimum Rear Setback shall be 7.5 m.

Bylaw 15735 June 20, 2011

4. The minimum Side Setback shall be 7.5 m.

Bylaw 16733 July 6, 2015

- 5. Height is not restricted for Buildings or structures for Agricultural and Natural Resource Development Uses. Excluding buildings or structures for Agricultural and Natural Resource Development Uses, the maximum building Height shall not exceed 10.0 m, in accordance with Section 52.
- 6. Signs shall comply with the regulations found in Schedule 59A.

620.5 Additional Development Regulations for Discretionary Uses

Bylaw 17831 November 28, 2016

1. The Development Officer shall not approve Discretionary Uses that would be prejudicial to the future economical subdivision, servicing and development of

such lands for future urban Use on a planned basis.

2. The Development Officer may specify the length of time a Use is permitted in this Zone, having regard to the intent of clause (1), above, and the staging of servicing and general residential development of the subject land.

630 (AGI) Industrial Reserve Zone

630.1 General Purpose

Bylaw 17831 November 28, 2016

The purpose of this Zone is to allow for agricultural and rural Uses that do not prejudice future use when the lands are required for Industrial Use.

630.2 Permitted Uses

Bylaw 17403 October 19, 2015 Effective Date: February 1, 2016

1. Rural Farms

Bylaw 17901 March 6, 2017

- 2. Urban Gardens
- 3. Fascia On-premises Signs

630.3 Discretionary Uses

1. Drive-in Motion Picture Theatres

Bylaw 17403 October 19, 2015 Effective Date: February 1, 2016

- 2. Greenhouses, Plant Nurseries and Garden Centres
- 3. Land Treatment
- 4. Minor Impact Utility Services
- 5. Natural Resource Development
- 6. Outdoor Amusement Establishments

Bylaw 14240 March 23, 2006

- 7. Outdoor Participant Recreation Services, where lawfully existing on June 14, 2001, the effective date of the Edmonton Zoning Bylaw 12800, on the same site only.
- 8. Recycled Materials Drop-off Centres
- 9. Small Animal Breeding and Boarding Establishments
- 10. Temporary Storage

Bylaw 17403 October 19, 2015 Effective Date: February 1, 2016

11. Urban Indoor Farms

- 12. Urban Outdoor Farms
- 13. Freestanding On-premises Signs

Bylaw 15735 June 20, 2011

14. Freestanding Off-premises Signs, in a location where such Signs lawfully existed as of the Effective Date of this Bylaw, and that such Signs shall not be subject to the Setback provisions of this Zone

Bylaw 15892 October 11, 2011

- 13. Minor Digital Off-premises Signs, in a location where such Signs lawfully existed as of the effective date of Bylaw 15892
- 14. Minor Digital On-premises Off-premises Signs, in a location where such Signs lawfully existed as of the effective date of Bylaw 15892
- 15. Minor Digital On-premises Signs, in a location where such Signs lawfully existed as of the effective date of Bylaw 15892
- 16. Temporary On-premises Signs

630.4 Development Regulations for Permitted and Discretionary Uses

1. The minimum Site Area shall be 8 ha.

Bylaw 15735 June 20, 2011

2. The minimum Front Setback shall be 7.5 m.

Bylaw 15735 June 20, 2011

3. The minimum Rear Setback shall be 7.5 m.

Bylaw 15735 June 20, 2011

4. The minimum Side Setback shall be 7.5 m.

Bylaw 16733 July 6, 2015

- 5. Height is not restricted for Buildings or structures for Agricultural and Natural Resource Development Uses. Excluding buildings or structures for Agricultural and Natural Resource Development Uses, the maximum building Height shall not exceed 10.0 m, in accordance with Section 52.
- 6. Signs shall comply with the regulations found in Schedule 59A.

630.5 Additional Development Regulations for Discretionary Uses

Bylaw 17831

November 28, 2016

- 1. The Development Officer shall not approve any development which, in their opinion, would substantially alter the existing state of the land; require structures, footings or foundations that cannot be removed or relocated, at a nominal cost to the applicant or owner; or prejudice the future economic subdivision and industrial development of adjacent land on a planned basis.
- 2. The Development Officer may specify the length of time a Use shall be permitted in this Zone, having regard to the intent of clause (1), above, and

the staging of servicing and general industrial development of the subject land.

Bylaw 17403 October 19, 2015 Effective Date: February 1, 2016

- 3. Urban Indoor Farms shall comply with Section 98 of this Bylaw.
- 4. Urban Outdoor Farms shall comply with Section 98 of this Bylaw.

700 Direct Control Provisions

710 (DC1) Direct Development Control Provision

710.1 General Purpose

Bylaw 17831 November 28, 2016

The purpose of this Provision is to provide for detailed, sensitive control of the Use, development, siting and design of buildings and disturbance of land where this is necessary to establish, preserve or enhance:

- a. areas of unique character or special environmental concern, as identified and specified in an Area Structure Plan or Area Redevelopment Plan; or
- b. areas or Sites of special historical, cultural, paleontological, archaeological, prehistorical, natural, scientific or aesthetic interest, as designated under the Historical Resources Act.

710.2 Application

- 1. This Provision shall only be applied:
 - a. where specified by an Area Structure Plan or Area Redevelopment Plan; or
 - b. to those historical resources that have been designated by the Minister or by Council, in accordance with the Historical Resources Act.

710.3 Uses

1. A Development Permit may be issued for those Uses prescribed for the land, in an approved Area Redevelopment Plan or Area Structure Plan, or those Uses consistent with its designation under the Historical Resources Act.

710.4 Development Regulations

- 1. All developments shall comply with the development regulations contained in an approved Area Redevelopment Plan or Area Structure Plan, except that any regulations or conditions applying as a result of designation of a historical resource under the Historical Resources Act, shall take precedence.
- 2. In the case of designated historical resources, any application to demolish, alter, restore or repair a building or structure, or to excavate or otherwise disturb land, shall require prior written authority, in accordance with the Historical Resources Act.
- 3. A development may also be evaluated with respect to its compliance with:
 - a. the objectives and policies of an applicable Statutory Plan;
 - b. the General Regulations and Special Land Use Provisions of this Bylaw; and
 - c. the regulations of abutting Zones.
- 4. Signs shall comply with the regulations found in Schedule 59H.

Bylaw 17831 November 28, 2016

5. All regulations in this Bylaw shall apply to development in the Direct

Development Control Provision, unless such regulations are specifically excluded or modified in a Direct Development Control Provision.

710.5 Information Requirements

- 1. In addition to the information normally required for a Development Application under this Bylaw, the applicant shall submit all information specified in an applicable Area Redevelopment Plan or Area Structure Plan and a narrative explaining how the proposed Use or development would be consistent with the intent of the Provision.
- 2. If the Development Application concerns a historical resource designated under the Historical Resources Act, a Copy of the Minister's written approval or Council's written approval, as may be required, shall be submitted with the application.

Bylaw 17831 November 28, 2016

3. The Development Officer may request any additional information they deem appropriate in order to determine whether the proposed Use or development is consistent with an approved Statutory Plan.

720 (DC2) Site Specific Development Control Provision

720.1 General Purpose

The purpose of this Provision is to provide for direct control over a specific proposed development where any other Zone would be inappropriate or inadequate.

720.2 Application

- 1. The Provision shall only be applied to a Site to regulate a specific proposed development under the following circumstances:
 - a. the proposed development exceeds the development provisions of the closest equivalent conventional Zone;

Bylaw 17831

November 28, 2016

- b. the proposed development requires specific/comprehensive regulations to ensure land Use conflicts with neighbouring properties are minimized;
- c. the Site for the proposed development has unique characteristics that require specific regulations; or
- d. the ongoing operation of the proposed development requires specific regulations.

720.3 Contents

- 1. The applicant shall provide a proposed Direct Control Provision that must contain the following:
 - a. the legal description of the Site to which the proposed Provision shall apply;
 - b. Use Class Opportunities; and
 - c. Development Regulations for Use Class Opportunities.

Bylaw 16488 July 2, 2013

- 2. The applicant shall submit a Site plan. The Site plan shall be appended to the Bylaw that adopts this Provision, and all development in the Provision shall be in accordance with the Site plan. Building elevations may also be required. The Site plan will illustrate the issues that necessitated the use of Direct Control and may include:
 - a. location on the Site of specific Uses, including any accessory Uses and activities;
 - b. details or elements necessary to better achieve land Use compatibility, such as Urban Design and architectural treatment of structures, increased separation spaces, Landscaping, and the like; and
 - c. any staging of the development.

The Site Plan will not restrict other provisions of the Zoning Bylaw that were not at issue at the time of the application of the Direct Control Provision.

- 3. All Regulations in the Zoning Bylaw shall apply to development in the Direct Control Provision, unless such Regulations are specifically excluded or modified in a Direct Control Provision.
- 4. Signs shall comply with the regulations found in Schedule 59H.

720.4 Information Requirements

- 1. In addition to the requirements of Section 24, the applicant shall:
 - a. submit the proposed Direct Control Provision;
 - b. submit a narrative explaining why the Direct Control Provision is warranted, having regard for the criteria specified in subsection 720.2;

Bylaw 13228 December 5, 2002

- c. contact the affected parties, being each assessed owner of land wholly or partly located within a distance of 60.0 m of the Site of the proposed development and the President of each affected Community League and the President of each Business Revitalization Zone Association operating within the distance described above, at least 21 days prior to submission of a Rezoning Application;
- d. outline to the affected parties, the details of the application and solicit their comments on the application;
- e. document any opinions or concerns, expressed by the affected parties, and what modifications were made to address their concerns; and
- f. submit the documentation as part of the Rezoning Application.

800 Overlays

800 City-Wide Master Overlay

800.1 General Purpose

The purpose of this Overlay is to provide a means to alter or specify regulations for Permitted and Discretionary Uses in otherwise appropriate Zones, in order to achieve the local planning objectives in specially designated areas, throughout the City of Edmonton, as provided for in the Edmonton Municipal Development Plan.

800.2 Application

- 1. This Master Overlay shall only be applied to Zones where specified through an amendment to the Zoning Bylaw in the form of an Overlay other than an Industrial Plan Overlay, which shall include:
 - a. the name of any applicable Statutory Plan and its boundaries;
 - a map of the location(s) or neighbourhood(s) affected by the Overlay at an appropriate scale, which may indicate the designation, location and boundaries of each underlying Zone; and
 - c. every Regulation specified or changed by the Overlay.
- 2. The Overlay shall not be used:
 - a. in conjunction with a Direct Control Provision;
 - b. to alter Permitted or Discretionary Uses, Floor Area Ratio or Density except in accordance with subsection 800.4;
 - c. where the proposed regulations or changes to the regulations of an underlying Zone:
 - i. are significant enough to be inconsistent with the general purpose of that Zone and the designation of another Zone would be more appropriate;
 - ii. are not merely related to local planning objectives but would have sufficient general application to warrant an amendment to the text of the underlying Zone itself; or
 - iii. are intended to provide such detailed or Site specific discretionary control over the design and siting of development that the use of a Direct Control Provision would be more appropriate;
 - d. to allow more than one Single Detached Dwelling on a lot;
 - e. to alter the following Sections of this Bylaw:
 - i. Sections 1 through 10, inclusive;

Bylaw 17831 November 28, 2016

- Sections 11 through 25, inclusive, except that new fees may be established for new Uses and new Zones, with respect to rezoning and Development Permit Applications;
- iii. Section 41;
- iv. Sections 56 and 57, inclusive;

- v. Sections 710 and 720, inclusive; and
- vi. Section 900.

800.3 Uses

The Permitted Uses specified in the underlying Zones are permitted and the Discretionary Uses specified in the underlying Zone are discretionary, subject to the regulations concerning land Use, as specified in the Overlays.

800.4 Development Regulations

1. The regulations provided in the Overlay shall be substituted for the specified regulations of the underlying Zone. Where there appears to be a conflict between the provisions of the Overlay and those of the underlying Zone, the provisions of the Overlay shall take precedence and effect.

Bylaw 16859

June 24, 2014

- 2. Notwithstanding clause (1), above, the provisions of the Floodplain Protection Overlay shall take precedence over the provisions of any other Overlay.
- 3. The Overlay may change or specify regulations and submission requirements, as provided below, and may specify the conditions under which such changed or specified regulations would apply:
 - a. the total residential Density;
 - b. Site dimensions and Area;
 - c. the building Height;

Bylaw 17831

November 28, 2016

d. the size and Floor Area Ratio for each Use;

Bylaw 15735 June 20, 2011

- e. Setback requirements;
- f. Separation Spaces;
- g. Amenity Area requirements;

Bylaw 17831

November 28, 2016

h. parking requirements for each Use;

- i. architectural and Site design requirements;
- j. performance criteria;
- k. Landscaping requirements;
- I. canopy and arcade requirements;
- m. regulations pertaining to Accessory structures;
- n. signage requirements;
- regulations pertaining to special environmental considerations, which may include such things as geotechnical, flood proofing, noise attenuation and servicing requirements; and
- p. regulations pertaining to special public consultation requirements for any

Development Permit Application.

811 North Saskatchewan River Valley and Ravine System Protection Overlay

811.1 General Purpose

Bylaw 17767 September 17, 2016

The purpose of this Overlay is to provide a development Setback from the North Saskatchewan River Valley and Ravine System.

811.2 Application

- 1. This Overlay applies to:
 - a. all lands within the North Saskatchewan River Valley and Ravine System, as shown on Appendix I to this Overlay; and
 - b. all lands within 7.5 m of the North Saskatchewan River Valley and Ravine System as shown on Appendix I to this Overlay.

Bylaw 17767 September 19, 2016

2. Notwithstanding the boundary, as referenced in subsection 811.2.1, the boundary is a general boundary and is subject to more precise location where such location is established through the approval of Plans of Subdivision or survey plans of the top of bank. In such cases, the Development Officer will amend the map to reflect the more precise boundary.

811.3 Development Regulations

1. All developments shall maintain a minimum 7.5 m Setback from the North Saskatchewan River Valley and Ravine System, as shown on Appendix I to this Overlay.

Bylaw 16032 March 12, 2012 Bylaw 17767 September 19, 2016 Bylaw 17831 November 28, 2016 Bylaw 17832 November 28, 2016

2. The Development Officer may allow a variance to the Setback requirements of subsection 811.3.1, under the provisions of Sections 11.2 and 11.3 of this Bylaw. In considering a variance, the Development Officer shall require a letter from the registered owner of a property indicating that a variance is being requested and that a survey line has been staked. The Development Officer shall then notify staff from Sustainable Development, Integrated Infrastructure Services and Citizen Services who shall, together with the owner of the land or his representative and the surveyor, field check the line and advise the Development Officer on the merits of the variance being requested. Any variance granted shall be recorded on the survey and filed with the Development Permit Applications affecting the Site.

Bylaw 17767 September 19, 2016

- 3. Any development permit application on a Site that Abuts or is partially or wholly contained within the North Saskatchewan River Valley and Ravine System, as shown in Appendix I to this Overlay, shall be accompanied by a report prepared by a registered Professional Engineer, and as set out in subsection 14.1 of this Bylaw, and that also details:
 - a. the minimum Setback for structures on the Site; and
 - b. any development conditions for the property required to prolong the stability of the bank.
- 4. Notwithstanding subsection 811.3.3, any development permit application for an accessory building or structure, or for the removal of an accessory building or structure, on a Site that Abuts or is partially or wholly contained within the North Saskatchewan River Valley and Ravine System, as shown in Appendix I to this Overlay may require a report prepared by a registered Professional Engineer as set out in subsection 14.1 of this Bylaw. The Development Officer shall seek the advice of Integrated Infrastructure Services with respect to these applications to determine if a report is necessary for the proposed Site.
- 5. Notwithstanding subsection 800.2.2.b, Water Retention Structures on a Site zoned residential that Abuts or is partially or wholly contained within the North Saskatchewan River Valley and Ravine System Protection Overlay, as shown in Appendix I to this Overlay, shall be a Class B Discretionary development.
- 6. Notwithstanding subsection 800.2.2.b, the following developments on a Site zoned residential that Abuts or is partially or wholly contained within the North Saskatchewan River Valley and Ravine System Protection Overlay, shall be prohibited:
 - a. above or underground sprinklers or irrigation systems; and
 - b. roof leaders, downspouts and sump pump discharge spouts that discharge into or onto the ground.
- 7. A Rear Yard or a Side Yard on a Site zoned residential that Abuts or is partially or wholly contained within the North Saskatchewan River Valley and Ravine System Overlay, as shown in Appendix I to this Overlay:
 - a. shall be generally landscaped with permeable landscaping materials; and

Bylaw 17973 April 24, 2017

- b. shall not contain Impermeable Materials in either the Rear Yard or the Side Yard that exceed a total area of greater than 12 m2 respectively.
- 8. The Development Officer, having regard to the detailed engineering study required in 811.3.3 or 811.3.4 and in consultation with Integrated Infrastructure Services, may apply conditions of approval to any Development Permit issued on a Site that Abuts or is partially or wholly contained within the North Saskatchewan River Valley and Ravine System, as shown in Appendix 1 to this Overlay, including but not limited to, any conditions required to minimize erosion and stabilize soil conditions as well as, when applicable, requirement to comply with subsection 811.3.7, or may refuse the application.

812 (FPO) Floodplain Protection Overlay

812.1 General Purpose

Bylaw 16733 July 6, 2015

> The purpose of this Overlay is to provide for the safe and efficient use of lands which may be within the defined floodplains of the North Saskatchewan River and its tributaries within the City of Edmonton. The Overlay regulates building Height, the location and geodetic elevation of openings into buildings, the Use in portions of buildings, the design Grade of the Site, and Landscaping, to mitigate the potential negative effects of a flood event.

812.2 Application

1. This Overlay applies to those lands identified on the Appendices to this Overlay.

812.3 Development Regulations and Submission Requirements

- 1. For all developments situated within a Floodplain Protection Overlay, subsection 14.4 of this Bylaw shall apply.
- 2. Submission of a certificate from a Professional Engineer or Architect shall be required in accordance with the guidelines of the Floodplain Management Policies of the applicable plan, as follows:
 - a. North Saskatchewan River Valley Area Redevelopment Plan;
 - b. Cloverdale Area Redevelopment Plan;
 - c. Rossdale Area Redevelopment Plan; and
 - d. Riverdale Area Redevelopment Plan.

813 Major Commercial Corridors Overlay

813.1 General Purpose

The purpose of this Overlay is to ensure that development along Major Commercial Corridors is visually attractive and that due consideration is given to pedestrian and traffic safety.

813.2 Application

- 1. This Overlay applies to those lands identified as Major Commercial Corridors in the Appendices to this Overlay Schedule.
- 2. Where the provisions of this Overlay are in conflict with regulations of any other Section of this Bylaw, the more restrictive provisions shall take precedence. Where there is no conflict, the provisions of this Overlay shall be applied in conjunction with the regulations of the underlying Zone(s) and other Sections of the Zoning Bylaw.

813.3 Definitions

- 1. For the purposes of this Overlay, the following definitions shall apply:
 - a. Major Arterial Roads: those portions of the following roads shown on the Appendices to this Overlay:

- i. St. Albert Trail;
- ii. 137 Avenue;
- iii. 127 Street;
- iv. Stony Plain Road;
- v. 100 Avenue;
- vi. 170 Street;
- vii. Anthony Henday Drive;
- viii. Calgary Trail, Calgary Trail Northbound and Calgary Trail Southbound;
- ix. 103 Street;
- x. 103A Street;
- xi. 104 Street;
- xii. Whitemud Drive;
- xiii. Fort Road; and
- xiv. Manning Drive.
- b. Arterial Roads: those roads, shown on the Appendices to this Overlay, other than those listed in clause (a), above, which are defined as arterial roads in the City of Edmonton Transportation System Bylaw.

813.4 Development Regulations

- 1. All development on a Site shall be constructed using similar architectural themes. An exception may be made to this general requirement where the function of an individual business dictates a specific style or image associated with a company. In such cases, the development shall maintain harmony in terms of overall project design and appearance.
- 2. All mechanical equipment, including roof mechanical units, shall be concealed by screening in a manner compatible with the architectural character of the building or shall be concealed by incorporating it within the building roof.
- 3. Any business premises or multiple occupancy building having a Floor Area greater than 3 000 m² or a single wall length greater than 40.0 m that is visible from an adjacent Arterial Road or Major Arterial Road shall comply with the following development regulations:
 - a. the roof line and building façade shall include design elements that reduce the perceived mass of the building and add architectural interest;
 - b. the exterior wall finishing materials shall be predominantly composed of muted colours, with strong colours limited to use as an accent, so as to minimize the perceived mass of the building; and
 - c. Landscaping adjacent to exterior walls visible from an adjacent Arterial Road or Major Arterial Road shall be used to minimize the perceived mass of the building and to create visual interest.

Bylaw 15735

June 20, 2011

4. A minimum building Setback of 14.0 m shall be provided adjacent to the Major

Arterial Roads and the intersecting Arterial Roads within the Major Commercial Corridors. The Development Officer may use variance power to reduce this minimum building Setback to the minimum applicable width of the Setback required by this Overlay where:

- a. the proposed development or the proposed development in conjunction with any existing development, does not exceed a Floor Area of 1 000 m², nor 7.0 m in Height; or
- b. the proposed development lies adjacent to an existing service road;

provided that the Landscaping and building treatments minimize the perception of massing and create a high standard of building appearance.

5. For buildings greater than 3 000 m² in Floor Area and with a Height greater than 8.0 m, the Development Officer shall require that the building Setbacks required in subsection 813.4(4), above be increased to minimize the perceived mass of the building and to ensure a high standard of appearance. The maximum building Setback required by the Development Officer shall not exceed one-half of the length of the building wall located next to the property line from which the Setback is measured. For the purpose of determining Height in this subsection, an architectural feature, such as a tower or peak, which is proposed to reduce the perceived mass of the building or to add architectural interest, as required by subsection 813.4(3)(a), above, shall be excluded from the calculation of the Height of the building.

Bylaw 15735 June 20, 2011

- 6. a) Setbacks with a minimum Width of 7.5 m shall be provided adjacent to Major Arterial Roads within the Major Commercial Corridors and adjacent Arterial Roads that directly intersect such Major Arterial Roads. However, the Development Officer may use variance power to reduce this Setbacl requirement to a minimum Width of 4.5 m, provided that:
 - i. the average Width of the Setback is not less than 6.0 m; and
 - ii. this Setback width relaxation is required to allow for a more efficient utilization of the Site and the relaxation shall result in an articulation of the Setback width that shall enhance the overall appearance of the Site.

Bylaw 17672 June 27, 2016

b) within the Setback areas specified above, a minimum of five deciduous trees (with a minimum Caliper of 6 cm), three coniferous trees (with a minimum Height of 3.0 m), and 20 shrubs shall be required for each 35.0 m of lineal Yard Frontage. A continuous screen, an average of 0.75 m in Height, shall be provided within the required Setback area, through a combination of berming and shrub planting.

Bylaw 15735 June 20, 2011

- 7. a) Where:
 - i. the proposed development, or the proposed development in

conjunction with any existing development, does not exceed a Floor Area of 1 000 m^2 nor 7.0 m in Height; and

ii. the architectural treatment of the building façades, as well as the juxtaposition of the buildings on the Site minimizes the perceived massing of the development when viewed from the adjacent arterial roads,

The Development Officer may use variance power to reduce the required minimum Setback Width specified in subsection 813.4(6) above to 4.5 m or to the minimum Setback Width specified in the underlying Zone, whichever is greater, adjacent to those Arterial Roads that directly intersect the Major Arterial Roads. This Setback Width of 4.5 m may be further reduced to that specified by the underlying Zone, for that portion of the Site beyond a distance of 15.0 m from the adjacent intersecting Major Arterial Roads.

b) The berming provision specified by subsection 813.4(6) above shall not be required in this reduced Setback area; however, the planning treatment specified by subsection 813.4(6) shall apply.

Bylaw 15735 June 20, 2011 Bylaw 16488 July 2, 2013 8

- An application for a new development or for an addition to existing building(s) shall be accompanied by a Site plan that shows the location of easement area(s) for all existing and proposed servicing infrastructure on the Site. The Development Officer, in consultation with the affected utility departments, shall require that the minimum building Setbacks and the minimum Width of Setbacks specified in this Overlay, be varied where such adjustments may be necessary to ensure:
 - a. that proposed buildings do not conflict with existing or proposed servicing infrastructure; and
 - b. that the type, amount and location of Landscaping, including berms, can be provided in a manner that does not conflict with existing or proposed servicing infrastructure.
- 9. Conceptual Landscape Plans shall be submitted, with the initial Development Permit Application, for review by the Development Officer. Prior to the issuance of the Development Permit, detailed Landscaping Plans shall be submitted to and approved by the Development Officer. All Landscaping Plans shall comply with the requirements specified by this Overlay to ensure a high standard of appearance and a sensitive transition for the surrounding land Uses.
- 10. Vehicular entrances and exits, as well as on-site and off-site traffic and pedestrian routes, shall be located and designed in a manner that provides a clearly defined, safe, efficient and convenient circulation pattern for both on-site and off-site vehicular traffic and pedestrian movements, including handicapped movements. Loading bays shall be located in such a manner as not to impede the safe and efficient flow of traffic and pedestrian movement and to minimize impacts on adjacent land Uses.

Bylaw 17831 November 28, 2016

- 11. Adjoining Sites shall be integrated by direct on-site access connections to facilitate convenient, efficient and free flowing vehicular traffic and pedestrian movements between Sites, wherever such access is not prohibitive due to such factors as Grade, Site configurations and the location of existing development, including utility services, and where integration is desirable due to the existing or potential type of adjacent Use. The Development Officer shall waive this requirement if the applicant for the Development Permit can show that after reasonable effort, exercised over a period of no less than 60 days, the applicant has been unable to obtain the required consent from the adjacent property owner(s) for integration and inter-site connections.
- 12. All on-site services for power, telephone and C.A.T.V. shall be underground. Underground power services shall also be provided for Signs requiring such services.
- 13. Notwithstanding any other provisions of the Zoning Bylaw, individual business identification signs located on the facades of buildings, shall be similar in proportion, construction materials and placement. The Sign shall be designed and located so as to ensure that the signage does not detract from the overall appearance of the development and is not obtrusive, having regard to the scale of the buildings on the Site and to the distance of the building Setback.
- 14. Gas Bars, Minor and Major Service Stations and Rapid Drive-through Vehicle Services shall be developed in accordance with the following additional criteria: in addition to the requirements of Section 72, any canopy located over the gas pump islands shall be designed and finished in a manner consistent with the design and finishing of the principal building, such that the canopy is not obtrusive and maintains consistency with the eave line of the principal building.

814 Mature Neighbourhood Overlay

814.1 General Purpose

The purpose of this Overlay is to ensure that new low density development in Edmonton's mature residential neighbourhoods is sensitive in scale to existing development, maintains the traditional character and pedestrian-friendly design of the streetscape, ensures privacy and sunlight penetration on adjacent properties and provides opportunity for discussion between applicants and neighbouring affected parties when a development proposes to vary the Overlay regulations.

814.2 Area of Application

1. This Overlay applies to all Sites zoned RF1, RF2, RF3, RF4 and RF5 within the areas shown on the Appendix to this Overlay.

814.3 Development Regulations

Bylaw 16271 March 18, 2013 Bylaw 17556 March 14, 2016

1. The Front Setback shall be a minimum of 3.0 m and shall be consistent within 1.5 m of the Front Setback on Abutting Lots and with the general context of the blockface. Separation Space and Privacy Zone shall be reduced to accommodate the Front Setback requirement where a Principal Living Room

Window faces directly onto a local public roadway, other than a Lane. However, on a Corner Site, in the (RF3) Small Scale Infill Development Zone, where Row Housing, Stacked Row Housing or Apartment Housing faces the flanking Side Lot Line, the following regulations shall apply:

- a. For Lots where the Front Setback of the Abutting Lot is 9.0 m or less, the Front Setback shall be a maximum of 6.0 m.
- b. For Lots where the Front Setback of the Abutting Lot is greater than
 9.0 m and less than 11.0 m, the Front Setback shall be a maximum of
 7.0 m and shall be within 3.0 m of the Front Setback of the Abutting
 Lot.
- c. For Lots where the Front Setback of the Abutting Lot is 11.0 m or greater, the Front Setback shall be within 4.0 m of the Front Setback of the Abutting Lot.
- 2. Where the Site Width is less than 18.3 m, the Side Setback requirements of the underlying Residential Zone shall apply.
- 3. Where the Site Width is 18.3 m or greater:
 - a. Side Setbacks shall total 20% of the Site Width but shall not be required to exceed 6.0 m in total;

Bylaw 17556 March 14, 2016

- b. the minimum interior Side Setback shall be 2.0 m, except if the requirements of the underlying Zone are greater, the underlying Zone requirements shall apply; and
- c. on a Corner Site, the Side Setback requirements on the flanking public roadway, other than a Lane, shall be in accordance with the requirements of the underlying Zone.

Bylaw 17727 August 22, 2016

- 4. Where a structure is two or more Storeys and an interior Side Setback is less than 2.0 m, the applicant shall provide information regarding the location of windows and Amenity Areas on Abutting properties, and the windows of the proposed development shall be located to minimize overlook into Abutting properties or the development shall incorporate design techniques such as, but not limited to, incorporating vegetative Privacy Screening, translucent window treatment or raised windows to minimize overlook into Abutting properties, to the satisfaction of the Development Officer.
- 5. The minimum Rear Setback shall be 40% of Site depth. Row Housing not oriented to a public roadway is exempt from this Overlay requirement.
- 6. Notwithstanding Section 44 of this Bylaw, a single Storey Platform Structure may project a maximum of 2.0 m into a Front Setback from the first Storey of a Dwelling, provided that a minimum of 3.0 m is maintained between the Front Lot Line and the Platform Structure.
- 7. Notwithstanding Section 44 of this Bylaw, a single Storey Platform Structure may project a maximum of 2.0 m from the first Storey of a Dwelling into a Side Setback abutting a flanking public roadway other than a Lane, providing there is at least 1.5 m between the property line and the Platform Structure.
- 8. Platform Structures greater than 1.0 m above Grade shall provide privacy

screening to prevent visual intrusion into adjacent properties.

- 9. Principal buildings shall face a public roadway other than a Lane.
- 10. Regardless of whether a Site has existing vehicular access from the front or flanking public roadway, there shall be no such access where an abutting Lane exists, and
 - a. a Treed Landscaped Boulevard is present along the roadway adjacent to the property line;
 - b. the Site Width is less than 15.5 m; or
 - c. fewer than 50% of principal Dwellings on the blockface have vehicular access from the front or flanking roadway.
- 11. If vehicular access is provided from a public roadway other than a Lane, a Garage may only protrude beyond the front wall of the principal building a distance that is characteristic of the majority of existing Garages on the blockface. The Garage may have a width that does not exceed the width of the majority of existing Garages on the blockface.
- 12. The maximum width of a façade of Row Housing, Stacked Row Housing or Apartment Housing that faces a public roadway shall be 48.0 m.

Bylaw 16733 July 6, 2015

- 13. The maximum Height shall not exceed 8.6 m in accordance with Section 52.
- 14. The Floor Area of the upper half Storey of a 2 1/2 Storey building shall not exceed 50% of the structure's second Storey Floor Area.
- 15. When a structure is more than 7.5 m in Height, the width of any one dormer shall not exceed 3.1 m. In the case of more than one dormer, the aggregate total width shall not exceed one third of the length of the building's wall in which the dormers are located, excluding attached Garage walls.
- 16. The Basement elevation of structures of two or more Storeys in Height shall be no more than 1.2 m above Grade. The Basement elevation shall be measured as the distance between Grade level and the floor of the first Storey.
- 17. The minimum distance from the Rear Lot Line to a detached Garage where the vehicle doors face the Lane shall be 1.2 m.
- 18. Rear attached Garages shall not be allowed, except on Corner Sites where the Dwelling faces the flanking public roadway.
- 19. For Single Detached Housing, Duplex Housing and Semi-detached Housing with no Lane access, with a front or side attached Garage, the Garage shall be developed in accordance with the following:
 - a. The Garage shall be constructed to accommodate a maximum of two vehicles;
 - b. Front attached Garages for Semi-detached Housing and Duplex Housing shall be designed so that the Garage is attached to a shared common wall and includes a shared driveway apron;
 - c. Building mass shall be articulated through features such as recessions or off-sets, architectural treatments, and landscaping; and

- d. Each Dwelling shall have an entrance door or entrance feature at the front of the structure and oriented toward the roadway.
- 20. A rear detached Garage shall be fully contained within the rear 12.8 m of the Site.
- 21. For Stacked Row Housing and Row Housing the maximum width of a rear detached Garage shall be 12.0 m. Rear detached Garages for Row Housing on Corner Sites oriented towards the flanking street shall have a maximum width of 14.0 m. Garages shall be separated by a minimum of 1.8 m.
- 22. A principal building shall be separated from a rear detached Garage by a minimum of 3.0 m.

Bylaw 17832

November 28, 2016

- 23. The Development Officer shall have regard for any applicable Statutory Plan and may, where a Statutory Plan specifies, notwithstanding Section 11.3 of this Bylaw, vary the regulations of both this Overlay and the underlying Zone as they affect Height, Density and Floor Area Ratio. In all cases, the variances shall be within the ranges specified in the Statutory Plan. In all such cases, the application shall be a Class B Development Permit and the pre-application consultation provisions of subsection 814.3(24) shall apply.
- 24. When a Development Permit application is made and the Development Officer determines that the proposed development does not comply with the regulations contained in this Overlay:
 - a. the applicant shall contact the affected parties, being each assessed owner of land wholly or partly located within a distance of 60.0 m of the Site of the proposed development and the President of each affected Community League;
 - b. the applicant shall outline, to the affected parties, any requested variances to the Overlay and solicit their comments on the application;
 - c. the applicant shall document any opinions or concerns, expressed by the affected parties, and what modifications were made to address their concerns; and
 - d. the applicant shall submit this documentation to the Development Officer no sooner than twenty-one calendar days be replaced after giving the information to all affected parties.

814.4 Additional Development Regulations for Specific Areas

1. The following regulations shall apply to row housing development abutting 109 Street between the north side of 62 Avenue and the south side of 69 Avenue:

Bylaw 15735 June 20, 2011

a. the minimum Setback abutting 109 Street shall be 3.0 m; and

Bylaw 17973 April 24, 2017

- b. a pedestrian Walkway system shall be provided along the adjacent portion of 109 Street with the following features:
 - i. a sidewalk with an unobstructed walking width of 2.0 m;

- ii. a landscaped boulevard 2.0 m wide separating the sidewalk from 109 Street; and
- iii. boulevard trees at a 6.0 m spacing.

Bylaw 17973 April 24, 2017

The pedestrian Walkway system should maintain continuity with the design that has been constructed for other new developments along 109 Street. Utility relocation which may be required to construct the pedestrian Walkway system shall be at the expense of the developer.

815 Medium Density Residential Overlay

815.1 General Purpose

The purpose of this Overlay is to accommodate the development of medium density housing in established areas of the City that is compatible, in mass and scale, with existing forms of lower and medium density development and that maintains the pedestrian-friendly character and streetscape of these established areas.

Bylaw 15786 July 18, 2011

815.2 Application

This Overlay applies to lands zoned RA8 in the areas shown on the Appendices to this Overlay.

815.3 Development Regulations for Apartment Housing

Bylaw 12808 May 30, 2001 Bylaw 15735 June 20, 2011 July 18, 2011

1. The Front Setback shall be consistent, within 1.0 m, with the Setback of development on adjacent Sites and with the general context of the block face but shall not be less than 5.0m.

Bylaw 15735 June 20, 2011 Bylaw 15786 July 18, 2011 Bylaw 16733 July 6, 2015

2. The maximum Height shall not exceed 14.5 m for flat, mansard and gambrel roofs, or 16.0 m for a roof type with a pitch of 4/12 (18.4 degrees) or greater, in accordance with Section 52. The Floor Area of the fourth Storey shall be Stepback a minimum of 2.0 m from the front wall of the building. In the case of a Corner Lot, this Stepback shall apply to both street facing Façades. Where the development abuts a property where Single Detached Housing is a Permitted Use, the entire fourth Storey shall be Stepback a minimum of 2.0 m adjacent to the property where Single Detached Housing is a Permitted Use.

Bylaw 16733 July 6, 2015

3. Any habitable Basement development shall be counted as a Storey of development. Where the Basement consists of non-habitable development, the

floor of the first Storey shall not be constructed more than 1.2 m above Grade.

- 4. Vehicular access to parking shall be from the abutting Lane. Where there is no Lane, parking access shall be designed to minimize disruption to the yard, sidewalk and existing trees.
- 5. There shall be a regular pattern of front entrances along an abutting public roadway, other than a Lane. This may be achieved through such means as:
 - a. all ground floor Dwellings, with street frontage, shall have an entrance that fronts onto the street; or
 - b. all Dwellings shall have direct access to a front entrance hall. A front entrance hall shall serve only those units on either side of the entrance, with each front entrance serving no more than 12 Dwellings.

Bylaw 15735

- June 20, 2011
 - 6. One Storey features, such as bay windows, front porches, entrance features, etc., shall be allowed to project into a Front Setback or Side Setback abutting a flanking roadway to a maximum of 2.0 m, provided that a minimum Setback of 3.0 m is maintained between the property line and the projection. Separation Space shall be reduced to accommodate these projections.
 - 7. Architectural treatment of all façades of the building shall create a unified building exterior. The building shall include the following design elements to reduce the perceived mass and add architectural interest:
 - a. articulation of the façade;
 - b. creation of architectural pattern;
 - c. the use of recessions and projections, such as porches, bay windows and entrance features; and
 - d. the use of a variety of exterior building cladding materials and colours.

Bylaw 16733 July 6, 2015

- 8. Where the Basement consists of non-habitable development, that portion of the Basement above Grade, which faces onto a public roadway, other than a Lane, shall be concealed through such means as extension of the façade treatment, use of planters and Landscaping.
- 9. Balconies shall not comprise more than 50% of a façade facing a public roadway, other than a Lane. Balconies facing a public roadway, other than a Lane, shall appear to be recessed or partially recessed.

Bylaw 12808 May 30, 2001 Bylaw 15735 June 20, 2011

10. The minimum Side Setback shall be 1.5 m. This Side Setback requirement shall also apply to Apartments or Stacked Row Housing located adjacent to a Site where Single Detached Housing is a Permitted Use. Where the Side Yard abuts an arterial public roadway other than a lane, the minimum Side Setback shall be 4.5 m. Separation Space shall be reduced to accommodate these Side Setback requirements, except where a Principal Living Room Window faces an interior Side Yard.

Bylaw 17832 November 28, 2016

- 11. The Development Officer shall have regard for any applicable Statutory Plans and may, where a Statutory Plan specifies, notwithstanding Section 11.3 of this Bylaw, vary the regulations of both this Overlay and the underlying Zone as they affect Height, Density and Floor Area Ratio. In all cases the variances shall be within the ranges specified in the Statutory Plan. In all such cases, the application shall be a Class B Discretionary Development and the preapplication consultation provisions shall apply.
- 12. Where an application for a Development Permit does not comply with the regulations contained in this Overlay:
 - a. the applicant shall contact the affected parties, being each assessed owner of land wholly or partly located within a distance of 60.0 m of the Site of the proposed development and the President of each affected Community League, at least 21 days prior to submission of a Development Application;
 - b. the applicant shall outline, to the affected parties, any requested variances to the Overlay and solicit their comments on the application;
 - c. the applicant shall document any opinions or concerns, expressed by the affected parties, and what modifications were made to address their concerns; and
 - d. the applicant shall submit this documentation as part of the Development Application.

Bylaw 17831 November 28, 2016

> 13. Wherever the policies or provisions of a Statutory Plan make reference to Section 815, the Medium Density Residential Overlay applying to the (RF6) Medium Density Multiple Family Zone or (RF7) Low Rise Apartment Zone, the Development Officer shall instead refer to the regulations contained within Section 823, the Medium Scale Residential Infill Overlay.

815.4 Except Stacked Row Housing and Apartment Housing

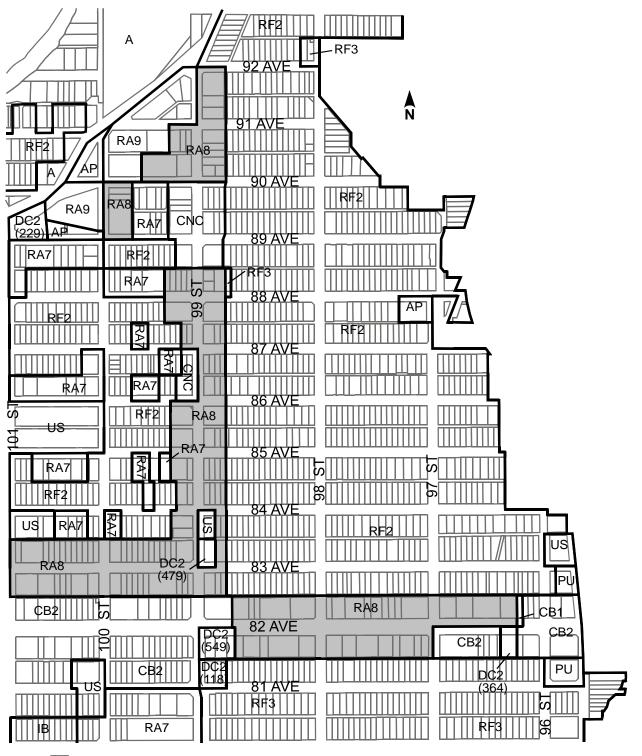
1. Development shall comply with the regulations contained in the Mature Neighbourhood Overlay.

Bylaw 15786 July 18, 2011

815.5 Development Regulations for Stacked Row Housing

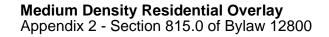
1. Development shall comply with the regulations contained in the Medium Scale Residential Infill Overlay.

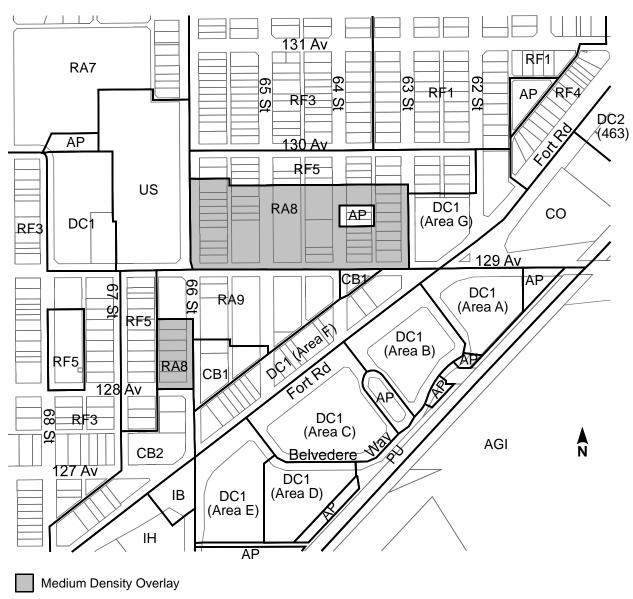
Medium Density Residential Overlay Appendix 1 - Section 815.0 of Bylaw 12800



Medium Density Overlay

Bylaw 15786, July 18, 2011





Bylaw 15786, July 18, 2011

816 High Rise Residential Overlay

816.1 General Purpose

The purpose of this Overlay is to accommodate the development of high density housing in established areas of the City that is compatible, in mass and scale, with existing forms of lower and medium density development and maintains the pedestrian friendly character and streetscape of these established areas.

816.2 Application

This Overlay applies to Sites zoned RA9 in the areas shown on Appendices to this Overlay.

816.3 Development Regulations

Bylaw 15735 June 20, 2011

1. The Front Setback shall be consistent, within 1.0 m, with the Setback of development on adjacent Sites and with the general context of the block face but shall not be less than 5.0 m.

Bylaw 16733 July 6, 2015

- 2. The maximum Height shall not exceed 23.0 m in accordance with Section 52.
- 3. Any habitable Basement development shall be counted as a Storey of development. Where the Basement consists of non-habitable development, the floor of the first Storey shall not be constructed more than 1.2 m above Grade.
- 4. Vehicular access to parking shall be from the abutting Lane. Where there is no Lane, parking access shall be designed to minimize disruption to the yard, sidewalk and existing trees.
- 5. Architectural treatment of all façades of the building shall create a unified building exterior. The building shall include the following design elements that shall reduce the perceived mass and add architectural interest:
 - a. articulation of the façade;
 - b. creation of architectural pattern;
 - c. the use of recessions and projections, such as porches, bay windows and entrance features; and
 - d. the use of a variety of exterior building cladding materials and colours.

- 6. Where the Basement consists of non-habitable development, that portion of the Basement above Grade, which faces onto a public roadway, other than a Lane, shall be concealed through such means as extension of the façade treatment, use of planters and Landscaping.
- 7. Balconies shall not comprise more than 50% of a façade facing a public roadway, other than a Lane. Balconies facing a public roadway, other than a Lane, shall be recessed or the building shall be articulated to provide some privacy to the balcony areas.

Bylaw 15735 June 20, 2011

8. One Storey features, such as bay windows, front porches, entrance features, etc., shall be allowed to project into a Front Setback or Side Setback abutting a flanking roadway, other than a Lane, to a maximum of 2.0 m, provided that a minimum Setback of 3.0 m is maintained between the property line and the projection. Separation Space requirements shall be reduced to accommodate these projections.

Bylaw 15735

June 20, 2011

9. A minimum Side Setback of 2.0 m shall be required. Where the Side Yard abuts a flanking public roadway, other than a Lane, a minimum Side Setback of 3.0 m shall be required. Where the Side Yard abuts an arterial roadway, a minimum Side Setback of 4.5 m shall be required. Separation Space shall be reduced to accommodate these Side Setback requirements, except where a Principal Living Room Window faces an interior Side Yard.

Bylaw 17832

November 28, 2016

- 10. The Development Officer shall have regard for any applicable Statutory Plan and may, where a Statutory Plan specifies, notwithstanding Section 11.3 of this Bylaw, vary the regulations of both this Overlay and the underlying Zone as they affect Height, Density and Floor Area Ratio. In all cases, the variances shall be within the ranges specified in the Statutory Plan. In all such cases, the application shall be a Class B Discretionary Development and the preapplication consultation provisions shall apply.
- 11. Where an application for a Development Permit does not comply with the regulations contained in this Overlay:
 - a. the applicant shall contact the affected parties, being each assessed owner of land wholly or partly located within a distance of 60.0 m of the Site of the proposed development and the President of each affected Community League, at least 21 days prior to submission of a Development Application;
 - b. the applicant shall outline, to the affected parties, any requested variances to the Overlay and solicit their comments on the application;
 - c. the applicant shall document any opinions or concerns, expressed by the affected parties, and what modifications were made to address their concerns; and
 - d. the applicant shall submit this documentation as part of the Development Application.

Bylaw 17831 November 28, 2016

Bylaw 16224 September 10, 2012

818 Secondhand Stores and Pawn Stores Overlay

818.1 General Purpose

The purpose of this Overlay is to supplement the regulations of Commercial Zones regarding Secondhand Stores and Pawn Stores in order to require parties interested in developing such Uses to consult with surrounding property owners, prior to applying for a Development Permit.

818.2 Application

- 1. This Overlay applies additional regulations to Secondhand Stores and Pawn Stores when contained in the underlying Commercial Zones of those lands identified in the Appendices to this Overlay.
- 2. Notwithstanding that a Secondhand Store or Pawn Stores does not conform to this Overlay, where a Development Permit was issued for the development prior to the adoption of this Overlay, such development shall be deemed to conform to the regulations contained within this Overlay.

818.3 Development Regulations

When there is a Development Application for Secondhand Stores and Pawn Stores:

- 1. the applicant shall contact the affected parties, being each assessed owner of land wholly or partly located within a distance of 60.0 m of the Site of the proposed development and the President of each affected Community League and the President of each Business Revitalization Zone Association operating within the distance described above, at least 21 days prior to submission of a Development Application;
- 2. the applicant shall outline, to the affected parties, the details of the application and solicit their comments on the application;
- the applicant shall document any opinions or concerns, expressed by the affected parties, and what modifications were made to address their concerns; and
- 4. the applicant shall submit this documentation as part of the Development Application.

819 Pedestrian Commercial Shopping Street Overlay

819.1 General Purpose

The purpose of this Overlay is to maintain the pedestrian-oriented character of commercial areas, comprised of shopping streets in close proximity to residential areas of the City.

819.2 Application

This Overlay applies to all Commercial Zones on those lands shown in the Appendices to this Overlay.

819.3 Development Regulations

- Where the underlying Zone allows Specialty Food Services, Restaurants, Bars and Neighbourhood Pubs, or Nightclubs as a Permitted or Discretionary Use, these Uses shall not exceed an occupant load of 200 nor 240 m² of Public Space. Notwithstanding subsections 11.3 and 11.4, and that larger facilities may be listed as Discretionary Uses, variances shall not be granted to this regulation unless otherwise specified by a Statutory Plan applicable to the Site
- 2. The maximum Frontage for Sites abutting a commercial shopping street shall be 10.06 m or consistent with the Frontage of other Sites abutting the shopping street and, where the Frontage for Sites abutting the commercial shopping street exceeds 10.06 m or the consistent development pattern for the

street, the front façade of the building shall be designed to break the appearance into 10.06 m sections or modules consistently sized with other buildings on the shopping street.

3. Buildings shall be built to the front and side property lines. The Development Officer may allow building Setbacks up to 2.5 m to accommodate street related activities, such as sidewalk cafes, architectural features and Landscaping that contribute to the pedestrian-oriented shopping character of the area.

Bylaw 16733 July 6, 2015

- 4. The maximum Height for Hotel and Apartment Hotel developments shall not exceed 23.0 m in accordance with Section 52 for buildings fronting onto an arterial roadway, and shall not exceed 15.0 m nor four Storeys for buildings fronting onto a collector or local roadway.
- 5. At Grade Frontage shall be developed for Commercial Uses and, where a Hotel is to be developed, a maximum 30% of the first Storey Frontage shall be used for lobbies, with the remaining floor space used for Commercial Uses.
- 6. The minimum Setback of the principal front wall of a residential development, above the second Storey, for buildings on all Sites not fronting onto an arterial roadway, shall be 4.5 m.
- 7. Vehicular access to properties from a public roadway shall be restricted to the abutting Lanes to preclude breaks in the street façade and strengthen the pedestrian-oriented character of the area. Where there is no abutting Lane, vehicular access shall be provided from a flanking public roadway.
- 8. The minimum number of off-street parking spaces required shall be in accordance with the provisions of Section 54, Schedule 1 of this Bylaw, except that:

Bylaw 16591 September 16, 2013 Bylaw 16733 July 6, 2015

a. for Professional, Financial and Office Support Services at Grade, parking shall be provided on the basis of 1 parking space per 90.9 m² of Floor Area and no parking spaces shall be required for this Use on upper floors;

Bylaw 17600 April 4, 2016

b. for Specialty Food Services, Restaurants, Bars and Neighbourhood Pubs, and Nightclubs, parking shall be provided on the basis of one parking space per 4.8 m² of Public Space, except for when the proposed development is on a Lot within the boundaries described in Section 54.2 Appendix II - Boundaries for Reduced Parking Requirement, the parking requirements in Section 54.2 Schedule 1(A) shall apply;

Bylaw 16945

September 22, 2014

- c. for all other Commercial Use Classes, parking shall be provided on the basis of 1 parking spaces per 90.9 m² of Floor Area; and
- d. Accessory vehicular parking shall be located at the rear of the building.
- 9. Whenever Non-accessory Parking is a Discretionary Use, it shall not be approved on a Site fronting or flanking onto an arterial roadway.

- 10. All new development and major renovations shall create a pedestrian-friendly environment on the shopping street, which may include such things as entrance features, outdoor sitting areas, canopies, landscaping and other features that lend visual interest and a human scale to development along the street.
- 11. Architectural treatment of new developments and substantial renovations shall ensure that each Storey has windows on the front façade of the building, and that the placement and type of windows shall allow viewing into the building to promote a positive pedestrian-oriented shopping street.
- 12. On Corner Lots the façade treatment shall wrap around the side of the building to provide a consistent profile facing both public roadways.
- 13. Signage shall be provided in accordance with Schedule 59E of this Bylaw, with the intent to compliment the pedestrian-oriented commercial environment, except that:
 - a. the maximum Height of a Freestanding Sign shall be 6.0 m;
 - b. a Projecting Sign may be used to identify businesses that are located entirely at or above the second Storey level; and
 - c. the top of a Projecting Sign on a building two Storeys or higher shall not extend more than 75 cm above the floor of the second or third Storey, nor higher than the windowsill level of the second or third Storey.
- 14. A Comprehensive Sign Design Plan and Schedule, consistent with the overall intent of subsection 59.3 of the Zoning Bylaw, shall be prepared for the development and submitted, with the Development Application, to be approved by the Development Officer.
- 15. Where an application for a Development Permit does not comply with the regulations contained in this Overlay:

Bylaw 13228 December 5, 2002

- a. the applicant shall contact the affected parties, being each assessed owner of land wholly or partly located within a distance of 60.0 m of the Site of the proposed development and the President of each affected Community League and the President of each Business Revitalization Zone Association operating within the distance described above, at least 21 days prior to submission of a Development Application;
- b. the applicant shall outline to the affected parties, any requested variances to the Overlay and solicit their comments on the application;
- c. the applicant shall document any opinions or concerns, expressed by the affected parties, and what modifications were made to address their concerns; and
- d. the applicant shall submit this documentation as part of the Development Application.

Bylaw 15389 July 19, 2010

819.4 Additional Development Regulations for Specific Areas

1. The following regulations shall apply to development within Commercial Zones abutting 109 Street between the north side of 61 Avenue and the south side of

88 Avenue:

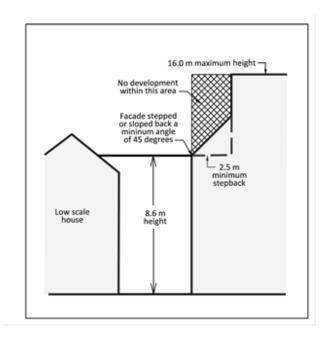
Bylaw 16733 July 6, 2015

a. notwithstanding subsections 330.4(2), 330.4(9), 330.5(1)(d) and 819.3(4), where the underlying zone is CB1 the maximum Height shall not exceed 14.5 m for flat, mansard and gambrel roofs, or 16.0 m for a roof type with a pitch of 4/12 (18.4 degrees) or greater, in accordance with Section 52, the maximum Floor Area Ratio shall be 3.5 and the maximum Floor Area Ratio of Apartment Housing shall be 2.0;

Bylaw 17062 July 6, 2015

> b. on all Sites abutting a property zoned to allow Single Detached Housing as a Permitted Use or the RF5 Row Housing Zone, at a maximum Height of 8.6 m or 2 1/2 storeys the directly adjacent façade shall be stepped or sloped back at a minimum angle of 45 degrees from the vertical plane for a minimum horizontal distance of 2.5 m to optimize access to sunlight, increase privacy and otherwise provide for an appropriate transition to the abutting property, as shown in the following illustration;

Bylaw 16733 July 6, 2015



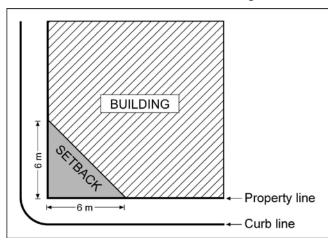
c. there shall be a Setback of 1.0 m from 109 Street with the construction of all new developments unless a comprehensive streetscaping plan has been completed that determines such a Setback is not required. The Development Officer may allow an additional building setback up to 2.5 m to accommodate street related activities, such as sidewalk cafes, architectural features and Landscaping that contribute to the pedestrianoriented shopping character of the area;

Bylaw 15735 June 20, 2011

d. notwithstanding subsection 819.3(3), a minimum Setback of 6.0 m shall be

required where the Rear or Side Lot Line of a Site abuts the lot line of a Site in a Residential Zone;

e. there shall be a triangular Setback 6.0 m in length abutting along the property lines that meet at each corner of the intersection of 109 Street and 82 Avenue, as shown in the following illustration;



Bylaw 16312 January 21, 2013 f.

Bylaw 16032 March 12, 2012 Bylaw 17973 April 24, 2017

- setback areas shall be Hardsurfaced and visually incorporated into the sidewalk;
- g. pedestrian Walkway system and/or a road (including a Lane) serving or giving access to the development shall be provided to the satisfaction of the Development Officer and Transportation Services;
- h. the number, location and design of bicycle parking spaces shall be to the satisfaction of the Development Officer and Transportation Services and may exceed the requirements of Section 54.3 of this Bylaw; and
- i. all building façades shall use high quality, durable, compatible and harmonious exterior finishing materials.

820 Whyte Avenue Commercial Overlay

820.1 General Purpose

The purpose of this Overlay is to prohibit new Bars and Neighbourhood Pubs, and Nightclubs; and to prohibit the expansion of existing Bars and Neighbourhood Pubs, and Nightclubs in the Whyte Avenue Commercial Area.

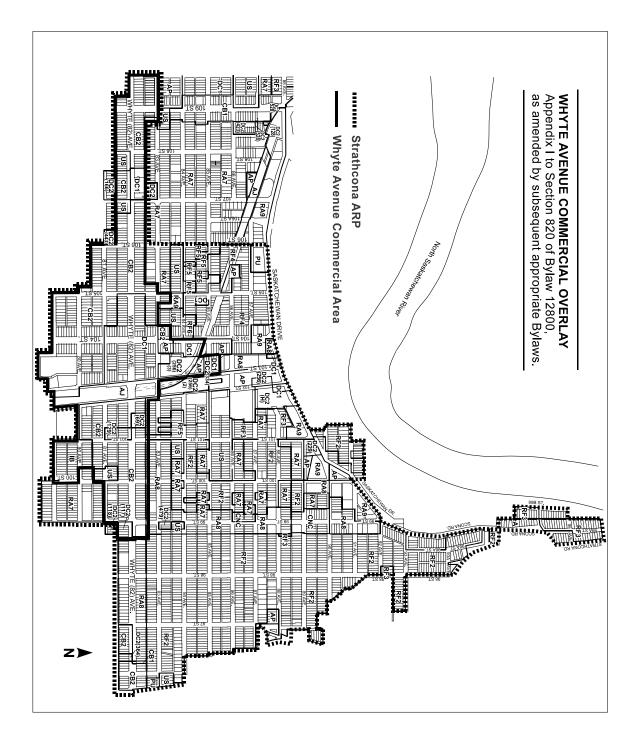
820.2 Application

Notwithstanding any provisions of the Zoning Bylaw respecting the area of application of Overlays, this Overlay applies to all Zones, Direct Development Control Provisions and Site Specific Development Control Provisions on those lands shown in Appendix I to this Overlay.

820.3 Development Regulations

Bylaw 17831 November 28, 2016

- Notwithstanding the Uses listed in the underlying Zones, Direct Development Control Provisions or Site Specific Development Control Provisions, and notwithstanding any provisions of the Zoning Bylaw respecting the alteration of Uses through Overlays, Bars and Neighbourhood Pubs, and Nightclubs are only Permitted or Discretionary Uses in the Zone, Direct Development Control Provisions or Site Specific Development Control Provisions if that Use was being lawfully carried on as of December 1, 2003.
- 2. Existing Bars and Neighbourhood Pubs, and Nightclubs in the area of application of this Overlay shall not be allowed to expand beyond the occupancy load and Public Space specified by their respective approvals.
- 3. A Bar and Neighbourhood Pub or Nightclub that was a conforming Use as of December 1, 2003 shall remain a conforming Use and a Bar and Neighbourhood Pub or Nightclub that was a non-conforming Use as of December 1, 2003 shall remain a non-conforming Use unless it is brought into conformity with the requirements of the Zoning Bylaw.



Bylaw 14731 September 10, 2007

821 Alberta Avenue Pedestrian Commercial Shopping Street Overlay

821.1 General Purpose

Bylaw 17831 November 28, 2016

The purpose of this Overlay is to facilitate development of a pedestrian-oriented character to commercial and mixed Use developments along 118 Avenue, between 76 and 105 Streets, in close proximity to residential areas, in accordance with the Avenue Initiative Revitalization Strategy and Plans in effect for this area of the City.

821.2 Application

Notwithstanding any provisions of the Zoning Bylaw respecting the area of application of Overlays, this Overlay applies to all properties fronting onto 118 Avenue between 76 Street and 105 Street, as shown on Appendix I to this Overlay.

821.3 Development Regulations

- Where the underlying Zone allows Specialty Food Services, Restaurants, Bars and Neighbourhood Pubs, or Nightclubs as a Permitted or Discretionary Use, these Uses shall not exceed an occupant load of 200 nor 240 m² of Public Space. Notwithstanding subsections 11.3 and 11.4, and that larger facilities may be listed as Discretionary Uses, variances shall not be granted to this regulation unless otherwise specified by a Statutory Plan applicable to the Site.
- 2. The maximum Frontage for Sites abutting a commercial shopping street shall be 10.06 m or consistent with the Frontage of other Sites abutting the shopping street and, where the Frontage for Sites abutting the commercial shopping street exceeds 10.06 m or the consistent development pattern for the street, the front façade of the building shall be designed to break the appearance into 10.06 m sections or modules consistently sized with other buildings on the shopping street.

Bylaw 15735 June 20, 2011 Bylaw 16312 January 21, 2013

3. A Setback of one metre shall be required for all development along 118 Avenue. The one metre is to be Hardsurfaced and visually incorporated into the sidewalk. Buildings shall be built to the one (1) metre Setback and Side Lot Lines. The Development Officer may allow a further building Setback up to 2.5 m to accommodate street related activities, such as sidewalk cafes, architectural features and Landscaping that contribute to the pedestrianoriented shopping character of the area.

Bylaw 16733 July 6, 2015

4. The maximum Height for Hotel and Apartment Hotel developments shall not exceed 23.0 m in accordance with Section 52 for buildings fronting onto an arterial roadway, and shall not exceed 15.0 m for buildings fronting onto a collector or local roadway.

Bylaw 16224 September 10, 2012

- 5. The minimum Setback of the principal front wall of a residential development, above the second Storey, for buildings on all Sites not fronting onto an arterial roadway, shall be 4.5 m.
- 6. Vehicular access to properties from a public roadway shall be restricted to the abutting Lanes to preclude breaks in the street façade and strengthen the pedestrian-oriented character of the area. Where there is no abutting Lane, vehicular access shall be provided from a flanking public roadway.
- 7. The minimum number of off-street parking spaces required shall be in accordance with the provisions of Section 54, Schedule 1 of this Bylaw, except that:

Bylaw 16591 September 16, 2013 Bylaw 16733 July 6, 2015

- a. for Professional, Financial and Office Support Services at Grade, parking shall be provided on the basis of 1 parking space per 90.9 m² of Floor Area and no parking spaces shall be required for this Use on upper floors;
- b. for Specialty Food Services, Restaurants, Bars and Neighbourhood Pubs, and Nightclubs, parking shall be provided on the basis of one parking space per 4.8 m² of Public Space;

Bylaw 17422 November 16, 2015 Effective Date: December 1, 2015 Bylaw 17831 November 28, 2016

- c. for all other Commercial Uses, parking shall be provided on the basis of 1 parking space per 90.9 m² of Floor Area; and
- d. Accessory vehicular parking shall be located at the rear of the building.
- 8. Whenever Non-accessory Parking is a Discretionary Use, it shall not be approved on a Site fronting or flanking onto an arterial roadway.
- 9. Bicycle Parking spaces shall be provided in accordance with Section 54 of the Edmonton Zoning Bylaw.
- 10. All new development and major renovations shall create a pedestrian-friendly environment on the shopping street, which may include such things as entrance features, outdoor sitting areas, canopies, landscaping and other features that lend visual interest and a human scale to development along the street.
- 11. Architectural treatment of new developments and substantial renovations shall ensure that each Storey has windows on the front façade of the building, and that the placement and type of windows shall allow viewing into the building to promote a positive pedestrian-oriented shopping street.
- 12. On Corner Lots the façade treatment shall wrap around the side of the building to provide a consistent profile facing both public roadways.
- 13. Minimum Private Outdoor Amenity Area of 7.5m² Dwelling for all residential units above the ground floor.
- 14. Apartment Housing at or above the ground floor shall have access at Grade that is separate from the Commercial premises.

- 15. Buildings shall address all adjacent public roadways, other than Lanes, with individual entrances that are clearly visible to lend a sense of occupancy to the street. Buildings on corner sites shall address both the street and avenue.
- 16. The use of stucco on any development shall be limited to a maximum of 25 percent of the exterior surface area.
- 17. Development on a Site shall incorporate functional and decorative lighting to enhance the appearance of the building during the winter months.
- 18. Main building entrances for any Use shall be designed for universal accessibility. Level changes from the sidewalk to entrances of buildings shall be minimized. Sidewalk furniture and other elements shall be located out of the travel path to ensure they are not obstacles to building access.
- 19. Where feasible, development should provide gardens or patios on the rooftops.
- 20. Where feasible, Dwellings should be sited and oriented to minimize the impact on other Dwellings considering such things as daylight, sunlight, ventilation, quiet, visual privacy and views.
- 21. Landscaping of sites should consider the use of plant materials that provide colour throughout the year to enhance appearance during the winter months.
- 22. Parking, loading and passenger drop-off areas should be easily accessible and designed to minimize the pedestrian-vehicle conflicts.
- 23. Signage shall be provided in accordance with Schedule 59E of this Bylaw, with the intent to compliment the pedestrian-oriented commercial environment, except that:
 - a. the maximum Height of a Freestanding Sign shall be 6.0 m ;
 - b. a Projecting Sign may be used to identify businesses that are located entirely at or above the second Storey level; and
 - c. the top of a Projecting Sign on a building two Storeys or higher shall not extend more than 75 cm above the floor of the second or third Storey, nor higher than the windowsill level of the second or third Storey.
- A Comprehensive Sign Design Plan and Schedule, consistent with the overall intent of subsection 59.3 of the Zoning Bylaw, shall be prepared for the development and submitted, with the Development Application, to be approved by the Development Officer.
 Where an application for a Development Permit does not comply with the regulations contained in this Overlay:
 - a. the applicant shall contact the affected parties, being each assessed owner of land wholly or partly located within a distance of 60.0 m of the Site of the proposed development and the President of each affected Community League and the President of each Business Revitalization Zone Association operating within the distance described above, at least 21 days prior to submission of a Development Application;
 - b. the applicant shall outline to the affected parties, any requested variances to the Overlay and solicit their comments on the application;
 - c. the applicant shall document any opinions or concerns, expressed by the affected parties, and what modifications were made to address their concerns; and

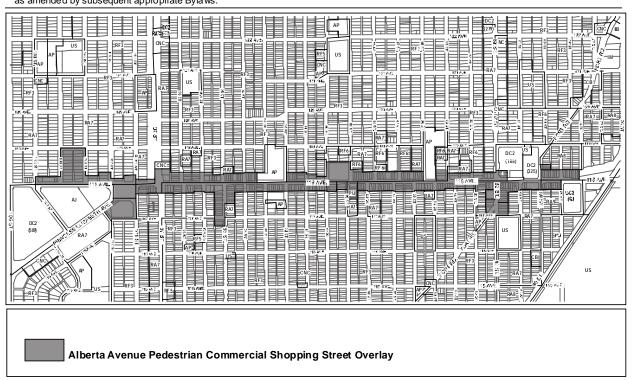
d. the applicant shall submit this documentation as part of the Development Application.

APPENDIX I

Bylaw 16951 October 6, 2014

Alberta Avenue Pedestrian Commercial Shopping Street Overlay

Appendix I - Section 821 of Bylaw 12800, as amended by subsequent appropriate Bylaws.



Bylaw 14750 December 12, 2007 Bylaw 15036 February 2, 2009

822. Edmonton-Strathcona County Joint Planning Study Area Secondary, Garage and Garden Suites Overlay

822.1 General Purpose

Bylaw 17831 November 28, 2016

The purpose of this Overlay is to limit the expansion of Secondary Suites and to limit the creation of any Garage and Garden Suites within a portion of the Edmonton-Strathcona County Joint Planning Study Area to the Use opportunity that existed prior to the adoption of Bylaw 14750, in order to limit residential intensification in proximity to Industrial Uses until such time as more definitive criteria may be established to prescribe residential development within the Study Area, at which time this Overlay may be subject to amendment.

822.2 Application

Nothwithstanding any provisions of the Zoning Bylaw respecting the area of application of Overlays, this Overlay applies to all Zones on those lands shown in Appendix 1 to this Overlay.

822.3 Development Regulations

Bylaw 14757 March 10, 2008

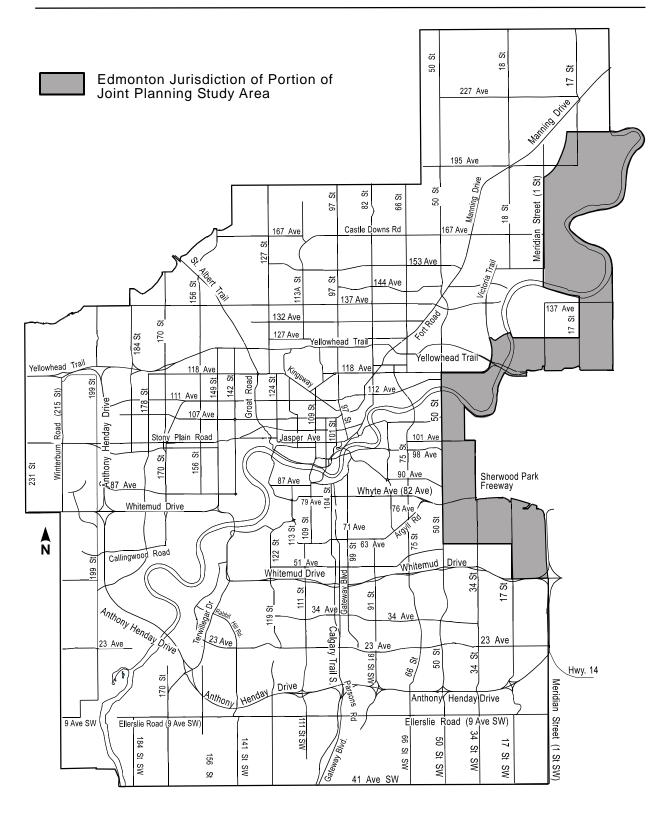
- 1. Notwithstanding Secondary Suites being listed as Permitted or Discretionary Uses within the following zones, Secondary Suites shall be allowed within the portion of the proposed Edmonton-Strathcona County Joint Planning Area contained within the City of Edmonton, representing a buffer area 1.5 km wide, as shown in Appendix 1, only in accordance with the following:
 - a. Secondary Suites shall be Discretionary Uses within the RF1, RF2 and RSL Zones where the Side Lot Line abuts a lot in an Industrial, Commercial, Row Housing, or Apartment Zone, or is not separated from it by a public roadway more than 10.0 m wide.
 - b. Secondary Suites shall be a Permitted Use within the RF3 Zone where the Side Lot Line abuts a lot in an Industrial, Commercial, Row Housing, or Apartment Zone, or is not separated from it by a public roadway more than 10.0 m wide. In all other cases, Secondary Suites shall be a Discretionary Use in the RF3 Zone.
 - c. Secondary Suites shall be a Discretionary Use within the RF4 Zone.
 - d. Secondary Suites shall not be allowed within the RPL and RR Zones.
 - e. Notwithstanding 86(1), the minimum Site size for a Secondary Suite in any Zone shall be 100 m2 in addition to the minimum required Site size for the principal Dwelling.

Bylaw 15036 February 2, 2009

> 2. Notwithstanding Garage Suites and Garden Suites being listed as Permitted or Discretionary Uses within any Zone, Garage and Garden Suites shall be prohibited within the portion of the proposed Edmonton-Strathcona County

Joint Planning Area contained within the City of Edmonton, representing a buffer area 1.5 km wide, as shown in Appendix 1.

Edmonton - Strathcona County Joint Planning Study Area Secondary Garage and Garden Suites Overlay Appendix I to Section 822 of Bylaw 12800



Bylaw 15389 July 19, 2010 Bylaw 15786 July 18, 2011

823 Medium Scale Residential Infill Overlay

823.1.General Purpose

The purpose of this Overlay is to accommodate the development of medium-scale infill housing in Edmonton's mature residential neighbourhoods in a manner that ensures compatibility with adjacent properties while maintaining or enhancing a pedestrian-friendly streetscape.

823.2 Application

The Overlay applies to lands zoned RF6 and RA7 in the areas shown on the Appendices to this Overlay. Wherever the policies or provisions of a Statutory Plan make reference to the Medium Density Residential Overlay applying to the RF6 or RA7 zones, the regulations contained within this Overlay shall apply.

823.3 Development Regulations

Bylaw 16733 July 6, 2015

1. Building form

b.

a. Principal buildings shall front onto a public roadway, other than a Lane.

Bylaw 16126 June 18, 2012

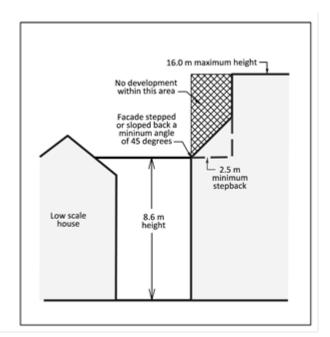
Notwithstanding the definition of Front Lot Line within this Bylaw, the Front Lot Line of a consolidated parcel shall be deemed to be the historic Front Lot Lines of the consolidated Lots.

- c. The minimum Front Setback shall be consistent with the Setback of development on adjacent Sites and with the general context of the block face but shall not be less than 3.0 m. The principal building shall be located at or within 1.0 m of the average Setback along the block face. Where the Front Yard abuts an arterial road, the minimum Setback shall be 6.0 m. Where adjacent commercial buildings abut the property line to form a pedestrian-oriented shopping street, the minimum Setback shall be 3.0 m. Separation Space as outlined in Section 48 of this Bylaw shall be reduced to accommodate these Setback requirements. Privacy Zone as outlined in Section 48 of this Bylaw shall be reduced to accommodate these requirements where the sill of a Principal Living Room Window or a Habitable Room Window is at least 1.5 m above Grade.
- d. The minimum Side Setback shall be 3.0 m. except as provided in subsection 823.3(1)(e). Where the Side Yard abuts an arterial road, the minimum Side Setback shall be 4.5 m. Separation Space and Privacy Zone as outlined in Section 48 of this Bylaw shall be reduced to accommodate these Side Setback requirements, except where a Principal Living Room Window faces an interior Side Yard.

Bylaw 17062 July 6, 2015 Bylaw 16733 July 6, 2015

e.

- Where any building exceeds 8.6 m in Height, on all Sites abutting a property zoned to allow Single Detached Housing as a Permitted Use or the RF5 Row Housing Zone, the following regulations shall apply along the shared property line:
 - i. a minimum Setback of 7.5 m shall be required;
 - ii. the Development Officer may reduce this Setback to no less than 3.0 m where the proposed façade is a flanking or end wall and where an acceptable landscaped buffer is provided;
 - iii. there shall be no variance to the 7.5 m Setback where the Site abuts the south property line of a neighbouring Site; and
 - iv. at a maximum Height of 8.6 m the directly adjacent façade shall be stepped or sloped back at a minimum angle of 45 degrees from the vertical plane for a minimum horizontal distance of 2.5 m to optimize access to sunlight, increase privacy and otherwise provide for an appropriate transition to the abutting property, as shown in the following illustration.



Bylaw 16733 July 6, 2015

- The maximum Height shall not exceed 14.5 m for flat, mansard and gambrel roofs, or 16.0 m for a roof type with a pitch of 4/12 (18.4 degrees) or greater, in accordance with Section 52.
- g. The total length of any building shall not exceed 48.0m.

f.

Bylaw 17062 July 6, 2015 Bylaw 16733 July 6, 2015

- 2. Building Design
 - a. All ground Storey Apartment Dwellings adjacent to a public roadway other than a Lane shall have a private exterior entrance that fronts onto the roadway. Sliding patio doors shall not serve as this entrance.
 - b. The principal entrance of each Stacked Row Housing Dwelling shall front onto a public roadway other than a Lane. Sliding patio doors shall not serve as this entrance.
 - c. Architectural treatment of all facades of the building shall create a unified building exterior. The building shall incorporate design elements to reduce the perceived mass and add architectural interest, including but not limited to:
 - i. clear articulation of the façade, using a defined pattern of projections and recessions;
 - ii. the use of a variety of exterior building cladding materials and colours; and
 - iii. a prominent front entrance for Apartment Housing.
 - d. Building components such as windows, doors, trim, columns, balconies, stairs, and roofline features should be in proportion to one another and to the overall mass of the building.
 - e. Individual Stacked Row Housing Dwellings shall be defined through the use of a combination of architectural features such as, but not limited to, individual rooflines or roofline features, projection or recession of the façade, individual porches or entrance features, and building materials.
 - f. To maximize integration with the surrounding neighbourhood, development should:
 - i. be sympathetic to fundamental design elements, proportions, and building materials found within the neighbourhood; and
 - ii. be constructed with durable, quality materials.
 - g. Elements of the development and of individual dwellings such as windows, doors, balconies, Amenity Areas and Private Outdoor Amenity Areas should be sited, oriented and designed to minimize their impact on adjacent dwellings, considering such things as daylight, sunlight, ventilation, quiet, visual privacy, shadowing, views, and noise.
 - h. Except as provided in Section 823.3(3)(a), features that span either the first Storey or the first and second Storeys, such as bay windows, porches and entrance features, shall be allowed to project into a Front Yard or Side Yard abutting a flanking roadway to a maximum of 2.0 m, provided that a minimum Setback of 3.0 m is maintained between the property line and the projection. Separation Space shall be reduced to accommodate these projections.

- ί.
- Where the Basement consists of Non-Habitable Rooms, the portion of the Basement located above Grade shall be concealed through means

such as but not limited to extending the facade treatment or creative Landscaping including planters.

- j. The length of balconies shall not comprise more than 50% of any building facade. Balconies shall be designed as integral components of buildings and shall be recessed or partially recessed.
- 3. Amenity Area
 - A minimum Private Outdoor Amenity Area of 7.5 m² shall be provided for each Apartment Housing Dwelling except that for ground Storey Dwellings a minimum of 15.0 m² of Private Outdoor Amenity Area shall be provided.
 - b. Notwithstanding Section 47 of this Bylaw, the Private Outdoor Amenity Area for Apartment Housing Dwellings shall have a minimum width and length of 2.0 m and may be located within a Front Setback provided that a minimum Setback of 1.0 m is maintained between the property line and the Private Outdoor Amenity Area.
 - c. Development containing ten (10) to nineteen (19) Apartment Housing Dwellings shall provide a minimum of 2.5 m² of common Amenity Area per Dwelling in addition to the 7.5 m of Private Outdoor Amenity Area required under Section 823.3(3)(a). Common Amenity Area shall be designed to facilitate active or passive recreational activities and shall:
 - i. be located outdoors at ground level,
 - ii. be aggregated into areas of not less than 25.0 m²,
 - iii. have a minimum width and length of 4.0 m,
 - iv. have access to sunlight,
 - v. include seating and artificial lighting, and
 - vi. be directly accessible from the building.

Bylaw 16733 July 6, 2015

d.

- Development containing twenty (20) Apartment Housing Dwellings or more shall provide a minimum of 2.5 m² of common Amenity Area per Dwelling in addition to the Private Outdoor Amenity Area required in Section 823.3(3)(a). A minimum of 50 m² of common Amenity Area shall be provided outdoors at Grade. Any remaining area required may be provided indoors or outdoors or a combination thereof, but shall be aggregated into areas of at least 25.0 m².
 - i. Where provided outdoors, the common Amenity Area shall be designed to facilitate active or passive recreational activities and shall:
 - 1. have a minimum width and length of 5.0 m,
 - 2. be within clear view of several residential units when provided at ground level,
 - 3. be designed to minimize overlook into abutting Sites when provided on a rooftop or building terrace,

- 4. have access to sunlight,
- 5. include seating and artificial lighting, and
- 6. be directly accessible from the building.
- ii. Where provided outdoors, the common Amenity Area should:
 - 1. be located between buildings to break up the massing of development along the block face when a development contains two or more buildings.
- Where provided indoors, common Amenity Area shall: iii.
 - 1. be separate from a building's common utility areas (e.g. lobbies, corridors, and vestibules),
 - 2. include furniture and fixtures that accommodate small social gatherings and/or active recreational pursuits (e.g. tables and chairs, kitchen facilities, exercise or play equipment), and
 - 3. provide access to other public areas within the building and to any outdoor communal recreation space.
- Notwithstanding any other regulation of this Bylaw, the common e. Amenity Area or Private Outdoor Amenity Area may be located within any Yard. A minimum Setback of 1.0 m is required between an Amenity Area or Private Outdoor Amenity Area and any property line that abuts a public street.

4. Landscaping

a. In addition to the requirements of Section 55 of this Bylaw, the required Landscape Plan shall demonstrate:

Bylaw 17727 August 22, 2016		
	i.	the use of vertical landscaping features (e.g. hedges, decorative Fences, low walls, shrubs or other plant material) between surface parking areas and ground Storey Apartment Dwellings or ground Storey Stacked Row Housing Dwellings that look onto these areas,
Bylaw 17727 August 22, 2016		
	ii.	entry transitions including features such as steps, decorative Fences, gates, hedges, low walls, and planting beds between the public roadway and Dwellings that front or flank onto the public roadway, and
Bylaw 16733 July 6, 2015 Bylaw 17727 August 22, 2016		
-	iii.	clear delineation of all Private Outdoor Amenity Areas and common Amenity Areas at Grade with vertical landscaping features (e.g. hedges, decorative Fences, gates, low walls).

b. Soil above underground parking facilities shall be of sufficient depth to accommodate required landscaping, including trees, shrubs, flower beds, grass, and ground cover.

Last Revised –May 2017

5. Access and Parking

Bylaw 16032 March 12, 2012 Bylaw 17973 April 24, 2017

- a. Upgrading of public pedestrian Walkway systems, roads, or lanes adjacent to the Site may be required to the satisfaction of the Development Officer and Transportation Services. Such upgrading shall be incorporated into the Landscape Plan where the public pedestrian Walkway system includes a sidewalk and a landscaped boulevard.
- b. Vehicular access to parking shall be from the abutting Lane. Where there is no Lane, parking access shall be designed to minimize disruption to the Yard, sidewalk, existing trees, and existing streetscape and where possible, should be provided from the street which has the lowest vehicle volume.
- c. Where the frontage of a Site exceeds 46.0 m, surface parking areas (including stalls and drive aisles) shall not cover more than 15% of the Site.
- d. Any surface parking shall be located at the rear of the building.
- 6. Variance

Bylaw 17832 November 28, 2016

- a. The Development Officer shall have regard for any applicable Statutory Plans and may, where a Statutory Plan specifies, and notwithstanding Section 11.3 of this Bylaw, vary the regulations of both this Overlay and the underlying Zone as they affect Height, Density and Floor Area Ratio. In all cases the variances shall be within the ranges specified in the Statutory Plan. In all such cases, the application shall be a Class B Discretionary Development and shall comply with subsection 6(b) of this Overlay.
- b. Where an application for a Development Permit does not comply with the regulations contained in this Overlay:
 - i. the applicant shall contact the affected parties, being each assessed owner of land wholly or partly located within a distance of 60.0 m of the Site of the proposed development and the President of each affected Community League, at least 21 days prior to submission of a Development Application;
 - ii. the applicant shall outline, to the affected parties, any requested variances to the Overlay and solicit their comments on the application;
 - iii. the applicant shall document any opinions or concerns expressed by the affected parties, and what modifications were made to address their concerns; and
 - iv. the applicant shall submit this documentation as part of the Development Application.

- 7. Amenity Area
 - A minimum Private Outdoor Amenity Area of 7.5 m² shall be provided for each Apartment Housing Dwelling except that for ground Storey Dwellings a minimum of 15.0 m² of Private Outdoor Amenity Area shall be provided.
 - b. Notwithstanding Section 47 of this Bylaw, the Private Outdoor Amenity Area for Apartment Housing Dwellings shall have a minimum width and length of 2.0 m and may be located within a Front Setback provided that a minimum Setback of 1.0 m is maintained between the property line and the Private Outdoor Amenity Area.
 - c. Development containing ten (10) to nineteen (19) Apartment Housing Dwellings shall provide a minimum of 2.5 m² of common Amenity Area per Dwelling in addition to the 7.5 m of Private Outdoor Amenity Area required under Section 823.3(3)(a). Common Amenity Area shall be designed to facilitate active or passive recreational activities and shall:
 - i. be located outdoors at ground level,
 - ii. be aggregated into areas of not less than 25.0 m²,
 - iii. have a minimum width and length of 4.0 m,
 - iv. have access to sunlight,
 - v. include seating and artificial lighting, and
 - vi. be directly accessible from the building.

Bylaw 16733 July 6, 2015

d.

- Development containing twenty (20) Apartment Housing Dwellings or more shall provide a minimum of 2.5 m² of common Amenity Area per Dwelling in addition to the Private Outdoor Amenity Area required in Section 823.3(3)(a). A minimum of 50 m² of common Amenity Area shall be provided outdoors at Grade. Any remaining area required may be provided indoors or outdoors or a combination thereof, but shall be aggregated into areas of at least 25.0 m².
 - i. Where provided outdoors, the common Amenity Area shall be designed to facilitate active or passive recreational activities and shall:
 - 1. have a minimum width and length of 5.0 m,
 - 2. be within clear view of several residential units when provided at ground level,

Bylaw 17727 August 22, 2017

- be designed to minimize overlook into Abutting Sites when provided on a Rooftop Terrace by implementing Privacy Screening, Stepbacks or other treatments that minimize direct sightlines,
- 4. have access to sunlight,

- 5. include seating and artificial lighting, and
- 6. be directly accessible from the building.
- ii. Where provided outdoors, the common Amenity Area should:
 - 1. be located between buildings to break up the massing of development along the block face when a development contains two or more buildings.
- iii. Where provided indoors, common Amenity Area shall:
 - 1. be separate from a building's common utility areas (e.g. lobbies, corridors, and vestibules),
 - include furniture and fixtures that accommodate small social gatherings and/or active recreational pursuits (e.g. tables and chairs, kitchen facilities, exercise or play equipment), and
 - 3. provide access to other public areas within the building and to any outdoor communal recreation space.
- e. Notwithstanding any other regulation of this Bylaw, the common Amenity Area or Private Outdoor Amenity Area may be located within any Yard. A minimum Setback of 1.0 m is required between an Amenity Area or Private Outdoor Amenity Area and any property line that abuts a public street.
- 8. Landscaping
 - a. In addition to the requirements of Section 55 of this Bylaw, the required Landscape Plan shall demonstrate:
 - the use of vertical landscaping features (e.g. hedges, decorative fences, low walls, shrubs or other plant material) between surface parking areas and ground Storey Apartment Dwellings or ground Storey Stacked Row Housing Dwellings that look onto these areas,
 - ii. entry transitions including features such as steps, decorative fences, gates, hedges, low walls, and planting beds between the public roadway and Dwellings that front or flank onto the public roadway, and

Bylaw 16733 July 6, 2015

- iii. clear delineation of all Private Outdoor Amenity Areas and common Amenity Areas at Grade with vertical landscaping features (e.g. hedges, decorative fences, gates, low walls).
- b. Soil above underground parking facilities shall be of sufficient depth to accommodate required landscaping, including trees, shrubs, flower beds, grass, and ground cover.
- 9. Access and Parking

a.

Bylaw 16032 March 12, 2012

Upgrading of public pedestrian walkway systems, roads, or lanes adjacent to the Site may be required to the satisfaction of the Development Officer and Transportation Services. Such upgrading

shall be incorporated into the Landscape Plan where the public pedestrian walkway system includes a sidewalk and a landscaped boulevard.

- b. Vehicular access to parking shall be from the abutting Lane. Where there is no Lane, parking access shall be designed to minimize disruption to the Yard, sidewalk, existing trees, and existing streetscape and where possible, should be provided from the street which has the lowest vehicle volume.
- c. Where the frontage of a Site exceeds 46.0 m, surface parking areas (including stalls and drive aisles) shall not cover more than 15% of the Site.
- d. Any surface parking shall be located at the rear of the building.
- 10. Variance
 - a. The Development Officer shall have regard for any applicable Statutory Plans and may, where a Statutory Plan specifies, and notwithstanding subsection 11.4 of this Bylaw, vary the regulations of both this Overlay and the underlying Zone as they affect Height, Density and Floor Area Ratio. In all cases the variances shall be within the ranges specified in the Statutory Plan. In all such cases, the application shall be a Class B Discretionary Development and shall comply with subsection 6(b) of this Overlay.
 - b. Where an application for a Development Permit does not comply with the regulations contained in this Overlay:
 - the applicant shall contact the affected parties, being each assessed owner of land wholly or partly located within a distance of 60.0 m of the Site of the proposed development and the President of each affected Community League, at least 21 days prior to submission of a Development Application;
 - ii. the applicant shall outline, to the affected parties, any requested variances to the Overlay and solicit their comments on the application;
 - iii. the applicant shall document any opinions or concerns expressed by the affected parties, and what modifications were made to address their concerns; and
 - iv. the applicant shall submit this documentation as part of the Development Application.

823.4 Development Regulations for Permitted and Discretionary Uses, Except Stacked Row Housing and Apartment Housing

1. Development shall comply with the regulations contained in the Mature Neighbourhood Overlay.

823.5 Additional Development Regulations for Specific Areas

Bylaw 17422 November 16, 2015 Effective Date: December 1, 2015

1. The following additional regulations shall apply to residential development abutting 109 Street between the north side of 69 Avenue and the east west

Lane between 81 Avenue and Whyte Avenue, as shown in Appendix 2 109 St Corridor to this Overlay:

- a. the Front Setback abutting 109 Street shall be a minimum of 3.0 m.
- b. the minimum Side Setback abutting 109 Street shall be 3.0 m;

Bylaw 17973 April 24, 2017

- c. a pedestrian Walkway system shall be provided along the adjacent portion of 109 Street with the following features:
 - i. a sidewalk with a clear walking width of 2.0 m;
 - ii. a landscaped boulevard 2.0 m wide separating the sidewalk from 109 Street; and
 - iii. boulevard trees at a 6.0 m spacing.

Bylaw 17973 April 24, 2017

> The pedestrian Walkway system should maintain continuity with the design that has been constructed for other new developments along 109 Street. Utility relocation which may be required to construct the pedestrian Walkway system shall be at the expense of the developer.

2. The following additional regulation shall apply to residential development within the 'mixed low and medium density residential area' as defined in the Strathcona Area Redevelopment Plan, and shown in Appendix 3 Mixed Low and Medium Density Residential Area, Strathcona to this Overlay:

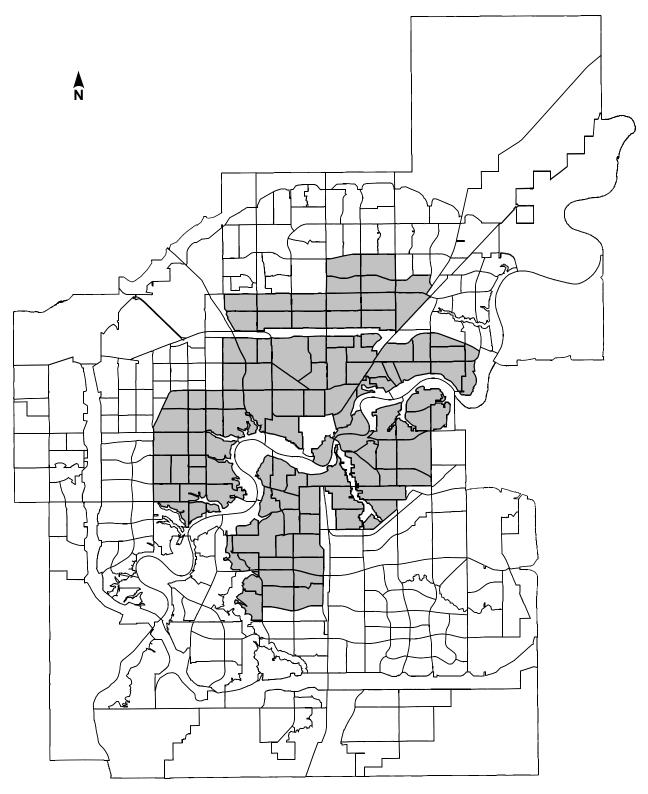
Bylaw 16733 July 6, 2015

- a. The maximum Height shall not exceed 11.0 m in accordance with Section 52.
- b. Any Basement or attic development which contains a Habitable Room shall be deemed a Storey of development.
- 3. The following regulations shall apply to residential development within the 'walk up apartment area' as defined in the Strathcona Area Redevelopment Plan, and shown in Appendix 4 – Walk Up Apartment Area, Strathcona to this Overlay:

Bylaw 16733 July 6, 2015

a. The maximum Height shall not exceed 14.5 m for flat, mansard and gambrel roofs, or 16.0 m for a roof type with a pitch of 4/12 (18.4 degrees) or greater, in accordance with Section 52. The front façade of the fourth storey shall be stepped back from the third storey by at least 2.5 m. In the case of a Corner Lot, this Stepback shall apply to both street facing façades.

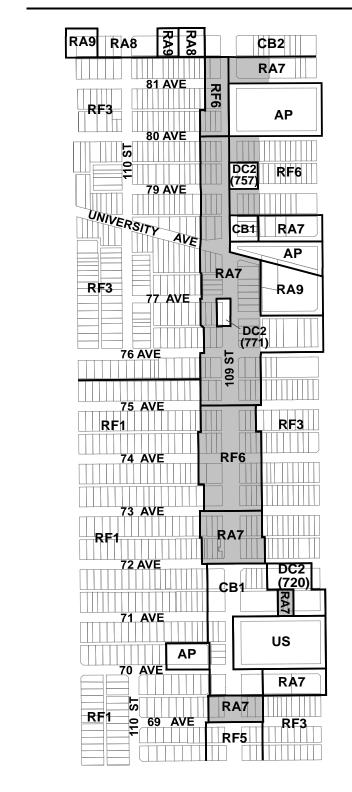
Medium Scale Residential Infill Overlay Appendix 1 - Section 823.0 of Bylaw 12800



Bylaw 15786, July 18, 2011

N

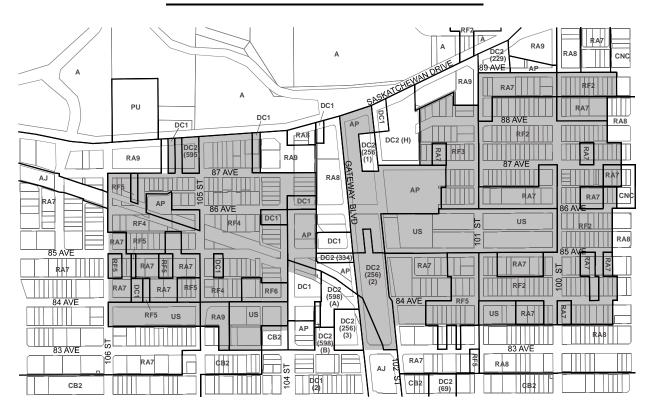
Medium Scale Residential Infill Overlay Appendix 2 - 109 Street Corridor





Medium Scale Residential Infill (MSRI) Overlay

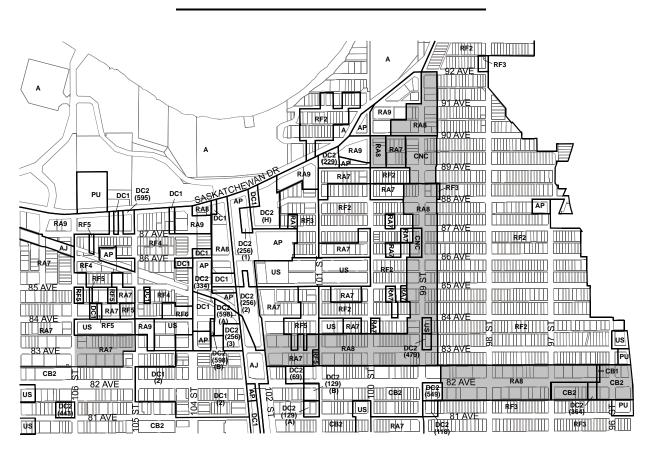
Bylaw 15786 July 18, 2011 **Medium Scale Residential Infill Overlay** Appendix 3 - Mixed Low and Medium Density Residential Area, Strathcona



Medium Scale Residential Infill (MSRI) Overlay

Bylaw 15786 July 18, 2011

A N



Medium Scale Residential Infill Overlay Appendix 4 - Walk-up Apartment Area, Strathcona

Medium Scale Residential Infill (MSRI) Overlay

A N

Bylaw 15786 July 18, 2011

850. Industrial Plan Overlays

850.1 General Purpose

Bylaw 17831 November 28, 2016

The purpose of this Overlay is to provide a means to alter Use and to alter or specify regulations for Uses and Use activities, in order to achieve the local planning objectives of an Industrial Statutory Plan.

850.2 Application

Bylaw 17831

November 28, 2016

- 1. This Overlay shall only be applied to Zones, Uses, Use activities or geographic areas where specified in an Industrial Statutory Plan.
- 2. This Overlay shall only be applied, through an amendment to the Zoning Bylaw, in the form of a schedule to this Overlay, which shall include:
 - a. the name of the applicable Statutory Plan and its boundaries;
 - b. a map at an appropriate scale, which indicates the designation, location and boundaries of each underlying Zone with altered or specified regulations, as provided for by this Overlay; and

Bylaw 17831

November 28, 2016

- c. every Use and regulation that is specified or altered by the Overlay, in accordance with the provisions of this Section.
- 3. This Overlay shall not be used:
 - a. to alter Part I of this Bylaw, except as provided for in this Section or to alter Part IV of this Bylaw;
 - b. in conjunction with a Direct Control provision; or
 - c. to allow more than one Single Detached Dwelling on a lot.

850.3 Development Regulations

1. Where this Overlay is applied, the regulations provided in its schedules shall be substituted for the specified regulations of the underlying Zone. Where there appears to be a conflict between the provisions of this Overlay and those of the underlying Zone, the provisions of this Overlay shall take precedence and effect.

Bylaw 17831

November 28, 2016

- 2. Where an Overlay for a Sub-Area Plan or Industrial Statutory Plan is applied, the regulations provided in its schedules shall replace those of the underlying Zone. Where the direction provided in a Sub-Area Plan departs from or enhances the direction, regarding Use or regulations as directed by the Industrial Statutory Plan, the appropriate substitution of specific regulations shall occur.
- 3. A schedule to this Overlay may establish development classes, may change or specify regulations and submission requirements and may specify the conditions under which such altered or specified regulations would apply, and,

without limiting the generality of this clause, may include:

- regulations pertaining to environmental considerations, which may include such things as geotechnical, flood protection, noise or emissions attenuation and servicing requirements;
- b. regulations pertaining to application requirements, public consultation or notification;
- c. regulations pertaining to parking and signage requirements;
- d. regulations pertaining to Landscaping, screening, architectural and Site design requirements; and
- e. regulations pertaining to Accessory Uses, activities or Structures.

Bylaw 16859 June 24, 2014

4. Notwithstanding clause (1), above, the provisions of the Floodplain Protection Overlay shall take precedence over the provisions of this Overlay.

860 The Quarters Overlay

Bylaw 15037 April 15, 2009

860.1.General Purpose

The purpose of this Overlay is to apply common regulations to a number of underlying Direct Control Provisions in order to achieve the objectives of The Quarters Area Redevelopment Plan and The Quarters Urban Design Plan.

860.2. Area of Application

Notwithstanding Section 800 of the Zoning Bylaw respecting the area of application of Overlays, this Overlay applies to the lands shown in Appendix I to this Overlay, except for those sites as noted.

860.3. Variance and Interpretation

- 1. The Development Officer may vary requirements such as building setbacks and building stepbacks, tower separation, built form and podium design, parking, glazing, and application of The Quarters Downtown Sustainable Development Standard Checklist as contained in Appendix IV provided consideration is given to the character of the built form, and its visual, shadow and other microclimatic impacts on adjacent development, and to the objectives of The Quarters Downtown Urban Design Plan and principles of Crime Prevention Through Environmental Design (CPTED).
- 2. The Development Officer may vary the minimum distance between individual high-rise developments in consideration of the following:
 - a. The visual, sun/shadowing, and other microclimatic impacts on adjacent residential development; and
 - b. The recommendations and mitigative measures specified in any required technical studies.

Bylaw 17831

November 28, 2016

3. The Development Officer may approve a residential or any non-Commercial Use for a maximum period of five years for any active commercial frontage as specified in Appendix II.

Bylaw 16032 March 12, 2012 Bylaw 17828 January 23, 2017

- 4 The Development Officer, in consultation with Transportation Planning and Engineering, may relax:
 - a. parking requirements in response to initiatives which reduce parking demand, including, but are not limited to, dedicated car share/car pool program stalls, universal bus pass programmes, or shared parking between Commercial, Commercial Related, Residential, and Residential Related Uses;
 - b. parking and loading requirements in the case of restoration or rehabilitation of existing buildings on the Register of Heritage Buildings of Edmonton;

Bylaw 16733 July 6, 2015

5. Development exceeding 23.0 m in accordance with Section 52 is considered a Tower to which the Urban Design Regulations for Towers shall apply.

Bylaw 16733

July 6, 2015

6. The Development Officer shall not vary maximum Floor Area Ratios, nor maximum building Heights specified in the underlying Direct Development Control Provisions or this Overlay.

Bylaw 17828

January 23, 2017

- 7. Notwithstanding Section 11.4.2 limitation of Variance, the Development Officer may consider reducing the minimum Floor Area Ratios or minimum building heights provided consideration is given to the character of the surrounding built form and the objectives of The Quarters Downtown Urban Design Plan.
- 8. Bicycle storage areas shall be exempted from Floor Area calculations.
- 9. The number of storeys noted in association with minimum and maximum Building Heights in this Overlay and the underlying Direct Control Provisions are provided for descriptive purposes only.

860.4. Development Regulations

- 1. General Provisions
 - a. The Development Officer shall have regard for The Quarters Downtown Urban Design Plan in applying the regulations of this Overlay.

Bylaw 16032 March 12, 2012 Bylaw 17831 November 28, 2016

> b. Prior to the submission of a Development Permit application the owner shall provide proof the affected lands have been remediated such that they are suited to their intended Use to the satisfaction of the Development Officer in consultation with Alberta Environment, the Capital Health Authority, and Transportation Services.

Bylaw 17828 January 23, 2017

c. Documentation showing proof of consultation with Sustainable Development regarding City acquisition of the mid-block, north-south pedestrian street shall be submitted concurrent with a Development Permit Application for sites mid-block between 96 and 97 Streets in accordance with The Quarters Downtown Area Redevelopment Plan and the Quarters Downtown Urban Design Plan.

Bylaw 17831 November 28, 2016

d. Ground Floor Uses shall be developed in accordance with Appendix II to this Overlay.

Bylaw 17831

November 28, 2016

e. The maximum ground Floor Area of any individual business premise for a retail Use shall not exceed 1,850 m².

Bylaw 17831 November 28, 2016

- f. The maximum number of individual business premises for retail Use with a Floor Area between 1,200 m² and 1,850 m² shall not exceed one per block face.
- g. Building facades shall incorporate architectural designs or features that characterize the particular precinct theme envisioned in The Quarters Downtown Urban Design Plan.

Bylaw 16032 March 12, 2012 Bylaw 17422 November 16, 2015 Effective Date: December 1, 2015

- h. Vehicular access and egress to Sites shall be provided from a Lane. Where no Abutting Lane exists access may be taken from an Abutting public roadway, to the satisfaction of the Development Officer in consultation with Transportation Services.
- i. Driveway ramps for underground parkades must be at Grade at the property line and must not exceed a slope of 6% for a distance of 4.5 m inside the property line, or to the satisfaction of Transportation Services.

Bylaw 17422 November 16, 2015 Effective Date: December 1, 2015

- j. Lane infrastructure shall be improved to provide access to on-Site parking facilities to the satisfaction of the Development Officer in consultation with Transportation Services.
- 2. Parking, Loading and Bicycle Storage shall be provided as specified in Appendix III.

Bylaw 17828 January 23, 2017

- 3. Signs shall comply with Section 59 and Schedule 59B.
- 4. A minimum of 5 m2 shall be required for each residential unit as amenity space. This space may be provided for each dwelling, or aggregated to a common area in a development, and may be located interior or exterior to the development.
- 5. Historic Resources
 - a. Municipally, provincially or federally designated historic resources on the Register of Historic Resources in Edmonton shall be retained and incorporated into any redevelopment, so that their heritage values and those character defining elements of merit become an integral part of the development, to the satisfaction of the Development Officer in consultation with the Heritage Officer.
 - b. The preservation of designated historic resources and buildings on the Register of Historic Resources in Edmonton and the design of new development on the site shall conform to the following regulations:
 - i. The "Standards and Guidelines for the Conservation of Historic Places in Canada" published by Parks Canada and the Minister of Alberta Culture and Community Spirit;

- ii. The Statements of Significance for the buildings; and
- iii. All modification and/or alteration shall be reviewed and approved by the Development Officer in consultation with the Heritage Officer and Alberta Culture and Community Spirit, if required.

Bylaw 16850 June 24, 2014

c. Where the provisions of this Overlay directly conflict with a historic resource's designating document, the latter shall take precedent.

5. Urban Design Regulations

Bylaw 16488 July 2, 2013

- 1. Site planning shall be addressed in accordance with The Quarters Downtown Urban Design Plan
- 2. Landscaping

Bylaw 17672 June 27, 2016 Bylaw 17828 January 23, 2017

- a. In addition to the requirements specified in Section 55, Landscaping shall be provided in consideration of The Quarters Downtown Urban Design Plan.
- b. Landscaping along public roadways, including lanes shall be coordinated by the City of Edmonton and shall be provided in consideration of The Quarters Downtown Urban Design Plan.
- 3. Parking and Loading
 - a. Surface parking, loading, and storage areas shall be located to the rear of any building and be screened from public roadways through the orientation of on-site built form and/or enhanced landscaping measures.
 - b. The location and provision of garbage storage, compaction, recycling and collection facilities shall be to the satisfaction of the Development Officer having regard for minimizing the nuisance impacts of these facilities.
 - c. Parking, loading and passenger drop-off areas shall be designed to minimize pedestrian-vehicle conflicts.

Bylaw 17831

November 28, 2016

- d. Visitor parking for Residential Uses shall not be provided as tandem parking.
- e. Blank walls (with or without windows) of vehicular Parking Garages shall not be developed adjacent to, or be visible from, any public roadway.
- f. No portion of an above Grade Parking Garage on the ground (first) floor shall be allowed for a minimum depth of 10.0 m from any building façade facing a public roadway, other than a lane.
- g. No portion of an above Grade Parking Garage above the ground (first) floor up to 5 storeys shall be allowed for a minimum depth of 6.0 m from any building façade facing a public roadway, other than a lane.
- h. No portion of an above Grade Parking Garage will be located on or above the top floor of any building or, in the case of a tower, podium structure.

- 4. Entrances
 - a. Where a Dwelling unit is developed at ground level abutting a public roadway, other than a lane, the principal entrance to the unit shall have direct external access to the abutting public sidewalk and feature doorways, terraces and / or patios and windows at ground level.
 - b. Residential and Residential Related Uses developed above ground level Commercial Uses shall have separate access at Grade.
 - c. Where a Commercial Use is developed at ground level abutting a public roadway other than a lane, the principal entrance to the unit shall have direct external access to the abutting public sidewalk.
 - d. Main building entrances for Apartment Housing and Commercial Uses shall be designed for universal accessibility.
 - i. Level changes from the sidewalk to entrances of buildings shall be minimized.
 - ii. Sidewalk furniture and other streetscape elements shall be located such that they do not obstruct a travel path and building entrances.

Bylaw 17831 November 28, 2016

- e. Entrances for all ground level Uses shall be placed not more than 15.0 m apart.
- 5. Weather protection in the form of a canopy, colonnade, galleria or any other method suitable to the architectural style of the sub-area, building or street theme shall be provided to support year-round use.
- 6. Architectural Control
 - a. All exposed building facades shall be architecturally treated to create a unified building exterior.

Bylaw 17828 January 23, 2017

- b. Architectural diversity and visual interest shall be created through:
 - i. the use of distinctive treatments at the main entrance of the development; and
 - ii. the articulation and incorporation of other design elements in the facades and rooflines.
- c. A minimum of 70% of the ground floor level portion of the commercial façade abutting a public roadway, other than a lane, shall be comprised of clear, non-reflective glazing to promote pedestrian interaction and safety.
- d. All mechanical equipment, including roof mechanical units, shall be integrated into the total building design.
- e. Perceived massing shall be minimized through design elements such as building setback variations, building orientation, window placement, awnings, articulation around entrance ways, roof treatment, and the choice of exterior materials and colours.

Bylaw 15498 July 19, 2010

f. All mid and high rise buildings should display a distinct base, middle and

top, except the areas known as The Armature Areas 1 and 2.

- g. The upper floors of high rise buildings shall provide distinctive shaping or sculpting of the roof line to contribute to a unique and interesting skyline.
- h. Dwellings and other elements of the development should be sited and oriented to minimize their impact on other dwellings, considering such things as daylight, sunlight, ventilation, quiet, visual privacy, shadowing and views.
- i. Overhangs will be permitted within the space of the setback and within public road right-of-ways at the discretion of the Development Officer in accordance with the guidelines provided in The Quarters Downtown Urban Design Plan.

Bylaw 16733 July 6, 2015

> j. Towers shall form one comprehensive architectural whole, both in form, building mass, and articulation. Podiums for towers shall include design elements that create a pedestrian oriented/scale built form where adjacent to circulation routes on public or private property. This can be created in various ways through setbacks and stepbacks in the building mass, building articulation, and through the architectural treatment of the façades.

Bylaw 15498 July 19, 2010 Bylaw 16733 July 6, 2015

- i. The tower base building shall integrate Residential and Commercial Uses, except the areas known as The Armature Areas 1 and 2, to provide a pedestrian-scaled building edge and complement adjacent buildings or open space. The base building should define street and open space edges.
- ii. The tower shall be designed and oriented to the site in a way that complements the base building, minimizes shadows and maximizes views for existing development.
- iii. The average floor plate for the tower zone shall not exceed 750 m², except the areas known as The Armature Area 1 and 2.
- iv. The minimum separation space between any two Towers shall be 15.0m.

Bylaw 16733 July 6, 2015

Bylaw 15498 July 19, 2010

- v. Development on the site shall provide gardens or patios on the top of the base building to improve rooftop aesthetics and provide additional amenity space, where physically and economically feasible.
- vi. Where property configuration permits, the longest axis of a tower shall be in the north/south direction in order to preserve view corridors and allow sunlight to reach street level.

Bylaw 15498 July 19, 2010

vii. No side of a tower shall be more than 35.0 m long, except the areas known as The Armature Area 1 and 2.

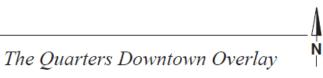
- 7. Public Art shall be incorporated into publicly accessible open spaces and provide a signature feature to the development. Public art may also be incorporated in the architecture, architectural facades and the facades of a building and landscaped areas.
- 8. Technical Study Requirements
 - a. Technical studies not required to accompany Development Permit applications for base level and Incentive Levels 1 or 2, as per Appendix IV include the following;
 - i. Sun Shadow Impact Study;
 - ii. Traffic Impact Assessment;
 - iii. Park Impact Assessment;
 - iv. Parking Impact Assessment;
 - v. Conceptual Site Servicing Report.
 - vi. Loading / Unloading and Waste Management

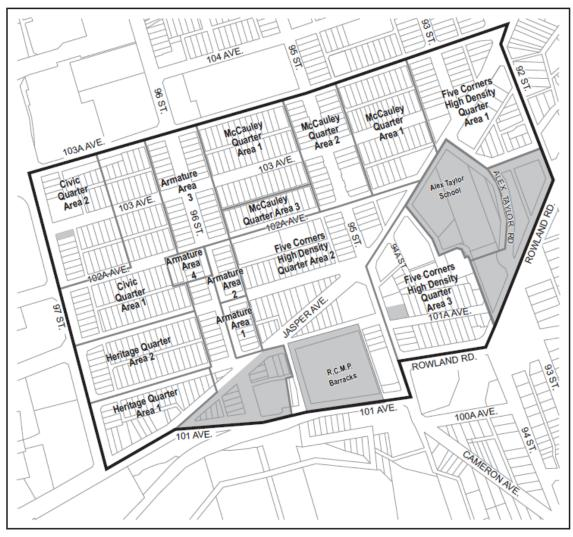
The above noted technical studies may be required to accompany Development Permit applications for Incentive Level 3 as per Appendix IV to the satisfaction of the Development Officer.

- Additional technical studies that may be required to accompany Development Permit Applications to the satisfaction of the Development Officer include, but are not limited to:
 - i. Wind Impact Statement or Study
 - ii. Slope and Soil Information;
 - iii. Environmental Site Assessment;
 - iv. A Letter prepared by a qualified, registered, Professional Architect or Engineer ensuring that building designs, through their massing and location, would avoid adverse microclimatic effects such as wind tunnelling, snow drifting, and rain sheeting, and would minimize shadowing and loss of sunlight both on and off-site.
 - v. A Crime Prevention Through Environmental Design (CPTED) Assessment that shall be reviewed and accepted by the Development Officer prior to the issuance of a Development Permit to ensure that development on the Site provides a safe urban environment in accordance with the guidelines and principles established in the Design Guide for a Safer City (City of Edmonton, 1995), which may be amended from time to time.









Sites not included in The Quarters Downtown Overlay Area Boundary The Quarters Downtown Overlay Boundary Appendix I

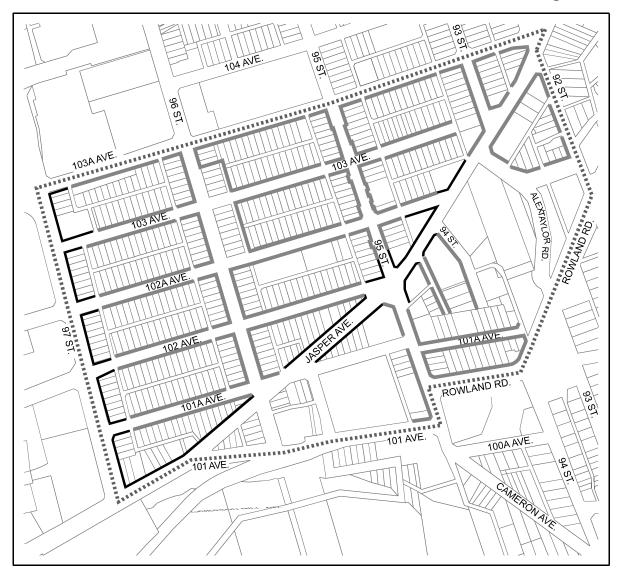
Bylaw 17843 April 26, 2017

Appendix II

Ν



Active Residential and Commercial Frontages



Legend

- Active Commercial Frontages
- Active Residential / Commercial Frontages
- The Quarters ARP Boundary

Bylaw 16850 June 24, 2014

Parking, Loading and Bicycle Storage Requirements

Bylaw 16591 September 16, 2013 Bylaw 17831 November 28, 2016

Vehicular Parking Requirements					
Use of Building or Site	Gross Floor Area Minin (m ²)		num Spaces	Maximum Spaces	
Residential and Residential Related Uses	Less than 40	0.20 spaces		0.35 spaces	
Related USES	40 to 50	0.30 spaces		0.50 spaces	
	50 to 60	0.	50 spaces	0.75 spaces	
	60 to 70	0.	50 spaces	0.75 spaces	
	70 to 80	0.	70 spaces	1.00 space	
	80 to 90	0.	75 spaces	1.00 space	
	90 to 100	0.	80 spaces	1.00 space	
	100 to 110	1.00 space		1.25 spaces	
	110 to 120	1.00 space		1.25 spaces	
	120 to 130	1.00 space		1.50 spaces	
	130 to 150	1	.00 space	2.0 spaces	
Visitor parking for Residential	Uses shall be provided at	t a minim	um of 1 stall per	10 Dwellings	
Commercial Use Classes	Minimum Spaces		Maxi	mum Spaces	
Professional, Financial and Office Support Services	1 parking space per 333.3 m ² of Gross Floor Area		1 parking space per 142.9 m ² of Gross Floor Area		
Specialty Food Services and Restaurants	1 per 4.8 m ² of Public Space				
Health Services	1 parking space per 66.7 m ² of Gross Floor Area				
All other Commercial Use Classes	1 parking space per 333.3 m ² of Gross Floor Area		1 space per 100	0 m ² of Gross Floor Area	
All non-Residential and non-Commercial Use Classes	As per Section 54 of the Zoning Bylaw				

		Appendix
Parking, Loading and Bicycle Storage Requirements	Gross Floor Area of Building	Minimum Number of Loading Spaces
	Less than 200 m ²	0
Appendix III	• Between 200 m ² and 2,500 m ²	1
	Each additional 2,500 m ² or fraction thereof	1 additional
Parking, Loading and Bicycle Storage	Less than 200 m ² of GFA of the building	0
Requirements Appendix III	Between 200 m ² and 5,000 m ² of GFA of the building	1
	• Between 5,000 m ² and 10,000 m ²	2
	Each additional 10,000 m ² or portion thereof	1 additional
Parking, Loading and	Less than 100 dwelling units	0
Bicycle Storage Requirements	Between 100 and 199 units	1
Appendix III	Between 200 and 399 units	2
· · · · · · · · · · · · · · · · · · ·	Each additional 100 units or portion thereof	1 additional
Parking, Loading and Bicycle Storage Requirements	Less than 2,500 m ² of GFA of the buildings	1
	Each additional 2,500 m ² of GFA of the building or portion thereof	1 additional

Bicycle Storage Requirements	
Use of Building or Site	Minimum Number of Bicycle Spaces
Any development within Commercial Use Classes including Professional, Financial, and Office Support Services	20% of the number of vehicular parking spaces required or a minimum of 5 spaces, whichever is more.
Any development within Residential Use Classes	No requirement for multi family developments of less than 20 units
	A minimum of 0.5 spaces per unit with a minimum requirement of 5 bicycle parking spaces for multi family, whichever is more.
Any development within the Basic Services, Community, Educational, Recreational, and Cultural Service Use Classes	25% of the number of vehicular parking spaces with a minimum of 10 bicycle parking spaces, whichever is more.

Appendix IV

Floor Area Ratio (FAR) and Height Incentives

Bylaw 17062 July 6, 2015

- 1. The Floor Area Ratio and Height Incentives shall be calculated as additional FAR and Height, up to the maximum achievable FAR and height as provided in Table 1, based on points earned according to the sustainable development initiatives added to the development as per Appendix V provided in this provision.
- 2. To secure the Floor Area Ratio and Height Incentives shall be submitted along with the Development Permit application with the information required as per Appendices IV and V.
- 3. Floor Area Ratio and Height Incentives
 - i. The maximum achievable FAR and Height as per the incentives for each Area shown in Appendix I shall be as stated in Table 1. Incentive Level 1 can be achieved by accumulating 15 points, Incentive Level 2 can be achieved by accumulating 30 points and Incentive Level 3 can be achieved by accumulating 50 points as per Appendix V provided in this provision. Some points must be accumulated in each of the 8 categories.

Bylaw 17062 July 6, 2015

- ii. Development sites may be developed up to the base allowable FAR and Height in each Area shown in Appendix I without providing any sustainable development incentives listed on Appendix V. All development shall still conform to all other provisions in the Zone where the development is located in the Zoning Bylaw.
- iii. In order to develop above the base FAR and Height, developments may pursue the FAR Incentive Level 1 or the FAR Incentive Level 2 as defined in Appendix V.

Area	Base Level FAR	Base Level Height (metres / storeys ²)	Incentive Level 1 FAR	Incentive Level 1 Height (metres / storeys ²)	Incentive Level 2 FAR	Incentive Level 2 Height (metres / storeys ²)	Incentive Level 3 FAR	Incentive Level 3 Height ¹ (metres / storeys ²)
Heritage Quarter Area 1	3.0	11m / 3	4.5	23m / 6	-	-	-	-
Heritage Quarter Area 2	3.0	11m / 3	4.5	23m / 6	6.0	50m / 15	-	-
Civic Quarter Area 1	3.0	11m / 3	7.0	47m / 13	8.0	77m / 23	-	-
Civic Quarter Area 2	3.0	11m / 3	7.0	47m / 13	8.0	77m / 23	10.0	113m / 33
The Armature	3.0	11m / 3	4.5	23m / 6	-	-	-	-
McCauley Quarter Area 1	1.5	7m / 2	3.5	23m / 6	-	-	-	-
McCauley Quarter Area 2	2.0	7m / 2	3.5	23m / 6	-	-	-	-
McCauley Quarter Area 3	1.5	7m / 2	4.0	27m / 8	-	-	-	-
Five Corners Area 1	3.0	11m / 3	7.5	50m / 15	8.0	85m / 28	-	-
Five Corners Area 2	3.0	11m / 3	7.5	50m / 15	8.0	85m / 28	-	-
Five Corners Area 3	3.0	11m / 3	7.5	50m / 15	8.0	85m / 28	11.0	150m / 45

Table 1: FAR and Height Incentives by Area¹

NOTES:

Bylaw 16859

June 24, 2014

1. Storeys indicated are approximate and are included for illustrative purposes only.

4. Sustainable Development Standard Checklist

a. Incentive Rates:

Bylaw 17062 July 6, 2015

- In order to be granted the FAR and Height Incentive Level 1, as per Table 1, the development shall provide all required sustainable development initiatives and achieve 15 points in Appendix V. If the development achieves less than 15 points, no additional FAR or additional Height shall be granted.
- 2. In order to be granted the FAR and Height Incentive Level 2, as per Table 1, the development shall provide all required sustainable development initiatives and achieve 30 points in Appendix V. If the development achieves 15 or more points, but less than 30 points, and should the applicant choose to proceed, the development shall be granted additional FAR and additional height according to FAR and Height Incentive Level 1 in Table 1.
- 3. The points assigned to each of the sustainable development initiatives are summarized in Appendix V:
- 4. The applicant shall provide evidence to the Development Officer, as requested in Appendix V, as to how the sustainable development initiatives will be implemented.

- b. Contents
 - 1. All developments pursuing FAR and Height Incentives consistent with Table 1 shall submit supporting documentation describing the commitment and compliance path.
 - 2. Documentation shall include signature(s) of the responsible parties and shall provide a detailed description of the design strategy and/or plan of action as it relates to the chosen sustainable building feature.
 - 3. Applications to secure FAR and Height Incentives shall be submitted along with the Development Permit application.
- c. FAR and Height Incentives Submittal Requirements

Appendix V: The Quarters Downtown Sustainable Development Standard Checklist identifies submittal requirements, to the satisfaction of the Development Officer, for each of the FAR and Height Incentives. The scope of these submittal requirements are as follows:

1. Site Plan and Associated Narrative:

Provide a site plan detailing the following:

- A. Building footprint
- B. Solar orientation and description of how the building responds to this for passive heating and cooling
- C. Surface parking area as a percentage of total site area
- D. Location of bicycle storage and/or end-of-trip facilities
- E. Context plan
- F. 3-D view of building
- G. How universal accessibility requirements have been met
- H. Landscaping areas
- I. Exterior lighting locations
- J. Green roof area as a percentage of total roof area
- K. Recycling / waste storage and treatment areas
- 2. Floor Plans:

Provide floor plans detailing the following:

- A. Natural ventilation, daylight penetration and other passive design systems
- B. Universal accessibility requirements
- C. Wheelchair radius requirements in accessible dwelling

- D. Recycling / waste storage and treatment areas
- 3. Elevation Drawings:

Provide elevation drawings detailing the following as necessary:

- A. Natural ventilation, daylight penetration and other passive design systems
- B. Universal accessibility requirements
- 4. Lighting Plan:

Detail the lighting strategy for the site. Demonstrate compliance with the requirements of the Illuminating Engineering Society of North America (IESNA RP-33-99).

5. Parking Plan:

Provide a parking plan detailing the following as necessary:

- A. Universal accessibility requirements
- B. Recycling / waste storage and treatment areas
- C. Location of bicycle storage and/or end-of-trip facilities
- D. Location of unbundled parking spaces
- E. Location and number of car-share vehicles relative to the total number of stalls
- 6. Simpson's Diversity Index:

Use the following equation to calculate your score: Score = $1 - \sum (n/N)^2$ Where n = the total number of dwellings in a single category, and N = the total number of dwellings in all categories Housing categories in The Quarters Downtown are defined as:

- A. Bachelor large greater than 46 m²
- B. Bachelor small less than 46 m^2
- C. One-bedroom large greater than 65 m²)
- D. One-bedroom small less than 65 m^2
- E. Two-bedroom large greater than 84 m²
- F. Two-bedroom small less than 84 m²
- G. Three or more bedroom
- H. Live-work
- 7. Energy Management Plan:

Describe the energy management strategy and active and passive systems being employed to meet the targeted reduction in energy use. Describe the results of energy modelling and the percentage performance improvement over the Model National Energy Code for Buildings. The assessment is to be prepared by a professional engineer or architect.

8. Energy Modelling Screening Tool:

Present the results of the energy modelling screening tool from CBIP or other modelling software. The assessment is to be prepared by a professional engineer.

9. Letter of Commitment:

Provide a letter of commitment from the developer and/or owner and/or professional architect and/or engineer declaring that the requirements will be met.

10. Affordable Housing Agreement:

The owner will execute an agreement with the City of Edmonton to address the contribution to affordable housing.

11. Water Management Plan:

Provide a water management plan (to be prepared by a professional engineer) describing the overall water management strategy and how potable water use will be reduced and water will be reused. Detail the following as necessary:

- A. A system to collect, store and treat (if necessary) rainwater
- B. How collected rainwater will be utilized
- C. Flow rates on water efficient fixtures to be used
- D. Mechanisms to be employed in order to reduce potable water for sewage conveyance by 50% when compared to a typical baseline building.
- E. A system to collect and treat grey water for reuse on site
- 12. Landscape Plan:

Bylaw 17828 January 23, 2017

Provide a detailed landscape plan (to be prepared by a professional landscape architect) including the overall landscaping strategy and a list of plant materials to be used.

13. Construction Waste Management Plan:

Provide a construction waste management plan describing the overall waste management strategy and how waste will be diverted from landfill toward recycling and/or salvage reuse. Provide a list of the materials to be collected for recycling and salvage. The plan is to be prepared by a professional engineer or architect.

14. Air and Dust Emissions Control Plan:

Provide an air and dust emissions control plan describing how air quality will be maintained and dust controlled during construction and demolition. Replace all filtration media immediately prior to occupancy, with a Minimum Efficiency Reporting Value of 13. Meet or exceed the recommended Design Approaches of the Sheet Metal and Air Conditioning Contractor's National Association IAQ Guideline for Occupied Buildings Under Construction, 1995, Chapter3. Protect all absorptive material from moisture damage. Use filtration media with a Minimum Efficiency Reporting Value of 8 at each return air grill if air handlers must be used during construction. The plan is to be prepared by a professional engineer or architect.

15. Car-Share Plan or contract with car cooperative:

Describe the terms of use of the project's car-share program. Detail the number of cars to be provided, membership criteria, booking mechanisms, and management plan. A minimum of 1 car for every 50 units shall be provided. If a contract is signed with an existing car

cooperative to supply a car on the property provide a copy of the contract.

Appendix V

This appendix is to be used in conjunction with Appendix $\ensuremath{\mathsf{IV}}$

Γ

THE QUARTERS DOWNTOWN SUSTAINABLE DEVELOPMENT STANDARD CHECKLIST				
Design Category	Points	Submission Requirements		
1 Building orientation and design that responds to solar patterns in order to create opportunities for passive solar heating and shading for cooling.	1	 Floor, plan and elevation drawings. 		
2 ☐ Passive design principles have been applied that improve efficiency of mechanical systems by maximizing natural ventilation and day lighting and enhancing envelope efficiency.	1	Floor PlansElevation Drawings		
3 □ The design provides for reduced light pollution by minimizing light trespass from the building site and using targeted lighting to improve visibility of the night sky. This can be achieved if the design meets or exceeds the requirements of the Illuminating Engineering Society of North America (IESNA RP-33-99).	1	Site PlanLighting Plan		
 4 □ The design of the main building entrance and the first level parkade lobby entrance to the building addresses universal accessibility and universal design as follows: Main entranced doors should meet universal design standards; Level changes from the sidewalk to the main entrance of apartment buildings should be minimized; and Landscaping elements should be located out of the travel path to ensure they are not obstacles to apartment building access. 	1	 Site Plan Floor Plans Underground Parking Plan Elevation Drawings Landscaping Plan 		
5 A minimum of 3% of residential suites to be fully wheelchair accessible.	3	Floor plans		
 6 Ensure that the design of the building provides a diversity of dwelling types as follows: Bachelor One-bedroom Two-bedroom Three or more bedrooms Co-housing Live-Work 	3	 Floor Plans Simpson's Diversity Index calculations. Must have a score of at least .75 (Refer to section 7.6 for details) 		
Energy Category	Points	Submission Requirements		
7 □ The building design achieves a 29% efficiency improvement over the Model National Energy Code (MNECB) and 10% improvement for retrofit.	Required for buildings over three storeys	 Energy Management Plan Energy modelling screening tool (CBIP or other) 		
8 Specify Heating, Ventilating and Air-Conditioning (HVAC) and refrigeration equipment that do not contain Hydro chlorofluorocarbons (HCFCs).	Required	 Letter of commitment from professional engineer or architect 		
9 ☐ Meet the American Society of Heating, Refrigerating and Air- Conditioning Engineers (ASHRAE) 90.1 2001 standards for lighting, including metering, smart controls and occupancy sensors in public spaces.	Required	 Letter of commitment from professional engineer/ developer/owner 		
10 Develop co-managed energy/utility servicing for more than one project.	5	 Letter of commitment from professional engineer/ 		

		developer/owner
11	1	Letter of commitment from developer/owner
12 The design of the building provides for the necessary infrastructure to allow in-suite metering of electricity, hot water use and cost.	1	 Design plans and letter of commitment from professional engineer
13 Design the building to achieve a 33% efficiency improvement over the Model National Energy Code (MNECB) and 15% improvement for retrofit.	3	 Energy Management Plan Energy modelling screening tool (CBIP or other)
14 <a>D Purchase 50% of energy needs through grid-source renewable energy.	3	 Contract or written agreement with green energy supplier
15 15 Provide on-site renewable energy to self-supply 5% of the project's need.	4	 Letter of commitment from professional engineer and developer
16 Provide for green roofs for at least 50% of roof surfaces. Where feasible, developments should provide gardens or patios on the top of podium level and building rooftops to improve rooftop aesthetics and provide additional amenity space.	4	 Roof plan and landscape plan
Water Category	Points	Submission Requirements
17 Design an onlot storm water control system having a controlled discharged rate of 20-35Litre/second/ha for 1:100 storm events.	Required	 Letter of commitment from professional engineer Water Management Plan
 18 □ Specify water efficient fixtures such as low-flow toilets, urinals and faucets to ensure reduction of potable water consumption by 30%. The City of Edmonton Bylaw 14571 Water Efficient Fixtures specifies low-flow toilets and urinals. 	Required	Water Management Plan
19 Design a system to collect, store, treat (if necessary), and use rainwater for use on-site (toilet flushing; irrigation).	2	 Letter of commitment from professional engineer Water Management Plan
20 20 Specify drought resistant and/or native indigenous planting species.	1	Landscape Plan
21 Design a system to reduce the use of municipal potable water for building sewage by 50%.	2	• Water Management Plan
22 Design an integrated system for collecting and treating laundry and bathing grey water for use in flushing, irrigation and cooling.	2	• Water Management Plan
Matter Category	Points	Submission Requirements
23 D Provide a construction waste management plan to recycle and/or salvage a minimum 50% of non-hazardous construction and demolition debris.	Required for buildings over three storeys	Construction Waste Management Plan
24 The design of the building provides for user-friendly and accessible handling and storage facilities for recyclable materials.	Required	 Site Plan Floor Plans or Underground Parking Plan
	-	· · · · · · · · · · · · · · · · · · ·

25	1	Letter of commitment from professional architect
26 ☐ At least 15% of the specified project's materials, based on value, are comprised of recycled content as defined by CAN/CSA-ISO 14021-00 Environmental Labelling and Advertising Guidelines.	1 additional	 Letter of commitment from professional architect
27 🗖 At least 10% of the project's specified materials, based on value, are comprised of regionally extracted and manufactured materials. Regionally extracted refers to at least 80% of their mass extracted, processed and manufactured within 800 KM by truck and/or 2,400 KM by rail or water.	1	 Letter of commitment from professional architect
28 ☐ At least 20% of the project's specified materials, based on value, are comprised of regionally extracted and manufactured materials. Definition for 'regionally extracted' remains the same. See above.	1 additional	 Letter of commitment from professional architect
Air Quality Category	Points	Submission Requirements
29 ☐ The design of the building complies with the American Society of Heating, Refrigerating and Air-Conditioning Engineers (ASHRAE) 62-2004 ventilation standards, for buildings over three storeys.	Required	Letter of commitment from professional engineer
30 Tor construction and demolition, provide for minimizing air and dust emissions.	1	Air and Dust Emissions Control Plan
31 🗖 A minimum of 50% of the project's specified materials are low- emitting, including adhesives and sealants, paints and coatings, carpet systems, composite wood and agrifiber products. Paints and coatings shall not exceed the VOC (Volatile organic compound) limits set by the Green Seal Standards GS-11 and GS-03. Carpet systems must meet or exceed the requirements of the Carpet and Rug Institute's Green Label Indoor Air Quality Test Program.	2	 Letter of commitment from professional architect
Movement Category	Points	Submission Requirements
32 The design of the project does not exceed 20% of the site area for surface parking.	Required	Site PlanParking Plan
33 ☐ Provide architecturally designed transit shelter(s) which are integrated with new building design	1	 Site Plan Letter of commitment from professional architect
34 ☐ For commercial projects, ensure that end of trip facilities are provided e.g. for bicycle commuters, such as change rooms, lockers and secure storage.	1	Site PlanParking PlanFloor Plan
35 Design the underground parking to provide for "unbundled" parking spaces from residential unit.	2	Parking Plan
36 D Provide a car-share vehicle with a designated stall for every 50 dwelling units, or provide a stall and have a car-share cooperative supply the vehicles.	2	 Parking Plan Car-share Plan or contract with car cooperative
Community Category	Points	Submission Requirements
37 I Provide a contribution to affordable housing in accordance with Council approved policy which may be amended from time to time.	required	 Execute an Agreement with the City prior to Development Permit issuance.

Bylaw 17828 January 23, 2017 38 Provide a contribution for public art to be located on either private or public lands. The public art plan shall be prepared in consultation with the Edmonton Arts Council to the satisfaction of the Development Officer.	required	 Site Plan Letter of Commitment from developer
39 ☐ Ensure that the design of the project provides at least 150 m ² of indoor community amenity space such as recreation facilities, daycares, or cultural facilities.	2	 Clearly marked on Development Permit Plans
40 \square Provide publicly accessible open space to increase site permeability and to provide a minimum of 225 m ² for enhanced options for the pedestrian in the form of mews or plaza development.	3	Site PlanLetter of Commitment from developer
New Innovation Category	Points	Submission Requirements
41 D Provide new exemplary and innovative technology which falls within one of the above categories.	2	 Provide detailed information outlining/rationalizing the innovation to the satisfaction of the Development Officer.
	TOTAL:	

900 Special Areas

900 Special Areas General Provisions

900.1 General Purpose

The purpose of these Provisions is to provide a means to regulate the Use, design and extent of development within specific geographic areas of the City in order to achieve the planning objectives of an Area Structure Plan or Area Redevelopment Plan for those areas with special or unique attributes, which cannot be satisfactorily addressed through conventional land Use zoning.

900.2 Application

- 1. A Special Area can only be established if the following conditions are satisfied:
 - an approved Area Structure Plan or Area Redevelopment Plan states that a Special Area shall be established in order to achieve clearly stated objectives; and
 - b. the approved Area Structure Plan or Area Redevelopment Plan explains why conventional zoning or other land Use control techniques, applied through this Bylaw, could not appropriately or adequately deal with the special or unique attributes of the specified geographic area.
- 2. Special Areas shall only be applied through an amendment to the Zoning Bylaw and shall include the following:
 - a. the applicable Special Area and its boundaries;
 - a map at an appropriate scale, of the affected location(s) or neighbourhood(s) that indicates the designation, location, and boundaries of:
 - i. all conventional Zones, with or without varied regulations, within the Special Area;
 - ii. all Direct Control Provisions within the Special Area; and
 - iii. all unique Zones within the Special Area.
 - c. detailed text describing the content of:
 - i. the General Purpose of the Special Area and its provisions;
 - ii. all conventional Zones with varied regulations, in the Special Area; and
 - iii. all unique Zones within the Special Area.
- 3. If conventional Zones are to be modified for application within a Special Area, the modified regulations shall be in accordance with subsection 900.4 and shall include a statement of rationale for use in the modified regulations.
- 4. If Direct Control Provisions are to be used within a Special Area, such Direct Control Provisions shall be established in accordance with the provisions of Sections 710 and 720 of this Bylaw.
- 5. If unique Zones are to be created for use within the Special Area, the section in this Bylaw, establishing the Special Area must:

- a. specify a unique Zone name that shall not be confused with any conventional Zone;
- b. include a statement describing the General Purpose of the unique Zone;
- c. contain Permitted and Discretionary Uses;

Bylaw 17831 November 28, 2016

- d. contain regulations pertaining to the Permitted and Discretionary use opportunities; and
- e. contain any additional regulations that may be deemed necessary, pertaining to Discretionary use opportunities.
- 6. All unique Zones created through the provisions of Section 900, for use within a Special Area, are only to be used within a Special Area.

900.3 Permitted and Discretionary Uses

- 1. Permitted and Discretionary Uses specified in any conventional Zone, within a Special Area, shall be those of that conventional Zone.
- 2. Any unique Zones may specify any Permitted and Discretionary Uses deemed to be in accordance with the approved Area Structure Plan or Area Redevelopment Plan for that area.
- 3. Any Direct Control Provision within a Special Area may specify those major or minor developments that shall be considered as Permitted or as Discretionary Uses deemed to be in accordance with the approved Area Structure Plan or Area Redevelopment Plan for that area and in accordance with Section 12 of the Zoning Bylaw.

900.4 Development Regulations

1. Where the regulations of a conventional Zone are varied, those regulations of the Special Area shall be substituted for the specified regulations of the underlying Zone. Where there appears to be a conflict between the provisions of this Overlay and those of the underlying Zone, the Special Area Provisions shall take precedence and effect.

Bylaw 16859 June 24, 2014

- 2. Notwithstanding clause (1), above, the provisions of the Floodplain Protection Overlay shall take precedence over the provisions of any Special Area.
- 3. Special Area provisions shall not be used:
 - a. to alter Permitted or Discretionary Uses, Floor Area Ratio or Density in any underlying conventional Zone;
 - b. where the proposed regulations or changes to the regulations of an underlying conventional Zone:
 - i. are significant enough to be inconsistent with the General Purpose of the underlying Zone and the designation of another Zone would be more appropriate;
 - ii. are not merely related to local planning objectives, but would have sufficient general application to warrant an amendment to the text of the underlying Zone itself; and

- iii. are intended to provide such detailed or Site specific discretionary control over the design and siting of development that the use of a Direct Control Provision would be more appropriate.
- c. to allow more than one Single Detached Residential Dwelling on a lot; or
- d. to alter the following regulations of the Zoning Bylaw:
 - i. Sections 1 through 6, inclusive;

Bylaw 17831 November 28, 2016

- Section 7, except that new Uses may be added to Section 7 and listed in newly created Zones or Direct Control Provisions within Special Areas;
- Sections 11 through 25 inclusive, except that new fees may be established for new Uses and new Zones, with respect to rezonings and Development Permit Applications;
- iv. Section 41;
- v. Sections 56 and 57;
- vi. Sections 710 and 720;
- vii. Section 800

811. North Saskatchewan River Valley and Ravine System Protection Overlay

- 812. FPO Floodplain Protection Overlay
- 813. Major Commercial Corridors Overlay
- 814. Mature Neighbourhood Overlay
- 815. Medium Density Residential Overlay
- 816. High Rise Residential Overlay
- 817. Suburban Neo-Traditional Residential Overlay
- 818. Major And Minor Secondhand Stores Overlay
- 819. Pedestrian Commercial Shopping Street Overlay
- 850. Industrial Plan Overlays
- viii. Section 900.

910. Downtown Special Area Zoning Regulations

Bylaw 15201 December 13, 2010

910.1 General Purpose

To designate the Downtown area as a Special Area and to adopt the following land use regulations to achieve the objectives of the Capital City Downtown Plan.

910.2 Application

The designation, location and boundaries of each zone affected or created in Section 910 shall apply, as indicated in the Downtown Zoning Map, Appendix 1 to this Section. The following Appendices also apply to this Section: Appendix 2 Downtown Maximum Floor Area Ratio Map and Appendix 3 Downtown Maximum Height Map.

910.3 Zones Created by Special Area Provisions

Bylaw 15489 January 18, 2011

Specific zones, as contained in Sections 910.5, 910.6, 910.7, 910.8, 910.9, 910.10, 910.11 and 910.12, have been created in accordance with Section 900 of the Zoning Bylaw.

All Regulations in the Zoning Bylaw shall apply to development in the AED, CCA, CMU, HA, HDR, JAMSC, RMU and UW, unless such Regulations are specifically excluded or modified therein.

Where a discrepancy exists between the Special Area regulations and general zoning regulations, the Special Area regulations shall prevail.

910.4 DOWNTOWN WIDE REGULATIONS:

The following Zoning Regulations are common to all the Downtown Special Area Zones. Further regulation may be described under individual zones.

1. Vehicular Parking

Bylaw 16733 July 6, 2015 Bylaw 17831 November 28, 2017

- a. Parking that is part of the building podium shall be screened in a way that does not disrupt the continuity of the Street Wall and the character of the zone, and shall be limited to no more than 12m in Height from Grade. Screens may include, but are not limited to, public art and street fronting retail Uses.
- b. Parkade(s) developed below Grade shall be permitted to be built to the property line.
- c. Parkade(s) developed below Grade on streets identified as neighbourhood streets in the Urban Design Framework for Downtown Streets within the Capital City Downtown Plan, Bylaw 15200 are to be located sufficiently below grade, or a suitable alternative, to provide a minimum of 1.2m soil depth to contribute to healthy root development.

- d. No portion of an above Grade parking garage on the ground (first) floor shall be allowed for a minimum depth of 8.0 m from any front façade facing a Public Roadway, other than a lane. Vehicular Access shall be from the abutting lane.
- e. Surface Parking Lots:
 - i. No surface parking shall be allowed, other than accessory parking that is located at the rear of a building and is accessed from the abutting alley;
 - ii. A minimum 4m landscaped setback shall be provided from any property line abutting a Public Roadway, other than a lane, for any surface parking area;
 - iii. The storage of materials inclusive of accumulated snow on nonaccessory parking surface lots shall be in a location away from the public roadway to improve safety and visibility; and
 - iv. Lighting for the non-accessory surface parking lots shall be a minimum of 6 LUX.

2. Access

a. Vehicular access to parking structures and sites shall be from the abutting alleys to maintain an uninterrupted street façade and enhance the pedestrian experience, except where there is no alley or where steep slopes inhibit access, only then shall access be from the street.

Bylaw 16032 March 12, 2012

 b. Driveway ramps for underground parkades shall not exceed a slope of 6% for the first 4.5m from the property line, or as prescribed by Transportation Services.

Bylaw 17831 November 28, 2016

c. For residential, residential related, hotel, and institutional Uses, passenger drop-off areas and lay-bys on private properties may be allowed within the Front Setback, provided there is adequate space available and that sidewalk continuity is maintained to the satisfaction of Transportation Services.

3. Bicycle Parking and Facilities

a. For non-Residential Uses with a gross floor area over 5,000 m2 change rooms, showers, and covered, secured parking areas shall be provided to the satisfaction of the Development Officer. LEED[™] standards shall be utilized to calculate the required areas.

4. Garbage and Services

- a. Any trash collection area or storage area, shall be located adjacent to the lane and shall be within the principle building.
- b. The gates and/or doors of the garbage enclosure must not open or encroach into the abutting road right-of-way.

5. Signage

a. The Development Officer shall have regard for visual harmony and the compatibility of the proposed sign with the architectural character and

finish of the development and with the design, location and appearance of other signs on the development.

 A Comprehensive Sign Design Plan in accordance with the Provisions of Section 59.3. may be required at the discretion of the Development Officer,

6. Weather and Environmental Influences

- a. Buildings and public spaces shall be designed with materials and forms to increase pedestrian comfort and the use of public streets and open spaces using design initiatives outlined in the policies on Winter City Design and Urban Design within the Capital City Downtown Plan, Bylaw 15200.
- b. Developments shall provide protection from inclement weather such as canopies, awnings, sunshades overhangs or colonnades, designed to fit the character of the block or building.

7. Exterior Lighting

- a. Decorative and security lighting shall be designed and finished in a manner consistent with the architectural theme of the development and will be provided to ensure a well-lit environment for pedestrians, and to accentuate architectural elements, roof tops and public art.
- b. Exterior lighting associated with the development shall be designed such that it has no negative impact on an adjacent property.
- c. Detailed exterior lighting plans may be required for major developments at the discretion of the Development Officer.

8. Transparency

a. The ground floor level portion of the façade abutting a Public Roadway, other than a lane, shall be comprised of transparent, non-reflective, non-tinted, non-obscured glazing.

Bylaw 16733 July 6, 2015

> b. Blank walls or non-transparent surfaces shall not exceed 20% of the linear building frontage at Grade, where fronting onto a Public Roadway, other than a lane. Blank walls or non-transparent surfaces on buildings with non-Residential Uses shall not exceed 6.0m in width, except if the surface is designed to accommodate Public Art, then the maximum width shall be no wider than 10.0m.

910.5 (CCA) - CORE COMMERCIAL ARTS ZONE

1. General Purpose

Bylaw 16733 July 6, 2015 Bylaw 17831 November 28, 2016

The purpose of this Zone is to provide a Zone for a variety of high density and quality development that accommodates office, retail, service, institutional, residential, arts and entertainment Uses and meet the use objectives for the Commercial Cultural Core. The intent is to further strengthen the Downtown's central area by providing continuous retail at Grade, enhancing arts and

entertainment activities, accommodating Residential Uses and making the Core more pedestrian friendly.

2. Permitted Uses

- a. Apartment Housing
- b. Apartment Hotels
- c. Auctioneering Establishments
- d. Bars and Neighbourhood Pubs, for less than 200 occupants and 240 m2 of Public Space
- e. Business Support Services
- f. Child Care Services
- g. Commercial Schools
- h. Community Recreation Services
- i. Convenience Retail Stores
- j. General Retail Stores
- k. Government Services
- I. Health Services
- m. Hotels
- n. Indoor Participant Recreation Services
- o. Limited Contractor Services

Bylaw 16224 September 10, 2012

- p. Media Studios
- q. Minor Amusement Establishments
- r. Minor Home Based Business and Major Home Based Business
- s. Minor Alcohol Sales and Major Alcohol Sales
- t. Personal Service Shops
- u. Professional, Financial and Office Support Services
- v. Private Education Services and Public Education Services
- w. Private Clubs
- x. Public Libraries and Cultural Exhibits
- y. Religious Assembly
- z. Residential Sales Centre
- aa. Restaurants
- bb. Specialty Food Services

Bylaw 17403 October 19, 2015 Effective Date: February 1, 2016

cc. Urban Gardens

- dd. Fascia On-premises Signs
- ee. Projecting On-premises Signs
- ff. Temporary On-premises Signs, not including portable signs

3. Discretionary Uses

Bylaw 16733 July 6, 2015

- a. Automotive and Minor Recreation Vehicle Sales/Rentals, within an enclosed building.
- b. Bars and Neighbourhood Pubs, for more than 200 occupants and 240m2 of Public Space
- c. Carnivals, within an enclosed building
- d. Convenience Vehicle Rentals

Bylaw 16224 September 10, 2012

- e. Creation and Production Establishments
- f. Exhibition and Convention Facilities
- g. Extended Medical Treatment Services
- h. Fleet Services
- i. Funeral, Cremation and Interment Services
- j. Live Work Units

Bylaw 15953 November 13, 2012

- k. Lodging Houses
- I. Major Amusement Establishments
- m. Minor Impact Utility Services
- n. Mobile Catering Food Services
- o. Motels
- p. Natural Science Exhibits
- q. Nightclubs
 - Non-accessory Parking

Bylaw 16224 September 10, 2012

r.

- s. Pawn Stores
- t. Protective and Emergency Services
- u. Recycled Materials Drop-off Centres, within an enclosed building

Bylaw 16224 September 10, 2012

- v. Secondhand Stores
- w. Spectator Entertainment Establishments

Bylaw 17403 October 19, 2015 Effective Date: February 1, 2016

x. Urban Indoor Farms

Bylaw 17901 March 6, 2017

- y. Urban Outdoor Farms
- z. Veterinary Services
- aa. Warehouse Sales
- bb. Fascia Off-premises Signs

Bylaw 15892 October 11, 2011

- cc. Major Digital Signs
- dd. Minor Digital Off-premises Signs
- ee. Minor Digital On-premises Off-premises Signs
- ff. Minor Digital On-premises Signs
- gg. Projecting Off-premises Signs
- hh. Temporary Off-premises Signs

4. Development Regulations for Permitted and Discretionary Uses

The following regulations shall apply to all Permitted and Discretionary Uses.

- a. Floor Area Ratio
 - i. the maximum Floor Area Ratio east of 100 Street shall be 8.0;
 - ii. the maximum Floor Area Ratio west of 100 Street shall be 12.0; and

Bylaw 17973 April 24, 2017

- iii. Notwithstanding 4(a)(ii), the maximum Floor Area Ratio shall be 13.1 for the area bounded on the east by 100 Street, on the north by Jasper Avenue, on the south by Macdonald Drive and on the west by the north/south Lane and pedestrian Walkway.
- b. Building Height:
 - i. the maximum permitted Height shall not exceed 150 m;

Bylaw 16859 June 24, 2014

- ii. the maximum discretionary Height shall not exceed 200 m; and
- iii. where the maximum Height exceeds 150 m, the Development Officer shall ensure the design of the built form, its profile, sculpting, and detailing, as well as the quality of its material is such that it is a significant positive addition to the City's skyline.
- c. Building Setbacks:
 - i. Buildings shall have a front Setback between 1.5 to 2.5m, except that:

- A. the Setback on the north side of 103A Avenue between 97 and 101 Street shall be 10.0m;
- B. the Setback for properties fronting on the south side of 103A Avenue between 97 and 101 Street shall be 5.0m;
- C. the Setback for properties fronting on the south side of 104 Avenue between 101 and 103 Streets shall be 5.0m;
- D. the Setback from the front property line for all other buildings not covered by subsection b) and c) located west of 100 Street and south of 103A Avenue, and west of 101 Street and south of 104 Avenue shall have a zero to 2.5m front Setback:
- ii. Buildings shall be built to the side property lines; and
- iii. Notwithstanding the above, the Development Officer shall have regard for the existing block face Setback and consideration of the Urban Design Framework for Downtown Streets within the Capital City Downtown Plan, Bylaw 15200 in determination of the Setback.
- .. .

d.	A	menity Areas
Bylaw 17831 November 28, 2016		
	i.	A minimum amenity area of 3% of gross floor area of Residential Uses, to a maximum of 6% shall be required for buildings over 2000m2 to the satisfaction of the Development Officer. Amenity areas may include meeting rooms, fitness facilities, outdoor space, and shall be exempt from FAR calculations.
	ii.	Non-residential buildings on sites of less than 1350m ² shall not be required to provide Amenity Area.
Bylaw 17831 November 28, 2016		
		. Non-residential or mixed-Use buildings on sites greater than 1350m ² shall provide a minimum Amenity Area of 3% on the non-Residential Uses to a maximum of 6% of the development. Amenity Areas may include interior landscaped open spaces, arcades, atriums, plazas and gardens and shall be exempt from FAR calculations.
e.	V	ehicular Parking
Bylaw 17831 November 28, 2016		
	i.	Parking shall be in accordance with Section 54 of the Zoning Bylaw; except for conversions to Residential Uses where there is existing parking, additional parking shall not be required.
Bylaw 15735 June 20, 2011 Bylaw 16733 July 6, 2015		
f.	La	andscaping
	i.	Landscaping shall be in accordance with Section 55 of the Zoning

Bylaw, except that:

Bylaw 17672 June 27, 2016 Bylaw 17831 November 28, 2016

- A. Trees shall be provided in accordance with subsection 55.3. For development consisting of Residential Uses, the number of trees provided shall be one tree for each 25 m2 of any Yard at Grade.
- B. For tree requirements, only deciduous species shall be allowed on any Yard abutting a Public Roadway, other than a lane.
- g. Signs shall comply with the regulations found in Schedule 59F.

Bylaw 17403 October 19, 2015 Effective Date: February 1, 2016

- h. Urban Indoor Farms shall comply with Section 98 of this Bylaw.
- i. Urban Gardens shall comply with Section 98 of this Bylaw.

5. Urban Design Regulations

- a. Street Interface
 - i. Buildings shall reflect the street types identified in the Urban Design Framework for Downtown Streets within the Capital City Downtown Plan, Bylaw 15200, emphasizing specific boulevard treatments to enhance the pedestrian oriented character of the Commercial Cultural Core.
 - ii. Buildings shall be designed to accommodate Commercial Uses to strengthen the pedestrian oriented shopping area through the following:
 - A. The ground Storey shall have a minimum Height of 3.5m,
 - B. Architectural treatment of new developments and substantial renovations shall have windows on the front façade of the building at each storey, and the placement and type of windows shall allow viewing into the building,

C. Major shopping complexes and large-format stores over 2000m² shall contain smaller scale retail spaces with direct access to the street to maintain a rhythm of fine-grained retail establishments at Grade. All street level Commercial Uses that abut a street shall provide a primary direct access to the street,

- D. A minimum of 60% of street frontage for retail, services, and other Commercial Uses, and
- E. The geodetic elevation of the top of the floor on the level that is directly above Grade shall not exceed the geodetic elevation of the abutting public sidewalk by more than 0.3 m.

Bylaw 16733 July 6, 2015

Bylaw 17831 November 28, 2016

Bylaw 16733 July 6, 2015

	iii. The development of the abutting public realm shall be in accordance with the standards outlined in the Urban Design Framework for Downtown Streets within the Capital City Downtown Plan, Bylaw 15200.
	iv. Public Amenity Area
Bylaw 15735 June 20, 2011	A. Yards, including useable outdoor spaces, shall continue the public sidewalk paving materials, finish, and pattern. In addition, soft landscaping may be required at the Discretion of the Development Officer.
b.	Street Wall Design
Bylaw 17062	
July 6, 2015	 The building façade that comprises a portion of the Street Wall shall range in Height from 9m to 26m. The Development Officer may vary street wall Heights in consideration of the following:
	A. The visual, sun/shadowing, and other microclimatic impacts on adjacent residential development; and
	B. The recommendations, and mitigative measures specified in any required technical studies.
	ii. Infill developments shall ensure that the Height of the building façade or podium base is within 7m of the adjacent buildings façade or podium.
С.	Entrances and Corners
Bylaw 17831 November 28, 2016	i. Ground level retail Uses shall open to the street rather than an
Bylaw 16733 July 6, 2015 Bylaw 17831 November 28, 2016	internal atrium.
	 ii. In mixed-Use buildings, Residential Uses shall have access at Grade that is separate from the commercial premises.
	iii. Buildings at corners shall provide courtyards, major entry ways or distinctive architectural features consistent with the style of the building or influences on the other corners of the intersection to enhance pedestrian circulation and, where applicable, enhance axial views.
	iv. Buildings shall be designed and oriented to face the front property line with entrances that are clearly visible, except on double fronting streets where the building shall be designed to front both

d. Tower Floor Plate, Stepbacks, and Spacing

the street and the avenue.

i. Buildings greater than 26m in Height shall be allowed in the form of a podium plus Tower composition or other configuration that

ensures design treatments are compatible with the façades of adjacent buildings in the immediate area.

- ii. The mid-level of Towers shall employ building Stepback, Tower spacing and sculpting to reduce building mass and augment views, light and privacy.
 - A. Towers shall Stepback from the front podium wall a minimum of 4.5m.
 - B. The minimum space between non-residential Towers shall be 20m.
 - C. The minimum space between a residential Tower and any other Tower shall be 25 m.
 - D. The Development Officer may vary the Tower spacing in consideration of the following:
 - 1. The visual sun/shadowing, and other microclimatic impacts on adjacent residential development; and
 - 2. The recommendations, and mitigative measures specified in any required technical studies.
- iii. Towers, whether in the form of freestanding independent structures, or a number of associated structures within a complex shall be designed, oriented and constructed to maximize views, articulate the downtown skyline, and allow sunlight penetration at the street level, in public spaces, plazas, parks and amenity areas.
- iv. Developments less than 26m in Height on sites 700m² or less, may not be required to provide Floor Plate reduction.
- e. Building Façade, Materials, and Exterior Finishing
 - i. Building façades shall incorporate architectural design details or features that recognize the predominant urban character of the street, as identified in the Urban Design Framework for Downtown Streets within the Capital City Downtown Plan, Bylaw 15200.
 - ii. Building façades must be strongly articulated at regular increments to add variety, rhythm, and a human scaled dimension along the block face.
 - iii. Building design and façades shall incorporate treatments such as awnings, canopies, window openings, reveals, offsets, multiple entrances, arcades, columns, quality materials, interesting design, fenestrations, double Height entrances, parks, plazas, appropriate landscaping, colour, and other architectural features.
 - iv. Buildings shall emphasize horizontal and vertical elements as well as finer grain elements including windows, balconies, shadow lines and textures to distinguish between residential and non-residential buildings.
 - v. Building materials shall be sustainable, durable, high quality and appropriate for the development within the context of the Commercial Cultural Core district. The contextual fit, design,

proportion, quality, texture and application of various finishing materials shall be to the satisfaction of the Development Officer.

- vi. All exposed building facades shall have consistent and harmonious exterior finishing materials,
- vii. Infill developments shall be sensitive to the rhythm, articulation, design character, scale, façade and materials colours and textures of the block face.
- f. Roof Tops and Skyline Effects
 - i. The top level(s) of Towers shall contribute to the 'signature' of the building and the City's skyline through sculpting of the upper floors and roofs.
 - ii. Rooftops of Towers shall be designed with penthouses to accommodate mechanical penthouses, reduce the heat island effect, facilitate energy efficiency and contribute to a distinctive and unique Downtown skyline. The design of the roof may include a combination of green roofs, solar panels, patios, and public or private open spaces.
 - iii. All minor mechanical equipment on a roof of any building shall be concealed by screening in a manner compatible with the architectural character of the building, or concealed by incorporating it within the building.
 - iv. Wherever podium roofs are visible from adjacent developments, the development shall provide enhancements to improve rooftop aesthetics. Enhancements may include patios, gardens, green roofs or additional Amenity Area.

Bylaw 17832 November 28, 2016

v. The Tower Floor Plate(s) of the top 4 floors shall be reduced a further 10% to 15%, to the satisfaction of the Development Officer, through Stepbacks to create the articulation, visual interest, and reduced massing effects.

6. Additional Development Regulations for Specific Uses and Streets

Bylaw 16733 July 6, 2015 Bylaw 17488 January 25, 2016 a.

For new buildings, Residential Uses shall not exceed 90% of gross Floor Area and shall not be developed as stand-alone buildings or at grade.

Bylaw 16224 September 10, 2012

b. Notwithstanding the requirements of subsection 910.5(4)(a), Hotels shall be allowed an additional Floor Area Ratio of 4.0 where the Development Officer is satisfied that new developments fit within the urban context of the area and that adverse environmental impacts, such as sun shadow and wind are minimized.

910.6 (CMU) - COMMERCIAL MIXED-USE ZONE

1. General Purpose

Bylaw 16733 July 6, 2015

The purpose of this Zone is to provide a Zone for medium intensity development that accommodates a mix of predominantly commercial, office, institutional and business Uses as a secondary office commercial area while emphasizing retail activities, entertainment and service Uses at Grade. The intent is to accommodate the existing commercial development west of 109 Street; and to allow Conversion to residential and related Uses.

2. Permitted Uses

- a. Apartment Hotels
- b. Apartment Housing
- c. Bars and Neighbourhood Pubs, for less than 200 occupants and 240m2 of Public Space
- d. Business Support Services
- e. Child Care Services
- f. Commercial Schools
- g. Community Recreation Services
- h. Convenience Retail Stores
- i. General Retail Stores
- j. Government Services
- k. Health Services
- I. Hotels
- m. Indoor Participant Recreation Services
- n. Limited Contractor Services
- o. Major Alcohol Sales and Minor Alcohol Sales
- p. Major Home Based Business and Minor Home Based Business
- q. Minor Amusement Establishments
- r. Personal Service Shops
- s. Private Education Services and Public Education Services
- t. Private Clubs
- u. Professional, Financial and Office Support Services
- v. Public Libraries and Cultural Exhibits
- w. Religious Assembly
- x. Residential Sales Centre
- y. Restaurants

- z. Specialty Food Services
- aa. Spectator Entertainment Establishments

Bylaw 17403 October 19, 2015 Effective Date: February 1, 2016

- bb. Urban Gardens
- cc. Fascia On-premises Signs
- dd. Projecting On-premises Signs
- ee. Temporary On-premises Signs, not including portable signs

3. Discretionary Uses

- a. Auctioneering Establishments
- b. Bars and Neighbourhood Pubs, for more than 200 occupants or 240m2 of Public Space
- c. Carnivals
- d. Convenience Vehicle Rentals

Bylaw 16224 September 10, 2012

- e. Creation and Production Establishments
- f. Equipment Rentals
- g. Fleet Services
- h. Funeral, Cremation and Interment Services
- i. Live Work Units

Bylaw 15953 November 13, 2012

Lodging Houses

Bylaw 16224 September 10, 2012 k.

j.

- Media Studios
- I. Minor Impact Utility Services
- m. Minor Service Stations
- n. Mobile Catering Food Services
- o. Nightclubs
- p. Non-accessory Parking
- q. Outdoor Amusement Establishments
- r. Outdoor Participant Recreation Services
- s. Protective and Emergency Services

Bylaw 16224 September 10, 2012

- t. Secondhand Stores
- u. Spectator Sports Establishments

Bylaw 17403 October 19, 2015 Effective Date: February 1, 2016

v. Urban Indoor Farms

Bylaw 17901 March 6, 2017

- w. Urban Outdoor Farms
- x. Fascia Off-premises Signs
- y. Freestanding On-premises Signs

Bylaw 15892 October 11, 2011

- z. Major Digital Signs
- aa. Minor Digital Off-premises Signs
- bb. Minor Digital On-premises Off-premises Signs
- cc. Minor Digital On-premises Signs
- dd. Roof Off-premises Signs
- ee. Roof On-premises Signs

4. Development Regulations for Permitted and Discretionary Uses

The following regulations shall apply to Permitted and Discretionary Uses.

- a. Floor Area Ratio (FAR):
 - the maximum Floor Area Ratio east of 109 Street shall be 7.0. An additional Floor Area Ratio of 3.0 may be allowed where the Development Officer is satisfied that new developments are compatible with the urban context of the area and that adverse environmental impacts, such as sun shadow and wind are minimized. In such cases, the application shall be processed as a Class B application; and
 - ii. the maximum Floor Area Ratio west of 109 Street shall be 4.0.
- b. Building Height:
 - i. the maximum Height east of 109 Street and north of 100 Avenue shall be 70.0 m. An additional Height of 15m may be allowed where the Development Officer is satisfied that new developments are compatible with the urban context of the area and that adverse environmental impacts, such as sun shadow and wind are minimized. In such cases, the application shall be processed as a Class B application.

Bylaw 17062 July 6, 2015

ii. The maximum Height east of 109 Street and south of 100 Avenue shall not exceed 50m except that, for sites with an area over 3,716 m2 an additional Height of 10 m may be allowed where the Development Officer is satisfied that new developments are compatible with the urban context of the area and that adverse environmental impacts, such as sun shadow and wind are minimized. In such cases, the application shall be processed as a Class B application.

- iii. The maximum Height west of 109 Street shall be 20.0m.
- c. Building Setbacks:
 - i. Buildings shall have a front Setback of 1.5m, except that the front Setback shall be:
 - A. 1.5 to 4.0m along the east side of 109 Street;
 - B. 0.0m Setback along the west side of 109 Street; and
 - C. 3.0m along 108 Street, all to the satisfaction of the Development Officer.
 - ii. The Development Officer may allow building Setbacks up to 2.5 m to accommodate street related activities, such as sidewalk cafes, architectural features and Landscaping.
 - iii. Buildings shall be built to the side property lines; and
 - iv. Notwithstanding the above, the Development Officer shall have regard for the existing block face Setback and consideration of the Urban Design Framework for Downtown Streets within the Capital City Downtown Plan, Bylaw 15200 in determination of the front Setback.
- d. Amenity Areas:

Bylaw 17831 November 28, 2016

- i. An minimum amenity area of 3% of gross floor area of Residential Uses, to a maximum of 6%, shall be required for buildings over 2000m2 to the satisfaction of the Development Officer. Amenity areas may include meeting rooms, fitness facilities, outdoor space, and shall be exempt from FAR calculations. The Development Officer will review amenity area provision to ensure it meets the intent.
- ii. Non-residential buildings on sites of less than 1350m2 shall not be required to provide amenity area.
- iii. Non-residential or mixed-Use buildings on sites greater than 1350m2 shall provide a minimum amenity area of 3% on the non-Residential Uses, to a maximum of 6%. Amenity areas may include interior landscaped open spaces, arcades, atriums, plazas and gardens and shall be exempt from FAR calculations.
- iv. Developments on sites larger than 3000m2 shall provide:
 - A. An additional 5% of the site area developed as open space in the form of parks, plazas, atriums and publicly accessible spaces at Grade for the benefit of residents or tenants; and
 - B. In large developments, mid block breaks and access shall be provided to facilitate pedestrian access to other Walkways, laneway or interior courtyards.

Bylaw 16733 July 6, 2015

Bylaw 17973 April 24, 2017

	e.	Vehicular Parking
Bylaw 17831 November 28, 2	2016	 Parking shall be in accordance with Section 54 of the Zoning Bylaw except for conversions to Residential Uses where there is existing parking, additional parking shall not be required.
Bylaw 15735 June 20, 2011		
	f.	Landscaping
		 Landscaping shall be in accordance with Section 55 of the Zoning Bylaw, except that:
Bylaw 16733 July 6, 2015 Bylaw 17672 June 27, 2016 Bylaw 17831 November 28, 2	2016	
November 20, 2		A. Trees shall be provided in accordance with subsection 55.3. For development consisting of Residential Uses, the number of trees provided shall be one tree for each 25 m2 of any Yard at Grade; and
		B. For tree requirements, only deciduous species shall be allowed on any Yard abutting a Public Roadway, other than a lane.
	g.	Signs shall comply with the regulations found in Schedule 59F.

Bylaw 17403 October 19, 2015 Effective Date: February 1, 2016

- h. Urban Indoor Farms shall comply with Section 98 of this Bylaw.
- i. Urban Gardens shall comply with Section 98 of this Bylaw.

5. Urban Design Regulations

- a. Street Interface
 - i. Developments in this zone shall reflect the street types identified in the Urban Design Framework for Downtown Streets within the Capital City Downtown Plan, Bylaw 15200.

Bylaw 17831 November 28, 2016

- ii. Developments shall be designed to accommodate office, institutional, retail and service Uses to strengthen the area as a pedestrian oriented shopping area through the following:
 - A. The ground Storey shall have a minimum Height of 3.5m;
 - B. Buildings located along identified shopping streets shall provide and maintain a rhythm of fine-grained retail establishments with direct access to the street and contain numerous shop fronts, entrances, variety of textures and building materials to enhance the pedestrian environment;
 - C. A minimum of 50 % at Grade Frontage shall be developed for Commercial Uses; and

Bylaw 16733		
July 6, 2015		D. The geodetic elevation of the top of the floor on the level that is directly above Grade shall not exceed the geodetic elevation of the abutting public sidewalk by more than 0.3 m.
		 iii. The development of the abutting public realm shall be in accordance with the standards outlined in the Urban Design Framework for Downtown Streets within the Capital City Downtown Plan, Bylaw 15200.
Bylaw 15735 June 20, 2011		iv. Public Amenity Area
		 A. Yards, including useable outdoor spaces, shall continue the public sidewalk paving materials, finish, and pattern. In addition, soft landscaping may be required at the Discretion of the Development Officer.
	b.	Street Wall Design
		i. The building façade that comprises a portion of the Street Wall shall range in Height from 9m to 26m. This Height may be reduced at the discretion of the Development Officer to respect building Height proportionality or to accommodate podium gardens, restaurants/cafes or natural slope of the site.
Bylaw 16733		
July 6, 2015		ii. At Grade residential developments shall provide separate, individual access at Grade and feature identifiable doorways, landscaped terraces, pedestrian lighting, and patios. They shall ensure adequate privacy through the provision of screening and at least a 0.75m grade separation above the adjacent City sidewalk.
		iii. The building façade that comprises a portion of the Street Wall shall ensure that the Height of the building façade or podium base is within 7m of the adjacent block face.
		iv. The maximum building frontage for Sites abutting a commercial shopping street shall be 15.24 m or consistent with the building frontage of other Sites abutting the shopping street and, where the building frontage for Sites abutting the commercial shopping street exceeds 15.24 m or the consistent development pattern for the street, the front façade of the building shall be designed to break the appearance into 15.24 m sections or modules consistently sized with other buildings on the shopping street.
		v. All new development and major renovations shall create a pedestrian-friendly environment on the shopping street, which may include such things as entrance features, outdoor sitting areas, canopies, landscaping and other features that lend visual interest and a human scale to development along the street.

vi. Architectural treatment of new developments and substantial renovations shall ensure that each Storey has windows on the front façade of the building, and that the placement and type of windows

shall allow viewing into the building to promote a positive pedestrian-oriented shopping street.

- c. Entrances and Corners
 - i. On Corner Lots the façade treatment shall wrap around the side of the building to provide a consistent profile facing both public roadways.

Bylaw 16733 July 6, 2015 Bylaw 17831 November 28, 2016

Bylaw 17062 July 6, 2015

- ii. In mixed-Use buildings, Residential Uses shall have access at Grade that is separate from the commercial premises.
- iii. Commercial or institutional entrances shall address the street in a prominent manner.
- iv. Buildings at corners shall provide courtyards, major entryways or distinctive architectural features consistent with the building or Influences on the other corners of the Intersection to enhance pedestrian circulation and, where applicable, enhance axial views.
- v. Buildings shall be designed and oriented to face the front property line with entrances that are clearly visible, except on double fronting streets where the building shall be designed to front both the street and the avenue.
- d. Tower Floor Plate, Stepbacks, and Spacing
 - i. Towers, whether in the form of freestanding independent structures, or a number of associated structures within a complex shall be designed, oriented and constructed to maximize views, articulate the downtown skyline, and allow sunlight penetration at the street level, in public spaces, plazas, parks and amenity areas.
 - For buildings greater than 26m in Height, the maximum residential Floor Plates shall not exceed 900m², but in no case shall it exceed 80% of the podium floor plate, to the satisfaction of the Development Officer.
 - iii. Developments less than 26m may not be required to provide Floor Plate reduction.
 - iv. Developments taller than 26m shall be stepped back at least 3.0m from the front podium wall to maintain human scaled buildings and to allow for solar access at the sidewalk level.
 - v. The mid-level of Towers shall employ building setback, Tower spacing and sculpting to reduce building mass and augment views, light and privacy.
 - vi. The minimum space between Towers shall be 25m. The Development Officer may vary Tower spacing in consideration of the following:
 - A. The visual, sun/shadowing, and other microclimatic impacts on

adjacent residential development; and

- B. The recommendations, and mitigative measures specified in any required technical studies.
- vii. Towers on the south side of 100 Avenue and adjacent to 108 streets shall be narrower in width to accentuate views of the Legislature and promote sunlight penetration at the ground level, to the satisfaction of the Development Officer.
- e. Building Façade, Materials, and Exterior Finishing
 - i. Building façades shall incorporate architectural design details or features that recognize the predominant urban character of the Street, as identified in the Urban Design Framework for Downtown Streets within the Capital City Downtown Plan, Bylaw 15200.
 - ii. Building design and façade shall incorporate treatments such as awnings, canopies, window openings, reveals, offsets, multiple entrances, arcades, columns, quality materials, interesting design, fenestrations, double Height entrances, parks, plazas, appropriate landscaping, colour, and other architectural features.
 - iii. Buildings taller than 26m shall be allowed in the form of a podium plus Tower composition that ensures design treatments are compatible with the façades of adjacent, older institutional or historic buildings in the immediate area; and that maintain a human scale environment.
 - iv. Buildings shall emphasize the architectural treatment of the horizontal and vertical elements as well as finer grain elements such as windows, balconies, shadow lines and textures shall be used to distinguish residential buildings from office Towers.
 - v. All exposed building Tower faces shall have consistent and harmonious exterior finishing materials,
 - vi. Building materials must be sustainable, durable, high quality and appropriate for the development within the context of the Capital City District. The contextual fit, design, proportion, quality, texture and application of various finishing materials shall be to the satisfaction of the Development Officer.
 - vii. Infill developments shall be sensitive to the rhythm, articulation, design character, scale, façade and materials colours and textures of the block face.
- f. Roof Tops and Skyline Effects
 - i. For the area north of 100 Avenue, the following regulations shall apply:
 - A. The top level(s) of Towers shall contribute to the 'signature' of the building and the City's skyline through sculpting of the upper floors and roofs.
 - B. Rooftops of Towers shall be designed with penthouses to accommodate mechanical penthouses, reduce the heat island effect, facilitate energy efficiency and contribute to a distinctive and unique Downtown skyline. The design of the roof may

include a combination of green roofs, solar panels, patios, and public or private open spaces.

- C. All minor mechanical equipment on a roof of any building shall be concealed by screening in a manner compatible with the architectural character of the building, or concealed by incorporating it within the building.
- D. Wherever podium roofs are visible from adjacent developments, the development shall provide enhancements to improve rooftop aesthetics. Enhancements may include patios, gardens, green roofs or additional Amenity Area.
- E. The Tower Floor Plate(s) of the top 4 floors shall be reduced a further 10% to 15%, to the satisfaction of the development officer, through Stepbacks to create the articulation, visual interest, and reduced massing effects.
- ii. For the area south of 100 Avenue, the following regulations shall apply:
 - A. All mechanical equipment on a roof of any building shall be concealed by screening in a manor compatible with the architectural character of the building, or concealed by incorporating it within the building.
 - B. The roof design may include a combination of green roofs, solar panels, patios or private or public open spaces.

6. Additional Development Regulations for Specific Uses and Streets

Bylaw 17488 January 25, 2016 Bylaw 17831 November 28, 2016 a. For n

a. For new buildings, Residential Uses shall not exceed 85% of gross Floor Area in mixed-Use buildings.

Bylaw 16733 July 6, 2015

- b. Buildings fronting onto 109 Street and 100 Avenue shall provide at least 60% of at-Grade street frontage for retail and other commercial and service Uses.
- c. Business Frontage for establishments located at grade shall not exceed 30m along 109 Street and 100 Avenue.

Bylaw 16224 September 10, 2012 d.

Notwithstanding the requirements of subsection 910.6(4)(a), Hotels shall be allowed an additional Floor Area Ratio of 4.0 where the Development Officer is satisfied that new developments fit within the urban context of the area and that adverse environmental impacts, such as sun shadow and wind are minimized.

Bylaw 17062 July 6, 2015 Bylaw 17832 November 28, 2016 e.

Notwithstanding Section 11.3 and the requirements of subsection 910.6(4)(b) and having regard for 910.6(6)(e), additional Height may

be allowed to accommodate the additional Floor Area Ratio for Hotel Uses where the Development Office is satisfied that new developments fit within the urban context of the area and that adverse environmental impacts, such as sun shadow, wind and massing are minimized. In such cases, the application shall be processed as a Class B application.

910.7 (HA) - HERITAGE AREA ZONE

1. General Purpose

The purpose of this Zone is to establish a special heritage character Zone, in which the existing concentration of historical resources shall be preserved, rehabilitated and reused, and to ensure new developments are pedestrian friendly and compatible in scale, function, built form and design continuity with the historical, architectural and urban village character of the area.

2. Permitted Uses

- a. Apartment Hotels
- b. Apartment Housing
- c. Bars and Neighbourhood Pubs, for less than 100 occupants and 120 m2 of Public Space
- d. Business Support Services
- e. Child Care Services
- f. Commercial Schools
- g. Community Recreation Services
- h. Convenience Retail Stores
- i. Government Services
- j. Hotels
- k. Household Repair Services
- I. Indoor Participant Recreation Services
- m. Limited Contractor Services
- n. Live Work Units

Bylaw 15953 November 13, 2012

- o. Lodging Houses
- p. Minor Alcohol Sales
- q. Minor Amusement Establishments
- r. Minor Home Based Business and Major Home Based Business
- s. Personal Service Shops
- t. Public Education Services and Private Education Services

- u. Professional, Financial and Office Support Services
- v. Public Libraries and Cultural Exhibits
- w. Religious Assembly
- x. Residential Sales Centre
- y. Restaurants, for less than 100 occupants and 120 m2 of Public Space
- z. Row Housing
- aa. Specialty Food Services, for less than 100 occupants and 120 m2 of Public Space
- bb. Stacked Row Housing

Bylaw 17901 March 6, 2017

cc. Urban Gardens

3. Discretionary Uses

- a. Auctioneering Establishments
- b. Bars and Neighbourhood Pubs, for more than 100 occupants and 120 m2 of Public Space
- c. Carnivals
- d. Convenience Vehicle Rentals

Bylaw 16224 September 10, 2012

e. Creation and Production Establishments

Bylaw 17831 November 28, 2016

- f. Fascia On-premises Signs
- g. Flea Markets
- h. Fleet Services, limited to the area north of 103 Avenue and east of the north-south lane east of 104 Street
- i. Fraternity and Sorority Housing
- j. General Retail Stores
- k. Group Homes
- I. Health Services
- m. Minor Impact Utility Services

Bylaw 16224 September 10, 2012

- n. Media Studios
- o. Nightclubs, but not to exceed 200 occupants and 240 m2 of Public Space, if the Site is adjacent to or across a Lane from a Site zoned residential
- p. Non-accessory Parking

Bylaw 16224 September 10, 2012

- q. Pawn Stores
- r. Private Clubs
- s. Protective and Emergency Services
- t. Restaurants, for more than 100 occupants and 120 m2 of Public Space

Bylaw 16224 September 10, 2012

- u. Secondhand Stores
- v. Specialty Food Services, for more than 100 occupants and 120 m2 of Public Space
- w. Temporary Shelter Services

Bylaw 17403 October 19, 2015 Effective Date: February 1, 2016

x. Urban Indoor Farms

Bylaw 17901 March 6, 2017

- y. Urban Outdoor Farms
- z. Veterinary Services
- aa. Warehouse Sales
- bb. Projecting On-premises Signs

Bylaw 17831 November 28, 2016

cc. Temporary On-premises Signs

4. Development Regulations

The following regulations shall apply to Permitted and Discretionary Uses.

- a. Floor Area Ratio (FAR):
 - i. the maximum Floor Area Ratio north of 102 Avenue shall be 8.0; and
 - ii. the maximum Floor Area Ratio south of 102 Avenue shall be 10.0.
- b. Building Height:

Bylaw 16859 June 24, 2014

- i. the maximum Height shall not exceed 115.0 m.
- c. Setbacks:
 - buildings shall be built to the front and side property lines. The Development Officer, in consultation with the Heritage Officer, may allow building Setbacks up to 2.5 m to accommodate street related activities such as sidewalk cafes, architectural features and Landscaping that contribute to the historical character of the area. The Development Officer may allow a building Setback of 3.0 m for

residential buildings and may allow the required Private Outdoor Amenity Area to be within the 3.0 m building Setback.

- d. Amenity Areas:
 - a minimum Amenity Area of 3% of the non-residential Floor Area shall be provided and such Amenity Area shall be exempted from Floor Area calculations to a maximum of 6% of the Floor Area of the development. Such Amenity Areas may include courtyards, interior landscaped open space, arcades, plazas, atriums and seating areas;
 - ii. non-residential buildings of less than 1,394 m2 shall not be required to provide the 3% Amenity Area; and
 - iii. Amenity Area for Apartment Housing shall not be required.
- e. Vehicular Parking
 - i. Parking shall be in accordance with Section 54 of the Zoning Bylaw except additional parking shall not be required when existing and designated historical buildings are being rehabilitated or converted to Residential Uses.

Bylaw 15735 June 20, 2011

f.

Landscaping

- i. Landscaping shall be in accordance with Section 55 of the Zoning Bylaw, except that:
 - A. Trees shall be provided in accordance with subsection 55.3. For development consisting of Residential Uses, the number of trees provided shall be one tree for each 25 m2 of any Yard at Grade; and
 - B. For tree requirements, only deciduous species shall be allowed on any Yard abutting a Public Roadway, other than a lane.
- g. Signs shall comply with the regulations found in Schedule 59H.

Bylaw 17831 November 28, 2016

> h. For all Sign applications, the Development Officer, in consultation with the Heritage Planner, shall review the application in context with the surrounding development, such as, but not limited to, the architectural theme of the area; any historic designations; the requirements of any Statutory Plan; and any streetscape improvements. The Development Officer may require revisions to the application to mitigate the impact of a proposed Sign, and may refuse an application for a Development Permit that adversely impacts the built environment.

Bylaw 16733 July 6, 2015 Bylaw 17672 June 27, 2016 Bylaw 17831 November 28, 2016

Bylaw 15953 November 13, 2	012	
November 13, 2	i.	Fraternity and Sorority Housing, Limited Group Homes, Group Homes, and Lodging Houses shall comply with Section 96 of this Bylaw.
Bylaw 17403 October 19, 201 Effective Date: 1		1, 2016
	j.	Urban Indoor Farms shall comply with Section 98 of this Bylaw.
5.	Urba	n Design Regulations
	a.	Street Interface
		i. Public Amenity Area
Bylaw 15735 June 20, 2011		
		A. Yards, including useable outdoor spaces, shall continue the public sidewalk paving materials, finish, and pattern. In addition, soft landscaping may be required at the Discretion of the Development Officer.
Bylaw 15735 June 20, 2011		
	b.	Tower Floor Plate, Stepbacks, and Spacing
		 Building Setback, Tower spacing and sculpting shall be used to reduce building mass and augment views, light and privacy.
Bylaw 17062 July 6, 2015		
541y 0, 2010		A. For buildings greater than 20m in Height, the maximum residential Floor Plate shall not exceed 900m ² , but in no case shall it exceed 80% of the podium Floor Plate, to the satisfaction of the Development Officer.
		B. Towers Stepback from the Street Wall shall be a minimum of 4.5m.
		C. The minimum space between Towers shall be 25m. The Development Officer may vary the Tower spacing in consideration of the following:
		 The visual, sun/shadowing, and other microclimatic impacts on adjacent residential development; and
		The recommendations, and mitigative measures specified in any required technical studies.
	C.	Roof Tops and Skyline Effects
		 The top level(s) of Towers shall contribute to the 'signature' of the building and the City's skyline through sculpting of the upper floors and roofs.
		ii. Rooftops of Towers shall be designed with penthouses to accommodate mechanical penthouses, reduce the heat island effect, facilitate energy efficiency and contribute to a distinctive and unique Downtown skyline. The design of the roof may include a combination of green roofs, solar panels, patios, or public or private open spaces.

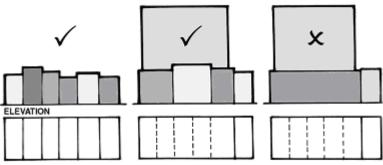
- iii. All minor mechanical equipment on a roof of any building shall be concealed by screening in a manner compatible with the architectural character of the building, or concealed by incorporating it within the building.
- iv. Wherever podium roofs are visible from adjacent developments, the development shall provide enhancements to improve rooftop aesthetics. Enhancements may include patios, gardens, green roofs or additional Amenity Area.

Bylaw 17832 November 28, 2016

- v. The Tower Floor Plate(s) of the top 4 floors shall be reduced a further 10% to 15%, to the satisfaction of the Development Officer, through Stepbacks to create the articulation, visual interest, and reduced massing effects.
- d. Other Regulations
 - New buildings or additions shall recognize the scale, architecture and the built form of the existing historical structures within the general area, particularly those on the same block face. Developments on larger consolidated parcels should break up their façades facing public roadways to be reflective of the original plot widths or widths of the surrounding historic warehouses.

Explanatory Note

Buildings that are designed with regard for, or to recognize, the scale, architecture and general characteristics of the surrounding built form - so that they fit into the physical landscape around them - contribute to the overall good urban design of the community. The following graphic representation provides a possible conceptual application of this regulation for interpretive purposes.

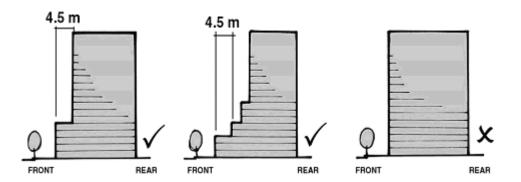


ORIGINAL PLOT WIDTHS

ii. Any front elevation abutting a public roadway other than a lane shall be no greater than 5 Storeys or 20.0 m in Height. Any portion of the building Height greater than this shall be stepped back from the property line. Any buildings taller than 5 Storeys shall have a minimum of 3 Storeys where the building façade is built to the property line abutting the street. The Development Officer may allow a greater building Height and number of podium Storeys for the podium provided that the Height fits contextually with adjacent buildings.

Explanatory Note

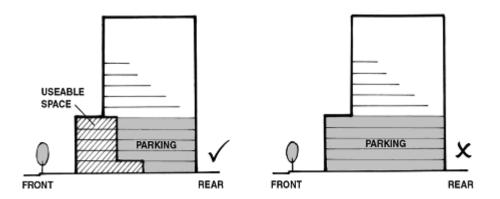
A 4.5 m Setback between the front of the building and upper building Storeys is a common technique used to reduce the perceived mass of a building and promote the pedestrian scale of the street. The following graphic representation provides a possible conceptual application of this regulation for interpretive purposes.



- iii. No portion of an above Grade Parking Garage on the ground (first) floor shall be allowed for a minimum depth of 10.0 m from any building façade facing a public roadway, other than a lane.
- iv. No portion of an above Grade Parking Garage above the ground (first) floor up to 5 Storeys shall be allowed for a minimum depth of 6.0 m from any building façade facing a public roadway, other than a lane.

Explanatory Note

Community identity, stability of ownership, and residential character all require that a relationship be developed between residents, businesses, and the neighbourhood. Minimum setbacks for useable space, separating above-ground parking from the front of a building, provides an opportunity for a range of building uses that bind people more fully to the community and thereby contribute to the character and identity of an area. The following graphic representation provides a possible conceptual application of these regulations [iii) and iv)] for interpretive purposes.



Bylaw 16733 July 6, 2015

- v. The geodetic elevation of the floor that is directly above Grade shall not exceed the geodetic elevation of the abutting public sidewalk by more than 0.75 m, for a minimum of 80% of the building Frontage.
- vi. Balconies shall not be allowed within the first 5 Storeys of a building on those portions of the building facing a public roadway, other than a lane.

Explanatory Note

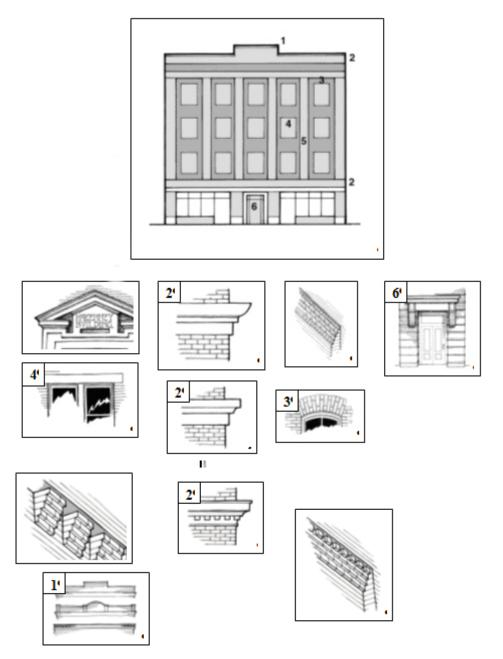
The building façade is pronounced by not allowing balconies to break up and obscure building features and the building fits in to the surrounding urban fabric. The following graphic representation provides a possible conceptual application of this regulation for interpretive purposes.



- e. Architectural Treatment:
 - i. The building shall include the following design elements to reduce the perceived mass and add architectural interest. These requirements shall apply consistently to all building façades within the first 5 Storeys or 20.0 m that face a public roadway, other than a lane:
 - A. All exposed building façades shall be architecturally treated to create a unified building exterior; and
 - B. Building façades shall incorporate architectural design details or features that recognize the heritage character of the area.

Explanatory Note

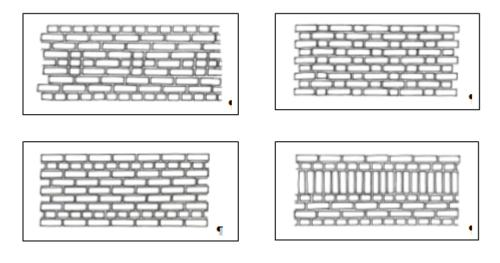
Architectural detailing includes such features as those shown below. The following graphic representations provide possible conceptual applications of this regulation for interpretive purposes.



ii. Brick shall be used as the predominant cladding material (more than 50% of the exterior cladding excluding windows and entrances) within the first 5 Storeys or 20.0 m of a new building.

Explanatory Note


Brick is a high quality building material that creates a range of texture and pattern that helps add architectural interest to a building. Different configurations of brick work are employed to add unique character to buildings. The following graphic representations provide possible conceptual applications of this regulation for interpretive purposes.



iii. The architectural treatment of the building up to the first 5 Storeys or 20.0 m shall adhere to the general alignment of the horizontal elements and vertical elements of the adjacent buildings along the same block face.

Explanatory Note

Horizontal and vertical building elements combine to create rhythm to the street and interest in the built form. The following graphic representations provide possible conceptual applications of this regulation for interpretive purposes.



All new buildings shall establish a unique building architecture that recognizes the historic character of the area but is not a duplication of surrounding buildings subject to the (HA) Heritage Area Zone regulations.

6. Additional Development Regulations for Specific Uses and Streets

- a. Fleet Services Use shall be allowed only in the form of an enclosed building.
- b. Non-accessory surface parking lots shall provide a minimum 2.0 m landscaped Setback from any property line abutting a public roadway and Lane in addition to the Landscaping requirements set forth in Section 55 of the Zoning Bylaw.

Bylaw 16224 September 10, 2012 Bylaw 17831 November 28, 2016

c. Notwithstanding the requirements of subsection 910.7(4)(a), for new buildings, Residential Uses and Hotels shall be allowed an additional Floor Area Ratio of 4.0 where the Development Officer is satisfied that new developments fit within the urban context of the area and that adverse environmental impacts such as sun shadow and wind are minimized.

Bylaw 17062 July 6, 2015 Bylaw 17831 November 28, 2016 Bylaw 17832 November 28, 2016 d.

Notwithstanding Section 11.3 and the requirements of subsection 910.7(4)(b) and having regard for 910.7(6)(d), additional Height may be allowed to accommodate the additional Floor Area Ratio for Residential Uses and Hotels where the Development Officer is satisfied that new developments fit within the urban context of the area and that adverse environmental impacts, such as sun shadow, wind and massing are minimized. In such cases, the application shall be processed as a Class B application.

910.8 (HDR) - HIGH DENSITY RESIDENTIAL ZONE

1. General Purpose

Bylaw 17831 November 28, 2016

> The purpose of this Zone is to accommodate high density housing with minor local Commercial Uses in a predominantly residential environment and to support the concept of a livable urban village with a strong sense of identity and place, where community activities and amenities are focused on a neighbourhood main street.

2. Permitted Uses

- a. Apartment Hotels
- b. Apartment Housing
- c. Child Care Services

Bylaw 15953 November 13, 2012 d.

Group Homes

e. Live Work Units

Bylaw 15953 November 13, 2012 f.

- Lodging Houses
- g. Minor Home Based Business
- h. Residential Sales Centre
- i. Row Housing

Bylaw 17403 October 19, 2015 Effective Date: February 1, 2016

- j. Urban Farms
- k. Fascia On-premises Signs
- I. Projecting On-premises Signs

3. Discretionary Uses

- a. Convenience Retail Stores
- b. Duplex Housing
- c. Garage Suites
- d. Garden Suites

Bylaw 15953

November 13, 2012

- e. Major Home Based Business
- f. Personal Service Shops
- g. Professional, Financial and Office Support Services
- h. Religious Assembly
- i. Secondary Suites
- j. Semi-detached Housing
- k. Single Detached Housing
- I. Freestanding On-premises Signs, in a location where such Signs lawfully existed as of the Effective Date of this Bylaw.

Bylaw 17901 March 6, 2017

m.

Urban Indoor Farms

Urban Outdoor Farms

Bylaw 17901
March 6, 2017
n.
Bylaw 15892
October 11, 2011

- n. Minor Digital Off-premises Signs, in a location where such Signs lawfully existed as of the effective date of Bylaw 15892
- o. Minor Digital On-premises Off-premises Signs, in a location where such Signs lawfully existed as of the effective date of Bylaw 15892
- p. Minor Digital On-premises Signs, in a location where such Signs

lawfully existed as of the effective date of Bylaw 15892

q. Temporary On-premises Signs

4. Development Regulations

The following regulations shall apply to Permitted and Discretionary Uses.

- a. Site Area
 - i. The minimum Site area for buildings shorter than 26m in Height shall be 600 m²;
 - ii. The minimum Site area for buildings taller than 26m in Height shall be 800 m²; and
 - iii. Notwithstanding the above, smaller sites may be developed at the discretion of the Development Officer, provided the general intent of the zone and sub-area are met in terms of land use, building design and amenity provisions.
- b. Floor Area Ratio (FAR):
 - i. the maximum total Floor Area Ratio for all combined Uses shall be 4.5;
 - ii. the maximum Floor Area Ratio for Residential Uses shall be 4.0; and
 - iii. the maximum Floor Area Ratio for non-residential Uses shall be 0.5.
- c. Residential Density
 - i. For Sites greater than 1350 m2 the maximum Density shall be 500 dwellings/ha; and
 - ii. For Sites less than 1350 m2 the maximum Density shall be 370 Dwellings/ha.
- d. Building Height:

Bylaw 17062 July 6, 2015

i. The maximum Height shall not exceed 50m except that, for sites with an area over 3,716 m2 an additional Height of 10 m may be allowed where the Development Officer is satisfied that new developments are compatible within the urban context of the area and that adverse environmental impacts, such as sun shadow and wind are minimized. In such cases, the application shall be processed as a Class B application.

Bylaw 15735 June 20, 2011

- e. Setbacks
 - i. the minimum Front Setback shall be 3.0 m, except that buildings fronting onto 99 Avenue and 104 Street (the "local main street") shall not require a Front Setback;
 - ii. the maximum Front Setback shall be 4 m;
 - iii. the minimum Rear Setback shall be 3 m;

	iv. the minimum Side Setback shall be 1.0 m per Storey, to a maximum of 6.0 m, except that a total of at least 2.0 m shall be provided in all cases. A Side Setback shall be not less than 4.5 m when it abuts a flanking public roadway other than a Lane; and
	 notwithstanding the above, the Development Officer shall have regard for the existing block face Setback and consideration of the Urban Design Framework for Downtown Streets within the Capital City Downtown Plan, Bylaw 15200 in determination of the Setback.
	 vi. notwithstanding the above, a minimum Setback of 4.0 m shall be provided abutting 105 Street.
f.	Amenity Areas
Bylaw 17831 November 28, 2016	
	i. An minimum amenity area of 3% of gross floor area of Residential Uses, to a maximum of 6% shall be required for buildings over 2000m2 to the satisfaction of the Development Officer, but in no case shall the Amenity area be less than 6 m2 per unit. Amenity areas may include meeting rooms, fitness facilities, outdoor space, balconies, and shall be exempt from FAR calculations. The Development Officer will review amenity area provision to ensure it meets the intent.
Bylaw 16733 July 6, 2015	
July 0, 2013	A minimum Private Outdoor Amenity Area of 15m² per dwelling shall be provided where any part of the dwelling unit is contained at Grade.
Bylaw 16733	
July 6, 2015	iii. Developments shorter than 26m on sites 700m2 or less, shall be designed to provide common outdoor open space at Grade, podium level or roof level and shall have a minimum amenity area of 45m2.
g.	Vehicular Parking
	 Parking shall be in accordance with Section 54 of the Zoning Bylaw; except where:
	 A. Additional parking shall not be required for Conversions to Residential Uses; and
Bylaw 16733 July 6, 2015	
Suly 0, 2013	B. Visitor parking may be provided at Grade located at the rear of buildings and accessed from abutting lanes.
Bylaw 15735 June 20, 2011	
h.	Landscaping
	 Landscaping shall be in accordance with Section 55 of the Zoning Bylaw, except that:

Bylaw 16733 July 6, 2015 Bylaw 17831 November 28, 2016

- A. Trees shall be provided in accordance with subsection 55.8. For development consisting of Residential Uses, the number of trees provided shall be one tree for each 25 m2 of any Yard at Grade; and
- B. For tree requirements, only deciduous species shall be allowed on any Yard a Public Roadway, other than a lane.
- i. Signs shall comply with the regulations found in Schedule 59B.

Bylaw 17403 October 19, 2015 Effective Date: February 1, 2016

j. Urban Gardens shall comply with Section 98 of this Bylaw.

5. Urban Design Regulations

a. Street Interface

i.	Developments in this zone shall incorporate the street
	characteristics outlined in the Urban Design Framework for
	Downtown Streets within the Capital City Downtown Plan, Bylaw
	15200, emphasizing the residential character of the
	neighbourhood.

- ii. Along 99 Avenue and 104 Street, developments shall:
 - A. Provide a minimum ground floor Height of 3.5m;

Bylaw 17831 November 28, 2016

Bylaw 16733 July 6, 2015 Bylaw 17831 November 28, 2016

- B. Accommodate the conversion of smaller scale developments to pedestrian oriented retail Uses such as small restaurants, cafes, specialty retail and design oriented establishments; and
- C. For non-Residential Uses, the geodetic elevation of the top of the floor on the level that is directly above Grade shall not exceed the geodetic elevation of the abutting public sidewalk by more than 0.3 m.
- iii. Public Amenity Area

Bylaw 15735 June 20, 2011

- A. Yards, including useable outdoor spaces, shall continue the public sidewalk paving materials, finish, and pattern. In addition, soft landscaping may be required at the Discretion of the Development Officer.
- b. Street Wall Design

Bylaw 17831 November 28, 2016		
November 28, 2016	i.	The Height of the building façade that comprises a portion of the Street Wall shall not exceed 20m, and may be composed of townhouses, stacked town houses, apartment units or non- Residential Uses, or parkade.
	ii.	Ground oriented dwellings shall feature identifiable doorways, landscaped terraces, pedestrian lighting and patios.
С.	Ent	trances and Corners
Bylaw 17831 November 28, 2016	i.	In mixed-Use buildings, residential entrances shall be designed separately from commercial or institutional entrances and address the street in a prominent manner.
Bylaw 16733		
July 6, 2015	ii.	At Grade residential developments shall provide separate, individual access at Grade and feature identifiable doorways, landscaped terraces, pedestrian lighting, and patios. To ensure adequate privacy, the applicant shall provide screening to indicate separate individual access to each unit.
Bylaw 16733		
July 6, 2015	iii.	The geodetic elevation of the floor that is directly above Grade shall be greater than the geodetic elevation of the abutting public sidewalk by at least 0.75 m.
d.	То	wer Floor Plate, Stepbacks, and Spacing
	i.	Towers, whether in the form of freestanding independent structures, or a number of associated structures within a complex shall be designed, oriented and constructed to foster the residential character of the neighbourhood, articulate the Downtown skyline and, maximize views as well as sunlight penetration in public spaces, plazas, parks and amenity areas.
	ii.	The mid-level of Towers shall employ building stepback, Tower spacing and sculpting to reduce building mass and augment views, light and privacy.
		A. Towers shall Stepback from the front podium wall a minimum of 3.0m.
		B. The portion of the Tower which is greater than 20m in Height, is limited to a maximum Floor Plate of 900 m2, but in no case shall exceed 80% of the podium Floor Plate, to the satisfaction of the Development Officer.
		C. The minimum space between Towers shall be 25m. The Development Officer may vary Tower spacing in consideration of the following:
		 The visual, sun/shadowing, and other microclimatic impacts on adjacent residential development; and
		2. The recommendations, and mitigative measures specified in

any required technical studies.

- e. Building Façade, Materials, and Exterior Finishing
 - The lower portion of the façades of buildings, including bases and podiums must be strongly articulated at regular increments to add variety, rhythm and a human scaled dimension along the street. This may include:
 - A. The provision of awnings, canopies, window openings, reveals, offsets, multiple entrances arcades, columns, pilasters, materials and colour or other architectural features; and
 - B. The provision of quality materials, interesting design, fenestrations, inviting entrances and superior landscaping.
 - ii. All exposed building faces shall have consistent and harmonious exterior finishing materials.
 - iii. Building materials must be sustainable, timeless, durable, high quality and appropriate for the development within the context of the urban sub-area. The contextual fit, design, proportion, quality, texture and application of various finishing materials shall be as determined by Development Officer.
 - iv. Building materials on the lower floors of mid and high rise developments and along secondary commercial streets shall be used so as to improve visual quality and permeability of the building.

Bylaw 17831 November 28, 2016

- v. Residential and mixed-Use infill developments shall transition to and be compatible with the design character, scale, façade and materials of adjacent buildings within the Block.
- f. Roof Tops
 - i. All mechanical equipment on a roof of any building shall be concealed by screening in a manor compatible with the architectural character of the building, or concealed by incorporating it within the building.
 - ii. The roof design may include a combination of green roofs, solar panels, patios or private or public open spaces.
- g. Public Spaces
 - i. Developments shall provide 5% of the site area as open space in the form of atriums and communal open spaces for the benefit of residents or tenants.

Bylaw 15735 June 20, 2011 Bylaw 16733 July 6, 2015

 A Public Space, in the form of a park, plaza furnishings and location of art, seating areas and other amenities at Grade shall be complementary to the adjacent streetscape and be visually and physically accessible to the public to the satisfaction of the Development Officer. The Public Space may be located within any Yard.

Bylaw 17403 October 19, 2015 Effective Date: February 1, 2016

h. Urban Outdoor Farms shall comply with Section 98 of this Bylaw.

6. Additional Development Regulations for Specific Uses and Streets

Bylaw 17831 November 28, 2016

a. Personal Service Shops, Convenience Retail Stores and Professional, Financial and Office Support Services shall not be in any free standing structure and shall not be developed above the second floor, except in the case of Conversion of Dwellings to non-Residential Uses adjacent to 99 Avenue and 104 Street.

Bylaw 16224 September 10, 2012

- b. Any Setback abutting a public roadway, other than a lane, may require an additional landscaping at the discretion of the Development Officer.
- c. The Development Officer shall ensure that the streetscape designs adjacent to 105 Street and 97 Avenue shall provide design measures to reduce the environmental impacts of higher levels of vehicular traffic on the pedestrian experience.

910.9 (JAMSC) – JASPER AVENUE MAIN STREET COMMERCIAL ZONE

1. General Purpose

Bylaw 16733 July 6, 2015

The purpose of this Zone is to provide a Zone that accommodates at-Grade, predominantly retail commercial, office and service Uses suitable for the Downtown's Main Street, Jasper Avenue, and to ensure that infill developments and the retrofitting and preservation of historical and older buildings incorporate human scale design characteristics to enhance a revitalized, dynamic Main Street atmosphere.

2. Permitted Uses

- a. Apartment Hotels
- b. Apartment Housing
- c. Bars and Neighbourhood Pubs, for less than 200 occupants and 240m2 of Public Space
- d. Business Support Services
- e. Child Care Services
- f. Commercial Schools
- g. Community Recreation Services
- h. Convenience Retail Stores
- i. General Retail Stores
- j. Government Services

- k. Health Services
- I. Hotels
- m. Indoor Participant Recreation Services
- n. Major Alcohol Sales and Minor Alcohol Sales
- o. Major Amusement Establishments and Minor Amusement Establishments
- p. Major Home Based Business and Minor Home Based Business

Bylaw 16224 September 10, 2012

- q. Media Studios
- r. Personal Service Shops
- s. Private Clubs
- t. Professional, Financial and Office Support Services
- u. Private Education Services and Public Education Services
- v. Public Libraries and Cultural Exhibits
- w. Religious Assembly
- x. Residential Sales Centre
- y. Restaurants
- z. Spectator Entertainment Establishments
- aa. Specialty Food Services

Bylaw 17901 March 6, 2017

bb. Urban Gardens

Bylaw 17403 October 19, 2015 Effective Date: February 1, 2016 Bylaw 17901 March 6, 2017

- cc. Fascia On-premises Signs
- dd. Projecting On-premises Signs
- ee. Temporary On-premises Signs, not including portable signs

3. Discretionary Uses

a. Auctioneering Establishments

Bylaw 16733 July 6, 2015

- b. Automotive and Minor Recreation Vehicle Sales/Rentals, within an enclosed building.
- c. Bars and Neighbourhood Pubs, for more than 200 occupants and 240m2 of Public Space
- d. Carnivals
- e. Convenience Vehicle Rentals

Bylaw 16224 September 10, 2	012	
	f.	Creation and Production Establishments
	g.	Equipment Rentals
	h.	Household Repair Services
	i.	Limited Contractor Services
Bylaw 15953 November 13, 20	012	
	j.	Lodging Houses
	k.	Minor Impact Utility Services
	I.	Mobile Catering Food Services
	m.	Nightclubs
	n.	Non-accessory Parking
Bylaw 16224 September 10, 2	012	
	0.	Pawn Stores
	p.	Protective and Emergency Services
Bylaw 16224 September 10, 2012		
	q.	Secondhand Stores
	r.	Warehouse Sales
Bylaw 17901 March 6, 2017		
	S.	Urban Indoor Farms
Bylaw 17901 March 6, 2017		
	t.	Urban Outdoor Farms
	u.	Fascia Off-premises Signs
	V.	Freestanding On-premises Signs
Bylaw 15892 October 11, 2013	1	
	W.	Major Digital Signs
	Х.	Minor Digital Off-premises Signs
	у.	Minor Digital On-premises Off-premises Signs
	Ζ.	Minor Digital On-premises Signs
	aa.	Roof Off-premises Signs
	bb.	Roof On-premises Signs
4.	Devel	opment Regulations
	The fo	llowing regulations shall apply to Permitted and Discretionary Uses.

a. Floor Area Ratio:

- i. the maximum Floor Area Ratio shall be 7.0. An additional Floor Area Ratio of 3.0 may be allowed where the Development Officer is satisfied that new developments are compatible within the urban context of the area and that adverse environmental impacts, such as sun shadow and wind are minimized. In such cases, the application shall be processed as a Class B application.
- b. Building Height:
 - i. the maximum Height shall be 70m. An additional Height of 15m may be allowed where the Development Officer is satisfied that new developments are compatible within the urban context of the area and that adverse environmental impacts, such as sun shadow and wind are minimized. In such cases, the application shall be processed as a Class B application.
- c. Buildings Setbacks:
 - i. Buildings abutting Jasper Avenue shall have a front Setback of zero to 2.5m;
 - Buildings abutting 109 Street shall be have a Setback of 1.5 to 4.0m;
 - iii. Buildings abutting 108 Street shall have a Setback of 3.0 to 4.5m;
 - iv. Buildings abutting all other streets shall have a Setback of zero to 2.5m;
 - v. Buildings shall be built to the side property lines; and
 - vi. Notwithstanding the above, the Development Officer shall have regard for the existing block face Setback and consideration of the Urban Design Framework for Downtown Streets in determination of the Setback.
- d. Amenity Areas
 - i. For Residential Uses, a minimum amenity area of 3% of gross floor area, to a maximum of 6% shall be required for buildings over 2000m2 to the satisfaction of the Development Officer. Amenity areas may include meeting rooms, fitness facilities, outdoor space, balconies and shall be exempt from FAR calculations. The Development Officer will review amenity area provision to ensure it meets the intent.

Bylaw 17831 November 28, 2016

- ii. Non-Residential Buildings on sites of less than 1350m2 shall not be required to provide Amenity Area.
- iii. Non-Residential or mixed-Use buildings on sites greater than 1350m2 shall provide a minimum amenity area of 3% on the nonresidential uses, to a maximum of 6%. Such Amenity Area may include interior landscaped open spaces, arcades, atriums, plazas and gardens and shall be exempt from FAR calculations.

Bylaw 15735 June 20, 2011

e. Landscaping

i. Landscaping shall be in accordance with Section 55 of the Zoning Bylaw, except that:

Bylaw 16733 July 6, 2015 Bylaw 17831 November 28, 2016

- A. Trees shall be provided in accordance with subsection 55.8. For development consisting of Residential Uses, the number of trees provided shall be one tree for each 25 m2 of any Yard at Grade; and
- B. For tree requirements, only deciduous species shall be allowed on any Yard abutting a Public Roadway, other than a lane.
- f. Signs shall comply with the regulations found in Schedule 59F.

5. Urban Design Regulations

- a. Street Interface
 - i. Developments in this zone shall reflect the requirements outlined in the Urban Design Framework for Downtown Streets within the Capital City Downtown Plan, Bylaw 15200, emphasizing specific boulevard treatments to enhance the pedestrian oriented character of Jasper Avenue.
 - ii. Developments shall provide multiple points of interaction in the form of doorways, operable windows, and large display windows to facilitate pedestrian interaction.

Bylaw 17831 November 28, 2016

Bylaw 17831 November 28, 2016

Bylaw 16733 July 6, 2015

- iii. Developments shall provide the opportunity for street fronting convenience retail and service Uses to strengthen Jasper Avenue and abutting side Streets as a pedestrian oriented shopping area through the following:
 - A. The ground Storey shall have a minimum Height of 3.5m;
 - B. Allowing conversions of large scale developments to pedestrian oriented retail Uses such as small restaurants, cafes, specialty retail and design oriented establishments;
 - C. Providing, for larger developments over 1,860m², smaller scale retail spaces to maintain a rhythm of fine-grained retail establishments at Grade. All street level Commercial Uses that abut a Public Roadway, other than a lane, shall provide a primary direct access to the street;

Bylaw 17831 November 28, 2016

> D. Providing Continuous ground-level retail and commercial Uses using a perceived pattern of small shop frontages no more than 32 m in width at street level; and

Bylaw 16733 July 6, 2015	
54,y 0, 2010	E. The geodetic elevation of the top of the floor on the level that is directly above Grade shall not exceed the geodetic elevation of the abutting public sidewalk by more than 0.3 m.
	iv. Public Amenity Area
Bylaw 15735 June 20, 2011	
	 Yards, including useable outdoor spaces, shall continue the public sidewalk paving materials, finish, and pattern. In addition, soft landscaping may be required at the Discretion of the Development Officer.
b.	Street Wall Design
	i. The portion of the building façade that comprises the Street Wall shall range in Height from 9m to 26m. This Height may be reduced at the discretion of the Development Officer to respect building Height proportionality or to accommodate podium gardens, restaurants/cafes or natural slope of the site.
	ii. The architectural treatment of the building up to the first 26m shall adhere to the general alignment of the horizontal and vertical elements of the abutting and adjacent buildings along the same block face.
	iii. Infill developments shall ensure that the Height of the building façade or podium base is within 7m of the adjacent buildings façade or podium.
С.	Entrances and Corners
Bylaw 17831 November 28, 2016	
	 Ground level retail Uses shall open to the Public Roadway, other than a lane, rather than an internal atrium.
	ii. Buildings at corners shall provide courtyards, major entry ways or distinctive architectural features consistent with the style of the building or influences on the other corners of the intersection to enhance pedestrian circulation and, where applicable, enhance axial views.
	 iii. Buildings shall be designed and oriented to face all Public Roadways, other than a lane.
Bylaw 16733 July 6, 2015 Bylaw 17831 November 28, 2016	
	iv. Entrances for Apartments and Mixed-Use buildings shall be separate from Commercial Entrances and provide access at Grade and feature identifiable doorways, landscaped terraces and pedestrian lighting to ensure adequate privacy.
d.	Tower Floor Plate, Stepbacks, and Spacing
Bylaw 17831	

Bylaw 17831 November 28, 2016

i. The typical built form along Jasper Avenue shall reflect retail

Commercial Uses on the lower two floors, with residential or office Towers above, setback from the established Street Wall to create a continuous enclosure for the street.

- A. The minimum space between Towers shall be 25m. The Development Officer may vary Tower spacing in consideration of the following:
 - 1. The visual, sun/shadowing, and other microclimatic impacts on adjacent residential development; and
 - 2. The recommendations, and mitigative measures specified in any required technical studies.
- B. The mid-level of Towers shall be stepped back a minimum of 4.5m from the Street Wall and sculpted to reduce building mass and augment views, light and privacy at this level.
- C. Stepbacks above the first and second floors of non Residential buildings may be allowed to a maximum of 6m per level to accommodate restaurants, nightclubs, bars and entertainment activities.
- ii. Tower Floor Plates shall be permitted to a maximum area of 900 m², but in no case shall exceed 85% of the podium Floor Plate.
- iii. Buildings 26m or less are not required to provide Stepbacks.
- iv. Towers shall be allowed in the form of a podium plus Tower composition or other configuration that ensures design treatments are compatible with the façades of adjacent, older or historic buildings in the immediate area, and that maintain a human scale environment along Jasper Avenue.
- e. Building Façade, Materials, and Exterior Finishing
 - Building façades shall incorporate architectural design details or features that reflect the predominant urban character of Jasper Avenue, as identified in the Urban Design Framework for Downtown Streets within the Capital City Downtown Plan, Bylaw 15200.
 - ii. The building façades shall be strongly articulated at regular increments to add variety rhythm and a human scaled dimension along the block face.
 - iii. Building design and at street façade treatment shall provide awnings, canopies, window openings, reveals, offsets, multiple entrances, arcades, columns, quality materials, interesting design, fenestrations, double Height entrances, parks, plazas, appropriate landscaping, colour, or other architectural features.
 - iv. All exposed building faces shall have consistent and harmonious exterior finishing materials,
 - v. Exterior finishing materials must be durable sustainable, high quality and appropriate for the development within the context of the block face. The contextual fit, design, proportion, quality, texture and application of various finishing materials.

- vi. Infill developments shall be sensitive to the design character, scale, façade and materials of adjacent buildings within the block face.
- f. Roof Tops and Skyline Effects
 - i. The top level(s) of Towers shall contribute to the 'signature' of the building and the City's skyline through sculpting of the upper floors and roofs.
 - ii. Rooftops of Towers shall be designed with penthouses to accommodate mechanical penthouses, reduce the heat island effect, facilitate energy efficiency and contribute to a distinctive and unique Downtown skyline. The design of the roof may include a combination of green roofs, solar panels, patios, or public or private open spaces.
 - iii. All minor mechanical equipment on a roof of any building shall be concealed by screening in a manner compatible with the architectural character of the building, or concealed by incorporating it within the building.
 - iv. Wherever podium roofs are visible from adjacent developments, the development shall provide enhancements to improve rooftop aesthetics. Enhancements may include patios, gardens, green roofs or additional Amenity Area.

Bylaw 17832 November 28, 2016

- v. The Tower Floor Plate(s) of the top 4 floors shall be reduced a further 10% to 15%, to the satisfaction of the Development Officer, through Stepbacks to create the articulation, visual interest, and reduced massing effects.
- g. Public Spaces
 - i. Developments with frontage greater than 90m shall provide 5% of gross floor area as open space in the form of plazas, atriums and publicly accessible open spaces.

6. Additional Development Regulations for Specific Uses and Streets

Bylaw 16733 July 6, 2015

- a. Residential Uses are not permitted at Grade fronting Jasper Avenue.
- b. Buildings fronting onto Public Roadway, other than a lane, shall provide at least 80% of at Grade street frontage for Commercial Uses.

910.10 (RMU) - RESIDENTIAL MIXED-USE ZONE

1. General Purpose

Bylaw 17831

November 28, 2016

The purpose of this zone is to provide for primarily medium to high density residential mixed-Use developments, with limited commercial, institutional, office and service Uses distributed on-site in a manner sensitive to the street environment and adjacent residential areas; to support an urban village where amenities are

focused on a local main street; and to enhance the institutional and hotel cluster along the north edge of the sub-area.

2. Permitted Uses

a. Apartment Housing

Bylaw 15953 November 13, 20	12		
	b.	Child Care Services	
	C.	Community Recreation Services	
	d.	Convenience Retail Stores	
	e.	Government Services	
Bylaw 15953 November 13, 2012			
	f.	Group Homes	
	g.	Live Work Units	
Bylaw 15953 November 13, 20	12		
, -	h.	Lodging Houses	
	i.	Minor Home Based Business	
	j.	Personal Service Shops	

- k. Professional, Financial and Office Support Services
- I. Public Libraries and Cultural Exhibits
- m. Residential Sales Centre
- n. Row Housing
- o. Stacked Row Housing

Bylaw 17403 October 19, 2015 Effective Date: February 1, 2016

- p. Urban Gardens
- q. Fascia On-premises Signs
- r. Projecting On-premises Signs

3. Discretionary Uses

Bylaw 16224 September 10, 2012

- a. Apartment Hotels
- b. Bars and Neighbourhood Pubs, for less than 100 occupants and 120 m2 of Public Space
- c. Commercial Schools
- d. General Retail Stores

Bylaw 15953 November 13, 2012

e. Health Service

- f. Hotels
- g. Household Repair Services
- h. Indoor Participant Recreation Services
- i. Major Home Based Business
- j. Minor Amusement Establishments
- k. Minor Impact Utility Services

Bylaw 16224 September 10, 2012

Veterinary Services

m. Motels

Ι.

ν.

у.

- n. Natural Science Exhibits
- o. Private Clubs
- p. Professional, Financial and Office Support Services
- q. Protective and Emergency Services
- r. Public Education Services and Private Education Services
- s. Recycled Materials Drop-off Centres
- t. Religious Assembly
- u. Restaurants, for less than 100 occupants and 120 m2 of Public Space

Bylaw 16224 September 10, 2012

Secondhand Stores

- w. Specialty Food Services, for less than 100 occupants and 120 m2 of Public Space
- x. Spectator Entertainment Establishments

Bylaw 17901 March 6, 2017

Urban Indoor Farms

Bylaw 17901 March 6, 2017

- z. Urban Outdoor Farms
- aa. Freestanding On-premises Signs
- bb. Temporary On-premises Signs

4. Development Regulations

The following regulations shall apply to Permitted and Discretionary Uses.

- a. Floor Area Ratio:
 - i. the maximum total Floor Area Ratio for all combined Uses shall be 5.5;
 - ii. the maximum Floor Area Ratio for Residential Uses shall be 4.0; and
 - iii. the maximum Floor Area Ratio for Non-residential Uses shall be

1.5.

- b. Residential Density:
 - i. the maximum Density shall be 500 Dwellings/ha.
- c. Building Height:

Bylaw 17062 July 6, 2015

> i. The maximum Height shall not exceed 50m except that, for sites with an area over 3,716 m2 an additional Height of 10 m may be allowed where the Development Officer is satisfied that new developments are compatible within the urban context of the area and that adverse environmental impacts, such as sun shadow and wind are minimized. In such cases, the application shall be processed as a Class B application.

Bylaw 15735 June 20, 2011

- d. Front Setbacks:
 - i. the minimum Front Setback for buildings fronting onto 99 Avenue shall be 0 m, or alignment with adjacent buildings;
 - ii. the minimum Front Setback for buildings fronting onto 100 Avenue shall be 1.5 m, or alignment of adjacent buildings;
 - iii. the minimum Front Setback for buildings fronting onto 105 Street shall be 1.5 m to 5.0 m;
 - iv. the minimum Front Setback for buildings fronting onto all other Streets shall be 3.0 m;
 - v. Notwithstanding the above, the Development Officer shall have regard for the existing block face Setback and consideration of the Urban Design Framework for Downtown Streets within the Capital City Downtown Plan, Bylaw 15200 in determination of the Front Setback.

Bylaw 15735 June 20, 2011

e.

- Side and Rear Setbacks:
 - i. There shall be no required Rear Setback, except that residential buildings shall provide at least a 3.0m Setback;
 - ii. There shall be no required Side Setback for non-residential buildings;
 - iii. The minimum Side Setback for Residential Uses shall be 1.0 m per Storey to a maximum of 6.0 m, except that a total of at least 2.0 m shall be provided in all cases. A Side Setback shall be not less than 3.0 m where it abuts a flanking public roadway, other than a lane.
- f. Amenity Areas

Bylaw 17831 November 28, 2016

i. A minimum amenity area of 3% of gross floor area of Residential Uses, to a maximum of 6%, shall be required for buildings over 2000m2 to the satisfaction of the Development Officer, but in no

case shall be less than 6 m2 per unit. Amenity areas may include meeting rooms, fitness facilities, and outdoor spaces. The Development Officer will review amenity area provision to ensure it meets the intent.

- ii. A minimum amenity area of 3% of the non-residential floor area to a maximum of 6% shall be provided. Amenity areas may include courtyards, interior landscaped open space, arcades, plazas, atriums, gardens and seating areas.
- iii. Notwithstanding the above, non-residential buildings of sites less than 1390m² shall not be required to provide the 3% amenity area.
- iv. Amenity areas contained within the building footprint shall be exempt from FAR calculation.
- g. Vehicular Parking
 - i. Parking shall be in accordance with Section 54 of the Zoning Bylaw; except where:
 - A. Additional parking shall not be required for Conversions to Residential Uses; and
 - B. Visitor parking may be provided at Grade located at the rear of the building and accessed from the abutting lane.

Bylaw 15735 June 20, 2011

Bylaw 16733 July 6, 2015

- Landscaping
 - i. Landscaping shall be in accordance with Section 55 of the Zoning Bylaw, except that:

Bylaw 16733 July 6, 2015 Bylaw 17831 November 28, 2016

h.

- A. Trees shall be provided in accordance with subsection 55.8. For development consisting of Residential Uses, the number of trees provided shall be one tree for each 25 m2 of any Yard at Grade; and
- B. For tree requirements, only deciduous species shall be allowed on any Yard abutting a Public Roadway, other than a lane.
- i. Signs shall comply with the regulations found in Schedule 59B.

Bylaw 17403 October 19, 2015 Effective Date: February 1, 2016

j. Urban Gardens shall comply with Section 98 of this Bylaw.

5. Urban Design Regulations

a. Street Interface:

Bylaw 17831 November 28, 2016		
November 28, 2016	. Developments in this zone shall reflect the criteria outlined in the Urban Design Framework for Downtown Streets within the Capital City Downtown Plan, Bylaw 15200, to enhance the residential mixed-Use character of the area.	
	ii. Along 99 Avenue and 104 Street, developments shall:	
	A. Provide a minimum ground floor Height of 3.5m;	
Bylaw 17831 November 28, 2016	 B. Accommodate the conversion of smaller scale developments to pedestrian oriented retail Uses such as small restaurants, cafes specialty retail and design oriented establishments; and 	
Bylaw 16733 July 6, 2015 Bylaw 17831 November 28, 2016	C. For non-Residential Uses, the geodetic elevation of the top of the floor on the level that is directly above Grade shall not exceed the geodetic elevation of the abutting public sidewalk by more than 0.3 m.	
	iii. Public Amenity Area:	
Bylaw 15735 June 20, 2011	A. Yards, including useable outdoor spaces, shall continue the public sidewalk paving materials, finish, and pattern. In addition, soft landscaping may be required at the Discretion of the Development Officer.	
b.	Street Wall Design:	
	 The Height of the building façade that comprises a portion of the Street Wall shall range from 7m to 16m. 	
	ii. Buildings less than 26m in Height on sites 700m2 or less shall feature building design and façade treatment at the lower three floors to strengthen the residential ambiance of the street or block and enhance the pedestrian environment.	
	Ground floor units shall be designed and articulated every 7.5m to differentiate individual dwelling units address and provide direct access to the street.	
Bylaw 16733 July 6, 2015		
54,9 0, 2010	 At Grade residential developments shall provide separate, individual access at grade and feature identifiable doorways, landscaped terraces, pedestrian lighting, and patios. To ensure adequate privacy, the applicant shall provide screening to indicate separate individual access to each unit. 	
Bylaw 16733 July 6, 2015		
55.9 5, 25.5	v. The geodetic elevation of the floor that is directly above Grade shall be greater than the geodetic elevation of the abutting public sidewalk by at least 0.75 m.	

c. Entrances and Corners

Bylaw 16733 July 6, 2015

- i. Corner buildings shall provide courtyards, recessed major entry ways or other distinctive architectural features.
- ii. In mixed-use buildings, residential entrances shall be designed separate from commercial or institutional entrances and address the street in a prominent manner.
- iii. Buildings shall be designed and oriented to face all Public Roadways, other than a lane.
- d. Tower Floor Plate, Stepbacks, and Spacing

Bylaw 15735 June 20, 2011 Bylaw 16733 July 6, 2015

- i. The mid-level portion of Towers shall be sculpted to reduce building mass and augment views, light penetration at Grade and privacy by utilizing building Setbacks, Tower spacing and design elements.
 - A. The Tower shall have a minimum 3.0 m Setback from the Street Wall.
 - B. The minimum space between Towers shall be 25m. The Development Officer may vary Tower spacing in consideration of the following:
 - 1. The visual, sun/shadowing, and other microclimatic impacts on adjacent residential development; and
 - 2. The recommendations, and mitigative measures specified in any required technical studies.
 - C. The portion of the building that is greater than 20m in Height is limited to a maximum Floor Plate of 900m2.
- ii. Towers shall be designed, oriented and constructed to enhance the character of the neighbourhood, articulate the Downtown skyline and, maximize views and sunlight penetration in public spaces, plazas, parks and amenity areas.
- e. Building Façade, Materials, and Exterior Finishing
 - i. Building façades shall incorporate architectural design details or features that reflect the predominant urban character of the Street, as identified in the Urban Design Framework for Downtown Streets within the Capital City Downtown Plan, Bylaw 15200.
 - ii. The building façades shall be strongly articulated at regular increments to add variety rhythm and a human scaled dimension along the Block face.
 - iii. Building design and façade shall strengthen and visually enhance the pedestrian experience, and contribute to the urban vibrancy by providing treatments such as awnings, canopies, window openings, reveals, offsets, multiple entrances, arcades, columns, quality materials, interesting design, fenestrations, double Height entrances, parks, plazas, appropriate landscaping, colour, and

other architectural features.

- iv. All exposed building faces shall have consistent and harmonious exterior finishing materials.
- v. Building materials must be sustainable, durable, high quality and appropriate for the development within the context of the urban sub-area. The contextual fit, design, proportion, quality, texture and application of various finishing materials shall be as determined by the Development Officer for major comprehensively designed developments.
- vi. Horizontal and vertical elements and a finer grain of elements such as windows, balconies, shadow lines and textures should be used to distinguish the residential buildings from non-residential buildings.
- vii. Infill developments shall be sensitive to the rhythm, articulation, colours and textures of adjacent structures.
- f. Roof Tops
 - i. All mechanical equipment on a roof of any building shall be concealed by screening in a manor compatible with the architectural character of the building, or concealed by incorporating it within the building.
 - ii. The roof design may include a combination of green roofs, solar panels, patios or private or public open spaces.
- g. Public Amenity Space
 - i. Developments shall provide 5% of gross floor area as open space in the form of atriums and communal open spaces.

6. Additional Development Regulations for Specific Uses and Streets

Bylaw 16224 September 10, 2012 Bylaw 17831 November 28, 2016 a

Personal Service Shops, Convenience Retail Stores and Professional, Financial and Office Support Services shall not be in any free standing structure and shall not be developed above the second floor, except in the case of Conversion of Dwellings to non-Residential Uses adjacent to 99 Avenue and 104 Street.

910.11 (UW) – URBAN WAREHOUSE ZONE

1. General Purpose

Bylaw 17831 November 28, 2016

> The purpose of this zone is to develop a unique mixed-use business commercial, educational and residential neighbourhood, accommodating a diversity of Uses, including residential, commercial, institutional, light manufacturing and assembly in a safe, walkable, human-scaled built environment that builds on the existing land use pattern and respects the architectural characteristics and functions of the area.

2. Permitted Uses

- a. Apartment Hotels
- b. Apartment Housing
- c. Bars and Neighbourhood Pubs, for less than 100 occupants and 120 m2 of Public Space
- d. Business Support Services
- e. Child Care Services
- f. Commercial Schools
- g. Community Recreation Services
- h. Convenience Retail Stores

Bylaw 16224 September 10, 2012

- i. Creation and Production Establishments
- j. General Retail Stores
- k. Government Services
- I. Hotels
- m. Household Repair Services
- n. Indoor Participant Recreation Services
- o. Limited Contractor Services
- p. Live Work Units

Bylaw 15953 November 13, 2012

- q. Lodging Houses
- r. Major Alcohol Sales and Minor Alcohol Sales
- s. Major Amusement Establishments and Minor Amusement Establishments
- t. Major Home Based Business and Minor Home Based Business

Bylaw 16224 September 10, 2012

- u. Media Studios
- v. Natural Science Exhibits
- w. Personal Service Shops
- x. Professional, Financial and Office Support Services Public Education Services and Private Education Services
- y. Public Libraries and Cultural Exhibits
- z. Religious Assembly
- aa. Residential Sales Centre
- bb. Restaurants, for less than 100 occupants and 120 m2 of Public Space

- cc. Row Housing
- dd. Specialty Food Services, for less than 100 occupants and 120 m2 of Public Space
- ee. Stacked Row Housing

Bylaw 17403 October 19, 2015 Effective Date: February 1, 2016 Bylaw 17901 March 6, 2017

- ff. Urban Gardens
- gg. Veterinary Services
- hh. Fascia On-premises Signs
- ii. Projecting On-premises Signs
- jj. Temporary On-premises Signs, not including portable signs

3. Discretionary Uses

- a. Auctioneering Establishments
- b. Automotive and Equipment Repair Shops

Bylaw 16733 July 6, 2015

- c. Automotive and Minor Recreation Vehicle Sales/Rentals, within an enclosed building.
- d. Bars and Neighbourhood Pubs, for more than 100 occupants and 120 m2 of Public Space
- e. Carnivals
- f. Convenience Retail Stores
- g. Equipment Rentals
- h. Exhibition and Convention Facilities
- i. Flea Markets
- j. Fleet Services
- k. Funeral, Cremation and Interment Services

Bylaw 17403 October 19, 2015 Effective Date: February 1, 2016

- I. Greenhouses, Plant Nurseries and Garden Centres
- m. Health Services
- n. Minor Impact Utility Services
- o. Minor Service Stations
- p. Mobile Catering Food Services
- q. Motels

- Nightclubs, but not to exceed 200 occupants and 240 m2 of Public r. Space if the Site is adjacent to or across a Lane from a Residential zoned Site
- Non-accessory Parking s.
- t. **Outdoor Amusement Establishments**
- u. **Outdoor Participant Recreation Services**

Bylaw 16224 September 10, 2	2012	
	V.	Pawn Stores
	W.	Private Clubs
	х.	Protective and Emergency Services
	у.	Rapid Drive-through Vehicle Services
	Z.	Recycled Materials Drop-off Centres
	aa.	Recycling Depots
	bb.	Restaurants, for more than 100 occupants and 120 m2 of Public Space
Bylaw 16224 September 10, 2	2012	
	CC.	Secondhand Stores
	dd.	Specialty Food Services, for more than 100 occupants and 120 m2 of Public Space
	ee.	Spectator Entertainment Establishments
	ff.	Spectator Sports Establishments
	gg.	Temporary Shelter Services
Bylaw 17901 March 6, 2017		
	hh.	Urban Indoor Farms
Bylaw 17901 March 6, 2017		
March 0, 2017	ii.	Urban Outdoor Farms
	jj.	Warehouse Sales
	kk.	Fascia Off-premises Signs
	II.	Freestanding On-premises Signs
Bylaw 15892 October 11, 201	1	
	mm.	Major Digital Signs
	nn.	Minor Digital Off-premises Signs
	00.	Minor Digital On-premises Off-premises Signs
	pp.	Minor Digital On-premises Signs

- Roof Off-premises Signs qq.
- Roof On-premises Signs rr.

4. Development Regulations

The following regulations shall apply to all Permitted and Discretionary Uses.

- a. Floor Area Ratio:
 - i. The maximum Floor Area Ratio shall be 6.0 except that, for sites with an area over 3,716 m2 an additional Floor Area Ratio of 1.0 may be allowed where the Development Officer is satisfied that new developments are compatible within the urban context of the area and that adverse environmental impacts, such as sun shadow and wind are minimized. In such cases, the application shall be processed as a Class B application.
- b. Residential Density:
 - i. The maximum Density shall be 500 Dwellings/ha.
 - Maximum Height:

Bylaw 17062 July 6, 2015 C.

The maximum Height shall not exceed 50m except that, for sites with an area over 3,716 m2 an additional Height of 10 m may be allowed where the Development Officer is satisfied that new developments are compatible within the urban context of the area and that adverse environmental impacts, such as sun shadow and wind are minimized. In such cases, the application shall be processed as a Class B application.

- d. Building Setbacks:
 - Buildings shall have a front Setback 1.5 to 3.0 m, except that buildings shall be setback 1.5 to 4.0 m along 109 Street and 3.0 to 4.5m along 108 Street;
 - ii. Buildings shall have a front Setback of 5.0 m on the south side of 104 Avenue, excluding 105 Street to 104 Street; and
 - iii. Notwithstanding the above, the Development Officer shall have regard for the existing block face Setback and consideration of the Urban Design Framework for Downtown Streets within the Capital City Downtown Plan, Bylaw 15200 in determination of the Setback.
- e. Amenity Areas
 - i. Residential Uses or residential conversions containing 3 or more dwelling units shall provide a minimum Amenity Area(s) of 3% of Gross Floor Area of Residential Uses, to a maximum total area of 6% to the satisfaction of the Development Officer, but in no case shall be less than 6 m2 per unit. Amenity Areas may include, but are not limited to, meeting rooms, fitness facilities, balconies and outdoor spaces.
 - ii. A minimum of 3% of Non-residential Floor Area shall be required to provide amenity area which may include courtyards, interior landscaped open space, arcades, plazas, atriums, gardens and seating areas;
 - iii. Notwithstanding the above, non-residential buildings on sites less than 1,394m² shall not be required to provide the 3% amenity

		area.
	f.	Vehicular Parking
Bylaw 16733 July 6, 2015		
		 Parking shall be in accordance with Section 54 of the Zoning Bylaw; except that additional parking shall not be required for Heritage buildings, or conversion to residential development.
Bylaw 15735 June 20, 2011		
	g.	Landscaping
		 Landscaping shall be in accordance with Section 55 of the Zoning Bylaw, except that:
Bylaw 16733 July 6, 2015 Bylaw 17831 November 28, .	2016	
		A. Trees shall be provided in accordance with subsection 55.3. For development consisting of Residential Uses, the number of trees provided shall be one tree for each 25 m2 of any Yard at

Grade; and

- B. For tree requirements, only deciduous species shall be allowed on any Yard abutting a Public Roadway, other than a lane.
- g. Signs shall comply with the regulations found in Schedule 59F.

Bylaw 17403 October 19, 2015 Effective Date: February 1, 2016

- h. Urban Indoor Farms shall comply with Section 98 of this Bylaw.
- i. Urban Gardens shall comply with Section 98 of this Bylaw.

5. Urban Design Regulations

- a. Street Interface
 - i. Buildings shall reflect the street status outlined in the Urban Design Framework for Downtown Streets within the Capital City Downtown Plan, Bylaw 15200, to enhance the pedestrian oriented character of the residential and commercial streets.

Bylaw 17831 November 28, 2016

- ii. Buildings shall provide street fronting non-Residential Uses to strengthen 102 and 104 Avenues, 105 and 109 streets as commercial shopping streets area through the following:
 - A. The ground Storey shall have a minimum Height of 3.5m;
 - B. Architectural treatment of new developments and renovations shall ensure that each Storey has windows on the front façade of the building, and that the placement of type of windows shall allow viewing into the building; and

Bylaw 16733 July 6, 2015

C. The geodetic elevation of the top of the floor on the level that is

	directly above Grade shall not exceed the geodetic elevation of the abutting public sidewalk by more than 0.3 m.
	iii. Public Amenity Area
Bylaw 15735	
June 20, 2011	A. Yards, including useable outdoor spaces, shall continue the public sidewalk paving materials, finish, and pattern. In addition, soft landscaping may be required at the Discretion of the Development Officer.
b.	Street Wall Design
	 The building façade that comprises a portion of the Street Wall shall range in Height from 12m - 26m.
	Developments shall ensure ground floor dwellings that front onto a Public Roadway, other than a lane, are designed and articulated every 7.5m to differentiate individual dwelling units address and provide direct access.
Bylaw 16733 July 6, 2015	
July 0, 2013	iii. At Grade residential developments shall provide separate, individual access at Grade and feature identifiable doorways, landscaped terraces, pedestrian lighting, and patios. To ensure adequate privacy, the applicant shall provide screening to indicate separate individual access to each unit.
Bylaw 16733	
July 6, 2015	iv. The geodetic elevation of the floor that is directly above Grade shall be greater than the geodetic elevation of the abutting public sidewalk by at least 0.75 m.
С.	Entrances and Corners
Bylaw 16733	
July 6, 2015	 Non-residential Uses at Grade shall open to a Public Roadway rather than an internal atrium.
Bylaw 17831 November 28, 2016	
November 26, 2016	 In mixed use buildings, Residential Uses shall have access at Grade that is separate from the commercial premises.
	Buildings shall provide courtyards, major entry ways or distinctive architectural features consistent with the historic theme of the building.
	 iv. Buildings shall be designed and oriented to face all Public Roadways, other than a lane.
d.	Stepbacks and Tower Spacing
	 The portion of the building that is above the established Street Wall shall Stepback a minimum of 4.5m.

- ii. The minimum space between Towers shall be 25m. The Development Officer may vary Tower spacing in consideration of the following:
 - A. The visual, sun/shadowing, and other microclimatic impacts on adjacent residential development; and
 - B. The recommendations, and mitigative measures specified in any required technical studies.
- e. Building Façade, Materials, and Exterior Finishing
 - i. Building façades shall incorporate architectural design details or features that reflect the predominant urban warehouse character of the area to the satisfaction of the Development Officer.
 - ii. Façades shall be designed to provide the following: awnings, canopies, window openings, reveals, offsets, multiple entrances arcades, columns, pilasters, quality materials, colour, other architectural features, interesting design, fenestrations, double Height entrances, parks, plazas and appropriate landscaping or a combination suitable to the architectural style of the building.
 - iii. All exposed building façades shall be architecturally treated to create a unified, consistent and harmonious building exterior and finishing materials.
 - iv. Building materials must be sustainable, durable, high quality and appropriate for the development within the context of the urban warehouse campus neighbourhood. The contextual fit, design, proportion, quality, texture and application of various finishing materials shall be to the satisfaction of the Development Officer.
 - v. Brick shall be used as the predominant exterior cladding material unless otherwise required by provision 910.11.5(e)(vii).
 - vi. Building materials on the lower floors of buildings shall improve visual access and permeability of the building(s), and to enhance the pedestrian experience at the street level.
 - vii. Infill developments shall be sensitive to the historic design character, scale, façade and materials of adjacent buildings within the block face.
- f. Roof Tops
 - i. All mechanical equipment on a roof of any building shall be concealed by screening in a manor compatible with the architectural character of the building, or concealed by incorporating it within the building.
 - ii. The roof design may include a combination of green roofs, solar panels, patios or private or public open spaces.
- g. Public Amenity Spaces

Bylaw 16733 July 6, 2015

i. Residential open spaces, parks, plazas furnishings and locations of

art, seating areas and other amenities at Grade shall be complementary to the adjacent streetscape and be visually and physically accessible to the public.

910.12 (AED) - ARENA & ENTERTAINMENT DISTRICT ZONE

Bylaw 15489 January 18, 2011

1. General Purpose

Bylaw 17831 November 28, 2016

The purpose of this Zone is to provide for a vibrant mixed-use district that will accommodate a multi-purpose sports and entertainment complex complemented by a variety of entertainment, retail, service, office, institutional and Residential Uses that will strengthen the Downtown Core as a regional destination point. The area will be characterized by an accessible, pedestrian-friendly street environment, innovative signage, iconic architecture and exceptional urban design to create a strong sense of place in the Downtown Core and an exciting new image for Edmonton.

2. Permitted Uses

- a. Apartment Housing
- b. Apartment Hotels
- c. Auctioneering Establishments
- d. Bars and Neighbourhood Pubs, not to exceed 200 occupants and 240m² of Public Space
- e. Business Support Services
- f. Carnivals
- g. Casino and Other Gaming Establishment not to be located closer than 400 meters from any other Casinos and Other Gaming Establishment Use
- h. Child Care Services
- i. Commercial Schools
- j. Community Recreation Services
- k. Convenience Retail Stores
- I. Convenience Vehicle Rentals, limited to indoor locations only
- m. Exhibition and Convention Facilities
- n. General Retail Stores
- o. Government Services
- p. Health Services
- q. Hotels
- r. Indoor Participant Recreation Services

- s. Limited Contractor Services
- t. Live Work Units

Bylaw 16224 September 10, 2012

- u. Media Studios
- v. Minor Amusement Establishments
- w. Minor Home Based Business
- x. Major Home Based Business
- y. Minor Alcohol Sales
- z. Major Alcohol Sales
- aa. Natural Science Exhibits
- bb. Outdoor Participant Recreation Services
- cc. Personal Service Shops
- dd. Professional, Financial and Office Support Services
- ee. Private Education Services
- ff. Public Education Services
- gg. Private Clubs
- hh. Public Libraries and Cultural Exhibits
- ii. Public Park
- jj. Religious Assembly
- kk. Residential Sales Centres
- II. Restaurants
- mm. Specialty Food Services
- nn. Spectator Entertainment Establishment
- oo. Spectator Sports Establishment

Bylaw 17901 March 6, 2017

- pp. Urban Gardens
- qq. Fascia On-premises Signs
- rr. Projecting On-premises Signs
- ss. Roof On-premises Signs
- tt. Temporary On-premises Signs, not including portable signs

3. Discretionary Uses

a.

Bylaw 17831 November 28, 2016

- Automotive and Minor Recreation Vehicle Sales/Rentals, limited to indoor locations only and not adjacent to residential or residential related Uses
- b. Bars and Neighbourhood Pubs, exceeding 200 occupants and 240m² of

		Public Space
Bylaw 15953 November 13, 20 Bylaw 16224		
September 10, 2	C.	Creation and Production Establishments
	d.	Extended Medical Treatment Services
	e.	Flea Market, limited to farmers market involving the sale of items such as produce, handicrafts and artifacts
Bylaw 15953	010	
November 13, 20	f.	Lodging Houses
	g.	Major Amusement Establishments
	h.	Minor Impact Utility Services
	i.	Mobile Catering Food Services
Bylaw 17831	014	
November 28, 20	j.	Nightclubs within 10 m of a site zoned for Residential Uses
	k.	Non-accessory Parking
Bylaw 16224	012	
September 10, 2	I.	Pawn Stores
	m.	Protective and Emergency Services
Bylaw 16224	010	
September 10, 2	0.	Secondhand Stores
Bylaw 17901 March 6, 2017		
March 0, 2017	p.	Urban Indoor Farms
Bylaw 17901 March 6, 2017		
March 0, 2017	q.	Urban Outdoor Farms
	0.	Veterinary Services
	p.	Warehouse Sales
	q.	Fascia Off-premises Signs
	r.	Freestanding Off-premises Signs
	S.	Freestanding On-premises Signs
Bylaw 15892 October 11, 201	1	
	t.	Major Digital Signs
	u.	Minor Digital Off-premises Signs
	V.	Minor Digital On-premises Off-premises Signs
	w.	Minor Digital On-premises Signs
	х.	Projecting Off-premises Signs

- y. Roof Off-premises Signs
- z. Temporary Off-premises Signs, not including portable signs

4. Development Regulations for Permitted and Discretionary Uses

The Development Officer shall ensure that new developments and major renovations reflect the Urban Design Policies of the Capital City Downtown Plan and the following Regulations. Where a conflict arises, the AED zoning regulations shall prevail.

The following regulations shall apply to all Permitted and Discretionary Uses:

a. Floor Area Ratio

- i. The maximum Floor Area Ratio (FAR) shall be 12.0.
- ii. Notwithstanding the above, Hotels and Apartment Housing shall be allowed an additional Floor Area Ratio of 4.0 where the Development Officer is satisfied that new developments fit within the urban context of the area and that adverse environmental impacts such as sun shadow and wind are minimized.

b. Building Height

The maximum building Height shall be as follows and in accordance with Section 52:

- i. 180 m for land north of 104 Avenue NW;
- ii. 195 m for land south of 104 Avenue NW; and
- iii. Notwithstanding Section 910.12(4)(b)(ii), above, one development, including a Tower, with a Height not exceeding 275 m, shall be allowed abutting the north side of 103 Avenue NW between 102 Street NW and 103 Street NW.

Bylaw 16859 June 24, 2014

Building Setbacks

Bylaw 16584 December 9, 2013

c.

- i. Buildings shall have a zero to 2.5 m Setback where abutting a public roadway, excepting lanes and:
 - 1. Buildings shall have a zero to 4.5 m Setback along 104 Avenue. The Development Officer, however, may increase the Setback for the purposes of public realm improvements. The Setback shall not be used for roadway widening.
 - 2. Buildings shall not be required to provide a setback along 105 Avenue between 102 and 104 Street.
- ii. Buildings shall be built to the side property lines south of 104 Avenue.

Bylaw 16973 November 3, 2014 Bylaw 16733 July 6, 2015 Bylaw 17642 May 25, 2016

- iii. Notwithstanding the above, a greater setback may be provided to accommodate a particular architectural style or to provide opportunities for such features as sidewalk cafes, patios or a piazza.
- iv. Where a setback is provided, architectural features and structures, including the building envelope and weather protection features including awnings, canopies and arcades may project to the property line.

d. Amenity Areas

Bylaw 17831 November 28, 2016

Bylaw 17831 November 28, 2016

Bylaw 16733 July 6, 2015

- i. A minimum amenity area of 3% of the gross floor area of Residential Uses to a maximum of 10% shall be required for buildings over 2000m² to the satisfaction of the Development Officer. Amenity areas may include meeting rooms, fitness facilities, outdoor space, and shall be exempt from FAR calculations.
- ii. Non-residential buildings on sites of less than 1350m² shall not be required to provide Amenity Area.
- iii. Non-residential or mixed Use buildings on sites greater than 1350m² shall provide a minimum Amenity Area of 4% of the gross floor area on the non-Residential Uses to a maximum of 10% and may be aggregated on the whole site. Such Amenity Area may include, but is not limited to, interior and exterior landscaped open spaces, arcades, roof top patios/gardens, atriums and plazas, and shall be exempt from FAR calculations.
- iv. Required open space shall achieve design excellence and may be located at or above Grade or on rooftops. Parking areas, driveways and service access shall not be included as open space.
- v. A diversity of open space shall be provided throughout the development, designed to accommodate year-round use. Open space shall include, but is not limited to: space devoted to public gatherings, pedestrian movement and other social and recreational functions.
- vi. Public spaces shall support a variety of outdoor activities such as standing, sitting, strolling, conversing and dining.

e. Vehicular Parking

Parking shall be in accordance with Section 54 of the Zoning Bylaw; except that:

Bylaw 17831 November 28, 2016

> i. At such time as a Shared Use Parking Impact Assessment is submitted, the applicant for a Development Permit may apply for a reduction to the minimum number of parking spaces. The

applicant must demonstrate through a Shared Use Parking Impact Assessment that by virtue of the use, character, or location of the proposed development, and its relationship to public transit facilities and any other available parking facilities, the parking required for the proposed development may be less than any minimum set out in Schedule 1 (B) of Section 54 of the Zoning Bylaw.

f. Landscaping

Landscaping shall be in accordance with Section 55 of the Zoning Bylaw except that:

Bylaw 16733 July 6, 2015 Bylaw 17831 November 28, 2016

Bylaw 15735 June 20, 2011

- i. For development consisting of Residential Uses, the number of trees provided shall be a minimum of one tree for each 25m² of any required Setback at Grade.
- ii. For tree requirements, only deciduous species shall be allowed on any Yard abutting a Public Roadway, other than a lane.
- iii. Within the required Setback along 104 Avenue, a 2.5 m sidewalk with flanking rows of deciduous shade trees shall be provided.
 Where an arena building abuts 104 Avenue, a 2.5 m sidewalk shall be maintained within road right of way, with shade tolerant plantings. A flanking row of deciduous trees shall not be required.
- iv. Landscaping on the Site shall consider the use of plant materials and architectural features that provide colour, texture and visual interest throughout the year to enhance the appearance of the development and create comfortable, attractive and sustainable environments for the benefit and enjoyment of its many stakeholders.

Bylaw 16032 March 12, 2012 Bylaw 17831 November 28, 2016

- v. At each Development Permit stage, a detailed Landscape Plan for the subject Development Permit stage shall be submitted. The Landscape Plan must be completed by a registered landscape architect registered to practice in the Province of Alberta and must be to the satisfaction of the Development Officer in consultation with Sustainable Development and the City of Edmonton Parks and Biodiversity prior to approval of any Development Permit. The landscape plans shall incorporate all previous development permit stages, resulting in an overall landscape plan at the final development permit stage. The plans shall include, but are not limited to:
 - A. all existing and proposed utilities within any road right-ofway;
 - B. pavement materials;

- C. exterior lighting;
- D. street furniture elements;
- E. pedestrian seating areas;
- F. gathering places;
- G. pedestrian linkages and connections;
- H. sizes and species of new tree plantings; and
- I. other landscaping elements as applicable.

Bylaw 16032 March 12, 2012 Bylaw 17831 November 28, 2016

> vi. The Landscape Plan submitted with each Development Permit stage must show proposed off-site landscaping on public property adjacent to the site, to the satisfaction of the Development Officer in consultation with Sustainable Development, City of Edmonton Parks and Biodiversity and Transportation Services. The streetscape improvements may include, but are not limited to, new sidewalks, streetlights, boulevard landscaping, boulevard trees, street furniture, and/or the relocation of utilities underground.

g. Signage

Signage within the Arena and Entertainment District Zone is intended to consist of an array of high-quality, expressive signage that serves a primary role in establishing the character of the district as a unique place in the city, promotes and supports activities fostering a sense of arrival and excitement, and serving a wayfinding function. Largeformat signage is imagined as an integral component of the district's design and character.

Signs shall comply with the regulations found in Section 59 and Schedule 59H of the Zoning Bylaw, except that:

Bylaw 17831 November 28, 2016

- i. At each Development Permit stage, a Comprehensive Sign Design Plan and Schedule for the subject Development Permit stage shall be submitted in support of the land use concept and design that are integral in establishing the special character and ambiance associated with major destination sports, retail and entertainment Uses for approval of the Development Officer. The sign plans shall be designed to contribute to the special character envisioned for each sub-area through the use of innovative, unique and high quality signage that contribute to a lively, colourful and exciting pedestrian environment. The sign plans shall incorporate all previous Development Permit stages, resulting in an overall sign plan at the final Development Permit stage.
- ii. Signage shall be designed as an integral built form component and contribute to urban design objectives for the Zone.
- iii. Landmark signage shall be located at key visual sites such as corners and view terminus sites, and shall be of the highest architectural quality and design.
- iii. Gateway signage shall be located at key entry points to the district to strengthen the district identity and to function as wayfinding

elements.

Bylaw 17062 July 6, 2015

- iv. The size, Height, placement, animation, illumination and number of signs shall be in accordance with the required Comprehensive Sign Design Plan, to the satisfaction of the Development Officer.
- v. Illuminated signs shall be designed, located or screened so as to reduce visual and light impacts on adjacent off-site residential units.

Bylaw 16584 December 9, 2013

- vi. Theatrically Programmed Environment (TPE System) signage can be incorporated into publicly-accessible open space, the facades and/or roof structures of buildings within the AED Zone as a Sign Use Class, most notably Major and Minor Digital Signs. The TPE System may include, but is not limited to, features such as:
 - A. Full running video;
 - B. Projection systems on architectural surfaces;
 - C. LED lighting embedded into structures/buildings (i.e. nightscaping);
 - D. Interactive multi-media technologies; and
 - E. Environmental effects (i.e. special effects with the use of water and light).

5. Urban Design

a. General Design Regulation

i. Developments in this zone shall reflect a coherent architectural style and urban character emphasizing design excellence, quality materials and sustainable features, consistent with planning and urban design principles approved in the Capital City Downtown Plan to enhance the Arena and Entertainment District.

b. Street Interface

The interface between buildings and streets is important in achieving street environments that are welcoming to pedestrians and encourage increased activity at the sidewalk level.

- i. Buildings, shall generally reflect the street types identified in the Urban Design Framework for Downtown Streets within the Capital City Downtown Plan, emphasizing specific boulevard treatments to enhance the pedestrian oriented character of the Arena and Entertainment District.
- ii. Pedestrian linkages and crossings shall be identifiable through decorative paving, stamping, patterned concrete or brick.
- iii. Pedestrian oriented streetscape elements such as pedestrian level street lighting, landscaping, benches and street furniture shall be provided throughout the site.

Bylaw 16584 December 9, 2013			
	iv.	 Buildings designed to accommodate Commercial Uses shall strengthen the pedestrian-oriented shopping experience by: 	
		Α.	Designing the ground Storey to a minimum Height of 3.5m;
Bylaw 16733 July 6, 2015			
		Β.	Developing major shopping complexes and large-format stores over 3000m ² to contain smaller scale retail spaces with at- Grade street Frontage as to establish a rhythm of fine-grained street oriented retail establishments. Large format stores over 2000m ² shall be an integral part of a comprehensive design and not developed as a stand-alone building;
		C.	Individual Commercial Uses shall not have a greater frontage than 70 m for each blockface;
Bylaw 16733 July 6, 2015 Bylaw 17831 November 28, 2016			
		D.	Providing a minimum of 60% at Grade street Frontage for retail, services, and other Commercial Uses. The frontage of the arena building shall be exempt from the calculation of this requirement; and
Bylaw 16733 July 6, 2015 Bylaw 17831			
November 28, 2016		E.	Ensuring that above Grade parking structures are screened from public roadways at Grade in a way that does not disrupt the continuity of the street wall and the character of the zone. Screens may include, but are not limited to, public art, street fronting retail Uses or other mechanisms or Uses satisfactory to the Development Officer.
с.	Ρι	ıblic	Amenity Area
	i.	acc	e development of the abutting public realm shall be in cordance with the standards outlined in the Urban Design mework for Downtown Streets within the Capital City Downtown n.

ii. Building setback areas shall improve the public realm and may include, among other amenities, appropriate seating areas, distinctive paving materials, fountains or public art.

i. In addition to the public right-of -way, a setback shall be provided to ensure safe pedestrian stacking room and convenient movement

through the District. This setback shall be determined at the Development Permit stage through the submission of a pedestrian circulation study, to the satisfaction of the Development Officer, in

consultation with Transportation Services. The study shall

d. Pedestrian Circulation

Bylaw 16032 March 12, 2012

recommend appropriate setbacks based on:

- A. Location of public entrances to major traffic generators within the District;
- B. Location of street crossings; and
- C. Pattern and intensity of pedestrian movement at peak times.
- ii. Pedestrian connections and linkages shall be provided to Light Rail Transit entrances.

Bylaw 16733 July 6, 2015

Bylaw 17973 April 24, 2017

- Pedestrian connections and linkages shall be provided through the site from 104 Avenue to 105 Avenue. Pedestrian connections may be provided at or above Grade, or a combination of both.
- iv. In large developments, through access shall be provided to facilitate pedestrian access to other Walkways, linkages or interior courtyards.

e. Street Wall Design

- i. The façade of commercial and residential buildings, excluding the arena building, that comprise a portion of the Street Wall shall range in Height from 9m to 26m. The Development Officer may vary the street wall heights in consideration of the following:
 - A. The visual, sun/shadowing, and other microclimatic impacts on adjacent residential development;
 - B. The recommendations and mitigative measures specified in any required technical studies;

Bylaw 17062 July 6, 2015

- C. Respect of building Height proportionality;
- D. The accommodation of podium gardens, restaurants/cafes; and
- E. Consistency with the design of the District.

Entrances and Corners

Bylaw 17831 November 28, 2016

f.

i. Ground level retail Uses shall open to the street rather than exclusively to an internal atrium.

Bylaw 16733 July 6, 2015 Bylaw 17831 November 28, 2016

ii. In mixed-Use buildings, Residential Uses shall have access at Grade that is separate from the commercial premises.

- iii. Buildings at corners shall provide courtyards, major entry ways or distinctive architectural features consistent with the style of the building or influences on the other corners of the intersection to enhance pedestrian circulation and, where appropriate, enhance axial views.
- iv. Buildings shall be designed and oriented to face the front property line with entrances that are clearly visible, except on double fronting streets where the building shall be designed to front both the street and the avenue.

g. Tower Floor Plate, Stepbacks, and Spacing

- i. Buildings containing Uses other than Spectator Sports Establishments greater than 26m in Height shall be allowed in the form of a podium plus Tower composition or other configuration that ensures design treatments are compatible with the façades of other buildings in the District.
- ii. The mid-level of tall buildings or Towers shall employ building stepbacks, tower spacing and sculpting to reduce building mass and augment views, light and privacy.
- iii Towers shall stepback from the front podium wall a minimum of 4.5 m.
- iv. The minimum space between non-residential Towers shall be 20m.
- v. The minimum space between a residential Tower and any other Tower shall be 25 m.
- vi. Notwithstanding the regulations on Spacing, the Development Officer may vary the Tower spacing in consideration of the following:
 - A. The visual sun/shadowing and other microclimatic impacts on the adjacent residential development; and
 - B. The recommendations and mitigative measures specified in any required technical studies.
- vii. The Tower Floor Plate(s) of the top 4 floors shall be reduced a further 10% to 15%, to the satisfaction of the Development Officer, through Stepbacks to create articulation, visual interest and reduced massing effects.

Bylaw 16584 December 9, 2013

> viii Notwithstanding 5(g)(vii) the reduction of the tower floor plates of the top 4 floors may be reduced or removed where the Tower top is visually articulated through techniques such as architectural features, variation of materials/colour or other means and shall be to the satisfaction of the Development Officer.

Bylaw 17642 May 25, 2016

ix Notwithstanding the above (5(g)(i), (ii) and (iii)) the Development

Officer may use discretion in approving a Tower which does not include Stepbacks or reduced tower floor plates.

x. High rise structures, whether in the form of point Towers, multiple developments or an entire complex shall be designed, oriented and constructed to maximize views, articulate the downtown skyline, and allow sunlight penetration at the street level, in public spaces, plazas, parks and amenity areas.

h. Building Façade, Materials and Exterior Finishing

- i. Building façades shall incorporate architectural design details or features that recognize the predominant urban character of the street, as identified in the Urban Design Framework for Downtown Streets within the Capital City Downtown Plan.
- ii. A façade shall not extend greater than 10m without some manner of articulation at street-level, with the exception of the 105 Avenue façade for which articulation at least approximately every 15m is required. Articulation may be provided in the form of arcades, variations in building materials, colour changes, signage, building breaks or setbacks, or other methods suitable to the architectural style of the building which provide visual interest.
- iii. Building design and façade shall incorporate treatments such as awnings, canopies, window openings, reveals, offsets, multiple entrances, arcades, columns, quality materials, interesting design, fenestrations, double Height entrances, parks, plazas, appropriate landscaping, colour and other architectural features.
- iv. Where practical, weather protection in the form of a canopy at least 2.0 m wide or any other method suitable to the architectural style of the building or street theme shall be provided one Storey above sidewalk level to provide protection from inclement weather.
- v. Buildings shall emphasize horizontal and vertical elements as well as finer grain elements including windows, balconies, shadow lines and textures to distinguish between residential and non-residential buildings.
- vi. Building materials shall be sustainable, durable, high quality and appropriate for the development within the context of the Arena and Entertainment District.

Roof Tops and Skyline Effects

Bylaw 16584 December 9, 2013

i.

 The Towers shall contribute to the 'signature' of the building and the City's skyline through treatment of the upper floors and roofs. The Tower shall provide articulation, visual interest and reduced massing effects by combination of sculpting of the building, variation of materials/colour or other means and shall be to the satisfaction of the Development Officer.

j. Exterior Lighting

Bylaw 16733 July 6, 2015 Bylaw 17831 November 28, 2016

- i. Enhanced lighting at Grade shall be provided to improve the pedestrian environment and address the long night associated with a winter city. Detailed lighting plans shall be submitted with each Development Permit stage.
- ii. Large-scale architectural lighting:
 - A. Shall be used to highlight or accentuate vertical, horizontal or other architectural elements of buildings; and
 - B. May change hues and mark special seasons, weather and events with unique colour arrangements, and may make use of dramatic lighting elements in order to create a dynamic and exciting event atmosphere.
- iii. Exterior lighting associated with the development shall be designed such that illumination is minimized beyond the boundaries of the development site, thereby limiting or preventing light pollution and intrusion.

6. Additional Development Regulations for Specific Uses and Streets

- a. The following regulations shall apply to Automotive and Minor Recreational Vehicle Sales/Rentals and Convenience Vehicle Rentals:
 - i. There shall be no servicing, except for exterior and interior washing and detailing, and repair operations; and
 - ii. All sales, display and storage shall be contained within the building.

Bylaw 16224 September 10, 2012

- b. Notwithstanding Section 91 of the Zoning Bylaw, the following regulations shall apply to Flea Markets:
 - i. No minimum distance from residential development shall be required;
 - ii. No additional parking shall be required;
 - iii. No direct vehicular access to arterial roadways shall be required; and
 - iv. May be of a temporary nature.

Bylaw 16584 December 9, 2013

- v. May be located outdoors.
- c. The following regulations shall apply to Bars and Neighbourhood Pubs and Nightclubs:

i. Where Bars and Neighbourhood Pubs and Nightclubs are located within the same building as residential, consideration shall be given to the adverse effects of Bars and Neighbourhood Pubs and Nightclubs. Design techniques to mitigate the effects of noise and light shall be provided, to the satisfaction of the Development Officer.

Bylaw 16584 December 9, 2013

ii. Nightclubs shall not be located within 10 m of an existing Residential Use.

Bylaw 16584 December 9, 2013 Bylaw 17831 November 28, 2016 Bylaw 17832 November 28, 2016

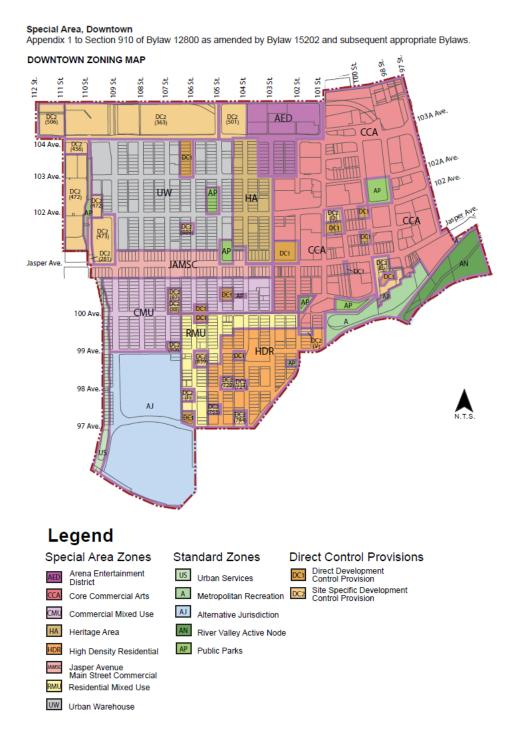
7. Environmental

a. With the exception of excavation, the Development Officer, in consultation with the Environmental Planning Group, shall impose any conditions necessary to ensure the area that is subject to the Development Permit is suitable for the full range of Uses contemplated in the Development Permit Application.

Downtown Special Area

Appendix 1 to Section 910 of Bylaw 12800, as amended by Bylaw 15202 and subsequent appropriate Bylaws.

Bylaw 17843 April 26, 2017



Downtown Special Area

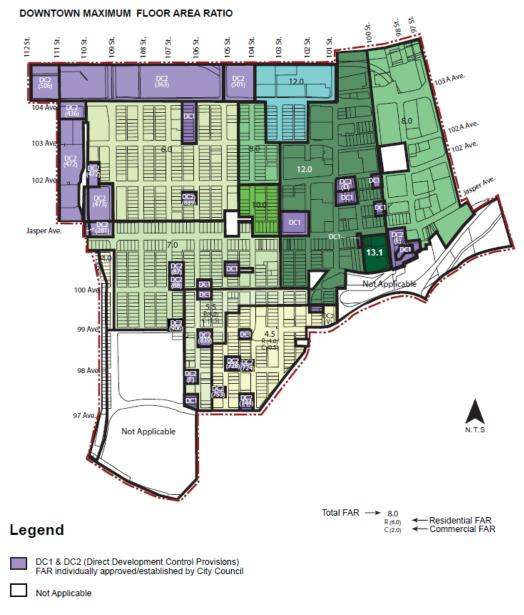
Appendix 2 to Section 910 of Bylaw 12800, as amended by Bylaw 15202 and subsequent appropriate Bylaws.

Downtown Maximum Floor Area Ratio

Bylaw 17843 April 26, 2017

Special Area, Downtown

Appendix 2 to Section 910 of Bylaw 12800 as amended by Bylaw 15202 and subsequent appropriate Bylaws.



NB: Maximum F.A.R. shown does not include additional F.A.R. for specific uses or discretion, where granted by the Development Officer.

Downtown Special Area

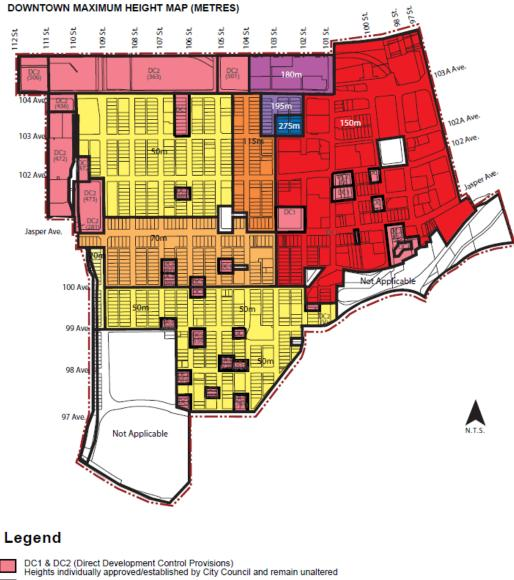
Appendix 3 to Section 910 of Bylaw 12800, as amended by Bylaw 15202 and subsequent appropriate Bylaws.

Downtown Maximum Height Map

Bylaw 17843 April 26, 2017

Special Area, Downtown

Appendix 3 to Section 910 of Bylaw 12800 as amended by Bylaw 15202 and subsequent appropriate Bylaws.



Not Applicable

NB: Maximum height shown does not include discretionary height, where granted by the Development Officer.

920 Special Area Terwillegar

Bylaw 13456 September 15, 2003

920.1 General Purpose

The purpose of this designation is to designate a portion of the Terwillegar Towne Neighbourhood, and a portion of the South Terwillegar Neighbourhood, as shown on Appendix I to this Section, as a Special Area and to adopt appropriate land Use regulations for this Special Area to achieve the objectives of the Terwillegar Town Neighbourhood Area Structure Plan (NASP), as adopted under Bylaw 11056, as amended, and the South Terwillegar Neighbourhood Area Structure Plan (NASP), as adopted under Bylaw 13454.

920.2 Application

The designation, location and boundaries of each underlying Zone affected or created through Section 920 shall apply as indicated on Appendix I to this Section.

920.3 Regulations of Conventional Zones Altered by Special Area Provisions

The development regulations of subsections 920.4, 920.5 and 920.6 shall be applied in place of, or in addition to, the regulations of Sections 130, 150 and 160

920.4 (RPLt) Terwillegar Planned Lot Residential Zone

Bylaw 13912

March 1, 2005

- 1. Uses listed as Permitted and Discretionary Uses in Section 130 of this Bylaw, being the (RPL) Planned Lot Residential Zone, shall be the Permitted and Discretionary Uses for this Zone.
- 2. Except as expressly modified in subsection 920.4(3), the development regulations specified in Section 130 of this Bylaw shall regulate development in this Zone.
- The following development regulations shall apply to the development of RPLt Zones within the Terwillegar Special Area as identified on Appendix I to this Section:

Bylaw 15735 June 20, 2011

- a. minimum Front Setback shall be 3.0 m and maximum shall be 4.5 m, having regard for:
 - i. the siting and appearance of adjoining residences and other residences within the block face; and
 - ii. sunlight exposure, views, privacy and added general interest to the streetscape;

Bylaw 15735 June 20, 2011

b. the minimum Side Setback abutting a public roadway, other than a Lane, shall be 20% of the Site Width or 2.4 m, whichever is greater. The minimum Side Setback abutting a Lane shall be 1.2 m;

- c. entryways may be placed on the side wall of Dwellings, provided that:
 - i. the entryway is located in the rear 1/3 of the Dwelling; and
 - ii. the entryway is not located opposite an entryway on a neighbouring Dwelling;

Bylaw 15735 June 20, 2011

- d. unenclosed steps, over 0.6 m but not exceeding 1.0 m in Height to the top of the landing, accessing a side entryway, may encroach into the Side Setback, provided the encroachment does not exceed 0.9 m;
- e. the vehicle doors of a detached Garage shall not face any flanking public roadway; and

Bylaw 14750 December 12, 2007 Bylaw 17062 July 6, 2015

f. the maximum Height for a detached Garage shall not exceed 5.0 m, except in the case of a Garage Suite, where the maximum Height shall be in accordance with Section 87 of this Bylaw.

920.5 (RF4t) Terwillegar Semi-detached Residential Zone

Bylaw 13912

March 1, 2005

- 1. The Uses listed as Permitted and Discretionary Uses in Section 150 of this Bylaw being the (RF4) Semi-detached Residential Zone shall be the Permitted and Discretionary Uses for this Zone.
- 2. Except as expressly modified in subsection 920.5(3), the development regulations specified in Section 150 of this Bylaw shall regulate development in this Zone.
- The following development regulations shall apply to the development of RF4t Zones within the Terwillegar Special Area, as identified on Appendix I to this Section:

Bylaw 15735 June 20 2011

June 20, 2011		
	а.	the minimum Front Setback shall be 3.0 m for Single Detached, Semi- detached, and Duplex development, unless the Development Officer, having regard for the siting and appearance of adjoining Dwellings and other Dwellings within the block face, increases the Front Setback requirement to improve sunlight exposure, views, privacy or to add general interest to the streetscape;
Bylaw 14750 December 12,	2007	
	b.	the minimum Site Area shall be 360 m ² for a Single Detached Dwelling and 225 m ² for each Semi-detached or Duplex Dwelling;
	C.	the minimum Site Width shall be 7.5 m for each Semi-detached or Duplex Dwelling and 12.0 m for each Single Detached Dwelling, with or without a Secondary Suite;
Bylaw 15735 June 20, 2011		
	d.	Side Setbacks shall be established on the following basis:

	i. the minimum Side Setback shall be 1.2 m;	
	 ii. on a corner Site where the building fronts on the Front Yard, the minimum Side Setback abutting the flanking public roadway, other than a Lane, shall be 20% of the Site Width, to a maximum of 4.5 m; and 	
	iii. on a corner Site where the building fronts on a flanking public roadway, other than a Lane, the minimum Side Setback abutting the flanking public roadway shall be 4.5 m.	
e.	entryways may be placed on the side wall of Dwellings, provided that:	
	i. the entryway is located in the rear 1/3 of the Dwelling; and	
	 ii. the entryway is not located opposite an entryway on a neighbouring Dwelling; 	
Bylaw 15735 June 20, 2011		
f.	unenclosed steps, over 0.6 m but not exceeding 1.0 m in Height to the top of the landing, accessing a side entryway, may encroach into the Side Setback, provided the encroachment does not exceed 0.9 m;	
g.	the vehicle doors of a detached Garage shall not face any flanking public roadway;	
Bylaw 14750 December 12, 2007 Bylaw 17062 July 6, 2015		
h.	the maximum Height for a detached Garage shall not exceed 5.0 m, except in the case of a Garage Suite, where the maximum Height shall be in accordance with Section 87 of this Bylaw.	
i.	notwithstanding subsection 50.3 where the vehicle doors of a detached Garage face a Lane abutting the Site, no portion of the Garage shall be located less than 3.0 m from the abutting property line;	
j.	plans of subdivision for development in this Zone must ensure that each proposed lot is serviced by both a public roadway and a Lane; and	
k.	there shall be no vehicular access to RF4t Site from a public roadway other than a Lane.	

920.6 (RF5t) Terwillegar Row Housing Zone

Bylaw 12809 May 30, 2001 Bylaw 12499 February 6, 2001 Bylaw 12961 February 4, 2002 Bylaw 13912 March 1, 2005

- 1. The Uses listed, as Permitted and Discretionary Uses in Section 160 of this Bylaw, being the (RF5) Row Housing Zone shall be the Permitted and Discretionary Uses for this Zone.
- 2. Except as expressly modified in Section 920.6 (3), the development

regulations specified in Section 160 of this Bylaw shall regulate development in this Zone.

- 3. The following development regulations shall apply to the development of RF5t Zones within the Terwillegar Special Area as identified on Appendix I to this Section:
 - a. Row Housing development, when located within the Street Oriented Residential portion of the Terwillegar Towne NASP, as amended, shall only consist of a building containing a row of a maximum of four Dwellings, joined in whole or in part, at the side only, with no Dwelling being placed over another, in whole or in part;
 - notwithstanding Section 920.6 (3)a), Row Housing development, when located within the Mixed Use Towne Square portion of the Terwillegar Towne NASP, as amended, shall be developed as per Section 160.4(1) of this Bylaw;

Bylaw 15735 June 20, 2011

С.

d

f.

the minimum Front Setback shall be 3.0 m for Row Housing, Semidetached Housing and Single Detached Housing development, unless the Development Officer, having regard for the siting and appearance of adjoining residences and other residences within the block face, increases the Front Setback requirement to, improve sunlight exposure, views and privacy or add general interest to the streetscape;

Bylaw 14750 December 12, 2007

the minimum Site Area shall be as follows:

- i. 360 m² for each Single Detached Dwelling;
- ii. 225 m² for each Semi-detached or Duplex Dwelling; and

Bylaw 15735 June 20, 2011

- iii. 183 m² for each Row Housing Dwelling.
- e. the minimum Site Width shall be 9.0 m. for each Single Detached Dwelling;

Bylaw 15735 June 20, 2011

- Side Setbacks shall be established on the following basis:
 - i. the minimum Side Setback shall be 1.2 m except that a Side Setback for buildings over 7.5 m in Height shall be 2.0 m;
 - ii. on a corner Site where the building fronts on the Front Yard, the minimum Side Setback abutting the flanking public roadway other than a Lane shall be 20% of the unit Site Width, to a maximum of 3.0 m; and
 - iii. on a corner Site where the building fronts on a flanking public roadway, other than a Lane, the minimum Side Setback abutting the flanking public roadway shall be 3.0 m;
- g. The maximum total Site Coverage shall be 50% with a maximum of 35% for a principal building and 15% for accessory buildings. Where a Garage is attached or designed as an integral part of a Dwelling, the

		maximum Site coverage for the principal building shall be 45%;
	h.	entryways may be placed on the side walls of end Dwellings, provided that:
		i. the entryway is located in the rear 1/3 of the Dwelling; and
		 the entryway is not located opposite an entryway on a neighbouring Dwelling;
Bylaw 15735 June 20, 2011		
	i.	unenclosed steps, over 0.6 m but not exceeding 1.0 m in Height to the top of the landing, accessing a side entryway, may encroach into the Side Setback, provided the encroachment does not exceed 0.9 m;
	j.	the vehicle doors of a detached Garage shall not face any flanking public roadway;
	k.	notwithstanding Section 50.3 where the vehicle doors of a detached Garage face a Lane abutting the Site, no portion of the Garage shall be located less than 3.0 m from the abutting property line;
Bylaw 14750 December 12, Bylaw 17062 July 6, 2015	2007	
-	Ι.	the maximum Height for a detached Garage shall not exceed 5.0 m, except in the case of a Garage Suite, where the maximum Height shall be in accordance with Section 87 of this Bylaw.
Bylaw 17422 November 16, Effective Date:		1, 2015
	m.	plans of subdivision or condominium plans in this Zone must ensure

plans of subdivision or condominium plans in this Zone must ensure that each proposed Lot, or unit in the case of a bareland condominium or condominium conversion, is accessed by a public roadway, a public Lane, condominium common property, or a unit characterizing condominium common property.

920.7 Zones Created by Special Area Provisions

The Zones as contained in subsections 920.7 to 920.9 have been created in accordance with Section 900 of this Bylaw.

920.8 (TSDR) Terwillegar Single Detached Residential Zone

Bylaw 12961 February 4, 2002

1. General Purpose

Bylaw 14750 December 12, 2007

The purpose of this Zone is to provide for street oriented Single Detached Housing, with the opportunity for Secondary Suite development.

2. Permitted Uses

a. Limited Group Homes

b. Minor Home Based Business

Bylaw 14750 December 12, 2007

- c. Secondary Suites
- d. Single Detached Housing
- e. Fascia On-premises Signs

3. Discretionary Uses

- a. Child Care Services
- b. Garage Suites

Bylaw 15036

February 2, 2009

- c. Garden Suites:
 - i. on corner lots; or
 - ii. on lots fronting onto a service road; or
 - iii. lots backing onto a lane adjacent to an arterial road that is separated from the lane by a landscaped boulevard; or
 - iv. lots where a Side or Rear Lot Line abuts a Site in a Row Housing, Apartment, or Community Services Zone, or any Site in a Zone where Public Parks are a Permitted Use, or is not separated from these Sites by a public roadway more than 10.0 m wide.
- d. Group Homes

Bylaw 15953

November 13, 2012

- e. Lodging Houses
- f. Major Home Based Business
- g. Religious Assembly
- h. Residential Sales Centres

Bylaw 14750

December 12, 2007

- i. Semi-detached Housing, and Duplex Housing, where the Side Lot Line abuts a Site in a Commercial, Row Housing or Apartment Zone, or is not separated from it by a public roadway more than 10.0 m wide
- j. Freestanding On-premises Signs
- k. Temporary On-premises Signs

4. Development Regulations for Permitted and Discretionary Uses

Bylaw 14750

December 12, 2007

- a. the minimum Site area shall be 360 m² for each Single Detached Dwelling.
- b. the minimum Site Width shall be 12.0 m;
- c. the minimum Site Depth shall be 30.0 m;

Bylaw 17831 November 28, 20	116			
d. the maximum Height shall not exceed 10.0 m;				
Bylaw 16733 July 6, 2015				
e.	the maximum total Site Coverage shall not exceed 40%, with a maximum of 28% for a principal building and a maximum of 12% for Accessory buildings. Where a Garage is attached to or designed as an integral part of the principal building, the maximum total Site Coverage for the principal building shall be 40%;			
Bylaw 15735 June 20, 2011 f.	the minimum Front Setback shall be 3.0 m;			
Bylaw 15735				
June 20, 2011 g.	the minimum Rear Setback shall be 7.5 m except in the case of a corner Site where it shall be 4.5 m;			
Bylaw 15735 June 20, 2011				
h.	Side S	Side Setbacks shall be established on the following basis:		
	i.	Side Setbacks shall total at least 20% of the Site Width, with a minimum Side Setback of 1.2 m;		
	ii.	where there is no Lane abutting the Site, one Side Setback shall be at least 3.0 m for vehicular access, unless there is an attached Garage or a Garage that is an integral part of a Dwelling;		
	iii.	on a corner Site where the building fronts on the Front Yard the minimum Side Setback, abutting the flanking public roadway, other than a Lane, shall be 20% of the Site Width, to a maximum of 3.0 m; and		
	iv.	on a corner Site where the building fronts on a flanking public roadway, other than a Lane, the minimum Side Setback abutting the flanking public roadway shall be 3.0 m;		
	i.	Separation Space shall be provided between two or more Dwellings on separate Sites or between portions of Dwellings on the same Site, in accordance with Section 48 of this Bylaw, except that:		
		A. the width of a front Privacy Zone shall not be required to exceed the width of the minimum Front Yard specified in this Zone;		
		B. it shall not be required between a Garage Suite and the associated principal Dwelling on the same Site.		
j.	entryw	vays may be placed on the side wall of Dwellings, provided that:		
Bylaw 15036 February 2, 2009 Bylaw 15735 June 20, 2011)			
	i.	the width of a front Privacy Zone shall not be required to exceed the width of the minimum Front Setback specified in this Zone;		
	ii.	it shall not be required between a Garage Suite or Garden Suite and the associated principal Dwelling on the same Site.		

Bylaw 15735

June 20, 2011

k. unenclosed steps, over 0.6 m but not exceeding 1.0 m in Height to the top of the landing, accessing a side entryway, may encroach into the Side Setback, provided the encroachment does not exceed 0.9 m;

Bylaw 15735 June 20, 2011

- I. the minimum Setback for a front attached Garage from the Front Lot Line shall be 5.5 m;
- m. the vehicle doors of a detached Garage shall not face any flanking public roadway;
- n. the maximum Height for a detached Garage shall not exceed 5.0 m;
- o. notwithstanding subsection 50.3 where the vehicle doors of a detached Garage face a Lane abutting the Site, no portion of the Garage shall be located less than 3.0 m from the abutting property line;

Bylaw 14750

December 12, 2007

- p. Secondary Suites shall comply with Section 86 of this Bylaw; and
- q. Signs shall comply with the regulations found in the Schedule 59A.

5. Additional Development Regulations for Discretionary Uses

Bylaw 14750

December 12, 2007

- a. the minimum Site Area shall be 300 m² for each Semi-detached or Duplex Dwelling.
- notwithstanding subsection 920.8(4)(b) the minimum Site Width shall be
 7.5 m for each Semi-detached or Duplex Dwelling;

Bylaw 14750 December 12, 2007 Bylaw 15036 February 2, 2009

c. Garage Suites and Garden Suites shall comply with Section 87 of this Bylaw.

920.9 (TSLR) Terwillegar Small Lot Residential Zone

1. General Purpose

Bylaw 14750

December 12, 2007

The purpose of this Zone is to provide for street oriented Single Detached Housing on small lots as a more intensive form of development on small lots, with the opportunity for Secondary Suite development.

2. Permitted Uses

- a. Limited Group Homes
- b. Minor Home Based Business

Bylaw 14750

December 12, 2007

c. Secondary Suites

- d. Single Detached Housing
- e. Fascia On-premises Signs

3. Discretionary Uses

- a. Child Care Services
- b. Garage Suites

Bylaw 15036

February 2, 2009 c. Garden Suites:

- Galden Suites.
 - i. on corner lots; or
 - ii. on lots fronting onto a service road; or
 - iii. lots backing onto a lane adjacent to an arterial road that is separated from the lane by a landscaped boulevard; or
 - iv. lots where a Side or Rear Lot Line abuts a Site in a Row Housing, Apartment, or Community Services Zone, or any Site in a Zone where Public Parks are a Permitted Use, or is not separated from these Sites by a public roadway more than 10.0 m wide.
- d. Group Homes

Bylaw 15953

November 13, 2012

- e. Lodging Houses
- f. Major Home Based Business
- g. Religious Assembly
- h. Residential Sales Centres

Bylaw 14750

December 12, 2007

i. Semi-detached Housing, and Duplex Housing where the Side Lot Line abuts a lot in a Commercial, Row Housing or Apartment Zone, or is not separated from it by a public roadway more than 10.0 m wide

Bylaw 17403 October 19, 2015

Effective Date: February 1, 2016

- j. Urban Outdoor Farms
- k. Freestanding On-premises Signs
- I. Temporary On-premises Signs

4. Development Regulations for Permitted and Discretionary Uses

Bylaw 14750

December 12, 2007

- a. the minimum Site Area shall be 312 m² for each Single Detached Dwelling;
- b. the minimum Site Width shall be 10.4 m;
- c. the minimum Site Depth shall be 30.0 m;

Bylaw 17831 November 28, 20	016		
d.	the maximum Height shall not exceed 10.0 m;		
Bylaw 16733 July 6, 2015 e.	the maximum total Site Coverage shall not exceed 45%, inclusive of an attached Garage and any other Accessory buildings;		
Bylaw 15735 June 20, 2011 f.	the minimum Front Setback shall be 3.0 m;		
Bylaw 15735 June 20, 2011 g.	the mi	nimum Rear Setback shall be 7.5 m except in the case of a corner Site	
•	where it shall be 4.5 m;		
Bylaw 15735 June 20, 2011 h.	Side S	etbacks shall be established on the following basis:	
	i.	Side Setbacks shall total at least 20% of the Site Width, with a minimum Side Setback of 1.2 m;	
	II.	on a corner Site where the building fronts on the Front Yard, the minimum Side Setback abutting the flanking public roadway, other than a Lane, shall be 20% of the Site Width, to a maximum of 3.0 m; and	
	iii.	on a corner Site where the building fronts on a flanking public roadway, other than a Lane, the minimum Side Setback abutting the flanking public roadway shall be 3.0 m;	
	Single Detached Housing shall be developed in accordance with the following regulations:		
	i.	all Dwellings on Sites not abutting a Lane shall include a front attached Garage;	
	ii.	identical floor plans with similar front elevations, must be separated by a minimum of one Site, unless finishing treatments are substantially different;	
	iii.	a graduated transition shall be required between different housing styles that shall be accommodated by varied roof lines, architectural projections and the interjection of bi-level or split level designs between bungalow and two Storey designs; and	
	iv.	Dwellings on Corner Lots shall have flanking side treatments similar to the front elevation;	
Bylaw 14750 December 12, 20 Bylaw 15036	007		
February 2, 2009 j.	Separation Space shall be provided between two or more Dwellings on separate Sites or between portions of Dwellings on the same Site, in accordance with Section 48 of this Bylaw, except that:		
Bylaw 15735 June 20, 2011	i.	the width of a front Privacy Zone shall not be required to exceed the	

width of the minimum Front Setback specified in this Zone;

- ii. it shall not be required between a Garage Suite or Garden Suite and the associated principal Dwelling on the same Site.
- k. entryways may be placed on the side wall of Dwellings, provided that:
 - i. the entryway is located in the rear 1/3 of the Dwelling; and
 - ii. the entryway is not located opposite an entryway on a neighbouring Dwelling;

Bylaw 15735

June 20, 2011

I. unenclosed steps, over 0.6 m but not exceeding 1.0 m in Height to the top of the landing, accessing a side entryway, may encroach into the Side Setback, provided the encroachment does not exceed 0.9 m;

Bylaw 15735

June 20, 2011

- m. the minimum Setback for a front attached Garage from the Front Lot Line shall be 5.5 m;
- n. the vehicle doors of a detached Garage shall not face any flanking public roadway;
- o. the maximum Height for a detached Garage shall not exceed 5.0 m;
- p. notwithstanding subsection 50.3 where the vehicle doors of a detached Garage face a Lane abutting the Site, no portion of the Garage shall be located less than 3.0 m from the abutting property line;

Bylaw 14750

December 12, 2007

- q. Secondary Suites shall comply with Section 86 of this Bylaw; and
- r. Signs shall comply with the regulations found in the Schedule 59A.

5. Additional Development Regulations for Discretionary Uses

Bylaw 12961 February 4, 2002 Bylaw 14750 December 12,2007

a. the minimum Site Area shall be 300 m² for each Semi-detached or Duplex Dwelling;

Bylaw 12961 February 4, 2002

b. subsection 920.9(4)(b), the minimum Site Width shall be 7.5 m for each Semi-detached or Duplex Dwelling;

Bylaw 14750 December 12, 2007 Bylaw 15036 February 2, 2009

c. Garage Suites and Garden Suites shall comply with Section 87 of this Bylaw.

Bylaw 17403 October 19, 2015 Effective Date: February 1, 2016

d. Urban Outdoor Farms shall comply to Section 98 of this Bylaw.

920.10 (TMU) Terwillegar Mixed Use Zone

1. General Purpose

The purpose of this Zone is to provide for mixed Use development in Terwillegar.

2. Discretionary Uses

- a. Basic Services
 - i. Extended Medical Treatment Services
 - ii. Government Services
 - iii. Minor Impact Utility Services
- b. Commercial
 - i. Automotive and Equipment Repair Shops
 - Bars and Neighbourhood Pubs, not to exceed 200 occupants and 240 m² of Public Space if adjacent to or across a Lane from a Site zoned residential
 - iii. Business Support Services
 - iv. Commercial Schools
 - v. Convenience Retail Stores

Bylaw 16224 September 10, 2012

- vi. Creation and Production Establishments
- vii. Equipment Rentals, provided that all equipment and goods for rent are contained within an enclosed building
- viii. Gas Bars
- ix. General Retail Stores
- x. Health Services
- xi. Household Repair Services
- xii. Minor Alcohol Sales
- xiii. Minor Amusement Establishments
- xiv. Minor Service Stations
- xv. Veterinary Services
- xvi. Mobile Catering Food Services
- xvii. Nightclubs, but not to exceed 200 occupants nor 240 m² of Public Space if adjacent to or across a Lane from a Site zoned residential
- xviii. Personal Service Shops
- xix. Professional, Financial and Office Support Services
- xx. Recycling Depots
- xxi. Restaurants, not to exceed 200 occupants and 120 m² of Public Space if adjacent to or across a Lane from a Site zoned residential

Bylaw 16224 September 10, 2012

- xxii. Secondhand Stores
- xxiii. Spectator Entertainment Establishments
- xxiv. Specialty Food Services, not to exceed 100 occupants and 120 m² of Public Space, if adjacent to or across a Lane from a Site zoned residential

Bylaw 17403 October 19, 2015 Effective Date: February 1, 2016

- xxv. Urban Indoor Farms
- xxvi. Urban Outdoor Farms
- c. Community, Educational, Recreational, and Cultural Services
 - i. Community Recreation Services
 - ii. Child Care Services
 - iii. Indoor Participant Recreation Services
 - iv. Private Clubs
 - v. Private Education Services
 - vi. Public Education Services
 - vii. Public Libraries and Cultural Exhibits
 - viii. Religious Assembly
- d. Residential
 - i. Apartment Housing
 - ii. Row Housing
 - iii. Stacked Row Housing
- e. Residential-Related
 - i. Residential Sales Centres
 - ii. Major Home Based Business
 - iii. Minor Home Based Business
- f. Signs
 - i. Fascia On-premises Signs
 - ii. Freestanding On-premises Signs
 - iii. Projecting On-premises Signs
 - iv. Roof On-premises Signs
 - v. Temporary On-premises Signs

3. Development Regulations for Discretionary Uses

The following development regulations shall apply to the development of those TMU Zones within the Terwillegar Special Area as identified on Appendix I to this Section:

- a. the maximum total Floor Area Ratio shall be 2.5;
- b. the maximum total residential Density shall be 125 Dwellings/ha;

Bylaw 17831 November 28, 2016

c. the maximum Height shall not exceed 14.0 m. The maximum Height for architectural features such as steeples, clock towers and façade details shall be 26.0 m;

Bylaw 16733 July 6, 2015 Bylaw 17831 November 28, 2016

d. at Grade Frontage abutting the roadways which form the Town Square intersection as shown in the Terwillegar Towne Neighbourhood Area Structure Plan shall be developed with non-Residential Uses except that on site parking shall not be developed abutting these roadways;

Bylaw 16733 July 6, 2015

- e. all at Grade commercial development shall be pedestrian-oriented;
- f. all buildings fronting on public roadways shall include the following:
 - i. display windows and entryways that front on the public sidewalk associated with the public roadway and either:
 - A. a canopy, with a minimum width of 2.0 m and a minimum of 4.0 m or one Storey above grade; or
 - B. a continuous arcade, with a minimum width of 4.0 m and between 4.0 m and 6.0 m above grade;

Bylaw 15735 June 20, 2011

g. there shall be no minimum Front Setback requirement for ground related Non-residential development; however, any Yards shall maintain an architectural presence at the front property line;

Bylaw 15735 June 20, 2011

- h.
- a minimum Setback of 7.5 m in Depth shall be provided where the Rear or Side Lot Line of a Non-residential Use abuts a Residential Zone;

Bylaw 15735

June 20, 2011 i.

- the minimum Setback requirements for ground related Residential Uses shall be established on the following basis:
 - i. the minimum Front Setback shall be 3.0 m;
 - the minimum Side Setback shall be 2.0 m with an additional 1.0 m for each Storey or partial Storey for developments above two Storeys in Height;

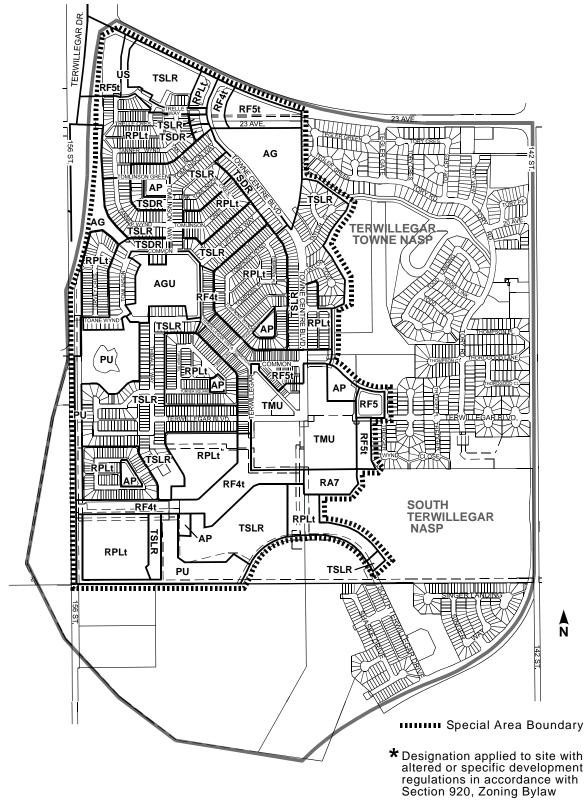
- iii. the minimum Side Setback shall be 4.5 m in Depth where it abuts a flanking public roadway other than a Lane; and
- iv. the minimum Rear Setback shall be 7.5 m;
- j. a minimum Private Outdoor Amenity Area shall be provided in accordance with the following:
 - i. 30 m² per Family Oriented Dwelling, any part of which is contained in the lowest Storey; and
 - ii. 15 m² per Family Oriented Dwelling, no part of which is contained in the lowest Storey.
- a minimum Amenity Area of 9.0 m² per Family Oriented Dwelling shall be provided and developed as childrens' play space and be aggregated into areas of not less than 50 m² for developments containing 20 or more Family Oriented Dwellings;
- I. recreational facilities that require a user charge that are provided in addition to the minimum required Amenity Area shall be exempt from Floor Area Ratio calculations;
- m. Recycling Depots shall be developed as an Accessory Use only and shall be contained within an enclosed building:
- n. loading, storage and trash collection areas shall be located to the rear or sides of the principal building and shall be screened from view from any adjacent Sites or public roadways, in accordance with subsection 55.4; and
- o. Signs shall comply with the regulations found in Schedule 59D.

Bylaw 17403 October 19, 2015 Effective Date: February 1, 2016

- p. Urban Indoor Farms shall comply with Section 98 of this Bylaw.
- q. Urban Outdoor Farms shall comply with Section 98 of this Bylaw.

Special Area, Terwillegar

Appendix I to Section 920 of Bylaw 12800 as amended by Bylaw 11318 and subsequent appropriate Bylaws.



930 Special Area Ellerslie Industrial

930.1 General Purpose

The purpose of this designation is to designate a portion of the Ellerslie Area Structure Plan as shown on Appendix I to this Section, as a Special Area and to adopt appropriate land use regulations for this Special Area in order to achieve the objectives of the Ellerslie Area Structure Plan, as adopted under Bylaw 11870, as amended.

930.2 Application

The designation, location and boundaries of each underlying Land Use Zone affected or created through Section 930 shall apply as indicated on Appendix I to this Section.

The Ellerslie Industrial Business Zone may be applied to all Lands within the Special Area and shall be applied to all Lands in the Special Area that are adjacent to Parsons Road, a Commercial Zone, a Residential Zone, a storm water management facility or the private open space corridor, defined in the Ellerslie Area Structure Plan.

The Ellerslie Medium Industrial Zone may be applied to lands within the Special Study area that are located on interior Sites, adjacent to local industrial roadways, and shall not be applied to lands in the Special Area that are adjacent to Parsons Road, a Commercial Zone, a Residential Zone, a storm water management facility or the private open space corridor, defined in the Ellerslie Area Structure Plan.

930.3 Land Use Zones Created by Special Area Provisions

The Land Use Zones, as contained in subsections 930.4 and 930.5, have been created in accordance with Section 900 of this Bylaw.

930.4 (EIB) Ellerslie Industrial Business Zone

Bylaw 12819 June 18, 2001

1. General Purpose

The purpose of this Zone is to provide for light industrial businesses and high technology development that carries out their operations such that no nuisance factor is created or apparent outside an enclosed building and such that the Zone is compatible with any adjacent Non-industrial Zone.

2. Permitted Uses

- 1. Auctioneering Establishments, provided that all goods and equipment to be auctioned are stored and displayed within an enclosed building
- 2. Business Support Services
- 3. Equipment Rentals, provided that all equipment and goods for rent are contained within an enclosed building
- 4. General Industrial Uses

Bylaw 16224 September 10, 2012

5. Major Service Stations

Bylaw 16224 September 10, 2012

- 6. Minor Service Stations
- 7. Professional, Financial and Office Support Services
- 8. Special Industrial Uses

Bylaw 17901 March 6, 2017

- 9. Fascia On-premises Signs
- 10. Freestanding On-premises Signs
- 11. Projecting On-premises Signs
- 12. Temporary On-premises Signs

3. Discretionary Uses

- 1. Automotive and Equipment Repair Shops
- 2. Automotive and Minor Recreation Vehicle Sales/Rentals
- 3. Bars and Neighbourhood Pubs, not to exceed 200 occupants nor 240 m² of Public Space, if adjacent to or across a Lane from a Site zoned residential

Bylaw 16224 September 10, 2012

- 4. Child Care Services
- 5. Commercial Schools
- 6. Convenience Retail Stores
- 7. Convenience Vehicle Rentals
- 8. Fleet Services
- 9. Funeral, Cremation and Interment Services

Bylaw 17403

October 19, 2015 Effective Date: February 1, 2016

- 10. Greenhouses, Plant Nurseries and Garden Centres
- 11. Health Services
- 12. Indoor Participant Recreation Services
- 13. Limited Contractor Services

Bylaw 16224 September 10, 2012

- 14. Media Studios
- 15. Mobile Catering Food Services
- 16. Nightclubs, not to exceed 200 occupants nor 240 m² of Public Space, if adjacent to or across a Lane from a Site zoned residential

- 17. Outdoor Participant Recreation Services
- 18. Personal Service Shops
- 19. Private Clubs
- 20. Rapid Drive-through Vehicle Services
- 21. Recycled Materials Drop-off Centres
- 22. Recycling Depots
- 23. Religious Assembly, excluding rectories, manses, dormitories, convents, monasteries and other residential buildings
- 24. Residential Sales Centres
- 25. Restaurants, not to exceed 200 occupants nor 240 m² of Public Space, if adjacent to or across the Lane from a Site zoned residential
- 26. Specialty Food Services

Bylaw 17901

- March 6, 2017
 - 27. Urban Gardens

Bylaw 17403 October 19, 2015 Effective Date: February 1, 2016

- 28. Urban Indoor Farms
- 29. Urban Outdoor Farms
- 30. Veterinary Services

Bylaw 15892 October 11, 2011

- 31. Minor Digital Off-premises Signs
- 32. Minor Digital On-premises Off premises Signs
- 33. Minor Digital On-premises Signs

4. Development Regulations for Permitted and Discretionary Uses

- 1. where this Zone is applied along a major collector or higher standard public roadway, the minimum Site Frontage shall be 30.0 m, unless access is provided from a service road;
- 2. the maximum Floor Area Ratio shall be 1.2;

Bylaw 15735 June 20, 2011

> 3. a minimum Setback of 6.0 m shall be required where any lot line of a Site abuts a public roadway, other than a Lane, abuts the property line of a Commercial Zone, a Residential Zone, a storm water management facility or the private open space corridor, as defined in the Ellerslie Area Structure Plan;

Bylaw 15735 June 20, 2011

4. all Setbacks shall be landscaped in accordance with Section 55 of this Bylaw;

Bylaw 15735 June 20, 2011

- 5. no parking, loading, storage, trash collection, outdoor service or display area shall be permitted within a Setback;
- 6. the maximum Height shall not exceed 12.0 m nor three Storeys, except that the Development Officer shall permit a greater Height for a building housing a General Industrial Use up to a maximum of 14.0 m where this is required to facilitate the industrial development of the Use involved;
- 7. all developments shall comply with the Performance Standards of Section 57 for the IB Zone;
- 8. all storage, display or parking areas shall be hardsurfaced in accordance with subsection 54.6 of this Bylaw;
- all display and storage areas that abut any Zone, other than an Industrial Zone shall be screened in accordance with the provisions of subsection 55.4(4) of this Bylaw;

Bylaw 17727

August 22, 2016

- 10. any trash collection area, open storage area, or outdoor service area including any loading, unloading or vehicle service area that is visible from any adjoining Site, shall be screened from view from the adjoining Site. Landscaping, planting, berming, masonry walls, wood Fencing or other man made features shall be provided from the ground to a Height of 1.8 m to block the view from an adjoining Site;
- 11. lighting for the display, storage and parking areas shall be mounted on lamp standards or building walls and no exposed bulbs or strings of lights shall be used. Lighting shall be in accordance with Section 51 of this Bylaw; and
- 12. Signs shall comply with the regulations found in Schedule 59J.

Bylaw 17403 October 19, 2015 Effective Date: February 1, 2016

13. Urban Gardens shall comply with Section 98 of this Bylaw.

5. Additional Development Regulations for Discretionary Uses

- 1. Convenience Retail Stores, Child Care Services, Specialty Food Services, Restaurants, Bars and Neighbourhood Pubs, Nightclubs and Personal Service Shops shall be sited in accordance with the following:
 - a. as part of an office or industrial project where such Discretionary Uses are intended to service and support the principal industrial or office Use.
- 2. Health Services, Indoor Participant Recreation Services and Outdoor Participant Recreation Services shall be sited in accordance with the following:
 - a. on Sites located on major collector or higher standard public roadways that provide access to a residential area or provide locational convenience to both residents and users of the industrial area.
- 3. The size, location, screening and Landscaping of the outdoor vehicular display areas for Automotive and Minor Recreational Vehicle Sales/Rentals shall be subject to the approval of the Development Officer, who shall ensure that

development of the Site is compatible with the appearance of Site design of surrounding developments.

- 4. The following regulations shall apply to Religious Assembly developments:
 - a. Sites shall be limited to those that are either adjacent to a major arterial or collector roadway or located on the periphery of the industrial area;
 - b. where the development is to be located in an existing building that contains a number of bays, the Site size specified in Section 71 shall be considered to be the entire parcel upon which the building is sited; and
 - c. the Development Officer may require additional building Setbacks, Landscaping and screen planting requirements to ensure compatibility with adjacent Uses, having due regard to surrounding existing and future development allowed under this Zone. However, the Development Officer may refuse an application for Religious Assembly development if the adjacent industrial development is incompatible with the proposed development, having regard to noise, odours or other performance characteristics of the industrial development.

Bylaw 17403 October 19, 2015 Effective Date: February 1, 2016

- d. Urban Indoor Farms shall comply with Section 98 of this Bylaw.
- e. Urban Outdoor Farms shall comply with Section 98 of this Bylaw.

930.5 (EIM) Ellerslie Medium Industrial Zone

1. General Purpose

Bylaw 17831 November 28, 2016

The purpose of this Zone is to establish a high quality Industrial Zone for those manufacturing, processing, assembly, distribution, service and repair Uses that carry out a portion of their operation outdoors or require outdoor storage areas. In general, any nuisance factor associated with the Uses in this Zone shall not extend beyond the boundaries of the Site and these Sites shall be located on Interior Sites adjacent to local industrial public roadways, such that these Uses are separated from nearby residential and community zones by a higher quality industrial business zone.

2. Permitted Uses

- 1. Animal Hospitals and Shelters
- 2. Auctioneering Establishments
- 3. Equipment Rentals
- 4. General Contractor Services
- 5. General Industrial Uses

Bylaw 17403 October 19, 2015 Effective Date: February 1, 2016

Urban Indoor Farms

Bylaw 12961 February 4, 2002

6.

- 7. Vehicle and Equipment Sales/Rentals
- 8. Fascia On-premises Signs
- 9. Freestanding On-premises Signs
- 10. Projecting On-premises Signs
- 11. Temporary On-premises Signs

3. Discretionary Uses

- 1. Automotive and Equipment Repair Shops
- 2. Fleet Services
- 3. Recycling Depots
- 4. Recycled Materials Drop-off Centres

Bylaw 17901 March 6, 2017

5. Urban Gardens

Bylaw 17403 October 19, 2015 Effective Date: February 1, 2016

6. Urban Outdoor Farms

Bylaw 15892 October 11, 2011

- 7. Minor Digital Off-premises Signs
- 8. Minor Digital On-premises Off premises Signs
- 9. Minor Digital On-premises Signs

4. Development Regulations for Permitted and Discretionary Uses

1. the maximum Floor Area Ratio shall be 2.0;

Bylaw 15735 June 20, 2011

2. a minimum Setback of 3.0 m shall be required where any lot line of a Site abuts a public roadway, other than a Lane;

Bylaw 15735 June 20, 2011

3. all Setbacks shall be Landscaped in accordance with Section 55 of this Bylaw;

Bylaw 15735 June 20, 2011

- 4. no parking, loading, storage, trash collection, outdoor service or display area shall be permitted within a Setback;
- 5. all display and storage areas that abut any Zone other than an Industrial

Zone shall be screened in accordance with the provisions of subsection 55.4(4) of this Bylaw;

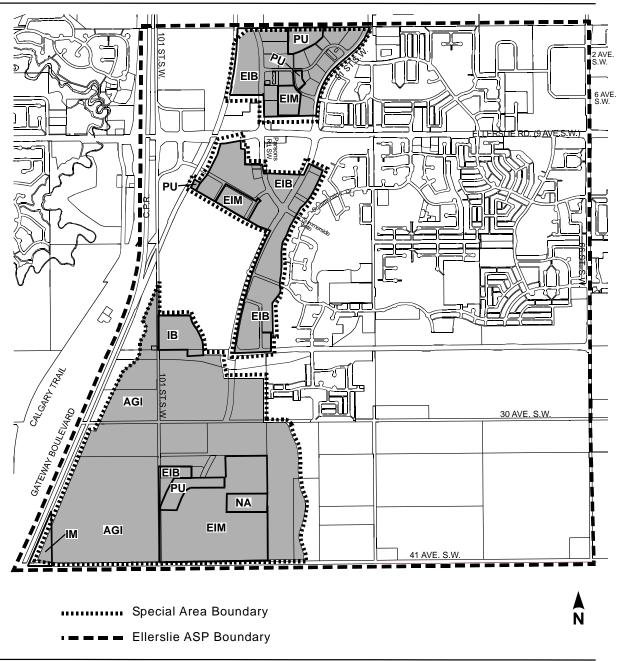
Bylaw 17727 August 22, 2016

- 6. any trash collection area, open storage area, or outdoor service area, including any loading, unloading or vehicle service area that is visible from any adjoining Site shall be screened from view from the adjoining Site. Landscaping, planting, berming, masonry walls, wood Fencing or other man made features shall be provided from the ground to a Height of 1.8 m to block the view from an adjoining Site;
- 7. the maximum building Height shall be 18.0 m;
- 8. lighting for display, storage and parking areas shall be mounted on lamp standards or building walls and no exposed bulbs or strings of lights shall be used. Lighting shall be in accordance with Section 51 of this Bylaw;
- 9. Signs shall comply with the regulations found in Schedule 59J; and
- 10. all developments shall comply with the Performance Standards of Section 57 for the IM Zone.

Bylaw 17403 October 19, 2015 Effective Date: February 1, 2016

- 11. Urban Indoor Farms shall comply with Section 98 of this Bylaw.
- 12. Urban Outdoor Farms shall comply with Section 98 of this Bylaw.

Special Area, Ellerslie Industrial Appendix I to Section 930 of Bylaw 12800 as amended by Bylaw 12418 and subsequent appropriate Bylaws.



Bylaw 16151 July 3, 2012

940 Special Area Griesbach

940.1 General Purpose

The purpose of this designation is to designate Griesbach as shown on Appendix I to this Section, as a Special Area and to adopt appropriate land use regulations for this Special Area in order to achieve the objectives of the Griesbach Neighbourhood Area Structure Plan, as adopted by Bylaw 12936, as amended.

940.2 Application

The designation, location, and boundaries of each underlying Land Use Zone affected or created through Section 940 shall apply as indicated on Appendix <u>I</u> to this Section.

940.3 Zones Created by Special Area Provisions

Zones, as contained in Sections 940.5 and 940.6, have been created in conformance with Section 900.2(5) of this Bylaw.

940.4 Regulations of Conventional Zones Altered by Special Area Provisions

The development regulations of Subsections 940.7 and 940.8 shall be applied in place of, or in addition to, the regulations of RF5 (Section 160) and RA7 (Section 210) in this Bylaw.

940.5 (GLD) Griesbach Low Density Residential Zone

1. General Purpose

Bylaw 14750 December 12, 2007

> To provide for street oriented low density housing with opportunities for a limited amount of Row Housing and Secondary Suites under certain conditions, in accordance with the design objectives in the Griesbach Neighbourhood Area Structure Plan.

2. Area of Application

Those portions of Section 29-53-24-4 shown as 'GLD' on Appendix I.

3. Permitted Uses

- a. Duplex Housing
- b. Limited Group Homes
- c. Minor Home Based Business
- d. Row Housing, limited to four Dwellings per structure

Bylaw 14750 December 12, 2007

- e. Secondary Suites
- f. Semi-detached Housing

g. Single Detached Housing

Bylaw 17403 October 19, 2015 Effective Date: February 1, 2016

- h. Urban Gardens
- i. Fascia On-premises Signs
- j. Temporary On-premises Signs

4. Discretionary Uses

a. Child Care Services

Bylaw 15036 February 2, 2009

- b. Garage Suites:
 - i. on corner lots; or
 - ii. on lots fronting onto a service road; or
 - iii. lots backing onto a lane adjacent to an arterial road that is separated from the lane by a landscaped boulevard; or
 - iv. lots where a Side or Rear Lot Line abuts a Site in a Row Housing, Apartment, or Community Services Zone, or any Site in a Zone where Public Parks are a Permitted Use, or is not separated from these Sites by a public roadway more than 10.0 m wide.

Bylaw 15036 February 2, 2009

- c. Garden Suites:
 - i. on corner lots; or
 - ii. on lots fronting onto a service road; or
 - iii. lots backing onto a lane adjacent to an arterial road that is separated from the lane by a landscaped boulevard; or
 - iv. lots where a Side or Rear Lot Line abuts a Site in a Row Housing, Apartment, or Community Services Zone, or any Site in a Zone where Public Parks are a Permitted Use, or is not separated from these Sites by a public roadway more than 10.0 m wide.
- d. Group Homes

Bylaw 15953 November 13, 2012

- e. Lodging Houses
- f. Major Home Based Business
- g. Residential Sales Centres

Bylaw 17403 October 19, 2015 Effective Date: February 1, 2016

h. Urban Outdoor Farms

5. Development Regulations

- a. The minimum Site Area shall be:
 - i. 270 m² per Single Detached Dwelling;
 - ii. 210 m² per Duplex Dwelling;
 - iii. 240 m² per Semi-detached Dwelling; and
 - iv. 180 m² per Row Housing Dwelling.
- b. The minimum Site Width shall be:
 - i. 9.0 m per Single Detached Dwelling;
 - ii. 7.0 m per Duplex Dwelling;
 - iii. 8.0 m per Semi-detached Dwelling; and
 - iv. 6.0 m per Row House Dwelling.
- c. The total number of Row Housing Dwellings shall not exceed more than 5% of the total estimated number of Dwellings in the GLD Zone.

Bylaw 16733 July 6, 2015

- d. The maximum building Height shall not exceed 12.0 m in accordance with Section 52 and provided that no eave line shall have a Height greater than 9.0 m from Grade.
- e. The maximum total Site Coverage:

Bylaw 16733 July 6, 2015

- i. for Sites with a Site Width less than 12.0 m shall not exceed 49% Site Coverage, with a maximum of 35% for a principal building and a maximum of 14% for Accessory buildings. Where a Garage is attached to or designed as an integral part of a Dwelling, the maximum Site Coverage for the principal building shall be 49%.
- ii. for Sites with a Site Width of 12.0 m or greater shall not exceed 45% Site Coverage, with a maximum of 33% for a principal building and a maximum of 12% for Accessory buildings. Where a Garage is attached to or designed as an integral part of a Dwelling, the maximum Site Coverage for the principal building shall be 45%.
- iii. Notwithstanding i) and ii) above, the maximum site coverage for Row Housing Dwellings shall not exceed 49% Site Coverage, with a maximum of 35% for a principal building and a maximum of 14% for Accessory buildings. Where a Garage is attached to or designed as an integral part of a Dwelling, the maximum Site Coverage for the principal building shall be 49%.

Bylaw 15735 June 20, 2011

f.

The minimum Front Setback shall be 3.0 m, except it shall be 1.0 m for Row Housing.

Bylaw 15735 June 20, 2011

g. The minimum Rear Setback shall be 7.5 m, except in the case of a corner lot it shall be 4.5 m. The minimum distance from the Rear Lot Line to a detached

garage where the vehicle doors face the Lane shall be 1.2 m.

Bylaw 15735 June 20, 2011 h.

- Side Setbacks shall be established on the following basis:
 - i. Side Setbacks shall be a minimum of 1.2 m;
 - ii. where there is no Lane abutting the Site, one Side Setback shall be at least 3.0 m for vehicle access unless there is an attached Garage or a Garage that is an integral part of a Dwelling;
 - iii. on a corner Site where the Dwelling fronts on the Front Yard, the minimum Side Setback abutting the flanking public roadway other than a Lane shall be 20% of the Site Width to a maximum of 3.0 m; and
 - iv. on a corner Site where the Dwelling fronts on a flanking public roadway other than a Lane, the minimum Side Setback abutting the flanking public roadway shall be 3.0 m.
- i. Signs shall comply with Schedule 59A.
- j. An application for subdivision to create lots intended for Row Housing Dwellings shall be accompanied by a calculation determining the maximum potential number of Dwelling units in the GLD Zone.
- k. For Semi-detached Housing and Row Housing development, the following shall apply:
 - i. the identity of individual Semi-detached Housing or Row Housing Dwellings shall be defined through the use of architectural features that may include such things as individual rooflines or roofline features, projection or recession of the façade, individual porches or entrance features and other treatments within the context of a unified building;
 - ii. there shall be continuous frontage of Dwellings along the Site Frontage; and
 - iii. each Dwelling, with street frontage shall have an entrance that fronts onto the street.

Bylaw 14750

December 12, 2007

I. Secondary Suites shall comply with Section 86 of this Bylaw.

Bylaw 15036

February 2, 2009

- m. Garage Suites and Garden Suites shall comply with Section 87 of this Bylaw.
- n. On Corner Lots the façades of a structure that face the front and flanking public roadways shall have consistent design elements, in terms of building materials and architectural features.
- o. Each Dwelling that is adjacent to a public roadway other than a Lane, shall have an entrance door or entrance feature such as a front porch, deck or landing area oriented to the roadway.

Bylaw 16733

July 6, 2015

p. For Row Housing, a minimum Private Outdoor Amenity area, at Grade, of 13 m² per Dwelling shall be provided. Bylaw 14750 December 12, 2007

q. The maximum number of Dwellings per lot shall be as follows:

Bylaw 15036 February 2, 2009

- i. where Single Detached Housing is developed in this Zone, a maximum of one Single Detached Dwelling per lot, and, where the provisions of this Bylaw are met, up to one Secondary Suite, Garage Suite or Garden Suite per lot shall be allowed;
- ii. where Semi-detached Housing, Duplex Housing are developed in this Zone, a maximum of two Dwellings per lot shall be allowed; and
- iii. where Row Housing is developed in this Zone, a maximum of sixteen Dwellings per lot shall be allowed.
- r. Where Single Detached Housing is developed in this Zone, a maximum of one Dwelling per lot shall be allowed. Where Semi-detached Housing and Duplex Housing are developed in this Zone, a maximum of two Dwellings per lot shall be allowed. Where Row Housing is developed in this Zone, a maximum of sixteen Dwellings per lot shall be allowed.

Bylaw 15953

November 13, 2012

s. Limited Group Homes, Group Homes, and Lodging Houses shall comply with Section 96 of this Bylaw.

Bylaw 17403 October 19, 2015 Effective Date: February 1, 2016

- t. Urban Gardens shall comply with Section 98 of this Bylaw.
- u. Urban Outdoor Farms shall comply with Section 98 of this Bylaw.

940.6 (GVC) Griesbach Village Centre Zone

1. General Purpose

Bylaw 17831 November 28, 2016

To allow for a mixed Use of businesses, residences, and institutional Uses in a village centre format promoting pedestrian orientation in accordance with the design objectives in the Griesbach Neighbourhood Area Structure Plan.

2. Area of Application

Those portions of Section 29-53-24-4 shown as GVC on Appendix I.

3. Permitted Uses

- a. Apartment Hotels
- b. Apartment Housing is permitted only in buildings where the first storey is used for commercial purposes
- c. Bars and Neighbourhood Pubs, for less than 200 occupants and 240 m² of Public Space
- d. Business Support Services

e. Commercial Schools

Bylaw 16224 September 10, 2012

- f. Creation and Production Establishments
- g. General Retail Stores

Bylaw 16701 February 10, 2014

- h. Group Homes
- i. Health Services
- j. Hotels
- k. Household Repair Services
- I. Indoor Participant Recreation Services

Bylaw 16701

- February 10, 2014
 - m. Limited Group Homes
 - n. Lodging Houses

Bylaw 16224 September 10, 2012

- o. Major Amusement Establishments
- p. Minor Amusement Establishments
- q. Personal Service Shops
- r. Professional, Financial and Office Support Services
- s. Restaurants, for less than 200 occupants and 240 m² of Public Space
- t. Specialty Food Services, for less than 100 occupants and 120 m² of Public Space

Bylaw 17403 October 19, 2015 Effective Date: February 1, 2016

u. Urban Gardens

Bylaw 17901

March 6, 2017

- v. Urban Indoor Farms
- w. Veterinary Services
- x. Fascia On-premises Signs
- y. Freestanding On-premises Signs
- z. Projecting On-premises Signs

Bylaw 16313 January 21, 2013

- aa. Temporary Off-premises Signs
- bb. Temporary On-premises Signs

4. Discretionary Uses

- a. Animal Hospitals and Shelters
- b. Apartment Housing
- c. Child Care Services
- d. Convenience Vehicle Rentals
- e. Drive-in Food Services
- f. Gas Bars
- g. Government Services

Bylaw 17403 October 19, 2015 Effective Date: February 1, 2016

h. Greenhouses, Plant Nurseries and Garden Centres

Bylaw 16224 September 10, 2012

- i. Live Work Units
- j. Major Alcohol Sales
- k. Minor Alcohol Sales
- I. Minor Service Stations
- m. Nightclubs, for less than 200 occupants and 240 m² of Public Space if the Site is adjacent to or across a lane from a Site zoned Residential or GLD
- n. Non-accessory Parking
- o. Private Clubs
- p. Recycled Materials Drop-off Centres
- q. Religious Assembly
- r. Residential Sales Centres
- s. Restaurants, for more than 200 occupants and 240 m² of Public Space, provided the Site is not adjacent to or across a lane from a Site zoned residential or GLD

Bylaw 16224

September 10, 2012

- t. Secondhand Stores
- u. Spectator Entertainment Establishments
- v. Spectator Sports Establishments

Bylaw 17403 October 19, 2015 Effective Date: February 1, 2016

- w. Urban Outdoor Farms
- x. Fascia Off-premises Signs
- y. Freestanding Off-premises Signs

Bylaw 15892 October 11, 2011

- z. Minor Digital Off-premises Signs
- aa. Minor Digital On-premises Off premises Signs
- bb. Minor Digital On-premises Signs
- cc. Roof Off-premises Signs
- dd. Roof On-premises Signs

5. Development Regulations for Uses

- a. The minimum Site Frontage shall be 10.0 m.
- b. The maximum Floor Area Ratio shall be 3.5.

Bylaw 17831

November 28, 2016

c. The maximum Site Coverage shall be 35% except for Apartment Housing. The maximum site coverage can be increased to 40% for Commercial Uses with Apartment Housing located above the first storey.

Bylaw 15735 June 20, 2011

- d. Buildings shall be built to the Front and Side Lot Lines except that buildings may have a maximum Setback of 3.0 m to accommodate street related activities, such as sidewalk cafes, architectural features and landscaping that contribute to the pedestrian oriented shopping character of the area or to accommodate roadway design or to preserve existing trees.
- e. All development shall create a pedestrian friendly environment on a shopping street, which may include such things as entrance features, outdoor sitting areas, canopies, landscaping and other features that lend visual interest and a human scale to development along the street.
- f. Architectural treatment of buildings, except for apartment housing, shall ensure that each storey has windows on the front façade and that the placement and type of windows shall allow viewing into the building to promote a positive pedestrian-oriented shopping street.
- g. The façade treatment shall wrap around the side of the building to provide a consistent profile when exposed to the street.

Bylaw 15735 June 20, 2011

- h. A minimum Setback of 6.0 m shall be required where the Rear or Side Lot Line of the Site abuts the lot line of a Site zoned residential or GLD.
- i. Vehicular access to properties from a public roadway shall be restricted to the abutting Lanes to preclude breaks in the street façade and strengthen the pedestrian-oriented character of the area. Where there is no abutting Lane, vehicular access shall be provided from a flanking public roadway other than an arterial roadway. Where there is no lane or flanking roadway then the street access shall be limited to one access point.
- j. All on-site parking shall be located at the rear of the site.

Bylaw 15735 June 20, 2011

k. No parking, loading, storage, trash collection, outdoor service or display area shall be permitted within a Setback. Loading, storage and trash collection areas shall be located to the rear or sides of the principal building and shall be screened from view from any adjacent Sites, public roadways or Light Rail Transit lines in accordance with the provisions of Section 55.4. If the rear or sides of a Site are used for parking, an outdoor service or display area or both, and abut a Residential Zone, GLD Zone or a Lane serving a Residential Zone or GLD Zone, such areas shall be screened in accordance with the provisions of subsection 55.4 of this Bylaw.

Bylaw 16733 July 6, 2015

- I. The maximum building Height shall not exceed 18.0 m, in accordance with Section 52, provided that no eave line shall have a Height greater than 14.0 m from Grade. In cases where dormers or other windows are proposed, the development shall be considered a Discretionary Development.
- m. Commercial development, excluding Hotels, along the loop road will be primarily limited to the first two storeys with residential development above.
- n. The maximum Floor Area for a permitted or discretionary Commercial Use, excluding Hotels, shall be 1000 m² except that the maximum Floor Area for no more than two Commercial Uses in this GVC Zone shall be 2500 m² and that the maximum Floor Area for one additional Commercial Use in this GVC Zone shall be 5000 m².
- Any business premises or multiple occupancy building having a Floor Area greater than 2000 m² or a single wall length greater than 25.0 m visible from a public road, shall comply with the following criteria:
 - i. the roof line and building façade shall include design elements that reduce the perceived mass of the building and add architectural interest; and
 - ii. landscaping adjacent to exterior walls shall be used to minimize the perceived mass of the building and to create visual interest.
- p. All mechanical equipment, including roof mechanical units, shall be concealed by screening in a manner compatible with the architectural character of the building or concealed by incorporating it within the building.
- q. Signs shall comply with the regulations found in Schedule 59E of this Bylaw, with the intent to complement the pedestrian-oriented commercial environment, except that:
 - i. the maximum Height of a Freestanding Sign shall be 6.0 m;
 - ii. a Projecting Sign may be used to identify businesses that are located entirely at or above the second Storey level; and
 - iii. the top of a Projecting Sign on a building two storeys or higher shall not extend more than 75 cm above the floor of the second or third storey, nor higher than the windowsill of the second or third storey.
- r. The following regulations shall apply to Apartment Housing developments:

Bylaw 16733 July 6, 2015

- i. the housing component shall have access at Grade, which is separate from the access for commercial premises;
- where a development contains two or more Dwellings, a minimum of 7.5 m² of Amenity Area per Dwelling is required, in accordance with the provisions of Section 46 of this Bylaw;
- iii. the maximum Floor Area Ratio of Apartment Housing shall be 2.0;
- iv. the maximum site coverage shall be 50%.
- s. The following regulations shall apply to Drive-in Food Services and other developments having a drive-through service window:
 - i. the Drive-in Food Service shall not be in a freestanding building but shall be part of a multi tenant building;

Bylaw 16032 March 12, 2012

> ii. the location, orientation and Setback of drive-through service windows shall be to the satisfaction of the Development Officer in consultation with Transportation Services, having regard to the minimization of onsite and off-site traffic impacts, including safety and promotion of the pedestrian orientation of local shopping streets;

Bylaw 17831 November 28, 2016

- iii. the location, orientation and Setback of drive-through service windows shall be oriented away from the front street and placed, wherever possible, at the rear of the building. It's location shall be to the satisfaction of the Development Officer, having regard to the orientation of the Use away from pedestrian-oriented shopping streets;
- iv. the design, finishing and siting of such development shall achieve a compatible relationship with surrounding development and a high standard of appearance when viewed from adjacent roadways;
- v. the drive-through service window shall be located not less than 15.0 m from any Residential Dwelling;
- vi. a minimum of six in-bound queuing spaces shall be provided for vehicles approaching the drive-through service window. One outbound queuing space shall be provided on the exit side of each service position and this space shall be located so as not to interfere with service to the next vehicle;
- vii. Iandscaping shall be used to screen and soften the impact of the Use.
- t. Additional Landscaping shall be provided to the satisfaction of the Development Officer above the requirements of Section 55(3) to 55(8) of this Bylaw.

Bylaw 15953 November 13, 2012

u. Limited Group Homes, Group Homes, and Lodging Houses shall comply with Section 96 of this Bylaw.

Bylaw 17403 October 19, 2015 Effective Date: February 1, 2016

- v. Urban Gardens shall comply with Section 98 of this Bylaw.
- w. Urban Indoor Farms shall comply with Section 98 of this Bylaw.
- x. Urban Outdoor Farms shall comply with Section 98 of this Bylaw.

940.7 (RF5g) Griesbach Row Housing Zone

Bylaw 13912 March 1, 2005 Bylaw 17831 November 28, 2016

- 1. The Uses listed as Permitted and Discretionary Uses in Section 160 of this Bylaw, being the (RF5) Row Housing Zone, shall be the Permitted and Discretionary Uses for this Zone.
- 2. Except as expressly modified in Subsection 940.7(3), the development regulations specified in Section 160 of this Bylaw shall regulate development in this Zone.
- The following development regulations shall apply to the development of RF5g Zones within the Griesbach Special Area as identified on Appendix I to this Section:

Bylaw 16733 July 6, 2015

- a. The maximum building Height shall not exceed 12.0 m in accordance with Section 52 and provided that no eave line shall have a Height greater than 9.0 m from Grade.
- b. The maximum total Site Coverage shall not exceed 49%, with a maximum of 35% for a principal building and a maximum of 14% for Accessory buildings. Where a Garage is attached to or designed as an integral part of a Dwelling, the maximum site coverage for the principal building shall be 49%.

Bylaw 15735 June 20, 2011

c. The minimum Front Setback shall be 1.0 m and the maximum shall not exceed 3.0 m except to accommodate existing housing and trees to be retained.

Bylaw 15735 June 20, 2011

d. The minimum Rear Setback shall be 7.5 m, except in the case of a corner lot it shall be 4.5 m. The minimum distance from the Rear Lot Line to a detached garage where the vehicle doors face the lane shall be 1.2 m.

Bylaw 15735 June 20, 2011

Minimum Side Setbacks of 2.0 m each shall be provided, except that where the Side Yard abuts a flanking roadway other than a Lane, not less than 3.0 m shall be provided.

Bylaw 14750 December 12, 2007 Bylaw 15036 February 2, 2009

e.

- f. Separation Space shall be provided in accordance with Section 48 of this Bylaw, except that it is not applicable where the building faces a public roadway, other than a lane, and it shall not be required between a Garage Suite or a Garden Suite and the associated principal Dwelling on the same Site.
- g. Single Detached Housing and Semi-detached Housing in this Zone shall be developed in accordance with the provisions of the GLD Zone.

940.8 (RA7g) Griesbach Low Rise Apartment Zone

Bylaw 13912 March 1, 2005 Bylaw 17831 November 28, 2016

- 1. The Uses listed as Permitted and Discretionary Uses in Section 210 of this Bylaw, being the (RA7) Low Rise Apartment Zone, shall be the Permitted and Discretionary Uses for this Zone.
- 2. Except as expressly modified in Subsection 940.8(3), the development regulations specified in Section 210 of this Bylaw shall regulate development in this Zone.
- The following development regulations shall apply to the development of RA7g Zones within the Griesbach Special Area as identified on Appendix I to this Section:

Bylaw 16733 July 6, 2015

> a. The maximum building Height shall not exceed 18.0 m, in accordance with Section 52, provided that no eave line shall have a Height greater than 14.0 m from Grade. In cases where dormers or other windows are proposed, the development shall be considered a Discretionary Development.

Bylaw 15735 June 20, 2011

b. The minimum Front Setback shall be 3.0 m, except 1.0 m for Row Housing Dwellings.

Bylaw 15735 June 20, 2011

> c. The minimum Side Setback shall be 1.0 m for each Storey or partial Storey, except that a total of at least 2.0 m shall be provided in all cases. The Side Setback shall not be less than 3.0 m when it abuts a flanking roadway other than a lane. Separation Space shall be provided in accordance with Section 48 of this Bylaw except that it is

not applicable to where the building faces a public roadway, other than a lane.

940.9 (GLG) Griesbach Low Density Residential with Garage Suites Zone

Bylaw 14235 March 23, 2006

1. General Purpose

Bylaw 14750 December 12, 2007

> To provide for street oriented low density housing with opportunities for a limited number of Garage Suites and Secondary Suites and Row Housing under certain conditions, in accordance with the design objectives in the Griesbach Neighbourhood Area Structure Plan

2. Area of Application

Those portions of Section 29-53-24-4 shown as 'GLG' on Appendix I.

3. Permitted Uses

- a. Duplex Housing
- b. Fascia On-premises Signs
- c. Garage Suites
- d. Limited Group Homes
- e. Minor Home Based Business
- f. Row Housing, limited to four Dwellings per structure

Bylaw 14750 December 12, 2007

- g. Secondary Suites
- h. Semi-detached Housing
- i. Single Detached Housing

Bylaw 17403 October 19, 2015

Effective Date: February 1, 2016

- j. Urban Gardens
- k. Temporary On-premises Signs

4. Discretionary Uses

- a. Child Care Services
- b. Group Homes

Bylaw 15953 November 13, 2012

- c. Lodging Houses
- d. Major Home Based Business

e. Residential Sales Centres

Bylaw 17403 October 19, 2015 Effective Date: February 1, 2016

f. Urban Outdoor Farms

5. Development Regulations

- a. The minimum Site Area shall be:
 - i. 270 m² per Single Detached Dwelling;
 - ii. 210 m² per Duplex Dwelling;
 - iii. 240 m² per Semi-detached Dwelling; and
 - iv. 180 m² per Row Housing Dwelling.
- b. The minimum Site Width shall be:
 - i. 9.0 m per Single Detached Dwelling;
 - ii. 7.0 m per Duplex Dwelling;
 - iii. 8.0 m per Semi-detached Dwelling; and
 - iv. 6.0 m per Row House Dwelling.
- c. The total number of Row Housing Dwellings shall not exceed more than 5% of the total estimated number of Dwellings in the GLG Zone.

Bylaw 16733 July 6, 2015

- d. The maximum building Height shall not exceed 12.0 m in accordance with Section 52 and provided that no eave line shall have a Height greater than 9.0 m from Grade.
- e. The maximum total Site Coverage:

Bylaw 16733 July 6, 2015

- i. for Sites with a Site Width less than 12.0 m shall not exceed 49% Site Coverage, with a maximum of 35% for a principal building and a maximum of 14% for Accessory buildings. Where a Garage is attached to or designed as an integral part of a Dwelling, the maximum Site Coverage for the principal building shall be 49%;
- for Sites with a Site Width of 12.0 m or greater shall not exceed 47%
 Site Coverage, with a maximum of 33% for a principal building and a maximum of 14% for Accessory buildings. Where a Garage is attached to or designed as an integral part of a Dwelling, the maximum Site Coverage for the principal building shall be 45%; and
- iii. notwithstanding i) and ii) above, the maximum site coverage for Row Housing Dwellings shall not exceed 49% Site Coverage, with a maximum of 35% for a principal building and a maximum of 14% for Accessory buildings. Where a Garage is attached to or designed as an integral part of a Dwelling, the maximum Site Coverage for the principal building shall be 49%.

Bylaw 15735 June 20, 2011

f.

The minimum Front Setback shall be 3.0 m, except it shall be 1.0 m for Row Housing.

Bylaw 15735 June 20, 2011 Bylaw 17062 July 6, 2015

g. The minimum Rear Setback shall be 7.5 m, except in the case of a corner lot it shall be 4.5 m. The minimum distance from the Rear Lot Line to a detached garage where the vehicle doors face the Lane shall be 1.2 m. Where a Garage is attached to or designed as an integral part of a Dwelling at the rear of the Dwelling, the minimum distance from the Rear Lot Line to the garage shall be 4.5 m provided that any part of the principal building in the rear yard does not exceed a Height of 4.6 m nor a width of 7.5 m.

Bylaw 15735 June 20, 2011

- h. Side Setbacks shall be established on the following basis:
 - i. Side Setbacks shall be a minimum of 1.2 m;
 - ii. where there is no Lane abutting the Site, one Side Setback shall be at least 3.0 m for vehicle access unless there is an attached Garage or a Garage that is an integral part of a Dwelling;
 - iii. on a corner Site where the Dwelling fronts on the Front Yard, the minimum Side Setback abutting the flanking public roadway other than a Lane shall be 20% of the Site Width to a maximum of 3.0 m; and
 - iv. on a corner Site where the Dwelling fronts on a flanking public roadway other than a Lane, the minimum Side Setback abutting the flanking public roadway shall be 3.0 m.
- i. Signs shall comply with Schedule 59A.
- j. An application for subdivision to create lots intended for Row Housing Dwellings shall be accompanied by a calculation determining the maximum potential number of Dwelling units in the GLG Zone.
- k. For Semi-detached Housing and Row Housing development, the following shall apply:
 - the identity of individual Semi-detached Housing or Row Housing Dwellings shall be defined through the use of architectural features that may include such things as individual rooflines or roofline features, projection or recession of the façade, individual porches or entrance features and other treatments within the context of a unified building;
 - ii. there shall be continuous frontage of Dwellings along the Site Frontage; and
 - iii. each Dwelling, with street frontage shall have an entrance that fronts onto the street.
- I. On Corner Lots the façades of a structure that face the front and flanking public roadways shall have consistent design elements, in terms of building materials and architectural features.

m. Each Dwelling that is adjacent to a public roadway other than a Lane, shall have an entrance door or entrance feature such as a front porch, deck or landing area oriented to the roadway.

Bylaw 16733 July 6, 2015

n. For Row Housing, a minimum Private Outdoor Amenity area, at Grade, of 13 m² per Dwelling shall be provided.

Bylaw 14750 December 12, 2007

o. The maximum number of Dwellings per lot shall be as follows:

Bylaw 15036 February 2, 2009

- i. where Single Detached Housing is developed in this Zone, a maximum of one Single Detached Dwelling per lot, and, where the provisions of this Bylaw are met, up to one Secondary Suite, Garage Suite or Garden Suite per lot shall be allowed;
- ii. where Semi-detached Housing, Duplex Housing are developed in this Zone, a maximum of two Dwellings per lot shall be allowed;
- iii. where Row Housing is developed in this Zone, a maximum of sixteen Dwellings per lot shall be allowed.

Bylaw 14750 December 12, 2007

p. Secondary Suites shall comply with Section 86 of this Bylaw.

Bylaw 15953 November 13, 2012

q. Limited Group Homes, Group Homes, and Lodging Houses shall comply with Section 96 of this Bylaw.

Bylaw 17403 October 19, 2015 Effective Date: February 1, 2016

- r. Urban Gardens shall comply with Section 98 of this Bylaw.
- s. Urban Outdoor Farms shall comply with Section 98 of this Bylaw.

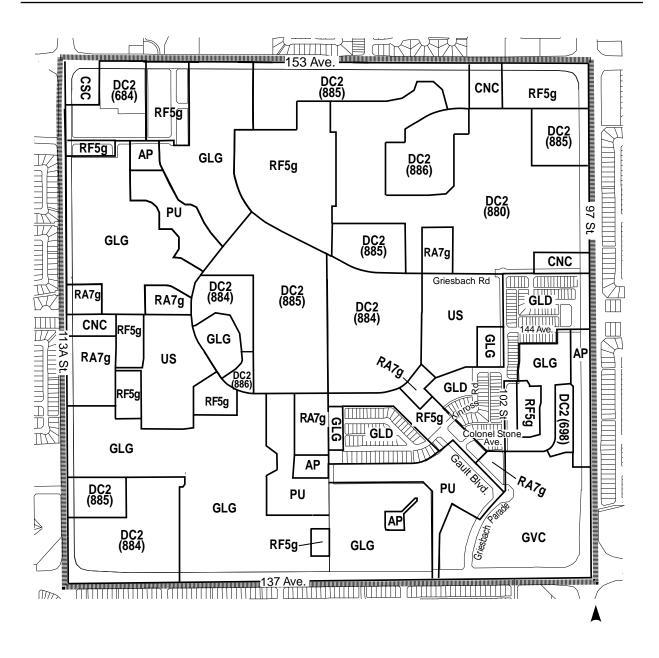
6. Additional Development Regulations for Garage Suites

Bylaw 14750 December 12, 2007 Bylaw 15036 February 2, 2009

a. Garage Suites and Garden Suites shall comply with Section 87 of this Bylaw.

Special Area, Griesbach

Appendix I to Section 940 of Bylaw 12800, as amended by subsequent appropriate Bylaws.



Special Area Boundary

Bylaw 17229 June 9, 2015

950 Special Area Clareview Campus

950.1 General Purpose

The purpose of this designation is to designate a portion of the Clareview Campus neighbourhood as shown on Schedule "A" of this Section, as a Special Area and to adopt appropriate land use regulations for this Special Area in order to achieve the objectives of the Clareview Town Centre Neighbourhood Area Structure Plan, as amended.

950.2 Application

The designation, location, and boundaries of each Land Use Zone created through Section 950 shall apply as indicated on Appendix I to this Section.

950.3 Zones Created by Special Area Provisions

Zones, as contained in Sections 950.4, 950.5, 950.6, 950.7 and 950.8, have been created in conformance with Section 900 of the Edmonton Zoning Bylaw.

950.4 (CCHD) Clareview Campus High Density Residential Zone

1. General Purpose

The purpose of this Zone is to accommodate the development of high-rise apartments with development controls designed to ensure that the development is integrated into the existing and future residential development within the Clareview Campus neighbourhood. The intent is to create a housing district of high-rise apartments, which is architecturally integrated with the low-rise apartments in area zoned CCMD and the open space corridor.

2. Permitted Uses

a. Apartment Housing

Bylaw 15953

November 13, 2012

b. Child Care Services

Bylaw 15953

November 13, 2012

- c. Convenience Retail Stores, General Retail Stores, Health Services, Personal Service Shops, Restaurants, Specialty Food Services and Religious Assembly when designed as an integral and accessory component of Lodging Houses.
- d. Fascia On-premises Signs

Bylaw 15953

November 13, 2012

- e. Group Homes
- f. Lodging Houses
- g. Minor Home Based Business
- h. Residential Sales Centre

Bylaw 17403 October 19, 2015 Effective Date: February 1, 2016

i. Urban Gardens

Bylaw 17901 March 6, 2017

- j. Urban Outdoor Farms
- k. Temporary On-premises Signs

3. Development Regulations

The following regulations shall apply to all Uses:

- a. The maximum number of Dwellings shall be 564;
- b. The maximum Density shall not exceed 212 Dwellings per hectare;

Bylaw 16733 July 6, 2015

- c. The maximum Height shall not exceed 45.0 m, in accordance with Section 52;
- d. There shall be no more than four buildings developed within this Zone, of which no building greater than eight storeys shall be built within 45.0 m south of 144 Avenue and 100.0 m west of the area zoned CCNC;

Bylaw 17831

November 28, 2016

- e. The maximum Floor Area Ratio shall be 3.0, except that the Development Officer may use their variance power to increase this maximum for developments with larger individual unit floor plates and additional indoor Amenity Areas and facilities, and which comply with the density provisions of this Section, or if required parking is provided underground. Any application for a development proposed to exceed 3.0 F.A.R. shall be a Class B Development;
- f. Surface parking shall be provided in a manner such that it is screened from view from the open space corridor, and adjacent roadways and properties in accordance with Section 54;

Bylaw 15735 June 20, 2011

- g. Parking and loading facilities shall be located a minimum 6 metres from the open space corridor and the Setback must be landscaped and screened from the open space corridor to the satisfaction of the Development Officer. If parking areas are covered (Parking Garages), they shall be integrated into the overall architectural theme of the associated residential buildings through the use of similar materials and colours;
- h. Parking shall be provided in accordance with Section 54 of this Bylaw;

Bylaw 15735 June 20, 2011

i.

There shall be a 7.5 m Setback located along the southwest property line adjacent to the pipeline right-of-way;

Bylaw 15735 June 20, 2011

j. There shall be a 15 m development Setback for any building adjacent to the pipeline right-of-way located against the southwest property line of the development Site;

Bylaw 15735 June 20, 2011 k.	There shall be a 6.0 m Front Setback located on the northern property line adjacent to 144 Avenue;
Bylaw 15735 June 20, 2011 I.	The minimum Side Setback for each lot shall be 7.5 m;
Bylaw 17727 August 22, 2016	

- m. There shall be a minimum 1.83 m chain link Fence along the east property line of the CN right-of-way to the west of the subject Site;
- n. A minimum 2.5 m high berm with 2.5:1 side slopes and a noise attenuation Fence (solid screen) shall be built parallel to the CN right-of-way so that the top of the Fence is 5.5 m above the top-of-rail; and
- o. No building shall be constructed or located within 30 m of the east boundary of the CN right-of-way.
- p. All exterior mechanical equipment shall be designed and oriented such that it is screened from view;

Bylaw 17727 August 22, 2016 Bylaw 17831 November 28, 2016

q. A detailed Landscaping plan shall be submitted in accordance with Section 55 of the Zoning Bylaw prior to the approval of any Development Permit. This plan shall include Fencing details, exterior lighting and street furniture elements, pedestrian seating areas, sizes and species of new plantings, soil depth including special provisions to facilitate natural plant growth, for the entire Site, and including special treatment to clearly delineate public access to the open space corridor;

Bylaw 15953

November 13, 2012

- r. Convenience Retail Stores, General Retail Stores, Health Services, Personal Service Shops, Restaurants, Specialty Food Services and Religious Assembly shall not be developed above the lowest Storey in any structure, nor shall they be in any freestanding structure separate from a structure containing Lodging Houses;
- s. Separation Space shall be provided in accordance with Section 48 of the Zoning Bylaw;
- t. Minimum Amenity Area shall be 5.0 m² for each Dwelling;
- u. Landscaping shall be provided on the Site in accordance with Section 55 of the Zoning Bylaw; and
- v. Signs in this Zone shall be developed in accordance with Schedule 59B of the Zoning Bylaw.

Bylaw 15953

November 13, 2012

w. Limited Group Homes, Group Homes, and Lodging Houses shall comply with Section 96 of this Bylaw.

Bylaw 17403 October 19, 2015 Effective Date: February 1, 2016

x. Urban Gardens shall comply with Section 98 of this Bylaw.

4. Development Guidelines

The following development and architectural guidelines shall apply to all developments within this Zone:

- a. Building facades shall include design elements, finishing materials and variations that will reduce any perceived mass and linearity of buildings and add architectural interest;
- Appropriate lighting of the buildings and the Site shall be undertaken to provide a safe, adequately lit environment and to add visual interest. Lighting shall be directed away from adjacent roadways;

Bylaw 17727 August 22, 2016

- A 1.8 m uniform screen Fence including an enhancement feature (e.g. concrete pillar with brick accents) spaced not greater than 30 m apart or a 1.52 m high ornamental iron Fence shall be constructed along the north boundary of the CCHD Zone adjacent to 144 Avenue;
- d. A 1.52 m high ornamental iron Fence shall be constructed along the southwest boundary of the CCHD Zone adjacent to the pipeline right-of-way;
- e. The entrances to the Site from public roadways require an enhancement feature, on either side of the entrance, that shall be consistent in design, material and construction with the entrance treatments constructed in areas zoned CCMD, CCLD and CCSF;
- f. Development in this area shall be in accordance with the following architectural guidelines:
 - i. Design techniques including, but not limited to, the use of sloped roof, variations in building Setbacks and articulation of building facades shall be employed in order to minimize the perception of massing of the building when viewed from adjacent residential areas and areas zoned CCMD;
 - ii. The roof line of buildings shall consist of either sloped roofs of varying pitches and may include dormers and be finished in any combination of metal, or with wood shakes, asphalt shingles, clay tiles, or roof materials having a similar texture and appearance; or flat roofs where they are concealed by parapet walls that include articulation and use of design elements that are in harmony with the principal architectural theme;
 - iii. The predominant exterior finishing materials shall be any combination of glazing, concrete, brick, stucco, siding, stone or other masonry materials having a similar character, with wood or metal trim limited to use as an accent, having regard to the objective of ensuring that the development is of a high quality that is compatible with areas zoned CCMD;
 - iv. All exposed sides of buildings and roofs shall be finished in an

architecturally harmonious manner;

v. All rooftop mechanical equipment and exhaust fans shall be screened from view; the design of the project shall establish a complementary architectural theme with the principal design elements, finishing materials and colours being applied to each building, with minor variations, regardless of the staging sequence of the project.

5. Open Space Amenity Area and Pedestrian Corridors

The Development Officer shall require the development of an open space amenity area and corridors in accordance with the following guidelines:

a. There shall be a 12 m wide landscaped open space corridor within the pipeline right-of-way; and

Bylaw 15735 June 20, 2011

b. Setbacks areas adjacent to the open space corridor shall be landscaped to a standard consistent with the open space corridor.

950.5 (CCMD) Clareview Campus Medium Density Residential Zone

1. General Purpose

Bylaw 15508 July 19, 2010

> The purpose of this Zone is to accommodate the development of low-rise apartments and row housing with development controls designed to ensure that the proposed development is integrated into the existing and future residential development within the Clareview Campus neighbourhood. The intent is to create a housing district of low rise apartments and row housing, which is architecturally integrated and compatible with the adjacent residential development and the open space corridor, which is located at the approximate centre of this area.

2. Permitted Uses

a. Apartment Housing

Bylaw 15953 November 13, 2012

b. Child Care Services

Bylaw 15953 November 13, 2012

- c. Convenience Retail Stores, General Retail Stores, Health Services, Personal Service Shops, Restaurants, Specialty Food Services and Religious Assembly when designed as an integral and accessory component of Lodging Houses.
- d. Fascia On-premises Signs

Bylaw 15953 November 13, 2012

- e. Group Homes
- f. Lodging Houses
- g. Minor Home Based Businesses

Bylaw 15508 July 19, 2010

- h. Row Housing
- i. Residential Sales Centre

Bylaw 17403 October 19, 2015 Effective Date: February 1, 2016

j. Urban Gardens

Bylaw 17901 March 6, 2017

- k. Urban Outdoor Farms
- I. Temporary On-premises Signs

3. Development Regulations

Bylaw 15508 July 19, 2010

The following regulations shall apply:

a. The maximum number of Dwellings shall be 691;

Bylaw 16733 July 6, 2015

- b. The maximum Height shall not exceed 14.5 m for flat, mansard and gambrel roofs, or 16.0 m for a roof type with a pitch of 4/12 (18.4 degrees) or greater, in accordance with Section 52;
- c. The maximum Floor Area Ratio shall be 1.3. The maximum Floor Area Ratio may be increased to 1.4 when underground parking is provided. In such a case, the application will be a Discretionary Development;

Bylaw 15735 June 20, 2011

d. The minimum Front Setback shall be 6.0 m;

Bylaw 15735 June 20, 2011

- e. The minimum Rear Setback shall be 7.5 m;
- f. No building shall be constructed within 15 m of the southwest property line adjacent to the pipeline right-of-way;

Bylaw 15735 June 20, 2011

- g. The minimum Side Setback shall be 1.0 m for each Storey or partial Storey, except that a minimum of at least 2.0 m shall be provided in all cases. A Side Setback shall be not less than 4.5 m when it abuts 144 Avenue;
- h. Separation Space shall be provided in accordance with Section 48 of the Edmonton Zoning Bylaw;
- i. A minimum Amenity Area of 7.5 m² per Dwelling shall be provided;
- j. Parking shall be provided in accordance with Section 54 of this Bylaw;
- k. Surface parking shall be screened from view from the open space amenity

area and corridors, adjacent roadways and properties in accordance with Section 54;

Bylaw 15508 July 19, 2010

> Notwithstanding 3.(k), when Row Housing is developed, a minimum Private Outdoor Amenity Area of 30m² shall be provided for each Row Housing Dwelling unit and may be achieved through the use of balconies and common areas;

Bylaw 15735 June 20, 2011

m. Parking and loading facilities shall be located a minimum 6.0 metres from the open space corridor and the Setback must be landscaped and screened from the open space corridor to the satisfaction of the Development Officer. If surface parking areas are covered (Parking Garages), they shall be integrated into the overall architectural theme of the associated residential buildings through the use of similar roof lines, materials, colours and roof pitch;

Bylaw 17831

November 28, 2016

- n. A detailed Landscaping plan shall be submitted in accordance with Section 55 of the Zoning Bylaw prior to the approval of any Development Permit. This plan shall include fencing details, exterior lighting and street furniture elements, pedestrian seating areas, sizes and species of new plantings, soil depth including special provisions to facilitate natural plant growth, for the entire Site, and including special treatment to clearly delineate public access to the open space corridor;
- o. Landscaping shall be provided on the Site in accordance with Section 55 of the Zoning Bylaw;
- p. Signs in this Zone shall be developed in accordance with Schedule 59B of the Zoning Bylaw.

Bylaw 15508 July 19, 2010

q. Row Housing will only be allowed on site(s) fronting on to 144 Avenue.

Bylaw 16733

July 6, 2015

r. Notwithstanding 950.5 (3)(b) the maximum Height for Row Housing shall not exceed 10 m in accordance with Section 52.

Bylaw 15953 November 13, 2012

s. Limited Group Homes, Group Homes, and Lodging Houses shall comply with Section 96 of this Bylaw.

Bylaw 17403 October 19, 2015 Effective Date: February 1, 2016

t. Urban Gardens shall comply with Section 98 of this Bylaw.

4. Development Guidelines

The Development Officer shall require the application of the following development and architectural guidelines to all development within this Zone. a. Building facades shall include design elements, finishing materials and variations that will reduce any perceived mass and linearity of large buildings and add architectural interest.

Bylaw 17727 August 22, 2016

- A 1.8 m uniform screen Fence including an enhancement feature (e.g. concrete pillar with brick accents) spaced not greater than 30 m apart or a 1.52 m high ornamental iron Fence shall be constructed along the north boundary of the CCMD Zone adjacent to 139 and 144 Avenues;
- c. A 1.52 m high ornamental iron Fence shall be constructed along the southwest boundary of the CCMD Zone adjacent to the pipeline right-of-way;
- d. All Fencing located on property lines adjacent to the open space amenity area and pedestrian corridors shall be constructed of a 1.52 m ornamental iron Fence consistent with the Fencing material constructed on the property lines of the open space corridor adjacent to areas zoned CCHD, CCLD and CCSF;
- e. The entrances to the Site from public roadways require an enhancement on either side of the entrance, that shall be consistent in design, material and construction with the entrance treatments constructed in areas zoned CCHD, CCLD and CCSF;
- f. All exterior mechanical equipment shall be designed and oriented such that it is screened from view;
- g. Appropriate lighting of the buildings and this area shall be undertaken to provide a safe, adequately lit environment and to add visual interest. Lighting shall be directed away from adjacent roadways;
- h. Development in this area shall be in accordance with the following architectural guidelines:
- i. Design techniques including, but not limited to, the use of sloped roofs, variations in building Setbacks and articulation of building facades shall be employed in order to minimize the perception of massing of the building when viewed from the adjacent residential areas and the CCLD and CCSF areas;
 - i. The roof line of buildings shall consist of either sloped roofs of varying pitches and may include gable-ends, dormers or steeples, and be finished in any combination of metal, wood shakes, asphalt shingles, clay tiles, or roof materials having a similar texture and appearance; or flat roofs where they are concealed by parapet walls that include articulation and use of design elements that are in harmony with the principal architectural theme;
 - ii. The predominant exterior finishing materials shall be any combination of brick, stucco, siding, stone or other masonry materials having a similar character, with wood or metal trim limited to use as an accent, having regard to the objective of ensuring that the development is of a high quality that is compatible with the adjacent residential areas;

- iii. All exposed sides of the buildings and the roofs shall be finished in an architecturally harmonious manner;
- iv. All rooftop mechanical equipment and exhaust fans shall be screened from view; and
- v. The design of the project shall establish a complementary architectural theme with the principal design elements, finishing materials and colours being applied to each building, with minor variations, regardless of the staging sequence of the project.

5. Open Space Amenity Area and Pedestrian Corridors

The Development Officer shall require the development of an open space amenity area and corridors in accordance with the following guidelines:

- a. The minimum size of the open space amenity area incorporated within the CCMD area shall be 0.40 ha;
- b. There shall be four 12 m wide landscaped open space corridors, one in the pipeline right-of-way and three which connect to the amenity area located towards the centre of this area, to the school/park Site to the southwest, 36 Street to the east and 144 Avenue to the north;

Bylaw 15735 June 20, 2011

- - c. Setback areas adjacent to the open space corridor shall be landscaped to a standard consistent with the open space corridor; and
 - d. Entrances to the open space amenity area shall be provided along the perimeter fence so as to provide unobstructed public access.

950.6 (CCLD) Clareview Campus Low Density Residential Zone

1. General Purpose

The purpose of this Zone is to accommodate the development of low density residential Dwellings with development controls designed to ensure that the proposed development is integrated into the existing and future residential development within the Clareview Campus neighbourhood.

2. Permitted Uses

- a. Semi-Detached Housing
- b. Single Detached Housing
- c. Child Care Services
- d. Fascia On-premises Signs
- e. Minor Home Based Businesses
- f. Residential Sales Centre

Bylaw 15036 February 2, 2009

g. Secondary Suites

Bylaw 17403 October 19, 2015 Effective Date: February 1, 2016

- h. Urban Gardens
- i. Temporary On-premises Signs

3. Development Regulations

The following regulations shall apply to all Uses:

a. The maximum number of Dwellings shall be 100;

Bylaw 17062 July 6, 2015 Bylaw 16733 July 6, 2015

- b. The maximum Height shall not exceed 10 m in accordance with Section 52;
- c. The minimum Site Area shall be 225 m² for each Semi-Detached and 258 m² for each Single Detached Dwelling;
- d. The maximum Site Coverage shall not exceed 47%, including principal and accessory buildings;
- e. The minimum Site Width shall be 7.5 m for Semi-Detached and 8.6 m for Single Detached Dwellings;
- f. The minimum Site Depth shall be 30 m;

Bylaw 15735 June 20, 2011

g. The minimum Front Setback shall be 5.5 m with front access to an attached Garage that is an integral part of the Dwelling;

Bylaw 15735 June 20, 2011

h. The minimum Rear Setback shall be 7.5 m, except in the case of a corner site where it shall be 4.5 m;

Bylaw 15735 June 20, 2011

- i. Side Setbacks shall be established on the following basis:
 - i. Side Setbacks shall be a minimum of 1.2 m;
 - ii. On a corner site where the building fronts on the Front Yard, the minimum Side Setback abutting a flanking public roadway other than a lane, shall be 20% of the site width, to a maximum requirement of 4.5 m; and
 - On a corner site where the building fronts on a flanking public roadway, other than a lane, the minimum Side Setback abutting the flanking public roadway shall be 4.5 m.
- j. Each Dwelling shall have a front attached Garage not exceeding 60% of the width of the principal building and a concrete front driveway;

k. General Site Landscaping shall be developed in accordance with the following:

Bylaw 17672 June 27, 2016

- One 50.8 mm minimum Caliper deciduous tree or one 1.83 m coniferous tree, and three (3) shrubs shall be required in the Front Yard for each Dwelling;
- ii. All required Landscaping shall be consistent with the relevant requirements of subsection 55.4 save and except 55.4 (2).
- I. Separation Space shall be provided in accordance with Section 48 of the Zoning Bylaw;
- m. Dwellings on corner sites shall have flanking side treatments similar to the front elevation;
- Dwellings backing on to 144 Avenue, and 36 Street must use building articulation and façade treatments to minimize the perception of building massing when viewed from adjacent roadways and the existing neighbourhood;

Bylaw 17727 August 22, 2016

- o. A 1.8 m high uniform wood screen Fence, including an enhancement feature (e.g. - concrete pillar with brick accents) spaced not greater than 30m apart shall be constructed along the north boundary of this area adjacent to 144 Avenue and the east boundary of this area adjacent to 36 Street;
- p. All Fencing located on the property lines adjacent to the open space corridors shall be constructed of a 1.52 m ornamental iron Fence consistent with the Fencing material constructed on the property lines of the open space corridors adjacent to areas zoned CCHD, CCMD and CCSF;
- q. The entrances to the Site from public roadways require an enhancement feature, on either side of the entrance, that shall be consistent in design, material and construction with the entrance treatments constructed in areas zoned CCHD; CCMD and CCSF; and

Bylaw 15036

February 2, 2009

- r. Secondary Suites shall comply with Section 86 of this Bylaw.
- s. Signs in this Zone shall be developed in accordance with Schedule 59A of the Edmonton Zoning Bylaw.

Bylaw 15953

November 13, 2012

t. Limited Group Homes, Group Homes, and Lodging Houses shall comply with Section 96 of this Bylaw.

Bylaw 17403 October 19, 2015 Effective Date: February 1, 2016

u. Urban Gardens shall comply with Section 98 of this Bylaw.

4. Open Space Amenity Area and Pedestrian Corridor

The Development Officer shall require the development of the aforementioned uses and the Open Space Corridor as per the following guidelines within this Zone:

- a. There shall be a 12 m wide landscaped open space pedestrian corridor at the south end of this area, at the approximate mid-point between 139 and 144 Avenues, connecting an amenity area located in the CCMD Zone to 36 Street;
- b. A portion of the private outdoor amenity areas for Dwellings abutting the pedestrian corridor shall be oriented towards the open space corridor; and

Bylaw 17727 August 22, 2016

c. Entrances to the open space amenity area shall be provided along the perimeter Fence so as to provide unobstructed public access.

950.7 (CCSF) Clareview Campus Single Family Residential Zone

1. General Purpose

The purpose of this Zone is to accommodate the development of Single Detached Housing with attached Garages with development controls designed to ensure that the proposed development is integrated into the existing and future residential development within the Clareview Campus neighbourhood.

2. Permitted Uses

- a. Single Detached Housing
- b. Child Care Services
- c. Fascia On-premises Signs
- d. Minor Home Based Businesses
- e. Residential Sales Centre

Bylaw 15036 February 2, 2009

f. Secondary Suites

Bylaw 17403 October 19, 2015 Effective Date: February 1, 2016

- g. Urban Gardens
- h. Temporary On-premises Signs

3. Development Regulations

The following regulations shall apply to all Uses:

a. The maximum number of Dwellings shall be 60;

Bylaw 17062 July 6, 2015 Bylaw 16733 July 6, 2015

The maximum Height shall not exceed 10 m in accordance with Section 52;

Bylaw 15036 February 2, 2009

b.

c. The minimum Site area shall be 312 m² per Single Detached Dwelling.

d. The minimum Site Width shall be 10.4 m. In the CCSF Zone the Site Width on pie shaped lots shall be measured 9 m into the Site from the front property line;

Bylaw 16733 July 6, 2015

- e. The maximum total Site Coverage shall not exceed 45%, inclusive of the attached Garage and any other Accessory buildings.
- f. The minimum Site Depth shall be 30 m;

Bylaw 15735 June 20, 2011

The minimur	n Front Setback	shall be 5.5 m;

Bylaw 15735 June 20, 2011

g.

- h. The minimum Rear Setback shall be 7.5 m, except in the case of a corner site where it shall be 4.5 m;
- i. Side Yards shall be established on the following basis:
 - i. Side Yards shall be a minimum of 1.2 m;
 - ii. On a corner Site where the building fronts on the Front Yard, the minimum Side Yard abutting the flanking public roadway other than a Lane shall be 20% of the Site Width, to a maximum of 4.5 m; and
 - iii. On a corner Site where the building fronts on a flanking public roadway other than a Lane, the minimum Side Yard abutting the flanking public roadway shall be 4.5 m.
- j. Single Detached Housing shall be developed in accordance with the following regulations:

Bylaw 14077 August 23, 2005 Bylaw 16032 March 12, 2012 Bylaw 16733 July 6, 2015

- i. All Dwellings shall include a front attached Garage, not exceeding 6.1 m (20 ft) in width and a concrete front driveway. All front drive attached garages located below Grade require the review and approval of Transportation Services
- ii. Identical floor plans with similar front elevations must be separated by a minimum of one lot unless finishing treatments are substantially different;
- iii. The Development Officer may require a graduated transition between different housing styles which shall be accommodated by varied roof lines, architectural projections and the interjection of bi-level or splitlevel designs between bungalow and two Storey designs; and
- iv. Dwellings on corner Sites shall have flanking side treatments similar to the front elevation.

Bylaw 15735 June 20, 2011

k. Separation Space shall be provided in accordance with Section 48 of this

Bylaw, except that Separation Space shall not be required between Dwellings where a minimum Side Setback of 1.2 m has been provided on the abutting lot;

I. General Site Landscaping shall be developed in accordance with the following:

Bylaw 17672 June 27, 2016

- i. One 50.8 mm minimum Caliper deciduous tree or one 1.83 m coniferous tree, and three (3) shrubs shall be required in the Front Yard for each Dwelling; and
- ii. All required Landscaping shall be consistent with the relevant requirements of subsection 55.4 save and except 55.4 (2).
- m. Dwellings backing on to 36 Street and 139 Avenue must use building articulation and façade treatments to minimize the perception of building massing when viewed from adjacent roadways and the existing neighbourhood;

Bylaw 17727

August 22, 2016

- A 1.8 m high uniform wood screen Fence, including an enhancement feature (e.g. – concrete pillar with brick accents) spaced not greater than 30m apart shall be constructed along the east boundary of this area adjacent to 36 Street and the south boundary of this area adjacent to 139 Avenue;
- o. All Fencing located on the property lines adjacent to the open space corridors shall be constructed of a 1.52 m ornamental iron Fence consistent with the Fencing material constructed on the property lines of the open space corridors adjacent to areas zoned CCHD, CCMD and CCLD;
- p. The entrance to the Site from a public roadway requires an enhancement feature, on either side of the entrance, that shall be consistent in design, material and construction with the entrance treatments constructed in areas zoned CCHD, CCMD and CCLD; and

Bylaw 15036

February 2, 2009

- q. Secondary Suites shall comply with Section 86 of this Bylaw.
- r. Signs in this Zone shall be developed in accordance with Schedule 59A of the Edmonton Zoning Bylaw.

Bylaw 15953

November 13, 2012

s. Limited Group Homes, Group Homes, and Lodging Houses shall comply with Section 96 of this Bylaw.

Bylaw 17403 October 19, 2015

Effective Date: February 1, 2016

t. Urban Gardens shall comply with Section 98 of this Bylaw.

950.8 (CCNC) Clareview Campus Neighbourhood Commercial Zone

1. General Purpose

Bylaw 17831 November 28, 2016

The purpose of this Zone is to accommodate the development of convenience commercial and personal service Uses with development controls designed to ensure that development is integrated into the existing and future residential development within the Clareview Campus neighbourhood.

2. Permitted Uses

- a. Bars and Neighbourhood Pubs, for 75 occupants and 90 m² of Public Space only as an associated Use as part of a Restaurant
- b. Child Care Services
- c. Commercial Schools
- d. Convenience Retail Stores
- e. Drive in Food Services
- f. Fascia On-premises Signs
- g. Freestanding On-premises Signs
- h. Health Services
- i. Minor Amusement Establishments
- j. Personal Service Shops
- k. Professional, Financial and Office Support Services
- I. Projecting On-premises Signs
- m. Religious Assembly
- n. Residential Sales Centre
- o. Restaurants, for less than 250 occupants and 300 m² of Public Space

Bylaw 17403 October 19, 2015 Effective Date: February 1, 2016

p. Urban Gardens

Bylaw 17901 March 6, 2017

q. Urban Indoor Farms

Bylaw 17901

March 6, 2017

- r. Urban Outdoor Farms
- s. Roof On-premises Signs
- t. Specialty Food Services, for less than 75 occupants and 90 m² of Public Space
- u. Temporary On-Premises Signs

3. Development Regulations

The following regulations shall apply to all Uses:

- a. The maximum Floor Area of any individual business premises for a Use shall not exceed 500 m^2 ;
- b. The maximum Floor Area Ratio shall be 1.0;

Bylaw 15735

June 20, 2011

c. A minimum Front Setback of 4.5 m shall be required on the north side of the Site, adjacent to 144 Avenue;

Bylaw 15735 June 20, 2011

d. A minimum Setback of 3.0 m shall be required on the south, east and west sides of the Site;

Bylaw 16733

July 6, 2015

- e. The maximum building Height shall not exceed 10.0 m in accordance with Section 52;
- f. Parking shall be provided in accordance with Section 54 of this Bylaw;

Bylaw 15735 June 20, 2011

g. No parking, loading, storage, trash collection, outdoor service or display area shall be permitted within a Setback. Loading, storage and trash collection areas shall be located to the rear or sides of the principal building and shall be screened from view from any adjacent Sites and public roadways in accordance with the provisions of subsection 55.4 of the Zoning Bylaw;

Bylaw 17831 November 28, 2016

- h. Where Uses, that may in the opinion of the Development Officer, create negative impacts such as noise, light or odours which may be noticeable on adjacent properties, and where the Site containing such Use is directly adjacent to Sites used or zoned for residential activities, the Development Officer may, at the Development Officer's discretion, require that these potential impacts be minimized or negated. This may be achieved through a variety of measures including: Landscaping; berming or screening, which may exceed the requirements of Section 55 of the Zoning Bylaw; noise attenuation measures such as structural soundproofing; downward direction of all exterior lighting on to the proposed development; and any other measures as the Development Officer may deem appropriate; and
- i. Signs in this Zone shall be developed in accordance with Schedule 59D of the Zoning Bylaw.

Bylaw 15953 November 13, 2012

j. Limited Group Homes, Group Homes, and Lodging Houses shall comply with Section 96 of this Bylaw.

Bylaw 17403 October 19, 2015 Effective Date: February 1, 2016

k. Urban Gardens shall comply with Section 98 of this Bylaw.

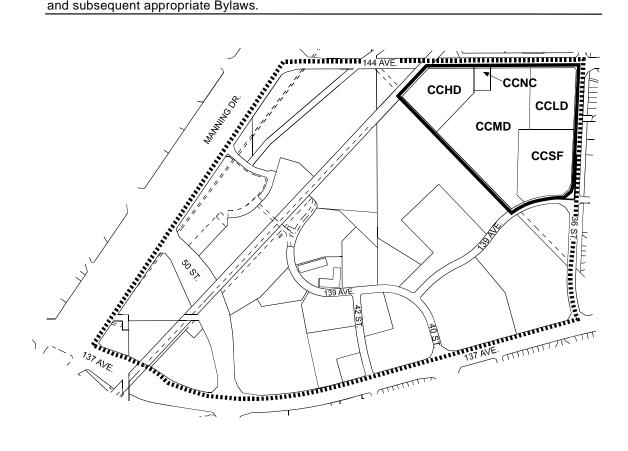
4. Development Guidelines

The Development Officer shall require the application of the following development guidelines to all development within this Zone.

- a. Development shall be in accordance with the following architectural guidelines:
 - Design techniques including, but not limited to, the use of sloped roof, variations in building setbacks and articulation of building facades shall be employed in order to minimize the perception of massing of the building when viewed from adjacent Sites;
 - ii. The roof line of buildings shall consist of either sloped roofs of varying pitches and may be finished in any combination of metal, or with wood shakes, asphalt shingles, clay tiles, or roof materials having a similar texture and appearance; or flat roofs where they are concealed by parapet walls that include articulation and use of design elements that are in harmony with the principal architectural theme;
 - iii. The predominant exterior finishing materials shall be any combination of glazing, concrete, brick, stucco, siding, stone or other masonry materials having a similar character, with wood or metal trim limited to use as an accent, having regard to the objective of ensuring that the development is of a high quality that is compatible with Sites zoned CCHD and CCMD;
 - iv. All exposed sides of the buildings and the roofs shall be finished in an architecturally harmonious manner;
 - v. All rooftop mechanical equipment and exhaust fans shall be screened from view;
 - vi. Building facades shall include design elements, finishing materials and variations that will reduce any perceived mass and linearity of large buildings and add architectural interest; and
 - vii. The design of the project shall establish a complementary architectural theme with the principal design elements, finishing materials and colours being applied to each building, with minor variations, regardless of the staging sequence of the project.

Special Area, CLAREVIEW CAMPUS Appendix I to Section 950 of Bylaw 12800 as amended by Bylaw 13331

and subsequent appropriate Bylaws.



	Special Area Boundary
	Clareview Town Centre NASP Boundary
CCSF	Single Family Residential
CCLD	Low Density Residential
CCMD	Medium Density Residential
CCHD	High Density Residential
CCNC	Neighbourhood Commercial

A N

960 SPECIAL AREA AMBLESIDE

960.1 General Purpose

The purpose of this zone is to designate a portion of Ambleside, as shown on Appendix I of this Section, as a Special Area and to adopt appropriate land use regulations to achieve the development objectives of the Windermere Neighbourhood One Neighbourhood Structure Plan.

960.2 Application

The designation, location, and boundaries of each Land Use Zone created through Section 960 shall apply as indicated on Appendix I to this Section.

960.3 Zones Created by Special Area Provisions

Zones, as contained in Sections 960, have been created in conformance with Section 900 of the Edmonton Zoning Bylaw.

(RA7a) Ambleside Low-Rise Apartment Zone

(CSCa) Ambleside Shopping Centre Zone

(UVCa) Ambleside Urban Village Commercial Zone

Appendix I – Special Area Ambleside

The illustration attached as Appendix II to this Bylaw provides graphic examples of the design principles described in the regulations in this Bylaw to assist the development officer in interpreting the regulations of this Bylaw.

960.4 (RA7a) Ambleside Low-Rise Apartment Zone

1. General Purpose

The purpose of this Zone is to accommodate the development of quality low-rise apartments in accordance with the Ambleside residential urban design objectives. The intent is to incorporate appropriate development controls and urban design guidelines to ensure that low-rise apartment development is architecturally appealing and compatible with adjacent and future developments in the neighbourhood.

2. Permitted Uses

a. Apartment Housing, on a Site of 1.4 ha or smaller

Bylaw 15953 November 13, 2012

- b. Group Homes
- c. Limited Group Homes

Bylaw 15953 November 13, 2012

- d. Lodging Houses
- e. Minor Home Based Business
- f. Stacked Row Housing, including Row Housing but excluding Semi-detached and Duplex Housing

- g. Fascia On-premises Signs
- h. Projecting On-premises Signs

3. Discretionary Uses

- a. Apartment Housing, on a Site larger than 1.4 ha
- b. A Permitted Use listed in this Zone, the site of which isolates another Site within this Zone of less than 800 m²
- c. Child Care Services

Bylaw 15953

November 13, 2012

- d. Major Home Based Business
- e. Personal Service Shops and Convenience Retail Stores when designed as an integral and secondary component of a residential development consisting of 150 Dwellings or more
- f. Religious Assembly
- g. Residential Sales Centre

Bylaw 17403 October 19, 2015 Effective Date: February 1, 2016

- h. Urban Outdoor Farms
- i. Freestanding On-premises Signs
- j. Temporary On-premises Signs

4. Development Regulations for Permitted and Discretionary Uses

- a. The maximum Density shall be 125 Dwellings/ha.
- b. The minimum Site Area shall be 800 m^2 .
- c. The minimum Site Width shall be 20.0 m.

Bylaw 16733 July 6, 2015

- d. The maximum Height shall not exceed 14.0 m.
- e. The maximum Floor Area Ratio shall be 1.3. The maximum Floor Area Ratio may be increased to 1.5 when underground parking is provided. In such a case, the application will be a Discretionary Development.

Bylaw 15735 June 20, 2011

f.

The minimum	Landscaped	Front	Setback	shall	be 6.0 m.	
			0010010	0		

Bylaw 1573

June 20, 2011 g.

The minimum Landscaped Rear Setback shall be 7.5 m.

Bylaw 15735 June 20, 2011

h. The minimum Side Setback shall be 1.0 m for each Storey or partial Storey, except that a total of at least 2.0 m shall be provided in all cases. A Side Setback shall be not less than 4.5 m when it abuts a flanking public roadway other than a Lane.

- i. Landscaping shall be provided in accordance with Section 55 of the Zoning Bylaw.
- j. Separation Space shall be provided in accordance with Section 48 of the Zoning Bylaw;
- k. A minimum Amenity Area of 7.5 m² per Dwelling shall be provided.
- I. Notwithstanding the other regulations of this Zone, where Apartment Housing, Stacked Row Housing or Row Housing developments abut a Site zoned to allow Single or Semi-detached Housing as a Permitted Use, the following regulations shall apply:
 - i. a minimum landscaped Setback of 7.5 m shall be required from any Apartment, Stacked Row House or Row House Dwelling to any property line common with Single or Semi-detached Housing. No surface parking or loading facilities shall be located within this Setback area.
 - ii. no outdoor parking, trash collection or outdoor storage areas shall be developed within 3.0 m of any property line that abuts a Site zoned to allow Single and Semi-detached Housing as a Permitted Use;

Bylaw 17062 July 6, 2015 Bylaw 17727 August 22, 2016

- iii. a screen Fence, 1.83 m in Height, shall be installed along all property lines that abut a Site zoned to allow Single Detached Housing as a Permitted Use, except for common flanking Front Yard boundaries;
- iv. design techniques including, but not limited to, the use of sloped roofs, variations in building setbacks and articulation of building façades, shall be employed in order to minimize the perception of massing of the building when viewed from adjacent residential areas and roadways;
- v. building finishes shall be complementary with the exterior finishing materials and colours typical of adjacent Single or Semi-detached Housing; and

Bylaw 16733 July 6, 2015

- vi. where Apartment Housing is to be developed directly adjacent to a Site zoned to allow Single or Semi-detached Housing as a Permitted Use, the maximum building Height for the directly adjacent façade of such Apartment Housing shall not exceed 10.0 m in accordance with Section 52, except that such directly adjacent Apartment Housing may exceed this Height, to a maximum of 14.0 m or four Storeys, provided that the portion of the building above 10.0 m in accordance with Section 52 is stepped back from the façade so that the adjacent Single or Semi-detached Housing shall not be adversely impacted by excessive building, massing or sun/shadow.
- m. Signs shall comply with the regulations of Schedule 59B of the Zoning Bylaw.
- n. Parking shall be provided in accordance with Section 54 of the Zoning Bylaw.

o. Notwithstanding Section 960.4.3. (f), Convenience Retail Stores shall be allowed only where the site fronts onto a collector road and shall be limited to a maximum of 10% of the gross floor area of the building.

Bylaw 17403 October 19, 2015 Effective Date: February 1, 2016

p. Urban Outdoor Farms shall comply with Section 98 of this Bylaw.

5. Design Regulations

The Development Officer shall ensure that the following architectural and site design regulations are incorporated in all developments within this zone to improve the livability and appearance of multifamily complexes in Ambleside. The intent is to enhance the character of the area through the design of buildings and the pedestrian environment at by incorporating pedestrian scaled architecture and amenities.

a. Site Planning and Design

- i. The design of the project shall establish a specific architectural theme over the entire site ensuring consistency and continuity of design with regards to elements such as building design, layout and massing, finishing materials and colours, signage and landscape treatments be applied to the proposed building (s), with minor variations, regardless of the staging sequence of the project.
- ii. New buildings should harmonize with adjacent developments by ensuring that siting and massing of new structures are compatible with (anticipated) building street wall and setbacks.
- iii. Buildings and entrances should generally be located closer to the street to enhance pedestrian interest and activity.
- iv. Organize the site such that buildings frame and reinforce pedestrian circulation or to create view corridors between pedestrian destination within and adjacent to the site including building entrances, transit stops or public amenities.
- v. In larger multiple building projects, amenity areas should be grouped to create at least one central "Commons" to serve as a central gathering place or focal points for the residents. Such spaces may be developed for active or passive recreation, for more formal courtyards or plazas or left in its natural state.

b. Building Design and Architectural Standards

Bylaw 17062 July 6, 2015

> i. The design of multifamily developments should reflect the use of appropriate high quality materials and architectural expressions to reduce the impact of Height, bulk and density on adjacent lower density development and contributes to the visual enhancement of the streetscape.

- ii. Building facades shall include design elements, finishing materials and variations that will reduce any perceived mass and linearity of large buildings and add architectural interest.
- iii. The roof line of buildings shall consist of either sloped roofs of varying pitches and may include gable-ends, dormers or steeples, and be finished in any roofing material selected from metal, wood shakes, architectural asphalt shingles or clay tiles; OR flat roofs where such roofs are concealed by parapet walls that include articulation and use of design elements that are in harmony with the principal architectural theme of the project.
- iv. All mechanical equipment, including roof mechanical units, shall be concealed by screening in a manner compatible with the architectural character of the building, or concealed by incorporating it within the building framework.
- v. The predominant exterior finishing materials shall be applied consistently on all sides of a building and may be any combination of brick, siding, stucco, stone or other masonry materials having a similar character, with wood or metal trim limited as an accent, to ensure the overall development is consistently of a high quality compatible with surrounding residential areas.

Bylaw 17062 July 6, 2015 Bylaw 17973 April 24, 2017

> vi. Low-rise apartment housing on corner lots or visible from public amenities such as stormwater management facilities, parks and dedicated major Walkways must incorporate architectural detailing and style consistent with the front elevation, as well as features and or elements to balance the overall massing in these highly visible locations. Elements may include setback of the upper floor, projections for relief in wall plane and intentional roof lines between ground and upper floors, appropriate wall Heights window placement consistent with the front elevation.

c. Pedestrian Environment

- i. Development within this zone shall ensure that the design of the pedestrian environment is comfortable, convenient, visually attractive and safe for human activity.
- ii. Buildings and site amenities should be scaled to enhance the pedestrian environment.
- iii. Provide safe and direct pedestrian connections to unify urban design and landscape elements on site and to other neighbourhood facilities and amenities.

d. Access, Circulation and Parking

i. Entrances to the Site from public roadways shall provide an enhanced feature in the form of public art, on-site amenity or architectural

feature consistent in design, material and construction with the overall project.

- ii. Convenient, safe and attractive access to the building's entrances should be provided through appropriate lighting and security measures.
- iii. Internal circulation within project oriented multifamily developments should be designed to facilitate access to building clusters, take advantage of views or amenities and to reduce conflict with pedestrians.

Bylaw 16733 July 6, 2015

- iv. Underground parking is recommended for low rise apartments on smaller sites to allow for more useable landscaped open space and amenities at Grade.
- v. For multiple projects on a site, surface parking should be screened from view of adjacent low density residential development, stormwater management facilities, open space amenity areas, corridors or adjacent roadways. If surface parking areas are covered (Parking Garages), then such areas shall be integrated into the overall architectural theme of the associated residential buildings through the use of similar roof lines, materials, colours and roof pitch.
- vi. Parking and loading facilities shall be located a minimum 3.0 metres from any public or pedestrian corridor and the setback must be landscaped and screened to the satisfaction of the Development Officer.

e. Landscaping

Bylaw 17727 August 22, 2016 Bylaw 17831 November 28, 2016 i.

A detailed Landscaping plan shall be submitted in accordance with Section 55 of the Zoning Bylaw prior to the approval of any Development Permit. This plan shall include pedestrian connection and Fencing details, exterior lighting and street furniture elements, pedestrian seating areas, varied sizes and species of new plantings for the entire Site, and including special treatment to clearly delineate between the public and private realm and access to the public open spaces or pedestrian linkages.

ii. All Fencing located on property lines adjacent to commercial and open space amenity areas, stormwater management facilities, and pedestrian corridors shall be consistent in design, materials, finishes and colours with the Fencing styles established for the neighbourhood

f. Signage

i. Signs shall be designed to complement the architectural features of the building(s), identify specific addresses and act as wayfinding on multiple unit sites.

g. CPTED and Accessibility

- i. CPTED principles shall be used to design all public and private spaces and facilities, focusing on natural surveillance and access control to lessen the likelihood of crime within the precinct.
- ii. All buildings and public facilities shall be designed to be accessible to persons in wheelchairs, motorized scooters and strollers.

960.5 (CSCa) Ambleside Shopping Centre Zone

1. General Purpose

Bylaw 17831 November 28, 2016

The purpose of this Zone is to establish a high quality commercial precinct accommodating large format Uses designed in accordance with the Ambleside architectural and urban design objectives to serve the Windermere community, as well as a larger trade area. Residential, office, entertainment and cultural Uses may also be included within the commercial precinct as larger shopping complexes or stand-alone pads comprehensively designed to improve the pedestrian and shopping environment.

2. Permitted Uses

- a. Bars and Neighbourhood Pubs, for less than 200 occupants and 240 m² of Public Space
- b. Business Support Services
- c. Child Care Services
- d. Commercial Schools
- e. Convenience Retail Stores
- f. Drive-in Food Services
- g. Gas Bars
- h. General Retail Stores
- i. Government Services
- j. Health Services
- k. Indoor Participant Recreation Services
- I. Major and Minor Alcohol Sales
- m. Major and Minor Amusement Establishments
- n. Minor Service Stations
- Nightclubs, for less than 200 occupants and 240 m² of Public Space, on a Site 2 ha or larger
- p. Personal Service Shops
- q. Professional, Financial and Office Support Services Public Libraries and Cultural Exhibits

- r. Restaurants, for less than 200 occupants and 240 m² of Public Space
- s. Residential Sales Centre
- t. Specialty Food Services, for less than 100 occupants and 120 m² of Public Space
- u. Spectator Entertainment Establishments

Bylaw 17901

March 6, 2017

- v. Urban Gardens
- w. Fascia On-premises Signs
- x. Freestanding On-premises Signs
- y. Projecting On-premises Signs
- z. Temporary On-premises Signs

3. Discretionary Uses

- a. Apartment Housing
- b. Apartment Hotels
- c. Automotive and Equipment Repair Shops
- d. Bars and Neighbourhood Pubs, for more than 200 occupants and 240 m² of Public Space
- e. Carnivals

Bylaw 16224

September 10, 2012

- f. Creation and Production Establishments
- g. Equipment Rentals, provided that all equipment and goods for rent are contained within an enclosed building
- h. Flea Markets
- i. Hotels

Bylaw 16224 September 10, 2012

- j. Media Studios
- k. Mobile Catering Food Services
- I. Nightclubs, for more than 200 occupants and 240 m² of Public Space, on a site 2 ha or larger
- m. Private Clubs
- n. Rapid Drive-through Vehicle Services
- o. Recycled Materials Drop-off Centres
- p. Religious Assembly
- q. Residential Sales Centre
- r. Restaurants, for more than 200 occupants and 240 m² of Public Space, on a Site 2 ha or larger

Bylaw 16224 September 10, 2012 S. Secon

- s. Secondhand Stores
- t. Specialty Food Services for more than 100 occupants and 120 m² of Public Space

Bylaw 17901

March 6, 2017 U.

Urban Indoor Farms

Bylaw 17901

- March 6, 2017
 - v. Urban Outdoor Farms
 - w. Veterinary Services
 - x. Warehouse sales
 - y. Fascia Off-premises Signs
 - z. Freestanding Off-premises Signs

Bylaw 15892

October 11, 2011

- aa. Minor Digital Off-premises Signs
- bb. Minor Digital On-premises Off-premises Signs
- cc. Minor Digital On-premises Signs
- dd. Roof Off-premises Signs
- ee. Roof On-premises Signs

Bylaw 16313 January 21, 2013

ff. Temporary Off-premises Signs

4. Development Regulations for Permitted and Discretionary Uses

- a. All Uses shall be part of a purpose-designed shopping precinct developed in accordance with the Development and Design Regulations established herein.
- b. The maximum Floor Area Ratio shall be 1.0.

Bylaw 17062 July 6, 2015 Bylaw 16733 July 6, 2015 Bylaw 17831 November 28, 2016

> c. The maximum building Height shall be 14.0 m for commercial / retail Uses. This Height may be extended to 40.0 m for stand alone non-commercial / retail Uses or where the portion of the building above 14.0 m is non commercial / retail Uses.

Bylaw 15735 June 20, 2011

d. A minimum contiguous Setback of 3.0 m shall be required where the Site abuts 9th Avenue NW.

Bylaw 15735 June 20, 2011

> e. A Setback, a minimum of 7.5 m shall be required where the site borders on Anthony Henday Drive and 170th Street / Terwillegar Drive, except for the areas developed for public utility purposes.

Bylaw 17727 August 22, 2016 Bylaw 17831 November 28, 2016

f. A detailed Landscaping plan shall be submitted in accordance with Section 55 of the Zoning Bylaw prior to the approval of any Development Permit. This plan shall include pedestrian connection and Fencing details, exterior lighting and street furniture elements, pedestrian seating areas, varied sizes and species of new plantings.

Bylaw 15735 June 20, 2011

g.

All Setbacks shall contain minimum plantings as outlined in the following:

Bylaw 16733 July 6, 2015

- i. one tree for each 17.5 m^2 and one shrub for each 10 m^2 of Setback at Grade.
- ii. one tree for each 17.5 m² and one shrub for each 7.5 m² of required parking area islands. In no case shall there be less than one tree per required parking area island.
- h. All planting shall conform to the following:
 - i. the proportion of deciduous to coniferous trees and shrubs shall be approximately 50:50 and the following mix of tree sizes shall be used:
 - ii. 100% of required deciduous trees shall be a minimum 75 mm caliper; and

Bylaw 17062 July 6, 2015

iii. 75% of required coniferous trees shall be a minimum of 2.5 m in Height and 25% shall be a minimum 3.5 m in Height.

Bylaw 15735 June 20, 2011

- No parking, loading, storage, trash collection, outdoor service or display area shall be permitted within a Setback. Loading, storage and trash collection areas shall be located to the rear or sides of the principal building and shall be screened from view from any adjacent Sites, public roadways or Light Rail Transit lines, in accordance with the provisions of subsection 55.4 of this Bylaw. If the rear or sides of a Site are used for parking, an outdoor service or display area, or both, and abut a Residential Zone or a Lane serving a Residential Zone, such areas shall be screened in accordance with the provisions of subsection 55.4 of this Bylaw.
- j. Signs shall comply with the regulations found in Schedule 59E of the Zoning Bylaw.

Bylaw 17831 November 28, 2016

k. Apartment Housing may be permitted above an office or retail/commercial component of a mixed Use building or shopping centre complex. Stand alone apartment will only be permitted adjacent to 9 Avenue N.W, transit stations or stormwater lakes. The residential component of any mixed use development shall be designed and sited so as to minimize any impacts from the commercial component related to noise, traffic circulation or loss of privacy.

5. Design Regulations

Bylaw 17831 November 28, 2016

The Development Officer shall ensure that the following architectural and site design regulations are incorporated in all developments within this zone to ensure that the design and distribution of land Use activities associated with large format commercial operations support a pedestrian friendly, aesthetically pleasing and functional environment and reduce the visual impact from public roadways.

a. Site Planning and Design

 Large format buildings should be located at the perimeter of this commercial precinct, specifically adjacent to 170 Street and Anthony Henday Drive, and oriented or grouped to frame views, constructed amenities, public streets, or entrance corridors, where practical. Variable building setbacks, and the placement and design of the rear façade of structures should minimize long expanses of walls, a monotonous appearance or exposed service areas.

Bylaw 17831 November 28, 2016

- ii. Unless part of a larger complex or mixed Use development, small format or single use sites should be oriented toward the primary interior access roads and designed to complement adjacent developments to maintain (or establish) a clear building edge. Parking will typically be in the interior of the block or behind the buildings. If designed as a shopping street or multi-bay unit, some parallel or angled parking may be allowed in front of the commercial building.
- iii. Building orientation at the intersection of access streets along the south edge of the commercial precinct shall be arranged to frame the corner of the intersection to create a "sense of place", using building design, decorative architectural wall, landscaping and other focal points and site amenities, and arrival into the commercial centre.
- iv. A diversity of Site Amenities and pedestrian landscaping facilities such as public art, seating areas, street furniture, small parks, squares, plazas and greens should be encouraged to create an inviting image for the development.
- v. The design of the project shall establish an architectural theme with complementary design elements, finishing materials and colours being

applied to each building regardless of the staging sequence of the project.

- vi. Site amenities may be constructed as focal points, with complementary materials to the architecture of the development and within walking distance to transit stops and major tenants in the complex.
- vii. Parking should not dominate street frontages or access entry areas. Off-street parking should be provided as surface parking lots in interior lots. To reduce the scale of parking and walking distance, parking may be located at the rear or sides of buildings not flanking access streets.
- viii. The storage of materials and the piling of snow on parking surface lots shall be in a location away from the public roadway to improve safety and visibility.

Bylaw 17973 April 24, 2017

ix. No part of the site shall be developed as an enclosed shopping mall. The primary means of pedestrian circulation shall be outdoor Walkways.

b. Building Design and Architectural Standards

- i. Buildings and site amenities should emphasize architectural elements and façade enhancements, particularly to the first and second levels of a project to create a pedestrian friendly environment. Lower floors should be strongly articulated to add variety, interest and a human scale dimension. Design elements may include placement of windows to allow for viewing into the building by pedestrians; entrance features; street furniture; canopies; features that lend visual interest and create a human scale.
- ii. Smaller buildings are required to incorporate a similar level of architectural quality, materials and detailing as the larger format developments.
- Development adjacent to Anthony Henday Drive and 170th Street / Terwillegar Drive shall ensure appropriate and high quality architectural and landscape design elements to ensure an attractive interface providing visual interest and relief.
- iv. Design techniques including, but not limited to, variations in building setbacks and articulation of building facades shall be employed in order to minimize the perception of massing of the building when viewed from adjacent Sites and public roadways.
- v. Building facades (all sides) shall include design elements, finishing materials and variations that will reduce any perceived mass and linearity of large buildings and add architectural interest.
- vi. The roof line of buildings shall consist of: sloped roofs of varying pitches which may be finished in any combination of metal, wood shakes, asphalt shingles, clay tiles, or roof materials having a similar texture and appearance; OR flat roofs where they are concealed by parapet walls that include articulation and use of design elements that are in harmony with the principal architectural theme that reduce any perceived mass and linearity of large buildings and add architectural interest;

- vii. To reduce any perceived mass and linearity of large buildings and add architectural interest, the exterior finishing materials shall incorporate combinations of brick, stone or other masonry materials, concrete, stucco, glazing or siding, having a similar character, with wood or metal trim, having regard to the objective of ensuring that the development is of a high quality, complementary theme.
- viii. Buildings are encouraged to incorporate exterior and decorative lighting to enhance building architecture, landscaping elements and focal points.

c. Pedestrian Environment

- i. Development within this zone shall ensure that the design of the pedestrian environment is comfortable, convenient, visually attractive and safe for human activity.
- A diversity of Site Amenities and pedestrian oriented facilities such as public art, seating areas, street furniture, small parks, squares, plazas and greens should be provided to create an inviting image for the development.
- iii. Building facades should have pedestrian friendly features including transparency, decorative windows, wall niches, seating areas and entrances to complement an interesting pedestrian streetscape.
- iv. Pedestrian pathways to building entrances, amenities and transit should be convenient, safe and well lit, with special paving or landscaping to define the connections.

Bylaw 17973 April 24, 2017

v. Pedestrians should be protected by weather protection or building entrances in the form of awnings, canopies, overhang, or covered Walkways where practical.

d. Access, Circulation and Parking

i. Access to developments within this zone from public roadways or primary internal access routes shall provide safe, convenient vehicular and pedestrian access and circulation patterns between parking, shopping and amenity areas.

Bylaw 17973 April 24, 2017

ii. Establish pedestrian friendly corridors and linkages connecting the adjacent designated UVCa areas to shopping and amenities through the utilization of clearly demarcated walkways, lighting and signage systems to reduce pedestrian conflict and create a more pedestrian friendly image.

Bylaw 17973 April 24, 2017

- iii. All developments shall provide adequate Walkways along primary buildings, as well as pedestrian connections to parking areas, site amenities, public perimeter sidewalks and bus stops.
- iv. Parking areas should be designed for a safe and orderly flow of traffic as well as pedestrians to avoid pedestrian/vehicular conflict and to include

appropriate landscaping to reduce the visual impact from public roadways, amenity areas and pedestrians.

- v. Allow vehicular and pedestrian cross lot access and circulation within the commercial precinct to facilitate direct access to shopping.
- vi. A range of parking options should be explored including shared, multilevel and underground parking.

e. Landscaping

Bylaw 17727 August 22, 2016

- i. Coordinated and complementary streetscape enhancements should be applied through out the commercial precinct, including street trees, Fencing, pedestrian scaled lighting, street furniture and other amenities.
- ii. Landscaping should be used to highlight major circulation patterns, pedestrian pathways and the overall development.
- iii. Landscaping in both the public and private realm should be coordinated to provide a cohesive appearance.
- iv. Along 170 Street and Anthony Henday Drive, the rear of private properties shall reflect a more formalized-landscape treatment to enhance views or screen parking lots and service areas from the traveling public.

f. Signage

- i. Signs shall be designed to reflect an aesthetically pleasing and cohesive approach to complement the architectural features of all buildings and create a unique and identifiable image for the entire precinct.
- ii. Directional signage is encouraged to provide information at critical locations relating to primary tenants, parking lots, loading zones and pick up areas, entrances, exits and amenity areas.

g. CPTED and Accessibility

- i. CPTED principles shall be used to design all public and private spaces and facilities, focusing natural surveillance and access control to lessen the likelihood of crime within the precinct.
- ii. All buildings and public facilities shall be designed to be accessible to persons in wheelchairs, motorized scooters and strollers.

960.6 (UVCa) Ambleside Urban Village Commercial Zone

1. General Purpose

The purpose of this Zone is to establish a high density, mixed use, pedestrian friendly urban village centre that will serve as a community gathering place in the Ambleside Neighbourhood, focusing on main street shopping, entertainment, office, community facilities and residential uses. The intent is to enhance the character of

the area through the design of buildings and the pedestrian environment by incorporating pedestrian scaled architecture and amenities.

2. Permitted Uses

- a. Apartment Hotels
- b. Apartment Housing
- c. Row Housing
- d. Stacked Row Housing
- e. Bars and Neighbourhood Pubs, for less than 200 occupants and 240 m² of Public Space
- f. Business Support Services
- g. Child Care Services
- h. Commercial Schools
- i. Community Recreation Services
- j. Convenience Retail

Bylaw 16224 September 10, 2012

- k. Creation and Production Establishments
- I. Custom Manufacturing Establishments
- m. Flea Market limited to farmers market involving the sale of items such as local produce and handicrafts
- n. Carnivals
- o. General Retail Stores
- p. Government Services
- q. Health Services
- r. Hotels
- s. Indoor Participant Recreation Services

Bylaw 16224

September 10, 2012

- t. Media Studios
- u. Minor and Major Alcohol Sales
- v. Minor and Major Amusement Establishments
- w. Minor and Major Home Based Business
- x. Nightclubs, for less than 200 occupants and 240 m² of Public Space, on a Site 2 ha or larger
- y. Outdoor Participant Recreation Services
- z. Personal Service Shops
- aa. Professional, Financial and Office Support Services, including drive through banks

- bb. Public and Private Education Services
- cc. Public Libraries and Cultural Exhibits
- dd. Restaurants, for less than 200 occupants and 240 m² of Public Space
- ee. Specialty Food Services for more than 100 occupants and 120 m² of Public Space
- ff. Spectator Entertainment Establishments

Bylaw 17901 March 6, 2017

- gg. Urban Gardens
 - gg. Orban Gardens
 - hh. Veterinary Services
 - ii. Convenience Vehicle Rentals
 - jj. Fascia Off-premises Signs
 - kk. Freestanding Off-premises Signs

Bylaw 17403

October 19, 2015 Effective Date: February 1, 2016

- II. Greenhouses, Plant Nurseries and Garden Centres
- mm. Non-accessory Parking
- nn. Private Clubs
- oo. Religious Assembly
- pp. Residential Sales Centres

Bylaw 17901 March 6, 2017

- qq. Fascia On-premises Signs
- rr. Freestanding On-premises Signs
- ss. Roof Off-premises Signs
- tt. Roof On-premises Signs
- uu. Temporary On-premises Signs
- vv. Projecting On-premises Signs

3. Discretionary Uses

- a. Automotive and Minor Recreation Vehicle Sales/Rentals
- b. Bars and Neighbourhood Pubs, for more than 200 occupants and 240 m² of Public Space
- c. Drive-in Food Services
- d. Gas Bars
- e. Animal Hospitals and Shelters
- f. Rapid Drive-through Vehicle Services
- g. Restaurants, for more than 200 occupants and 240 m² of Public Space

h. Nightclubs, for more than 200 occupants and 240 m² of Public Space, on a Site 2 ha or larger

Bylaw 17901 March 6, 2017 İ.

Urban Indoor Farms

Bylaw 17901 March 6, 2017

j. Urban Outdoor Farms

4. Development Regulations for Permitted and Discretionary Uses

- a. All Uses shall be part of a purpose-designed high density mixed use urban village complex.
- b. The maximum Floor Area Ratio for non-residential uses for the site shall be 1.0. Residential uses in the form of row housing or apartments may be developed at a maximum Floor Area Ratio of 1.5 and 3.0, respectively.

Bylaw 16733 July 6, 2015

c. The maximum building Height shall not exceed 60.0 m. Floor Area may be developed in attic areas as additional space to a Dwelling, and not counted as a Storey, provided the additional Floor Area creates architectural interest to the design of the building and the development is within the maximum allowable Height.

Bylaw 15735 June 20, 2011

d. A minimum contiguous Setback of 3.0 m shall be required where the Site abuts 9th Avenue NW.

Bylaw 17727 August 22, 2016 Bylaw 17831 November 28, 2016

e. A detailed Landscaping plan shall be submitted in accordance with Section 55 of the Zoning Bylaw prior to the approval of any Development Permit. This plan shall include pedestrian connection and Fencing details, exterior lighting and street furniture elements, pedestrian seating areas, varied sizes and species of new plantings.

Bylaw 15735 June 20, 2011

- f. No parking, loading, storage, trash collection, outdoor service or display area shall be permitted within a Setback. Loading, storage and trash collection areas shall be located to the rear or sides of the principal building and shall be screened from view from any adjacent Sites, public roadways or Light Rail Transit lines, in accordance with the provisions of subsection 55.4 of this Bylaw. If the rear or sides of a Site are used for parking, an outdoor service or display area, or both, and abut a Residential Zone or a Lane serving a Residential Zone, such areas shall be screened in accordance with the provisions of subsection 55.4 of this Bylaw.
- g. All mechanical equipment, including roof mechanical units, shall be concealed by screening.

- h. Signs shall comply with the regulations found in Schedule 59E of this Bylaw, with the intent to complement the pedestrian-oriented commercial environment, except that:
 - i. The maximum Height of a Freestanding Sign shall be 8.0 m.
 - ii. A Projecting Sign may be used to identify businesses.
 - iii. The top of a Projecting Sign on a building two storeys or higher shall not extend more than 75 cm above the floor of the second or third storey, nor higher than the windowsill of the second or third storey.
- i. Apartment Housing shall be permitted above office or retail components of a shopping centre, or as a stand alone building adjacent to main street. The housing component of any mixed use building shall be designed and sited to minimize any impacts from the commercial component of the development related to noise, traffic circulation or loss of privacy.
- j. No single General Retail Store shall exceed 5,000 m² of floor area.

Bylaw 17403 October 19, 2015 Effective Date: February 1, 2016

k. Urban Outdoor Farms shall comply with Section 98 of this Byaw.

5. Design Regulations

The Development Officer shall ensure that the following architectural and site design guidelines are incorporated in all developments within this zone to establish a street oriented and pedestrian friendly retail /entertainment development and improve the livability and viability of in Ambleside.

a. Site Planning and Design

- i. The design of this mixed use commercial precinct shall establish an appropriate Town Centre architecture with complementary use, design elements, finishing materials and colours being applied to each building regardless of the staging sequence of the project.
- ii. A diversity of Site Amenities and pedestrian oriented facilities such as public art, seating areas, street furniture, small parks, squares, plazas and greens should be provided to create an inviting image for the development.
- iii. Site amenities may be constructed as focal points, with similar materials to the architectural theme of the development and within walking distance to transit stops and major tenants in the complex.
- iv. Unless part of a larger complex or mixed use development, stand alone or single use buildings should be oriented toward the primary interior roads and designed to complement adjacent developments, to maintain or establish a clear building edge. Parking will typically be in the interior of the block, behind the buildings, although some parallel or angled parking may be allowed in a shopping street format.
- v. Building orientation at the intersection of access streets along the south edge of the commercial precinct shall be arranged to frame the corner of the intersection to create a "sense of place", using building design,

decorative architectural wall, landscaping and other focal points and site amenities, and arrival into the commercial centre.

vi. The storage of materials and the piling of snow on parking surface lots shall be in a location away from the public roadway to improve safety and visibility.

Bylaw 17973 April 24, 2017

vii. No part of the site shall be developed as an enclosed shopping mall. The primary means of pedestrian circulation shall be outdoor Walkways.

b. Building Design and Architectural Standards

Bylaw 15735 June 20, 2011

- i. Design techniques including, but not limited to, the use of sloped roof, variations in building Setbacks and articulation of building facades shall be utilized in order to minimize the perception of massing of the building when viewed from adjacent Sites and public roadways.
- ii. Building facades (all sides) shall include design elements, finishing materials and variations that will reduce any perceived mass and linearity of large buildings and add architectural interest.
- iii. The roof line of buildings shall consist of sloped roofs of varying pitches which may be finished in any combination of metal, wood shakes, asphalt shingles, clay tiles, or roof materials having a similar texture and appearance OR flat roofs where they are concealed by parapet walls that include articulation and use of design elements that are in harmony with the principal architectural theme that reduce any perceived mass and linearity of large buildings and add architectural interest;
- iv. To reduce any perceived mass and linearity of large buildings and add architectural interest, the exterior finishing materials shall incorporate vertical elements using a combinations of brick, stone or other masonry materials, concrete, stucco, glazing or siding, having a similar character, with wood or metal trim, having regard to the objective of ensuring that the development is of a high quality and complementary theme. Abrupt and excessive differences in scale of adjacent buildings should be minimized through transitional building treatment.
- v. Primary emphasis shall be placed on design elements and façade enhancements, particularly to the first and second levels of buildings to create a pedestrian friendly environment. Lower floors should be strongly articulated to add variety, interest and a human scale dimension. Design elements may include placement of windows to allow for viewing into the building by pedestrians; entrance features; street furniture; canopies and features that lend visual interest and create a human scale.
- vi. Smaller buildings shall incorporate complementary materials and architectural detailing as the larger format developments.

vii. Buildings are encouraged to incorporate exterior and decorative lighting to enhance building architecture, landscaping elements and focal points.

c. Pedestrian Environment

- i. The development shall create a pedestrian friendly environment, focused on a shopping street, which may include such things as entrance features, pedestrian signage, outdoor sitting areas, canopies, landscaping, convenient parking and other features that lend visual interest and a human scale to development along the street.
- ii. Development within this zone shall ensure that the design of the pedestrian environment is comfortable, convenient, visually attractive and safe for human activity.
- iii. A diversity of site amenities and pedestrian oriented facilities such as public art, seating areas, street furniture, small parks, squares, plazas and greens should be provided to create an inviting image for the development.
- iv. Building facades should have pedestrian friendly features including transparency, decorative windows, wall niches, seating areas and entrances to complement an interesting pedestrian streetscape.
- v. Pedestrian pathways to building entrances, amenities and transit should be convenient, safe and well lit, with special paving or landscaping to define the connections.

Bylaw 17973 April 24, 2017

vi. Pedestrians should be protected by weather protection or building entrances in the form of awnings, canopies, overhang, or covered Walkways where practical.

d. Access, Circulation and Parking

- i. Internal and perimeter streets shall be tree lined and lit with appropriate lighting.
- ii. The internal street system and pedestrian linkages should be designed to foster connectivity to the urban village core and various amenities and facilities within the neighbourhood.

Bylaw 17973 April 24, 2017

- iii. All developments shall provide adequate Walkways along primary buildings, as well as pedestrian connections to parking areas, site amenities, public perimeter sidewalks and bus stops.
- Parking areas should be designed for a safe and orderly flow of traffic as well as pedestrians to avoid pedestrian/vehicular conflict and to include appropriate landscaping to reduce the visual impact from public roadways, amenity areas and pedestrians
- v. Site entrances and edges should receive special design attention to help ensure that the development provides an attractive and inviting face to surrounding areas.

iv. The majority of off-street parking will be provided as surface parking in interior lots. To reduce the scale of parking and walking distance, parking should be located to the rear and side of buildings. Parking should not dominate street frontages or access entry areas.

Bylaw 17973 April 24, 2017

- v. Pedestrian friendly corridors and linkages connecting the adjacent designated CSCa areas to shopping and amenities through the utilization of clearly demarcated Walkways, lighting and signage systems should be provided to reduce pedestrian conflict and create a more pedestrian friendly image.
- vi. A range of parking options should be explored including shared, multilevel and underground parking. However, parking lots should not be adjacent to "Main Street", or any village greens or commons.

e. Landscaping

- i. Landscaping, both hard and soft, shall be used to tie developments together in this precinct.
- ii. Open space should feature high quality landscape architecture intended to make spaces comfortable and enjoyable including such features as trees, street furniture, public art and water features.

Bylaw 17727 August 22, 2016

- iii. Coordinated and complementary streetscape enhancements should be applied through out the commercial precinct, including street trees, Fencing, pedestrian scaled lighting, street furniture and other amenities.
- iv. Landscaping should be used to highlight major circulation patterns, pedestrian pathways and the overall development.

Bylaw 17973 April 24, 2017

v. A minimum 1.5 m pedestrian Walkway shall be provided along the internal loop road.

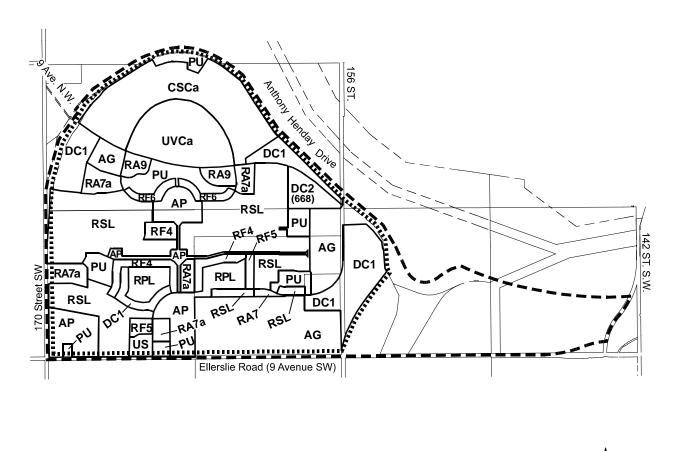
f. Signage

- i. Signs shall be designed to reflect an aesthetically pleasing and cohesive approach to complement the architectural features of all buildings.
- ii. Directional signage is encouraged to provide information at critical locations relating to primary tenants, parking lots, loading zones and pick up areas, entrances, exits and amenity areas.

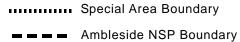
g. CPTED and Accessibility

i. CPTED principles shall be used to design all public and private spaces and facilities focusing natural surveillance and access control to lessen the likelihood of crime within the precinct. ii. All buildings and public facilities shall be designed to be accessible to persons in wheelchairs, motorized scooters and strollers.

Special Area, Ambleside Appendix I to Section 960 of Bylaw 12800



N



Bylaw 16679 January 27, 2014

Transit Zone

Appendix II

Bylaw 16942 October 20, 2014

970. SPECIAL AREA EDMONTON ENERGY AND TECHNOLOGY PARK

970.1 General Purpose

The purpose of this Section is to designate Edmonton Energy and Technology Park Area Structure Plan as shown on Appendix 1 to this Section, as a Special Area and to adopt appropriate land use regulations to achieve the principles, objectives, and policies of the Edmonton Energy and Technology Park Area Structure Plan, adopted by Bylaw 15093, as amended.

970.2 Application

The designation, location, and boundaries of each underlying Land Use Zone affected or created through Section 970 shall apply as indicated on Appendix I to this Section.

970.3 Land Use Zones Created by Special Area Provisions

Zones, as contained in Section 970.6, 970.7, 970.8, 970.9, and 970.10 have been created in accordance with Section 900 of this Bylaw.

970.4 Land Use Classes

For the sole purpose of the special land use zones contained in Section 970.6, 970.7, 970.8, 970.9, and 970.10, the following Use Classes have been created:

- 1. **Heavy Industrial** means activities involved in the manufacturing processing, fabrication, storage, transportation, distribution or wholesaling of the heavy industrial goods and raw materials and in the processing and manufacturing of petrochemicals, which, in the opinion of the Development Officer may emit a significant level of noise, smoke, dust, odour, fumes, flares, vibration, etc and which may require mitigation with the surrounding land use.
- 2. Industrial Logistics means a manufacturing industrial activity which does not create an adverse environmental impact beyond its immediate Site, and may be carried on indoors and/or outdoors and may include but is not limited to the storage, manufacturing, fabricating, dismantling, assembling of semifinished, or finished goods, products or equipment, food products, distribution, wholesaling, testing, repairing or salvaging of goods and materials, cleaning, servicing, repairing or testing of materials, goods and equipment normally associated with industrial developments.
- 3. Industrial Manufacturing means a manufacturing industrial activity which does not create an adverse environmental impact beyond its immediate site, does not produce significant toxic or noxious by-products and is compatible with other industrial and commercial uses in a concentrated setting. This use includes only those developments where activities and uses may be carried on indoor and/or outdoors where no significant nuisance factor is created or apparent beyond the boundaries of the site, and involves the storage, manufacturing, fabricating, dismantling, assembling of semi-finished or finished goods, products or equipment, food products; distribution, wholesaling, testing, repairing or salvaging of goods and materials, cleaning, servicing, repairing or testing of materials, goods and equipment normally associated with industrial developments.

- 4. **Laboratories** means industrial business uses that conduct their operations such that no means the use of premises not providing service directly to the public for the provision of analytical, research, or testing services including biotechnologies and energy and environmental technologies, but does not include photofinishing or photography laboratory.
- 5. **Light Industrial Business** means industrial business uses that conduct their operations such that no nuisance factor is created or apparent outside an enclosed building that would make the use incompatible with adjacent non-industrial uses. These uses are generally *low risk prone activities* meaning those activities that are permitted in buffer areas surrounding plant sites.
 - a. the cleaning, servicing, repairing or testing of materials, goods and equipment normally associated with industrial or commercial businesses or cleaning, servicing and repairing operations to goods and equipment associated with personal or household use;
 - b. the storage or transshipping of materials, goods and equipment; or
 - c. the training of personal in general industrial operation.
- 6. **Research and Development Facilities** means premises used for the purpose of conducting research and developing products or services, but does not include retail or wholesale of those products or services. Businesses locating in a building or part thereof are generally used by raw material development and testing firms; processed products development and testing firms; and chemical and biological products development and testing firms.
- 7. **Specified Industrial Facility** means a processing facility for a heavy industrial operation that includes storage tanks, processing equipment, processing ponds, waste or product storage, loading areas, staging areas, and power sub-stations.

970.5 Edmonton Energy and Technology Regulations and Information Requirements

The following Information Requirements and Plans shall be submitted prior to the approval of any development permit.

1. Eco-Industrial Design Plan

An eco-industrial design plan will be required for each development within the Edmonton Energy and Technology Park to address green performance standards and industrial efficiency and ecology. The eco-industrial design plan shall provide a detailed description of how the development will incorporate and implement some or all of the following:

Bylaw 16733 July 6, 2015

- a. Construction of high performance Green buildings addressing the following:
 - i. water conservation and management;
 - ii. energy conservation and management;
 - iii. Site environment;
 - iv. resources and materials;

- v. health and indoor environment;
- vi. LEED certification or other third party certification green building rating may waive detailed descriptions of the above elements; and
- vii. Green Roofs.
- b. A Statement of confirmation that the applicant has proposed and consulted with neighbouring properties in order to establish shared use agreement to ensure Eco-Industrial Networking between properties to create a corridor for the transshipment of goods and by-products, raw materials through private pipe, rail and /or road above or below the ground for some or all of the following:
 - i. waste collection and recycling initiatives
 - ii. information business intelligence and technologies
 - iii. infrastructure
 - iv. joint site access and service lanes
 - v. consolidated logistics areas
 - vi. coordinate and share material/resource input and output shipping
 - vii. loading facilities
 - viii. ground source (geothermal) heat systems
 - ix. loading facilities
 - x. options to recover water, specifically rainwater (rooftop, on-lot), stormwater (street, off-lot); grey water; and black water (sanitary)
 - xi. district energy systems; or
 - xii. parking
 - xiii. ecological network

2. Landscaping Plan

A "Landscape Plan" shall be submitted as per Section 55 of the Edmonton Zoning Bylaw and shall also include the following:

- a. consistency with recommendations and objectives identified in the applicable Natural Area Management Plan.
- b. the location of new and existing landscape areas. Proposed landscaping shall be integrated with adjacent ecological features and be designed to support ecological network.
- c. arterial or freeway frontages which include additional landscaping.
- d. landscape areas which are connected to those landscaped areas with adjacent parcels, and park and natural areas.
- e. tree trunk protection from winter snow clearing equipment and designated snow clearing and storage areas.
- f. the planting of native species and use of alternatives to pesticides and herbicides to ensure the reduction in the spread of invasive species.
- g. canopy trees along all walking routes.

- h. landscaping coordinated with the street right-of-way and adjacent lands to create a seamless transition between public and private space.
- i. tree and shrub plantings located in strategic areas to provide shading, climate protection, and windbreaks.
- j. low water demand plants to reduce or eliminate the need for Site watering and improving survivability;
- k. the following Low Impact Development elements:
 - i. preserving natural Site features
 - ii. Minimizing and disconnecting impervious areas
 - iii. permeable paving surfaces and light coloured materials in hard landscaped areas to improve ground water recharge, reduce storm water runoff, and reduce heat radiation;
 - iv. use of a rain garden is a landscape feature that is planted with native perennial plants used to slow down the stormwater runoff from impervious surfaces and allow it to infiltrate back into the soil;
 - v. bio-retention areas;
 - vi. bioswales;
 - vii. or Green Roofs.
- I. storm water runoff from Site and roofs is quality-controlled through the use of best environmental practices in on-site retention, collection, conveyance, and treatment, prior to discharging into receiving watercourses or storm sewers.
- m. use of natural areas as defining elements of the lot, such as using the buffered edges of watercourse corridors, forest patches or wetlands to delineate rear or side lot lines, to reinforce the role and function of the ecological network in shaping the area's built form. These edges shall be established through the applicable Natural Area Management Plan.
- n. green vegetated buffer areas between the edge of protected natural areas and adjacent buildings, parking lots, aisles, and service areas. The dimensioning of these buffered areas must be to the satisfaction of the Development Officer.
- o. storm water wetlands are incorporated for holding and treatment of storm water runoff.
- p. Determination of Crown bed and shore claims prior to Site clearing or preparation.

3. Natural Area Management Plan

When an application for a Development Permit is for activity on lands zoned (NA) Natural Area, or is to rezone an identified Natural Area Site to the NA Zone, the Development Officer shall require a Natural Area Management Plan as per Section 14.8 of this Bylaw.

4. Drainage Servicing Report

Bylaw 17831 November 28, 2016 Bylaw 17832 November 28, 2016

An applicant for a Development Permit on a Site in the Petrochemical Precinct shall submit a Site specific drainage servicing report to the satisfaction of the Development Officer in consultation with Drainage Services. The drainage servicing report shall include but not be limited to waste water and storm water discharge rates, quality and quantity and a geotechnical report for the location of any storm water management facilities and outfalls. The drainage servicing report may, at the discretion of the Development Officer, include a bird hazard mitigation plan for any planned storm water management facilities.

5. Risk Management Plan

Bylaw 17831 November 28, 2016 1.

An applicant for a Development Permit on a Site in or adjacent to the Petrochemical Cluster Precinct shall submit a risk management plan, including a risk assessment plan pertaining to catastrophic events, to the satisfaction of the Development Officer in consultation with the Industrial Planning Unit, Fire Rescue Services & Emergency Response to ensure all Site and building designs within all Edmonton Energy and Technology Park Zones are designed for ease of evacuation and provide protection to building occupants specific to the potential for industrial accidents.

The risk management plan must include the following:

- a. Cumulative effects of multiple risk management Sites must be included in all risk assessments undertaken in the plan area where applicable. A cumulative risk analysis refers to the cumulative risks of facilities, pipelines, corridors, dangerous goods roads, and dangerous goods rail.
- b. Quantitative risk using accepted risk analysis methods shall be provided.
- c. The risk assessment plan will determine any on-site production, processing, handling, storage, use or disposal of dangerous goods in excess of the quantities identified under the Alberta Fire Code, with reference to small quantity exemptions for Dangerous Goods. The risk assessment plan will also determine the risk of an industrial accident and the potential for additional risk resulting from the cumulative quantities of dangerous goods located at other surrounding facilities.
- 2. Notwithstanding 970.5(5)(1), risk management plans may be conducted for and shared by multiple adjoining Sites provided development is in conjunction with one another and must include the following information requirements:
 - a. Identify the source(s) of risk– a description of the land use, Facilities, activities and operations proposed through Sites zoned

Edmonton Energy and Technology Park Petrochemical Cluster Zone or other Edmonton Energy and Technology Park Zoning that allows uses that may generate risk, or existing within 1.5 km of a Site proposed for an incompatible use. Similarly, identify all incompatible uses within 1.5 km. of a Site proposed to be designated or zoned for heavy industrial uses.

- b. Identify and assess the potential hazards hazardous substances, quantities, their use, transportation, storage, and transfer points.
- c. Indicate the likelihood of a catastrophic incident occurring. Frequency analysis may be based on a historical review of the operation of the facility, other typical examples and/or research on industrial or transportation accidents. Information sources must be documented.
- d. Describe and analyze the consequences of an incident. Analysis may include: the type of failure, description of event (e.g., gas release, explosion, fire), scale of event, area of impact, whether an uncontrolled release may occur, extent of exposure to hazardous materials, the routes through which risk exposure occurs, characterization of harm, the number of people affected, expected property damage, impact on environment, mitigating factors, duration of event.
- e. Identify information limitations, and the assumptions that were made in the preparation of a risk management plan.
- f. Assessment of Risk and proposed risk mitigation measures. These might include but are not limited to buffers, building design, Site layout, operating procedures, evacuation routes, and a description of how such measures will be implemented.
- g. A description of emergency planning and response provisions.
- h. Effective communication plan to inform potentially affected parties about the potential and type of risk and means to deal with it.

6. Parking Plan

Bylaw 17831 November 28, 2016

To encourage green development in parking standards applicants for a Development Permit shall submit a parking plan with the following elements to the satisfaction of the Development Officer in consultation with Transportation Services:

- a. required parking based on parking demand objectives to avoid requiring more parking than is actually needed. A parking demand assessment may be a requirement of each development application to determine the parking needs of each development.
- b. multi-leveled, structured parking shall be integrated into multi-use buildings, where large parking volumes are unavoidable.
- c. Incorporate Green Parking Lot criteria where feasible.

7. Transportation Impact Analysis

Bylaw 17831 November 28, 2016

> An applicant for a Development Permit may be required to submit a Transportation Impact Analysis that details the traffic impacts and any related network improvements needed to support the proposed development, at the discretion of the Development Officer, in consultation with Transportation Services.

8. Design

The Development Officer shall ensure that the following architectural and Site design regulations are incorporated in all developments within Sections 970.6 (EETB) Edmonton Energy and Technology Park Business Park Zone, 970.8 (EETL) Edmonton and Technology Park Logistics Zone, 970.10 (EETM) Edmonton Energy and Technology Park Manufacturing Zone to ensure that the land uses support a pedestrian friendly, aesthetically pleasing and functional environment and reduce the visual impact from Public roadways:

a. Site Planning and Design

Bylaw 17973 April 24, 2017

- i. An on-Site system of Walkways must provide direct access and connections to:
 - A. primary buildings entrances;
 - B. Walkways from abutting Sites and from perimeter Walkways;
 - C. parking areas and structures;
 - D. Site amenities and gathering places;
 - E. transit facilities; and
 - F. existing trail networks.
- b. Building Design and Architectural Standards
 - i. Developments may incorporate visible green technology into facades, such as photovoltaic cells, and/or recycled material.
 - ii. High quality building materials must be used in buildings located along arterial and freeway frontages, including where any building is adjacent to or facing any residential building
 - iii. Create visual interest through articulation of building walls adjacent to pedestrian access routes. One or more of the following methods may be used: changes to materials, textures, colours, and patterns, façade modulation; substantial clustered landscape elements, and fenestration providing a sense of transparency.
 - iv. All mechanical equipment, including roof mechanical units, shall be concealed by screening in a manner compatible with the architectural character of the building or concealed by incorporating it within the building.

- v. All mechanical, electrical, pollution control or waste handling equipment ancillary to a building must be screened from view from public rights of way. Such screening may be achieved through landscaping or by using materials identical to, or structurally and visually compatible with, the principal building (s).
- vi. At the discretion of the Development Officer, equipment and facilities that are intended to provide educational or aesthetic benefit, such as alternative water treatment facilities, renewable energy devices, innovative recycling systems, etc. may be exempt from this requirements.
- vii. Blank walls facing public roadways are not permitted.
- c. Signage
 - i. Signs shall comply with the regulations found in Schedule 59G.
 - ii. Notwithstanding the title of Section 59G.3, regulations for discretionary signs, as well as the regulations for permitted signs, listed shall apply for all permitted Sign Use Classes.
 - Signs may be designed to reflect an aesthetically pleasing and cohesive approach to complement the architectural green features of all buildings and enhance the unique and identifiable image for the entire zone.
 - iv. Directional signage shall provide information at critical locations relating to primary tenants, parking lots, loading zones and pick up areas, entrances, exits and amenity areas.

9. Additional Development Regulations

a. The applicant for a development permit within the heliport approach and bird hazard zone as shown in Appendix II shall be required to consult with the Department of National Defence to ensure that the proposed development is consistent with applicable federal regulations regarding, but not limited to, Height and storm water management facilities.

Bylaw 17831 November 28, 2016

- b. Renewable Energy Devices that are characterized as free standing solar and/or wind turbine structures require a Development Permit and shall comply with the following regulations:
 - i. Signs on the Renewable Energy Devices shall be limited to:
 - A. Those needed to identify the property, and the owner and warn of any danger; and
 - B. Educational signs providing information on the technology and renewable energy usage.
 - ii. The maximum Height requirement of this Bylaw shall not apply to Renewable Energy Devices as a utility.
 - iii. The minimum distance from the base of any structure, or tower to any property line, habitable structure, business or

institutional use shall be equal to 1.2x the total Height of structure to the highest point.

- iv. Building mounted micro wind structures shall be Sited so that all parts of the system are located within the yard setbacks or a minimum of 1 m from any property line whichever is greater.
- v. The Development Officer may require that equipment necessary for the monitoring and operation of the Renewable Energy Device be screened from view from any public roadway other than a Lane, and from adjacent Sites if such protections are inconsistent with the character and appearance of surrounding development or the intended visual qualities of this Zone.

Bylaw 17831 November 28, 2016

c. If a non-conforming building is damaged or destroyed to the extent of more than 75% of the value of the building above its foundation, a building permit may be issued, within six (6) months of the building being damaged or destroyed, under an existing valid Development Permit in order to allow the building to be repaired or rebuilt in its original form.

970.6 (EETB) Edmonton Energy and Technology Park Business Park Zone

1. General Purpose

The purpose of this Zone is to provide for the development of a business park to accommodate office, research and development, and other business activities that support and complement the development of other precincts as defined in the Edmonton Energy and Technology Park Area Structure Plan. Development in this Zone shall be designed and constructed with a high standard of appearance, urban design, and with regard to the environment through the use of green building technology and green design. Commercial uses are to be located along the periphery of the precinct as defined in the Edmonton Energy and Technology Park Area Structure Plan, and adjacent to highways, arterial or collector roads.

2. Permitted Uses

- a. Business Support Services
- b. Convenience Retail Store
- c. Fleet Services
- d. Laboratories
- e. Light Industrial Business
- f. Limited Contractor Services
- g. Minor Impact Utilities
- h. Professional, Financial and Office Support Services
- i. Research and Development Facilities
- j. Special Industrial Use

k. Specialty Food Services

Bylaw 17901

March 6, 2017

- I. Fascia On-premises Signs
- m. Freestanding On-premises Signs

3. Discretionary Uses

- a. Bars and Neighbourhood Pubs
- b. Commercial Schools
- c. Drive-in Food Services
- d. Equipment Rentals
- e. Funeral, Cremation and Internment Services
- f. Gas Bars
- g. Minor Service Station
- h. Personal Service Shop
- i. Restaurants

Bylaw 17901 March 6, 2017

j. Urban Gardens

Bylaw 17403 October 19, 2015 Effective Date: February 1, 2016

- k. Urban Indoor Farms
- I. Urban Outdoor Farms
- m. Freestanding On-Premise Signs
- n. Major Digital Signs
- o. Minor Digital Off-premises Signs
- p. Minor Digital On-premises Signs
- q. Major Digital On-premises Off-premises Signs
- r. Roof Off-premises
- s. Roof On-premises Signs

4. Development Regulations

a. The maximum Floor Area Ratio shall be 1.2.

Bylaw 16733 July 6, 2016

- b. The maximum building Height shall be 14.0 m.
- c. A minimum Setback of 6.0m shall be required where any lot line abuts a public roadway, other than a Lane.
- d. Outdoor storage of any kind is not permitted.

- e. No parking, loading, trash collection, outdoor services or display shall be permitted within a required yard. Loading and trash collection areas shall be located to the rear or sides of the principal buildings and shall be screened from view from any adjacent Sites, public roadways or Light Rail Transit Lines, in accordance with the provision of subsection 55.4 of the Zoning Bylaw.
- f. Where Use Classes, that may in the opinion of the Development Officer, create negative impacts such as noise, light or odours which may be noticeable on adjacent properties, and where the Site containing such Use Classes is directly adjacent to Sites used or zoned for Religious Assembly, the Development Office will require that these potential impacts be minimized or negated. This may be achieved through a variety of measures including: landscaping; berming or screening, and building setback, which may exceed the requirements of Section 55 of this Bylaw; noise attenuation measures such as structural soundproofing; downward direction of all exterior lighting on to the proposed development; and any other measures as the Development Officer may deem appropriate.
- g. Restaurants shall be limited to less than 200 occupants and 240m2 of Public Space.
- h. Commercial Schools shall be permitted only when accessory to a Permitted Use.
- i. Commercial Uses shall only be located:
 - i. On a Site abutting a highway, arterial, service or collector road; and
 - ii. On a Corner Site; or
 - iii. On a Site where a minimum of one side lot line abuts an existing commercial use.

Bylaw 17403 October 19, 2015 Effective Date: February 1, 2016

- j. Urban Gardens shall comply with Section 98 of this Bylaw.
- k. Urban Indoor Farms shall comply with Section 98 of this Bylaw.
- I. Urban Outdoor Farms shall comply with Section 98 of this Bylaw.

5. Design

The Development Officer shall ensure that the following architectural and site design regulations are incorporated in all developments within this zone to ensure that the design and distribution of land use activities associated with the Energy and Technology Park operations support a pedestrian friendly, aesthetically pleasing and functional environment and reduce the visual impact from public roadways.

a. Site Planning and Design

i. Clear direct vehicle routes to main buildings and parking areas must be established and shown in the Site Plan.

Bylaw 17973 April 24, 2017

- ii. An on-site system of Walkways must provide direct access and connections to:
 - a. primary buildings entrances;
 - b. Walkways from abutting Sites and from perimeter Walkways;
 - c. parking areas and structures;
 - d. site amenities and gathering places;
 - e. transit facilities; and
 - f. existing trail networks.

b. Building Design and Architectural Standards

- i. Developments should be encouraged to incorporate visible green technology into façades, such as photovoltaic cells, and/or recycled material.
- ii. High quality building materials must be used in buildings located along arterial and freeway frontages.
- iii. Create visual interest through articulation of building walls adjacent to pedestrian access routes. One or more of the following methods may be used: changes to materials, textures, colours, and patterns, façade modulation; substantial clustered landscape elements, and fenestration providing a sense of transparency.
- iv. All mechanical equipment, including roof mechanical units, shall be concealed by screening in a manner compatible with the architectural character of the building or concealed by incorporating it within the building.
- v. All mechanical, electrical, pollution control or waste handling equipment ancillary to a building must be screened from view from public rights of way. Such screening may be achieved through landscaping or by using materials identical to, or structurally and visually compatible with, the principal building(s).
 - A. At the discretion of the Development officer, equipment and facilities that are intended to provide educational or aesthetic benefit, such as alternative water treatment facilities, renewable energy devices, innovative recycling systems, etc. may be exempt from this requirement.
- vi. Blank walls facing public roadways are not permitted.

c. Signage

- i. Developments shall incorporate visible green technology into signage, such as photovoltaic cells, or recycled materials.
- ii. Signs shall be designed to reflect an aesthetically pleasing and cohesive approach to complement the architectural green features of all buildings and enhance the unique and identifiable image for the entire Zone.

- iii. Directional signage shall provide information at critical locations relating to primary tenants, parking lots, loading zones and pick up areas, entrances, exits and amenity areas.
- iv. All signs must be architecturally compatible with the other buildings and structures on Site.
- v. A comprehensive sign design or multiple tenant sign is required to ensure harmony and reduce sign clutter.

970.7 (EETC) Edmonton Energy and Technology Park Chemical Cluster Zone) Edmonton Energy and Technology Park Chemical Cluster Zone

1. General Purpose

The purpose of this Zone is to provide opportunity for the development of a petrochemical cluster precinct as defined in the Edmonton Energy and Technology Park Area Structure Plan.

2. Permitted Uses

- a. Heavy Industrial
- b. Industrial Manufacturing
- c. Industrial Logistics
- d. Major Impact Utility Services
- e. Minor Impact Utility Services
- f. Recycled Materials Drop-off Centre
- g. Specified Industrial Facility
- h. Temporary Storage

Bylaw 17901 March 6, 2017

- i. Urban Gardens
- j. Fascia On-premise Signs
- k. Freestanding On-premises Signs
- I. Minor Digital On-premises Signs
- m. Projecting On-premises Signs
- n. Roof On-premises Signs

3. Development Regulations

- a. The minimum Site Area shall be in 1 ha.
- b. A minimum Setback of 3.0 m shall be required where any lot line of a Site abuts a public roadway, other than a Lane.
- c. Nothwithstanding 970.7(3) (b), the Development Officer may require a greater Setback for those components of an industrial development that may

interfere with the safety or amenity of developments upon abutting lands, having particular regard to any Separation Spaces required by Alberta Environment.

- d. All outdoor services, assembly, trash collection and storage areas including the trucking yards associated with such activities shall be located to the rear or side of the principal building. Loading and trash collection facilities servicing, warehouse and similar developments, where the handling or assembly of goods is carried out within a building, shall be allowed to the rear, sides or front of the principal building. The areas and facilities referred in this clause shall be screened from view from any public roadway other than a Lane, and from adjacent Sites, unless the public Roadway is a local road servicing only the Energy and Technology Park. Notwithstanding the above, trash collection areas located to the front of the principal building shall be screened from view from any public roadway, including shall be screened from any adjacent Site.
- e. Outside display areas are allowed to be located to the side or front of the principal building, provided that such displays are limited to examples of equipment or material related to the industry or business located on the Site.
- f. Industrial Manufacturing is permitted only in areas within the 1.5 km Risk Buffer adjacent to the Manufacturing Precinct as shown in Appendix II.
- g. Industrial Logistics is permitted only in areas within the 1.5 km Risk Buffer adjacent to the Logistics Precinct as shown in Appendix II.
- h. Major Impact Utility Services does not include sanitary landfills Sites or nuclear power facilities.
- i. Temporary Storage is permitted only if accessory to the Heavy Industrial, Industrial Manufacturing and Industrial Logistics Uses.
- j. Heavy Industrial shall not be permitted within the 1.5 km Risk Buffer area as shown on Appendix II.

970.8 (EETL) Edmonton Energy and Technology Park Logistics Zone

1. General Purpose

The purpose of this Zone is to provide opportunity for the development of logistic hubs within the Edmonton Energy and Technology Park Area Structure Plan area to support the petrochemical cluster precinct as well as the manufacturing segments as defined in the Edmonton Energy and Technology Park. Commercial uses are to be located along the periphery of the precinct as defined in the Edmonton Energy and Technology Park Area Structure Plan, and adjacent to highways, arterial or collector roads.

2. Permitted Uses

- a. Convenience Retail Stores
- b. Equipment Rentals
- c. General Industrial
- d. Industrial Logistics

- e. Minor Impact Utilities Services
- f. Special Industrial Uses
- g. Specialty Food Services
- h. fascia On-premises Signs
- i. Freestanding On-premises Signs

3. Discretionary Uses

- a. Automotive and Equipment Repair Shops
- b. Drive-In Food Services
- c. Major Services Stations
- d. Mobile Catering Food Services
- e. Protective and Emergency Services
- f. Restaurants

Bylaw 17901 March 6, 2017

g. Urban Gardens

Bylaw 17901 March 6, 2017

h. Urban Indoor Farms

Bylaw 17901

March 6, 2017

- i. Urban Outdoor Farms
- j. Vehicle and Equipment Sales/Rentals
- k. Major Digital Signs
- I. Minor Digital Off-premises Signs
- m. Minor Digital On-premises Signs
- n. Minor Digital On-premises Off-Premises Signs
- o. Roof On-premises Signs

4. Development Regulations

- a. All Uses and activities, except those noted in clauses (b) and (c) below, shall be located and carried on within an enclosed building where feasible.
- b. All loading, service, trash collection and Accessory storage areas, and trucking yards shall be located to the rear or sides of the principal building, and shall be screened from view from any public roadway other than a Lane.
- c. Any site that abuts a Residential Zone shall be screened by a 6 m berm, the berm shall be landscaped with a combination of trees and shrubs to provide additional screening and interest, this landscaping shall be to the satisfaction of the Development Officer.
- d. The Development Officer may require that exposed projections outside the building such as mechanical and electrical equipment, transformer ducts, cooling towers and materials handling equipment be screened from view from

any public roadway other than a Lane, and from adjacent Sites if such projections are inconsistent with the character and appearance of surrounding development or the intended visual qualities of this Zone.

- e. Rail and pipelines may be used where applicable to reduce roadway congestion, transportation costs, and greenhouse gas emissions.
- f. The maximum Floor Area Ratio shall be 1.5.

Bylaw 17832 November 28, 2016

- g. The maximum Height shall not exceed 14.0 m, except that the Development Officer may, notwithstanding Section 11.3, grant a variance to permit a greater Height for a building housing a General Industrial Use or Special Industrial Use up to a maximum of 18.0m, where this is required to facilitate the industrial development of the Use involved.
- h. The Front setback shall be 3.0m where the front lot line of a Site abuts a public road other than an arterial, service or collector road and 6.0m in all other cases.
- i. Commercial uses shall only be located:
 - i. On a Site abutting a highway, arterial, service or collector road; and
 - ii. On a Corner Site; or
 - iii. On a Site where a minimum of one side lot line abuts an existing commercial use.

970.9 (EETM) Edmonton Energy and Technology Park Manufacturing Zone

1. General Purpose

The purpose of this Zone is to provide for the development of manufacturing uses and industrial uses that support and complement petrochemical cluster development as described in the Edmonton Energy and Technology Park Area Structure Plan. Development in this Zone shall be designed and constructed with a high standard of appearance, urban design, and with regard to the environment through the use of green building technology and green design elements. Commercial uses are to be located along the periphery of the precinct as defined in the Edmonton Energy and Technology Park Area Structure Plan, and adjacent to highways, arterial or collector roads.

2. Permitted Uses

- a. Convenience Retail Stores
- b. General Industrial Uses
- c. Industrial Manufacturing
- d. Minor Impact Utility Services
- e. Fascia On-premises Signs
- f. Feestanding On-premises Signs

3. Discretionary Uses

- a. Automotive and Equipment Repair Shops
- b. Drive-in Food Services
- c. Equipment Rentals
- d. Gas Bars
- e. General Contractor Services
- f. Special Industrial Uses
- g. Major Impact Utility Services
- h. Major Service Stations
- i. Minor Service Stations
- j. Recycled Materials Drop Off Centre
- k. Restaurants

Bylaw 17901 March 6, 2017

I. Urban Gardens

Bylaw 17901

March 6, 2017

m.

Urban Indoor Farms

Bylaw 17901 March 6, 2017

- n. Urban Outdoor Farms
- o. Major Digital Signs
- p. Minor Digital Off-premise Signs
- q. Minor Digital On-Premise Signs
- r. Minor Digital On-Premise Off-premises Signs
- s. Roof On-premises Signs
- t. Roof Off-premises Signs

4. Development Regulations

a. The maximum Floor Area Ratio shall be 2.0.

Bylaw 16733 July 6, 2015 Bylaw 17832 November 28, 2016

- b. The maximum building Height shall be 18 m except that the Development Officer may, notwithstanding Section 11.3, grant a variance to permit a greater Height for a building housing an Industrial Manufacturing Use up to a maximum of 22m where this is required to facilitate the industrial development of the Use involved.
- c. The Front setback shall be 3.0 m where the Front Lot Line of a Site abuts a public road other than an arterial, service, or collector road and 6.0 m in all other cases.

- d. Outdoor storage of any kind must be located at the rear of the building and shall not be permitted fronting onto arterials or freeways within the Edmonton Energy and Technology Park Manufacturing Zone.
- e. All loading, service, trash collection and accessory storage areas and trucking yards shall be located to the rear or sides of the principal building, and shall be screened from view from any public roadway other than a Lane.
- f. Any site that abuts a Residential Zone shall be screened by a 6 m berm, the berm shall be landscaped with a combination of trees and shrubs to provide additional screening and interest, this landscaping shall be to the satisfaction of the Development Officer.
- g. Where this Zone is applied along a major collector or higher standard public roadway, the minimum Site Frontage shall be 30.0 m, unless access is provided from a service road.
- h. Major Impact Utility Services does not include sanitary landfills Sites or nuclear power facilities.
- i. Commercial uses shall only be located:
 - i. On a Site abutting a highway, arterial, service or collector road; and
 - ii. On a Corner Site; or
 - iii. On a Site where a minimum of one side lot line abuts an existing commercial use.

970.10 (EETR) Edmonton Energy And Technology Park Industrial Reserve Zone

1. General Purpose

The purpose of this Zone is to allow for the continuation of existing residential properties that do not prejudice future use when the lands are required for Industrial Use as defined in the Edmonton Energy and Technology Park Area Structure Plan.

2. Permitted Uses

- a. Existing Single Detached Housing
- b. Minor Home Based Business
- c. Secondary Suites

Bylaw 17901 March 6, 2017

3. Discretionary Uses

- a. Minor Impact Utility Services
- b. Major Home Based Business
- c. Garden Suites
- d. Garage Suites

Bylaw 17901 March 6, 2017 e. Urban Gardens Bylaw 17901 March 6, 2017

f. Urban Indoor Farms

Bylaw 17403 October 19, 2015 Effective Date: February 1, 2016

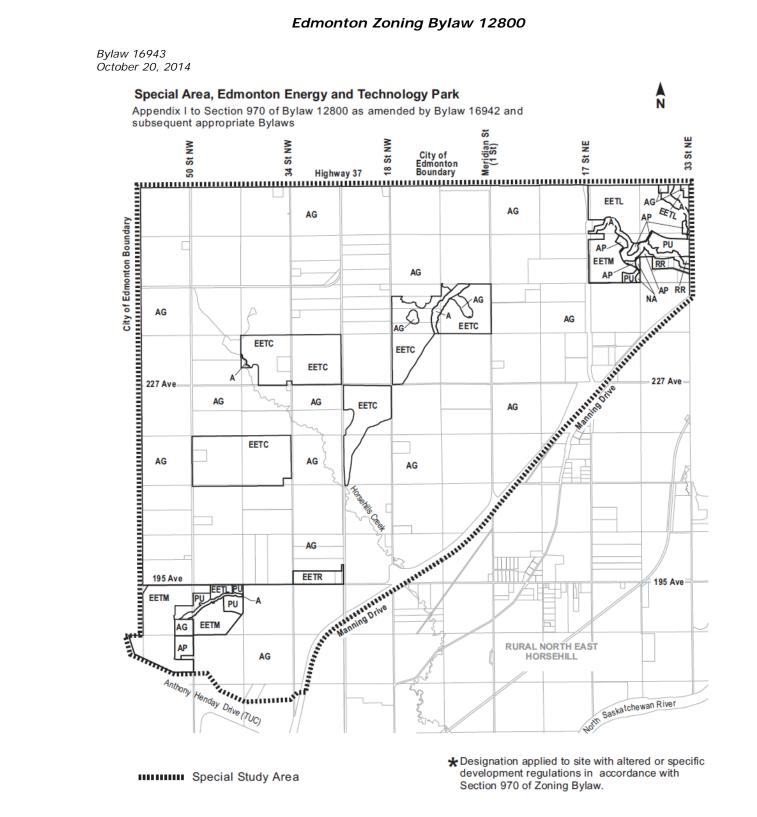
g. Urban Outdoor Farms

4. Development Regulation

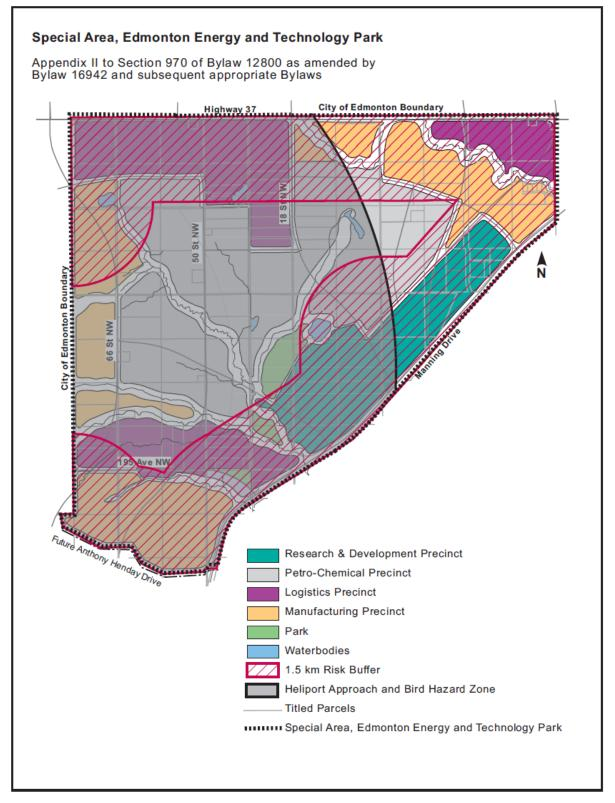
a. Residential Development shall comply with the regulations found in Section 240 of this Bylaw.

Bylaw 17403 October 19, 2015 Effective Date: February 1, 2016

- b. Urban Gardens shall comply with Section 98 of this Bylaw.
- c. Urban Outdoor Farms shall comply with Section 98 of this Bylaw.



Bylaw 16942 October 20, 2014



Bylaw 17387 September 21, 2015

980 Special Area Heritge Valley Low Density Zone

980.1 General Purpose

To provide for low density housing with the opportunity for Zero Lot Line, Reverse Housing, and Row Housing, in accordance with the design objectives in the Paisley Neighbourhood Area Structure Plan.

980.2 Area of Application

The portions of S.W. ¼ Section 24-51-25-W4M shown as "HVLD" on Appendix I.

980.3 Permitted Uses

- a. Duplex Housing
- b. Limited Group Homes
- c. Minor Home Based Business
- d. Row Housing
- e. Secondary Suites
- f. Semi-Detached Housing
- g. Single Detached Housing

Bylaw 17403 October 19, 2015 Effective Date: February 1, 2016

- h. Urban Gardens
- i. Fascia On-premises Signs
- j. Temporary On-premises Signs

980.4 Discretionary Uses

- a. Child Care Services
- b. Garage Suites
- c. Garden Suites
- d. Group Homes
- e. Lodging Houses
- f. Major Home Based Business
- g. Residential Sales Centre

Bylaw 17403 October 19, 2015 Effective Date: February 1, 2016

h. Urban Outdoor Farms

980.5 Development Regulations

Bylaw 17931 April 10, 2017

a. The minimum Site Area shall be in accordance with Table 1 as follows:

Table 1 – Minimum Site Area		
	Primary vehicular access	Primary vehicular
	is not from a lane	access is from a lane
Single Detached Housing or	255 m ²	255 m ²
Duplex Housing		
Single Detached Housing – one side Setback reduced to 0 m	247 m ²	247 m ²
Single Detached Housing –Site depth less than 30 m	308 m ²	N/A
Semi-detached Housing – per Dwelling	221 m ²	201 m ²
Semi-detached Housing - one side setback reduced to 0 m – per Dwelling	183 m²	165 m²
Row Housing - internal Dwelling	150 m ²	150 m ²
Row Housing - end Dwelling	186 m ²	186 m ²

- b.
 - The minimum Site Width shall be in accordance with Table 2 as follows:

Table 2 - Minimum Site Width		
	Primary vehicular access is not from a lane	Primary vehicular access is from a lane
Single Detached Housing or Duplex Housing	8.5 m	8.5 m
Single Detached Housing - one side Setback reduced to 0 m	7.6 m	7.6 m
Single Detached Housing – Site depth less than 30 m	11 m	N/A
Semi-detached Housing – per Dwelling	7.3 m	6.7 m
Semi-detached Housing - one side setback reduced to 0 m – per Dwelling	6.1 m	5.5 m
Row Housing - internal Dwelling	5.0 m	5.0 m
Row Housing - end Dwelling	6.2 m	6.2 m

- c. For Single Detached Housing, the Site Width on an irregular shaped Lot shall be measured 9.0 m into the Site from the Front Lot Line, except that:
 - i. The Site Width on an irregular shaped Lot shall be measured 3.5 m into the Site from the Front Lot Line, where the Side Lot Line is less than 30.0 m.
- d. Notwithstanding Section 6.1(38), the Front Lot Line may be the property line separating a Lot from an abutting pipeline corridor, stormwater management facility or public park. In the case of a Corner Lot, the Front Lot Line shall be the shorter of the property lines abutting a pipeline corridor, public park, or public roadway other than a Lane. In the case of a Corner Lot formed by a curved corner, the Front Lot Line shall be the shorter of the two segments of the property line lying between the point determined to be the actual corner and the two points at the extremities of that property line.
- e. The minimum Site depth shall be 30.0 m, except that:
 - i. the minimum Site depth shall be 33 m where the principal building is not fronting on to a public roadway.
 - ii. the minimum Site depth may be reduced to 28 m for Single Detached Housing, where the Site Width is 11 m or greater and primary vehicular access is not from a Lane.
- f. The total number of Row Housing Dwellings shall not exceed 25% of the total estimated number of Dwellings within each contiguous area of this Zone, and shall be limited to five Dwellings per structure.

Bylaw 16733 July 6, 2015

- g. The maximum building Height shall be 12.0m in accordance with Section 52.
- h. The maximum total Site Coverage shall be in accordance with Table 3 as follows:

Bylaw 16733 July 6, 2015

Table 3 - Maximum Site Coverage – Individual Lots				
	Total Max Site Coverage	Principal building	Accessory building	Principal building with Attached Garage
Single Detached Housing or Duplex Housing with front drive access	50%	N/A	N/A	50%
Single Detached Housing with Lane access	47%	35%	17%	47%
Single Detached Housing - one Side Setback reduced to 0 m	53%	38%	17%	53%

Single Detached Housing – Site depth less than 30 m	53%	N/A	N/A	53%
Semi-detached Housing – per Dwelling	50%	35%	17%	50%
Semi-detached Housing - one Side Setback reduced to 0 m – per Dwelling	53%	38%	17%	53%
Row Housing - end Dwelling	45%	30%	15%	45%
Row Housing - internal Dwelling	55%	35%	20%	55%

i. Front Setbacks shall be as follows:

i. The minimum Front Setback shall be 5.5 m where primary vehicular access is not from a Lane.

Bylaw 17973 April 24, 2017

- The minimum Front Setback shall be 4.5 m where primary vehicular access is from a Lane, except that the Setback may be reduced to 3.0 m where: separate Walkways and landscaped boulevards are provided; or the principal building is not fronting on to a public roadway.
- j. The Rear Setback shall be in accordance with Table 4 as follows:

Table 4 - Minimum	n Setback from the Rear Lot Line	
Single Detached Housing - Lane access Dwellings	4 m	
Single Detached Housing or Duplex Housing		
Single Detached Housing - one Side Setback reduced to 0 m	7.5 m, except in the case of a Corner Site it	
Semi-detached Housing	shall be 4.5 m.	
Semi-detached Housing - one Side Setback reduced to 0 m		
Single Detached Housing – Site depth less than 30 m	6 m	
Row Housing - internal Dwelling	7.5 m, except that the Setback may be reduced to 5.5 m where an attached rear garage is provided	
Row Housing - end Dwelling		

Bylaw 17931 April 10, 2017

April 10, 2017 I.

- Notwithstanding Table 4, where the Front Lot Line separates a lot from an abutting pipeline corridor, stormwater management facility or public park, the minimum Rear Setback shall be 5.5 m.
- m. Side Setbacks shall be provided as follows:
 - i. The minimum interior Side Setback shall be 1.2 m, except where the Side Setback of an adjacent Lot has been reduced to 0 m, the minimum interior Side Setback shall be increased to 1.5 m to allow for a shared maintenance easement, in accordance with section 980.5(m).
 - ii. On a Corner Site where the building fronts onto a public roadway, the minimum Side Setback abutting the flanking public roadway other than a Lane shall be 2.4 m. In addition, where a Garage is attached to the principal building and the vehicle doors of the Garage face the flanking public roadway, the distance between any portion of the Garage doors and the public roadway shall not be less than 4.5 m.

- The minimum Side Setback for a side of the principal building, may be reduced to 0 m provided that the owner complies with section 980.5(m).
- n. The minimum Side Setback for one side of the principal building of Single Detached Housing or a side of the principal building that is not a Party Wall of Semi-detached Housing, may be reduced to 0 m where:

- i. The owner of the Site proposed for development and the owner of the adjacent Site shall register, on both titles, a 1.5 m private maintenance easement that provides:
 - A. a 0.30 m eave encroachment easement with the requirement that the eaves shall not be closer than 0.90 m to the eaves of the building on an adjacent parcel;
 - B. a 0.60 m footing encroachment easement;
 - C. a drainage swale, constructed as per the City of Edmonton Design and Construction Standards; and
 - D. permission to access the easement area for maintenance of both properties.

Bylaw 17931 April 10, 2017

- ii. all roof leaders from the Dwelling are connected to the individual storm sewer service for each lot;
- iii. No roof leader discharge shall be directed to the maintenance easement; and
- iv. Where a Lot abuts a pipeline right-of-way, the principal building shall be Setback a minimum of 7.5 m from the pipeline right-of-way.

- In addition to the requirements of Section 980.5(m), where a Side Setback for one side of a principle building that is not a Party Wall of Semi-detached Housing is reduced to 0 m:
 - i. the owner of the Site proposed for Zero Lot Line Development shall register on all titles within the Zero Lot Line Development Site as well as all titles on the adjacent Site a restrictive covenant and easement that:
 - A. requires a drainage swale constructed to City of Edmonton Design and Construction Standards; and
 - B. provides for the protection of drainage of the Site, including the right for water to flow across Lots and the requirement not to inhibit the flow of water across Lots
 - ii. the owner of the Site proposed for the Zero Lot Line Development shall register a utility easement(s) on, where necessary, all lots within the Zero Lot Line development and the Abutting Lots to ensure adequate access for utility maintenance.
- p. For the development of Row Housing the following regulations shall apply:
 - The maximum Density for Multi-unit Project Developments shall be 42 Dwellings/ha; except this shall be increased by 1 Dwelling/ha for every 6 required resident parking spaces and associated maneuvering aisles which are provided underground, up to a maximum density of 54 Dwellings/ha. For the purpose of this clause, underground parking

shall be covered so as to provide useful Site area that would not otherwise be available. Any projection above the Grade of the surface covering such parking shall be less than 1.0 m; shall not be located in a required Front Setback and shall be integrated with the design of buildings and landscaping so as to be unobtrusive.

- ii. Dwellings shall meet the following criteria:
 - A. a minimum of two bedrooms;
 - B. individual and private access to Grade; and
 - C. direct access to a Private Outdoor Amenity Area.
- iii. Maintenance and/or drainage and utility easement(s) may be required between abutting buildings and/or through a private Yard of one or more Dwellings to ensure adequate access for property, drainage and utility maintenance.
- iv. Notwithstanding the other regulations under this Section, in the case of Multi-unit Project Developments:
 - A. the minimum Site Area and Site depth for individual Dwellings that are Bare Land Condominium Units may be reduced, provided that the density of the development does not exceed the density as prescribed in subsection 980.5(o)(i) of this Zone; and
 - B. a building with rear detached Garages may exceed the maximum Site Width and total number of Garages allowed as specified under subsection 980.5(p)(iv) of this Zone.
- q. On Site Parking requirements shall be developed in accordance with the following:
 - i. Where primary access is not from a Lane:
 - A. Dwellings shall include a front attached Garage; and
 - B. 2 parking spaces per Dwelling shall be provided, may be in tandem and may include 1 Garage space.

- ii. where primary vehicular access is from a Lane:
 - A. one Garage, or a Parking Area shall be clearly demarcated on the Site Plan accompanying a Development Permit application for the principal building;
 - B. notwithstanding Section 50, where the principal buildings faces a public roadway, other than a lane, and the vehicle doors of the detached garage face a Lane abutting the Site;

- no portion of the detached Garage shall be located less than
 1.2 m from the Lot Line Abutting the Lane;
- no portion of the detached Garage shall be located less than 0.60 m from the rear Lot Line where the Garage faces a flanking lane;
- no portion of the detached Garage shall be located less than 0.90 m from the Side Lot Line where the Garage faces a rear Lane, except that the Side Setback for the accessory building may be reduced to zero where the Side Setback for the principle building has been reduced to zero.
- C. notwithstanding Section 50, where the principle building does not face a public roadway, and the vehicle door of a detached Garage face a Lane abutting the Site:
 - no portion of the detached Garage shall be located less than 5.5 m from the Lot Line Abutting that Lane;
 - 2. the minimum distance between the garage and the Rear Lot Line of Side Lot Line running perpendicular to the abutting lane shall be 0.9 m, except that the Side Setback for the accessory building may be reduced to zero where the Side setback for the principal building has been reduced to zero.
- D. for principal buildings fronting a public roadway, the minimum distance from the Rear Lot Line or a private roadway to a Garage or Parking Area shall be 1.2 m.
- E. for principal buildings facing a Lane or private roadway, the minimum distance from the Lane or private roadway to the vehicle doors of a Garage or Parking Area shall be 5.5 m.

Bylaw 17973 April 24, 2017

- F. Hard surfaced Walkway is required between the Garage or Parking Area and an entry to the Dwelling.
- G. where no Garage is proposed, a Hardsurfaced parking pad to support a future garage, a minimum of 4.88m wide and 6.10m deep for two vehicles shall be constructed a minimum distance of 1.2 m from the Rear Lot Line. For Semi-detached, Duplex Dwellings or Row Housing, where no Garage is proposed, a Hardsurfaced parking pad located at a minimum distance of 1.2 m from the Rear Lot Line and a minimum of 4.88m wide and a minimum of 5.46 m deep shall be constructed at the rear of each Lot.
- H. Hardsurfaced parking pads shall include an underground electrical power connection with outlet on a post 1.0 m in Height, located within 1.0 m of the parking pad.

Bylaw 17931 April 10, 2017		
	iii.	an accessory building or structure shall be located not less tha 0.9 m from a principal building.
Bylaw 17931 April 10, 2017		
	iv.	the distance between an accessory building and the lot line running parallel to any flanking public roadway, other than a lane shall not be less than the Side Setback requirements for the principle building.
Bylaw 17931 April 10, 2017		
	V.	notwithstanding subsection 980(p)(ii), where the principal building is a Semi-detached house or Row House, and the vehicle doors of a detached Garage face the Rear Lot Line, the detached Garage shall be located not less than 0.6 m from the Side Lot Line, except where it is a mutual Garage erected on the common property line to the satisfaction of the Development Officer.
Bylaw 17931 April 10, 2017		
	vi.	an accessory Building or Structure for Semi-detached and Row Housing shall be located not less than 0.60 m from the Side Lot Line, except where it is a mutual Garage erected on the common property line to the satisfaction of the Development Officer.
Bylaw 17931 April 10, 2017		
	vii.	for Row Housing where detached rear parking Garages are proposed, the maximum width of the building containing the Garage(s) shall not exceed 30 m, provided that the building does not contain more than five separate Garages.
Bylaw 17831 April 10, 2017		
Bylaw 17931	viii.	Hardsurfaced parking pads may be attached between two Lots.
April 10, 2017	ix.	For Single Detached Housing and Semi-detached Housing where on Side Setback is reduced to 0 m, the Side Yard Setback from a Garage may also be reduced to 0 m where:
		 A. only one side of a Lot is reduced to 0 m, and the other side Setback is a minimum of 1.5 m;
		B. the owner of the Side proposed for development and the owner of the adjacent Site shall register, on both titles, a 1.5 m private maintenance easement that provides:
		 a 0.30 m eave encroachment easement with the requirement that the eaves must not be closer than 0.90 m to the eaves of the building on the adjacent parcel;
		 a 0.60 m footing encroachment easement, if footing is required;
		3. a drainage swale, constructed as per the City of Edmonton

Design and Construction Standards; and

- 4. permission to access the easement area for maintenance of both properties.
- C. all roof leaders from Accessory buildings are connected to the individual storm sewer service for each Lot or directed to drain directly to an adjacent Lane; and
- D. no roof leader discharge shall be directed to the maintenance easement.
- x. For Single Detached Housing or Semi-detached Housing where one Side Setback has been reduced to 0 m and where primary vehicular access is from a Lane:
 - A. access from a Dwelling to a local roadway shall be provided at a distance no greater than 125 m from any point in a Lane.
- r. Dwellings on corner Sites shall have flanking side treatments similar to, or reflective of, the front elevation.
- s. General Site Landscaping shall be developed in accordance with subsection 55.4 of this Bylaw, except:
 - i. one deciduous tree or one coniferous tree and four shrubs shall be required for each Single Detached, Semi-detached and Duplex Dwelling;
 - ii. one deciduous tree or one coniferous tree and two shrubs shall be required for each Row Housing Dwelling; and
 - iii. all applications for a Development Permit shall include a Site Plan that identifies the location, species and size of Landscaping required.
- t. Private Outdoor Amenity Area shall be in accordance with Table 5.

Bylaw 16733 July 6, 2015

u. The Private Outdoor Amenity Area shall be permanently retained as open space, unencumbered by an Accessory building or future additions and shall be in accordance with Table 5 as follows:

Table 5 - Minimum Private Outdoor Amenity Area				
Single Detached Housing - Front Drive	No requirements for Single Detached Housing with Front Drive Garages			
Single Detached Housing - Lane Access	A minimum area of 45 m ² per Dwelling shall be designated on the Site Plan for the active			
Semi-detached or Duplex Housing	or passive recreation use of the occupants.			
Single Detached Housing - one Side Setback reduced to 0 m	This area shall be located immediately adjacent to, and with direct access to, the Dwelling it is intended to serve. Neither the			
Semi-detached Housing - one Side Setback reduced	width nor length of such an area shall be less than 4.0 m.			
to 0 m	This minimum area may be located within a required Setback, other than a Front Setback.			
	This area shall be permanently retained as open space, unencumbered by an Accessory building or future additions.			
Row Housing	Bylaw 17727, August 22, 2016			
	A minimum area of 30 m ² per Dwelling shall be designated on the Site Plan for the active or passive recreation use of the occupants.			
	A maximum of 50% of the required Private Outdoor Amenity Area may be located in the Front Setback, including a front veranda, provided that it is Setback a minimum of 1.0 m from the Front Lot Line. In this case, this area shall be defined by use of a decorative Fence or landscape elements such as planters, hedges or hard and soft surface treatments.			
	A maximum of 50% of the required Private Outdoor Amenity Area may be provided above Grade, provided that it shall be at least 10 m ² in area, with neither the width or depth less than 2.0 m.			

- v. All roof drainage shall be directed away from buildings and to a public roadway, including a Lane, or to a drainage work. Applications for a Development Permit shall include a detailed drainage plan showing the proposed drainage of the Site.
- w. Signs shall comply with the regulations found in Schedule 59A.
- x. Nowithstanding Section 48, Separation Space shall be as per the Setbacks of this zone.

Bylaw 17403 October 19, 2015 Effective Date: February 1, 2016

y. Urban Gardens shall comply with Section 98 of this Bylaw.

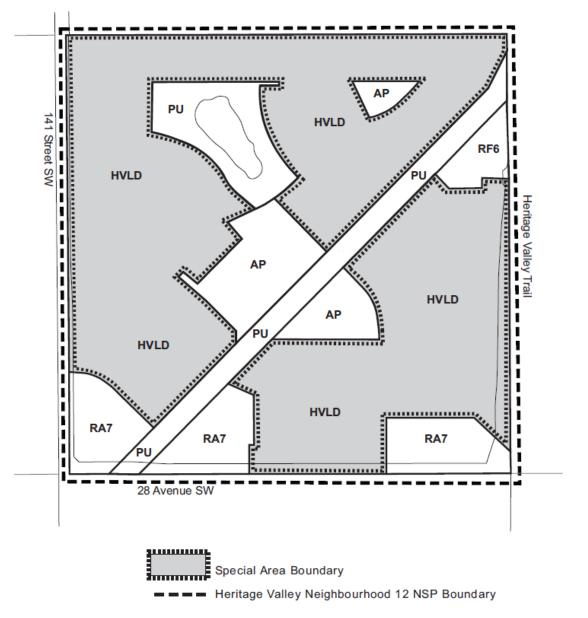
Bylaw 17931 April 10, 2017

z. Except where modified throughout the regulations of this zone, accessory buildings hall comply with Section 50.

980.6 Additional Development Regulations for Discretionary Uses

- a. Garage Suites and Garden Suites shall comply with Section 87 of this Bylaw.
- b. Child Care Services shall comply with Section 80 of this Bylaw.
- c. Group Homes shall comply with Section 79 of this Bylaw.
- d. Major Home Based Business shall comply with Section 75 of this Bylaw.
- e. Residential Sales Centre shall comply with Section 82 of this Bylaw.
- f. Urban Outdoor Farms shall comply with Section 98 of this Bylaw.





Bylaw 17387 September 21, 2015

Bylaw 16096 May 14, 2012

990 SPECIAL AREA HERITAGE VALLEY TOWN CENTRE

990.1 General Purpose

The purpose of this zone is to designate a portion of Heritage Valley Town Centre, as shown on Appendix I of this Section, as a Special Area and to adopt appropriate land use regulations to achieve the development objectives of the Heritage Valley Town Centre Neighbourhood Area Structure Plan.

990.2 Application

The designation, location, and boundaries of each Land Use Zone created through Section 990 shall apply as indicated on Appendix I to this Section.

990.3 Zones Created by Special Area Provisions

Zones, as contained in Sections 990, have been created in conformance with Section 900 of the Edmonton Zoning Bylaw.

990.4 (TC-C) HERITAGE VALLEY TOWN CENTRE COMMERCIAL ZONE

1. General Purpose

Bylaw 17831 November 28, 2016

The purpose of the TC-C Zone is to create a high quality, pedestrian-friendly commercial development in accordance with the Objectives and Policies of the Heritage Valley Town Centre Neighbourhood Area Structure Plan. This Zone will allow for a mix of large, medium and/or small format retail, office, entertainment, cultural and institutional Uses recognizing the proximity and prominence of the transit node (LRT station and bus facilities) within the Heritage Valley Town Centre.

2. Permitted Uses

- a. Automotive and Equipment Repair Shops
- b. Bars and Neighbourhood Pubs
- c. Business Support Services
- d. Child Care Services
- e. Commercial Schools
- f. Convenience Retail Stores
- g. Drive-in Food Services
- h. Gas Bars
- i. General Retail Stores
- j. Government Services
- k. Health Services
- I. Hotels
- m. Indoor Participant Recreation Services
- n. Major and Minor Alcohol Sales
- o. Major and Minor Amusement Establishments

Bylaw 16224 September 10, 2012

- p. Media Studios
- q. Minor Service Stations
- r. Nightclubs
- s. Personal Service Shops
- t. Professional, Financial and Office Support Services
- u. Public Libraries and Cultural Exhibits
- v. Rapid Drive-through Vehicle Services

- w. Religious Assembly
- x. Restaurants
- y. Specialty Food Services
- z. Spectator Entertainment Establishments

Bylaw 17403 October 19, 2015 Effective Date: February 1, 2016

- aa. Urban Indoor Farms
- bb. Veterinary Services
- cc. Warehouse Sales
- dd. Fascia On-premises Signs
- ee. Freestanding On-premises Signs
- ff. Projecting On-premises Signs
- gg. Temporary On-premises Signs

3. Development Regulations

3.1 Development Regulations

a. At the Development Permit stage, a generalized, non-binding concept plan shall be submitted for all new building development or substantial redevelopment for the purpose of illustrating how the proposed development will integrate with existing and future surrounding and on-Site development. The concept plan shall show the location of existing and future buildings, parking areas, vehicular and pedestrian routes and Amenity area(s).

Bylaw 16120 June 18, 2012 Bylaw 17831 November 28, 2016

- b. The following Uses are not permitted within Area "A" as illustrated on Appendix II, which portrays an area approximately 400 m of the LRT Station:
 - i. Automotive and Equipment Repair Shops
 - ii. Drive-in Food Services
 - iii. Gas Bars
 - iv. Hotels
 - v. Minor Service Stations
 - vi. Rapid Drive-through Vehicle Services
 - vii. Warehouse Sales

Bylaw 16120 June 18, 2012 Bylaw 17831 November 28, 2016

- c. No single Use with a gross floor area of 3,500 m2 or greater shall be permitted to be wholly located within Area "A" as illustrated on Appendix II.
- d. The maximum Floor Area Ratio shall be 1.0.

Bylaw 16733 July 6, 2015

e. The maximum building Height shall be 15.0 m.

Bylaw 17727 August 22, 2016 Bylaw 17831 November 28, 2016

- f. A detailed Landscaping plan shall be submitted prior to the approval of any Development Permit. This plan shall include pedestrian connection and fencing details, exterior lighting and street furniture elements, pedestrian seating areas, and varied sizes and species of new plantings in accordance with Section 55 of the Zoning Bylaw.
- g. A landscaped Yard of minimum 4.5 m shall be provided along James Mowatt Trail, 26 Avenue SW, 119 Street SW, and 30 Avenue SW.
- h. No parking, loading, storage, trash collection, outdoor service or display area shall be permitted within a required Yard. Loading, storage and trash collection areas shall be located to the rear or sides of the principal building and shall be screened from view from any adjacent Sites, public or internal roadways, and Light Rail Transit lines, in accordance with the provisions of subsection 55.4 of the Zoning Bylaw. Loading areas shall not encroach onto public right-of-ways. If the rear or sides of a Site are used for parking, an outdoor service or display area, or both, and abut a Residential Zone or a Lane serving a Residential Zone, such areas shall be screened in accordance with the provisions of subsection 55.4 of the Zoning Bylaw.
- i. All mechanical equipment, including roof mechanical units, shall be concealed from street level view by screening in a manner compatible with the architectural character of the building or by incorporating it within the building.
- j. A minimum Amenity area of 1.0 m2 shall be provided for every 10 surface parking spaces in the form of landscaped parking islands.
- k. An additional Amenity area of 1.0 m2 shall be provided for every 100m2 of commercial floor space.
- I. Barrier-free Design principles shall be used to guide the design of all buildings and public facilities, ensuring a high degree of accessibility to persons with disabilities.
- m. CPTED principles shall be used to guide the design of all public and private spaces and facilities, focusing on natural surveillance and access control.

Bylaw 17403 October 19, 2015 Effective Date: February 1, 2016

n. Urban Indoor Farms shall comply with Section 98 of this Bylaw.

3.2 Design Regulations

Site Planning and Design

- a. Buildings shall generally be designed to:
 - i. frame the corners of prominent intersections bordering the Site;

ii. frame major vehicular and pedestrian access points into the Site; and

Bylaw 17973 April 24, 2017

- iii. permit views into the Site along the axis of roadways and Walkways intersecting the abutting perimeter public roadways.
- b. Private internal roadways shall be provided through the Site. These roadways shall provide vehicular and pedestrian connections between James Mowatt Trail and 119 Street, and between 26 Avenue and 30 Avenue. The alignment of the roadways shall be confirmed at the Development Permit stage.

Bylaw 16120

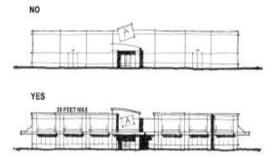
- June 18, 2012
 - c. A Common Amenity area, intended to create a "sense of place" and an inviting image of the development, shall be provided within the area shown in Appendix II. This Amenity area may include design features including but not limited to: public art (this may include a water feature); public seating areas and street furniture; and ornamental planting beds.
 - d. Buildings adjacent to the Common Amenity area shall be oriented and designed to frame and enhance the Amenity area and provide opportunity for passive surveillance.

Bylaw 17973 April 24, 2017

- April 24, 2017
 - e. No part of the Site shall be developed as a fully enclosed shopping mall. The primary means of pedestrian circulation shall be outdoor Walkways and/or sidewalks.

Building Design and Architectural Standards

- a. Buildings shall be of high quality and be designed in an aesthetically pleasing manner. Chain architecture should generally be limited to corporate logos and signage, and identifiable building features.
- b. The massing of building walls greater than 20 m in length shall be reduced through architectural elements such as columns, ribs, pilasters or piers, changes in plane (e.g., recesses and projections), changes in building finishes, materials and textures, or features that create an identifiable pattern and sense of human scale.



Architecturally enhanced massing

Bylaw 17831 November 28, 2016

c. Building façades (all sides) shall include design elements, finishing materials and variations that will reduce any perceived mass and linearity of buildings and add architectural interest. At the Development Permit stage, coloured elevation plans and a detailed materials list is to be submitted consistent with the purpose of this Zone and the Heritage Valley Town Centre NASP.

Bylaw 17973 April 24, 2017

- d. Buildings located along Amenity areas and major pedestrian Walkways shall emphasize architectural elements and façade enhancements, particularly to the first and second levels of a project to create a pedestrian-friendly environment. Design elements may include the placement of windows to allow for viewing into the building by pedestrians; entrance features; street furniture; canopies, features that lend visual interest and a human scale.
- e. Building(s) located at the corner of 30 Avenue and 119 Street shall be enhanced architecturally in consideration of this prominent location close to MU LRT 2 and LRT corridor. These buildings should be placed such that they allow for a strong pedestrian connection from the intersection into the Site.
- f. Buildings shall incorporate decorative exterior lighting to enhance building architecture, landscaping elements and the Amenity area.
- g. Building entries shall be readily identifiable and use recesses, projections, columns and distinctive materials and colours to distinguish them from other parts of the façade.

Pedestrian Circulation

a. A strong landscaped pedestrian connection through the Site, linking James Mowatt Trail and 119 Street, shall be provided to facilitate pedestrian movement towards the LRT station, transit stops, and the Main Street Retail area.

Bylaw 17973 April 24, 2017

- b. Enhanced parking islands with Walkways shall be provided to facilitate safe pedestrian movement from the parking areas to the buildings. Remedial treatments such as raised pedestrian crossings, decorative landscaping, special paving, light or bollards shall be provided at significant points of pedestrian and vehicular crossings.
- c. Attractive landscaped sidewalks in front of buildings and main entrances shall be developed to a minimum 2 m width, to reduce pedestrian conflict and facilitate pedestrian movement and activities.

Roadways and Parking

- a. A minimum 1.5 m wide sidewalk with boulevard landscaping shall be provided on at least one side of the Private internal roadway to help connect parking lots, building entrances, external public sidewalks, amenity areas and transit stops. It is recognized that the sidewalk will be interrupted at multiple points to accommodate drive aisles.
- b. On-street parking shall be permitted along Private internal roadways.
- c. Private internal roadways shall provide high-quality urban street furniture at appropriate intervals. This street furniture may include, but is not limited

to: benches, lighting, pedestrian-level lighting, banners, waste receptacles, bicycle racks, bollards, and way-finding signage.

Bylaw 17973 April 24, 2017

d. Large parking areas shall be "broken up" by means of landscaped islands, on-Site private roads, amenity spaces, and/or pedestrian Walkways.

Bylaw 16120 June 18, 2012

- e. A maximum of 40 percent of the frontages abutting the landscaped Yard along the public roadways may be developed with surface parking, except that a maximum of 25 percent of the frontages abutting the landscaped Yard within Area A and along 119 Street SW may be developed with surface parking.
- f. Notwithstanding Section 54 of the Zoning Bylaw, a parking reduction shall be permitted in the provision of off-street parking spaces, with the submission and approval of a Parking Impact Assessment
- g. Notwithstanding Section 54 of this Bylaw, bicycle parking spaces shall be provided at the rate of 5% of the number of vehicular parking spaces required, 5 Bicycle Parking spaces being the minimum.

Bylaw 16120

- June 18, 2012
 - h. Private internal roadways, as shown on Appendix II, will function as access and service corridors within the Town Centre Commercial Zone. Private internal roadways are intended to replace common functions of local roadways. Multiple access points will be provided along their lengths to accommodate access to parking drive aisles as well as to provide a variety of options for service delivery, such as garbage collection, delivery vehicles, loading zones, etc.
 - i. A Public Access Easement shall be registered on the Site to ensure public access.

Open Space and Landscaping

Bylaw 17831

November 28, 2016

- a. A high quality landscape plan prepared by a registered landscape architect shall be submitted prior to the approval of any Development Permit. This plan shall illustrate landscaping internal to the Site, amenity areas and pedestrian linkages. Outdoor amenity spaces shall be landscaped for the purpose of achieving pedestrian connectivity, opportunities for play and social interaction. In addition to landscaping, this shall be achieved through the use of park benches, pedestrian level lighting, waste receptacles and other means integrated with the landscaping and placed along public walking routes through the Site.
- b. Site entrances and landscaped edges along James Mowatt Trail and 28 Avenue shall receive special design attention to ensure that the development presents an attractive and inviting face to surrounding areas, while allowing views of buildings/building signs within the Site.

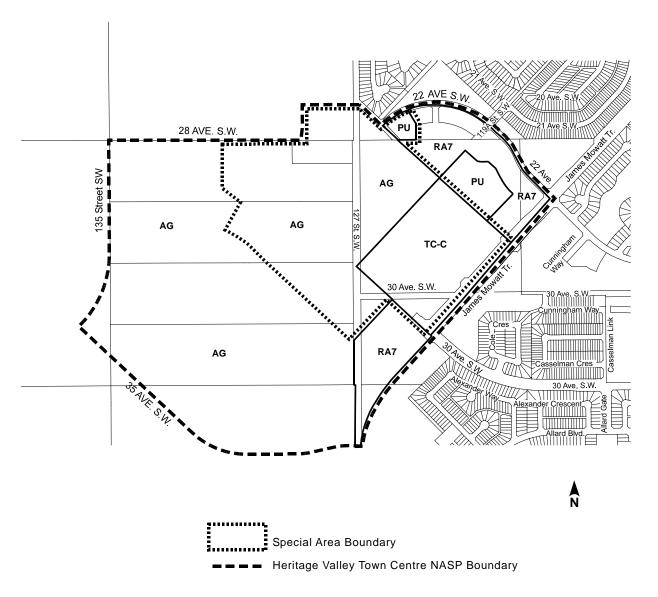
Bylaw 17727 August 22, 2016

- c. Coordinated and complementary streetscape enhancements shall be developed through the Site, including street trees, Fencing, pedestrian-scale lighting, street furniture and other elements.
- d. Landscaping shall be used to highlight major circulation patterns, pedestrian linkages, and the overall development.
- e. The required Amenity areas may be developed as courtyard, interior landscaped open space, arcade, plaza, parkette, square, or outdoor seating area. The amenity areas may be developed with landscaping, planting beds, public art, street furniture, water features, or other enhancing features. Amenity areas shall be located in more accessible areas of the Site.

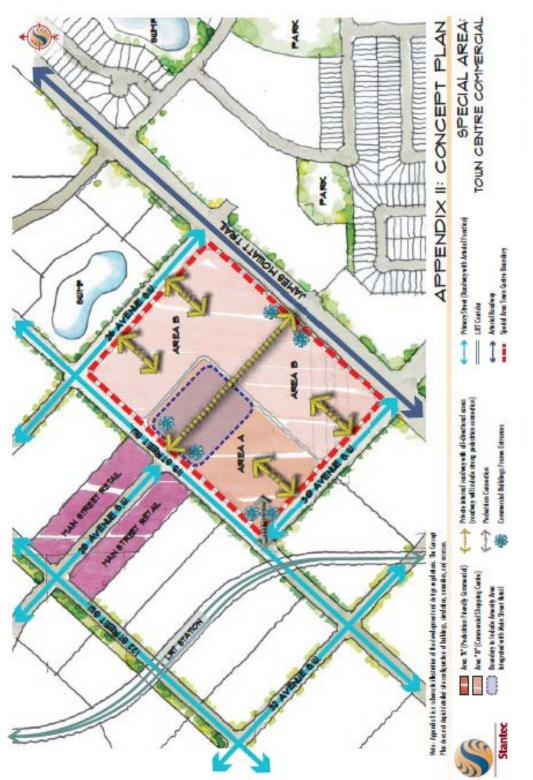
3.3 Signage

- a. Signs shall comply with the regulations found in Schedule 59E.
- b. Signs shall be designed in an aesthetically pleasing manner and in harmony with the architecture theme of the respective building.
- c. Directional signage is encouraged to provide information at critical locations relating to primary tenants, parking lots, loading zones and pick up areas, entrances, exits and amenity areas.

Special Area, Heritage Valley Town Centre Appendix I to Section 990 of Bylaw 12800



Bylaw 16096 May 14, 2012 Bylaw 16120 June 18, 2012



Bylaw 16324 January 21, 2013

995 SPECIAL AREA GRAYDON HILL LOW DENSITY RESIDENTIAL ZONE

995.1.General Purpose

Bylaw 17831 November 28, 2016

> To provide for low density housing with the opportunity for zero lot line development and Row Housing, in accordance with the design objectives in the Graydon Hill Neighbourhood Area Structure Plan.

995.2. Area of Application

The portions of N.W. ¹/₄ Section 24-51-25-W4M, as shown on Appendix I.

995.3.Permitted Uses

- a. Single Detached Housing
- b. Duplex Housing
- c. Semi-Detached Housing
- d. Row Housing
- e. Limited Group Homes
- f. Minor Home Based Business
- g. Secondary Suites

Bylaw 17403 October 19, 2015 Effective Date: February 1, 2016

- h. Urban Gardens
- i. Fascia On-premises Signs
- j. Temporary On-premises Signs

995.4. Discretionary Uses

- a. Child Care Services
- b. Garage Suites
- c. Garden Suites
- d. Group Homes
- e. Major Home Based Business
- f. Residential Sales Centre

Bylaw 17901

March 6, 2017

g. Urban Outdoor Farms

995.5.Development Regulations

a. Single Detached Housing with front drive access shall herein be referred to as "Single Detached - front drive Dwelling".

b. Single Detached Housing with Lane access shall herein be referred to as "Single Detached - Lane access Dwelling".

Bylaw 17866

January 23, 2107

- c. Single Detached Housing with reduced Setback from a Side Lot Line shall herein be referred to as "zero lot line Dwelling.
- d. The minimum site area shall be:

Bylaw 17866 January 23, 2017

i. 247 m2 per Single Detached - front drive Dwelling

- ii. 247 m2 per Single Detached Lane access Dwelling
- iii. 247 m2 per zero lot line Dwelling
- iv. 221 m2 per Semi-detached or Duplex Dwelling
- v. 150 m2 per Row Housing internal Dwelling
- vi. 186 m2 per Row Housing end Dwelling
- e. The minimum Site Width shall be:

Bylaw 17866 January 23, 2017

- i. 7.6 m per Single Detached front drive Dwelling
- ii. 7.6 m per Single Detached Lane access Dwelling
- iii. 7.6 m per zero lot line Dwelling
- iv. 6.7 m per Semi-detached or Duplex Dwelling
- v. 5.0 m per Row Housing internal Dwelling
- vi. 6.2 m per Row Housing end Dwelling

Bylaw 17866

January 23, 2017

- f. The minimum Site Depth shall be 30 m.
- g. The total number of Row Housing Dwellings shall not exceed 10% of the total estimated number of Dwellings in the Graydon Hill Special Area Zone, and shall be limited to five Dwellings per structure.

Bylaw 17062 July 6, 2015 Bylaw 16733 July 6, 2015

- h. The maximum building Height shall not exceed 12.0m in accordance with Section 52.
 - The maximum total Site Coverage for:

Bylaw 16733 July 6, 2015

i.

- i. Single Detached front drive Dwellings shall not exceed 50%, inclusive of the attached Garage and any other Accessory buildings.
- ii. Single Detached Lane access Dwellings, Semi-detached shall not exceed 47% with a maximum of 35% for a principal building, and a maximum Site Coverage of 17% for Accessory buildings. Where a

Garage is attached to or designed as an integral part of a Dwelling, the maximum Site Coverage for the principal building shall be 47%.

Bylaw 17866 January 23, 2017

iii.

Zero lot line Dwellings shall not exceed 53% with a maximum of 38% for a principal building, and a maximum Site Coverage of 17% for Accessory building. Where a Garage is attached to or designed as an integral part of a Dwelling, the maximum Site Coverage for the principal building shall be 53%.

Bylaw 17866 January 23, 2017 iV.

Semi-detached or Duplex Dwellings shall not exceed 45%, with a maximum of 32% for a principal building and a maximum of 17% for Accessory buildings. Where a Garage is attached to or designed as an integral part of a Dwelling, the maximum Site Coverage for the principal building shall be 45%.

- v. Row Housing Dwellings:
 - A. For Multi-unit Site Project Developments the maximum Site Coverage shall be 43% with a maximum of 28% for a principal building and a maximum of 15% for Accessory buildings. Where parking is provided underground or Garages are attached to or designed as an integral part of Dwellings, the maximum for principal buildings shall be 43%.
 - B. For individual lots the maximum Site Coverage shall be in accordance with Table 1:

Table 1 Maximum S	Site Coverage -	Individual	Lots
	Principle building	Accessory building	Principal building with attached Garage or where parking is provided underground
(a) Row Housing - internal Dwelling	35%	20%	55%
(b) Row Housing - end Dwelling	30%	15%	45%
(c) Row Housing - corner Dwelling	30%	15%	45%

Bylaw 17866 January 23, 2017

j. The minimum Setback from the Front Lot Line shall be:

i. 5.5 m for Single Detached - front drive Dwellings; Semi-detached or Duplex Dwellings with front access to required off-street parking space.

Bylaw 17973 April 24, 2017

ii. 4.5 m for Single Detached - Lane access Dwellings, zero lot line Dwellings, or Semi- detached or Duplex Dwellings with rear or flanking access to required off-street parking space or garage, except that the Setback may be reduced to a minimum of 3.0 m when a landscaped boulevard strip between the curb and the Walkway of the road cross section at the front of the lot is provided as per the City of Edmonton Design and Construction Standards.

- iii. 5.5 m for Row Housing:
 - A. where access to required off-street parking is provided to the rear or flanking part of the Lot except that it shall be a minimum of 3.0 m where a treed landscaped boulevard is provided; or
 - B. where a front attached Garage forms an integral part of the Dwelling, except in the case of a private roadway, the minimum shall be 6.0m.
- k. The minimum Setback from the Rear Lot Line shall be:
 - i. 7.5 m, except in the case of a Corner Site it shall be 4.5 m, for Single Detached front drive Dwellings, zero lot line Dwellings, Semidetached or Duplex Dwellings.
 - ii. 4.0 m for Single Detached Lane access Dwellings.
 - iii. 7.5 m for Row Housing, except that the Setback may be reduced to5.5 m where an attached rear garage is provided.
- I. The Setback from a Side Lot Line shall be established on the following basis:
 - i. For Single Detached front drive Dwellings, Single Detached Lane access Dwellings, Semi-detached, and Row Housing:
 - A. The minimum Setback shall be 1.2 m.
 - B. On a Corner Site where the building fronts on the Front Lot Line, the minimum Setback abutting the flanking public roadway other than a lane shall be 2.4 m. The minimum Setback abutting a Lane shall be 1.2 m.
 - C. On a Corner Site where the building fronts on a flanking public roadway other than a Lane, the minimum Setback abutting the flanking public roadway shall be 4.5 m.
 - ii. For Semi-detached Dwellings or Duplex Dwellings:
 - A. The minimum Setback shall be 1.2 m.
 - B. On a Corner Site where the building fronts on the Front Lot Line, the minimum Setback abutting the flanking public roadway other than a lane shall be 2.4 m. The minimum Setback abutting a Lane shall be 1.2 m.
 - C. On a Corner Site where the building fronts on a flanking public roadway other than a Lane, the minimum Setback abutting the flanking public roadway shall be 4.5 m.
 - iii. For zero lot line Dwellings:

Bylaw 17866 January 23, 2017

- A. one Side Setback may be reduced to 0.0 m where:
 - 1. the other Side Setback is a minimum of 1.5 m.
 - 2. Notwithstanding (1) above, the other Side Setback may be 1.2 m where Abutting a Lot on which there is not a zero lot

line Dwelling.

- 3. all roof leaders from the Dwelling are connected to the storm sewer service.
- 4. all roof leaders from Accessory buildings are connected to the storm sewer service or directed to drain directly to an adjacent Lane.
- 5. no roof leader discharge shall be directed to the maintenance easement.
- 6. the site and the adjacent site are both Single Detached Dwellings.
- 7. the owner of the adjacent Site has registered against title a private maintenance easement a minimum of 1.5 m wide that provides for:
 - a 0.30 m eave encroachment easement with the requirement that the eaves must not be closer than 0.90 m to the eaves on the adjacent building.
 - II. a 0.60 m footing encroachment easement.
 - III. a drainage swale, constructed as per the City of Edmonton Design and Construction Standards.
 - IV. permission to access the easement area for maintenance of both properties.
- iv. For Row Housing:
 - A. The minimum Setback shall be 1.2 m.
 - B. On a Corner Site where the building fronts on the Front Lot Line, the minimum Setback abutting the flanking roadway other than a lane shall be 4.5 m, except that this may be reduced to 3.0m where:
 - 1. There is a treed landscaped boulevard along the flanking roadway;
 - 2. A reduced depth is necessary to be consistent with other development on the flanking block face; and
 - 3. The flanking side of the building is not a Blank Wall, and is articulated through architectural elements such as recesses or projections, including but not limited to windows, a side entrance, a porch, or other architectural elements that would be compatible with adjacent development.
 - C. The minimum Setback abutting a Lane shall be 1.2 m.
- m. For the development of Row Housing under this Section the following regulations shall apply:

Bylaw 16733 July 6, 2015

i. The maximum Density for Multi-unit Project Developments shall be 42 Dwellings/ha; except that this shall be increased by 1 Dwelling/ha for every 6 required resident parking spaces and associated maneuvering aisles which are provided underground, up to a maximum density of 54 Dwellings/ha. For the purpose of this clause, underground parking shall be covered so as to provide useful Site area that would not otherwise be available. Any projection above the Grade of the surface covering such parking shall be less than 1.0 m; shall not be located in a required Front Setback and shall be integrated with the design of buildings and landscaping.

- ii. Dwellings shall meet the following criteria:
 - A. A minimum of two bedrooms;

Bylaw 16733 July 6, 2015

- B. Individual and private access to Grade; and
- C. Direct access to a Private Outdoor Amenity Area.
- iii. Maintenance and/or drainage and utility easement(s) may be required between abutting buildings and/or through private yards of one or more Dwellings to ensure adequate access for property, drainage and utility maintenance.
- iv. Notwithstanding the other regulations under this Section, in the case of Multi-unit Project Developments, a building containing rear detached Garages may exceed the maximum width and total number of Garages allowed as specified under 995.4 Development Regulations subsection n(iii)C.
- n. On-Site parking shall be provided in accordance with the following requirements:
 - i. Single Detached front drive Dwellings shall include a front attached garage.
 - ii. For Semi-detached or Duplex Dwellings, if it includes a front attached Garage or a Garage that is an integral part of the Dwelling, the following shall apply:
 - A. in cases where the Site Width is less than 8.6 m; and access is provided from a fronting public roadway, the Garage may protrude a maximum of 4.0 m beyond the front wall and entry of the Dwelling and have a maximum width of 5.6 m. There shall be a minimum of 1.8 m Frontage of the first storey of the principal building, other than a Garage, such that the front entry to the Dwelling is exposed to the public roadway; and
 - B. front attached Garages must be designed such that the Garage is attached to a shared common wall and includes a shared driveway apron.
 - iii. For Single Detached Lane access Dwellings, zero lot line Dwellings, Semi-detached or Duplex Dwellings, and Row Housing where the required off-street parking space is provided from a Lane the following requirements apply:
 - A. one garage, or Site for one Garage shall be clearly demarcated both on the Site and on the plan accompanying any application for a principal building.

		В.	the minimum distance from the Rear Lot Line to a Garage or Garage site shall be 2.75 m.
Bylaw 17973 April 24, 2017			
<u>,</u>		C.	hard surface Walkway is required between the Garage or Garage Site and an entry to the Dwelling; except that:
Bylaw 17062 July 6, 2015			
			 where no Garage is proposed, a hard surface parking pad, located a minimum distance of 2.75 m from the Rear Lot Line, and a minimum of 6.1 m wide and a minimum of 4.88m deep, shall be constructed at the rear of each lot. Such hard surface parking pad shall include an underground electrical power connection with outlet on a post 1.0 m in Height, located within 1.0 m of the parking pad; except that:
			 for Semi-detached or Duplex Dwellings where no Garage is proposed, a hard surface parking pad, located a minimum distance of 2.75 m from the Rear Lot Line, and a minimum of 5.49 m wide and a minimum of 4.88m deep shall be constructed at the rear of each lot.
		D.	In addition to (A) and (B) above, requirements for zero lot line Dwellings, Semi-detached or Duplex Dwellings also include:
Bylaw 16733 July 6, 2015			
-			 An Accessory building or structure shall be located not less than 0.60 m from the Side Lot Line, except where it is a mutual Garage erected on the common property line; and
			 Hard surface parking pads may be attached between two lots.
		E.	For Row Housing where detached rear parking Garages are proposed, the maximum width of the building containing the Garage(s) shall not exceed 30 m, and the building shall not contain more than five separate Garages;
0.	Site Lan	dscapir	g shall be developed in accordance with the following:
	i.	access	ngle Detached - front drive Dwellings, Single Detached - Lane Dwellings and zero lot line Dwellings: one deciduous tree, one rous tree and four shrubs shall be required for each Dwelling;
	ii.	decidu require Yard is accord	mi-detached or Duplex Dwellings or Row Housing: one ous tree or one coniferous tree, and two shrubs shall be ed in the Front Yard for each Dwelling, except where the Front s 4.5 m or less, and a landscaped boulevard is provided in ance with j(ii), the tree may be placed within the Rear or Side rather than the Front yard;
	iii.	All applications for a Development Permit shall include a site plan that identifies the location, species and size of landscaping required; and	

iv. All required Landscaping shall be in accordance with Subsection 55.4 of this Bylaw.

- p. For Single Detached Lane access Dwellings:
 - i. Each proposed lot shall be serviced by both a public roadway and a Lane; and
 - ii. All roof drainage shall be directed away from buildings and to a public roadway, including a Lane, or to a drainage work.
- q. For zero lot line Dwellings:

Bylaw 17866 January 23, 2017

- i. Where access is from a Lane, access from a Dwelling to a local roadway shall be provided at a distance no greater than 125 m from any point in a Lane.
- ii. All roof leaders from the principal building shall be connected to the foundation drain which connects to the storm sewer.
- r. Development Permit applications shall be reviewed in terms of compatibility with existing structures on the block face, having consideration for the intent of the subdivision design, and taking into account proposed development Setbacks, Dwelling entrances and orientation, massing, roof-lines, the location of windows and other openings in walls and elevational treatment of wall openings, building façades, and finishing materials.
- s. Dwellings on corner Sites shall have flanking side treatments similar to, or reflective of, the front elevation.
- t. Except for Single Detached front drive Dwellings, the following minimum Private Outdoor Amenity Area regulations shall apply:

Bylaw 17831 November 28, 2016

- i. For Single Detached Lane access Dwelling, zero lot line Dwellings and Semi-detached or Duplex Dwellings, a minimum area of 45 m2 per Dwelling shall be designated on the Site Plan for the active or passive recreation Use of the occupants. This yard area shall be located immediately adjacent to, and with direct access from, the Dwelling it is intended to serve.
- ii. Neither the width nor length of such a yard shall be less than 4.0 m. This minimum area may be located within a required Setback, other than a Front Setback.
- For Row Housing a minimum of 30 m2 per Dwelling shall be provided.
 This yard area shall be located immediately adjacent to, and with direct access from, the Dwelling it is intended to serve;
- iv. The Private Outdoor Amenity Area shall be permanently retained as open space, unencumbered by an Accessory building or future additions
- v. Notwithstanding Sections 46 and 47 of this Bylaw, in the case of Row Housing with a rear attached garage:

Bylaw 17727 August 22, 2016

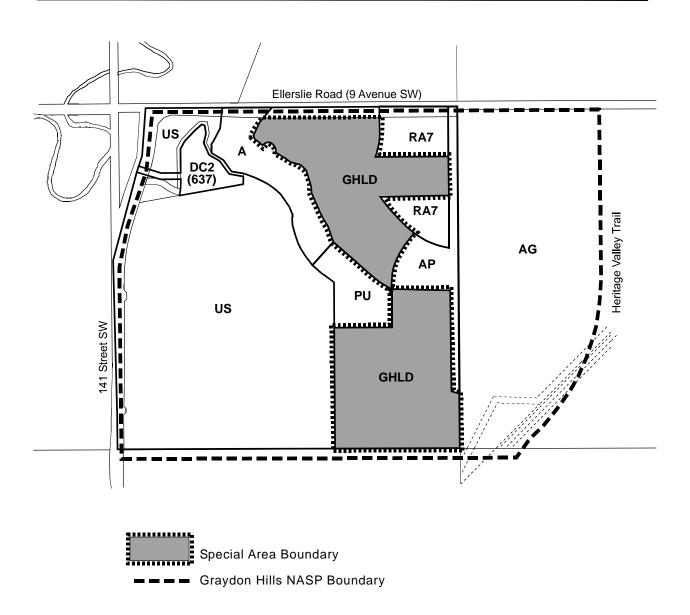
A. a maximum of 50% of the required Private Outdoor Amenity Area may be located in the Front Setback, including a front veranda, provided that it is setback a minimum of 1.0 m from the Front Lot Line. In this case, this area shall be defined either through a Fence, or through landscaped elements such as planters, hedges and hard and soft surface treatments;

- B. a maximum of 50% of the required Private Outdoor Amenity Area may be provided above Grade, provided that it shall be at least 10m2 in area, with neither the width or depth less than 2.0 m.
- u. Signs shall comply with the regulations found in Schedule 59A.
- v. Garage Suites and Garden Suites shall comply with Section 87 of this Bylaw.

Bylaw 17403 October 19, 2015 Effective Date: February 1, 2016

w. Urban Gardens shall comply with Section 98 of this Bylaw.

Special Area, Graydon Hill Low Density Residential Appendix I to Section 995 of Bylaw 12800



Bylaw 16352 March 4, 2013 Bylaw 17247 June 22, 2015

997 SPECIAL AREA BLATCHFORD

997.1 General Purpose

To designate portions of the Blatchford Neighbourhood, as shown on Appendix I to this Section, as a Special Area and to adopt appropriate land use regulations for this Special Area in order to achieve the objectives of the City Centre Area Redevelopment Plan, as adopted by Bylaw 16033.

997.2 Application

The designation, location, and boundaries of each underlying Land Use Zone affected or created through Section 940 shall apply as indicated on Appendix I to this Section.

997.3 Zones Created by Special Area Provisions

Specific zones, as contained in Sections 997.7, 997.8, 997.9 and 997.10 have been created in accordance with Section 900 of the Zoning Bylaw.

Where a discrepancy exists between the Special Area regulations and general zoning regulations, the Special Area regulations shall prevail.

997.4 Blatchford Street Classifications

The following street classifications are referenced within the Special Area Zones and are shown on Appendix I:

Primary Active Street

Primary Active Streets serve the most intensive residential and commercial land uses and carry the majority of motorized traffic in Blatchford. Primary Active Streets take priority over Secondary Active Streets and Quiet Streets for the purposes of determining the front lot lines of abutting parcels.

Secondary Active Street

Secondary Active Streets are high traffic streets serving a mix of higher-intensity land uses. Secondary Active Streets take priority over Quiet Streets for the purposes of determining the front lot lines of abutting parcels.

Primary Quiet Street

Primary Quiet Streets are low traffic residential streets that prioritize safety and comfort for residents over convenience for people travelling through. Primary Quiet Streets take priority over Secondary Quiet Streets for the purposes of determining the front lot lines of abutting parcels. Primary Quiet Streets may be designed for non-vehicular access only.

Secondary Quiet Street

Secondary Quiet Streets are low traffic residential streets. Active Streets and Primary Quiet Streets take priority over Secondary Quiet Streets for the purposes of determining the front lot lines of abutting parcels. Secondary Quiet Streets may be designed for non-vehicular access only.

997.5 Blatchford-Specific Use Classes

- Blatchford Townhousing means development consisting of a building containing a row of three or more Dwellings joined in whole or in part at the side only with no principal Dwelling being placed over another in whole or in part. Individual Dwellings are separated from one another by a Party Wall. Each Dwelling has separate, individual, and direct access to Grade. Where Blatchford Accessory Suites or Blatchford Lane Suites are a Permitted or Discretionary Use Class in a Zone, a building which contains Blatchford Townhousing may also contain either a Blatchford Accessory Suite or Blatchford Lane Suite. This Use Class does not include Row Housing or Stacked Row Housing.
- 2. Blatchford Accessory Suite means development consisting of a Dwelling located within, and Accessory to, a structure in which the principal use is Blatchford Townhousing. A Blatchford Accessory Suite has cooking facilities, food preparation, sleeping and sanitary facilities which are physically separate from those of the principal Dwelling within the structure. A Blatchford Accessory Suite also has an entrance separate from the entrance to the principal Dwelling, either from a common indoor landing or directly from the front, side or rear of the structure. This Use Class includes the Development or Conversion of Basement space to a separate Dwelling. This Use Class does not include Apartment Housing, Garage Suites, Garden Suites, Row Housing, Secondary Suites, Stacked Row Housing or Lodging Houses, or Blatchford Lane Suites.
- **3. Blatchford Lane Suite** means an Accessory Dwelling located above a detached Garage. A Blatchford Lane Suite is Accessory to a building in which the principal Use is Blatchford Townhousing. A Blatchford Lane Suite has cooking facilities, food preparation, sleeping and sanitary facilities which are separate from those of the principal Dwelling located on the Site. A Blatchford Lane Suite has an entrance separate from the vehicle entrance to the detached Garage, either from a common indoor landing or directly from the exterior of the structure. This Use Class does not include Garage Suites, Garden Suites, Row Housing, Secondary Suites, Stacked Row Housing, or Blatchford Accessory Suites.

Bylaw 17403 October 19, 2015 Effective Date: February 1, 2016

Bylaw 17901 March 6, 2017

997.6 Special Land Use Provisions for Blatchford-Specific Use Classes

- **1. Blatchford Accessory Suites -** A Blatchford Accessory Suite shall comply with the following regulations:
 - a. The maximum Floor Area of the Blatchford Accessory Suite shall be as follows:
 - i. In the case of a Blatchford Accessory Suite located completely below the first Storey of a Blatchford Townhousing Dwelling (other than stairways or a common landing), the Floor Area (excluding the area covered by stairways) shall not exceed the Floor Area of the first storey of the associated principal Dwelling.

- ii. In the case of a Blatchford Accessory Suite developed completely or partially above grade, the Floor Area (excluding the area covered by stairways) shall not exceed 40% of the total Floor Area above grade of the building containing the associated principal Dwelling, nor 70 m2, whichever is the lesser.
- b. The minimum Floor Area for a Blatchford Accessory Suite shall be not less than 30 m2.
- c. Only one of a Blatchford Accessory Suite or Blatchford Lane Suite may be developed in conjunction with a principal Dwelling.
- d. A Blatchford Accessory Suite shall not be developed within the same principal Dwelling containing a Group Home or Limited Group Home, or a Major Home Based Business, unless the Blatchford Accessory Suite is an integral part of a Bed and Breakfast Operation in the case of a Major Home Based Business.
- e. Notwithstanding the definition of Household within this Bylaw, the number of unrelated persons occupying a Blatchford Accessory Suite shall not exceed three.
- f. The Blatchford Accessory Suite shall not be separated from the principal Dwelling through a condominium conversion or subdivision.
- g. Blatchford Accessory Suites shall not be included in the calculation of densities in this Bylaw.
- 2. Blatchford Lane Suites A Blatchford Lane Suite shall comply with the following regulations:
 - a. The minimum Site area for a Blatchford Townhousing Dwelling containing a Blatchford Lane Suite is 219 m2.

Bylaw 17062 July 6, 2015

- b. The maximum Height of a Garage containing a Blatchford Lane Suite shall be 9 m or the Height of the principal Dwelling as constructed at the time of the Blatchford Lane Suite Development Permit application, whichever is the lesser.
- c. The maximum Floor Area of the Blatchford Lane Suite shall be 80 m2.
- d. The minimum Floor Area for a Blatchford Lane Suite shall be 30 m2.
- e. The minimum Site width for a Site with a Blatchford Lane Suite shall be 7.3 m.

Bylaw 17973 April 24, 2017

- f. Blatchford Lane Suites shall be limited to Lots where at least one Side Lot Line abuts a public right-of-way such as a street, Lane or Walkway.
- g. The minimum distance between a detached Garage containing a Blatchford Lane Suite and the principal Dwelling on the same Site shall be 4 m.
- h. Windows contained within the Blatchford Lane Suite portion of the detached Garage shall be placed and sized such that they minimize overlook into Yards and windows of abutting properties through one of more of the following:

- i. Off-setting window placement to limit direct views of abutting rear or side yard amenity areas, or direct view into a Blatchford Lane Suite window on an adjacent site;
- ii. Strategic placement of windows in conjunction with landscaping or the placement of other accessory buildings; and
- iii. Placing larger windows such as living room windows, to face a lane or a flanking street.

Bylaw 17727 August 22, 2016

- i. Rooftop Terraces shall not be allowed on Blatchford Lane Suites.
- j. Platform structures, including balconies, shall be allowed as part of a Blatchford Lane Suite developed above a detached Garage only where the balcony faces the Lane or a flanking public street.
- k. Only one of a Blatchford Accessory Suite or Blatchford Lane Suite may be developed in conjunction with a principal Dwelling.
- I. Notwithstanding the definition of Household within this Bylaw, the number of unrelated persons occupying a Blatchford Lane Suite shall not exceed three.
- m. A Blatchford Lane Suite shall not be developed within the same principal Dwelling containing a Group Home or Limited Group Home, or a Major Home Based Business and an associated principal Dwelling, unless the Blatchford Lane Suite is an integral part of a Bed and Breakfast Operation in the case of a Major Home Based Business;
- n. The Blatchford Lane Suite shall not be separated from the principal Dwelling through a condominium conversion or subdivision.
- o. Blatchford Lane Suites shall not be included in the calculation of densities in this Bylaw.
- **3. Blatchford Urban Agriculture –** Blatchford Urban Agriculture shall comply with the following regulations:

Bylaw 17727 August 22, 2016 Bylaw 17831 November 28, 2016

- a. The Development Permit application shall include a site plan that, in addition to meeting the requirements of Section 13.2, shows the location of any growing plots, composting, Fencing, animal buildings, lot grading alterations, outdoor storage and irrigation equipment;
- b. The Blatchford Urban Agriculture development shall not generate pedestrian or vehicular traffic, or parking, in excess of that which is characteristic of the Zone in which it is located;
- c. The Blatchford Urban Agriculture development shall not generate odour, waste, or visual impact, in excess of that which is characteristic of the Zone in which it is located;
- d. Storage sheds, greenhouses, cisterns, tool sheds, compost bins, or similar structures shall not be located in a setback that abuts a public street;
- e. Notwithstanding the Site Coverage requirements in the underlying zone, the Development Officer shall exclude raised beds, and seasonal

structures such as hoop-houses, cold-frames, and other temporary growing shelter types that are used for the extension of the growing season from the calculation for maximum Site Coverage; and

f. Notwithstanding Section 54, no parking shall be required for Blatchford Urban Agriculture developments.

Bylaw 17727 August 22, 2016

> g. Notwithstanding Section 12, a Development Permit is only required for Blatchford Urban Agriculture that involves buildings, Fencing, or keeping animals.

997.7 (BP) Blatchford Parks Zone

1. General Purpose

The purpose of this Zone is to provide primarily for active and passive recreation, the preservation of landmark structures, and other complementary uses of public and publicly accessible private land, including Low Impact Development features. Where ownership is held privately, public access will be established via public access easements.

2. Permitted Uses

Bylaw 17901 March 6, 2017

- a. Carnivals
- b. Child Care Services
- c. Community Recreation Services
- d. Flea Markets
- e. Indoor Participant Recreation Services
- f. Outdoor Participant Recreation Services
- g. Public Parks
- h. Publicly Accessible Private Parks
- i. Residential Sales Centre

Bylaw 17901 March 6, 2017

- j. Urban Gardens
- k. Fascia On-premises Signs
- I. Projecting On-premises Signs
- m. Temporary On-premises Signs

3. Discretionary Uses

- a. Natural Science Exhibits
- b. Public Education Services
- c. Public Libraries and Cultural Exhibits
- d. Restaurants, for less than 100 Occupants and 120 m² of Public Space

- e. Specialty Food Services, for less than 100 Occupants and 120 m² of Public Space
- f. Spectator Entertainment Establishments
- g. Spectator Sports Establishments
- h. Freestanding On-premises Signs

4. Development Regulations

The following regulations shall apply to Permitted and Discretionary Uses.

- a. The Setback from any adjacent private property shall be 4.5 m.
- b. The Setback from any public street, including a Lane shall be 4.5 m.
- c. The maximum building Height shall be 10 m, except for signature structures which act as landmarks, for which the maximum Height shall be 30 m. Such signature structures may include the former airport control tower, lookout towers, or other similar structures, at the discretion of the Development Officer.
- d. The maximum total site coverage shall be 15%. This calculation shall not include the footprint of any building existing on the Site prior to January 1, 2015.
- e. Blank Walls or non-transparent surfaces shall not exceed 30% of any facade of a building. Any individual Blank Wall or non-transparent surface shall not exceed 6.0 m in width, except if the surface is designed to accommodate public art or interpretive features, then the maximum width shall be no wider than 10.0 m. This regulation shall not apply to any building existing on the site prior to January 1, 2015.
- f. The owner(s) shall register a Public Access Easement for any Publicly Accessible Private Park to ensure public access to and use of the Site. Easements shall ensure the owner(s) are responsible for maintenance and liability, unless otherwise agreed upon by the City of Edmonton. Such an easement shall be a required condition of Subdivision Approval, or Development Permit approval, whichever occurs first.
- g. Any parking provided shall be in accordance with Section 54 of the Zoning Bylaw. Notwithstanding Section 54, parking shall not be required for any development within this zone.
- h. No parking, loading, storage or trash collection area shall be permitted within a Setback. Loading, storage and trash collection areas shall be screened in accordance with Section 55.4.
- i. Landscaping shall comply with Section 55. In addition to Section 55, landscaping shall be as follows:
 - i. Landscape plans shall be prepared by a professional landscape architect or horticulturalist; and
 - ii. Landscape design shall consider appropriate plant material for horticultural zone 3a, and may include edible Landscaping.
- j. Signs shall comply with the regulations in Schedule 59C.
- k. As a condition of Development Permit, Carnivals shall not exceed a duration of 4 consecutive days.

- I. Flea Markets shall be limited to farmers markets involving the sale of items such a local produce and handicrafts.
- m. Notwithstanding Section 98, Urban Gardens shall be developed in accordance with the Setbacks and Site Coverage requirements of the BP Zone.

997.8 (BRH) BLATCHFORD ROW HOUSING ZONE

1. General Purpose

The purpose of this Zone is to provide for medium density street oriented Blatchford Townhousing and Stacked Row Housing which is developed in a manner characteristic of urban settings, including but not limited to smaller Yards, greater Height, and Dwellings with individual access at grade.

2. Permitted Uses

- a. Blatchford Accessory Suites, when developed on an end Dwelling Unit of individual lot Blatchford Townhousing
- b. Blatchford Lane Suites
- c. Blatchford Townhousing
- d. Limited Group Home
- e. Live Work Units
- f. Minor Home Based Business
- g. Stacked Row Housing

Bylaw 17901

- March 6, 2017 h. Urban Gardens

i. Fascia On-premises Signs

3. Discretionary Uses

- a. Blatchford Accessory Suites, when developed on an internal Dwelling Unit with individual lot Blatchford Townhousing
- b. Child Care Services
- c. Group Home
- d. Lodging Houses
- e. Major Home Based Business
- f. Residential Sales Centre

Bylaw 17901 March 6, 2017

- g. Urban Outdoor Farms
- h. Temporary On-premises Signs

4. Development Regulations

- a. The maximum Density for Blatchford Townhousing shall be 75 Dwellings/ha
- b. The maximum Density for Stacked Row Housing shall be 130 Dwellings/ha.

- c. The Height shall be a minimum of 7 m and a maximum of 12 m, except for Sites abutting a Site zoned BP, in which case the maximum Height shall be 15 m.
- Minimum Maximum Site Minimum Minimum Site Area Site Width Site Depth Coverage 150 m^2 55 % 5 m 30 m a. Blatchford Townhousing Internal Dwelling (Individual Lot) 186 m² 45 % b. Blatchford Townhousing 6.2 m 30 m End Dwelling (Individual Lot) 522 m² 17.4 m 30 m 50 % c. Blatchford Townhousing – (Multi-unit Project Development) 522 m^2 17.4 m 30 m 50 % d. Stacked Row Housing **Development**
- d. The Site Area, Site Dimensions, and Site Coverage shall be as follows:

- e. Site Setbacks shall be as follows:
 - i. All Sites shall provide a minimum 2 m setback from Sites zoned BP.

Bylaw 17973 April 24, 2017

- ii. All Sites shall provide a minimum 2 m, and maximum 3 m, setback from public Walkways.
- iii. The Front Setback shall be a minimum of 2 m and a maximum of 3 m.
- iv. The minimum Rear Setback shall be as follows:
 - A. 1.2 m for Rear Yards that abut a public roadway, including a Lane;
 - B. 1.2 m for individual Lot Blatchford Townhousing; and
 - C. 1 m per 4 m increment of building Height or portion thereof, with a minimum 2 m, for Blatchford Townhousing developed as a Multi-unit Project Development and for Stacked Row Housing, where Rear Yards do not abut a public roadway.
- v. Minimum Side Setbacks shall be provided, on the following basis:
 - A. Individual Lot Blatchford Townhousing:
 - I. 1.2 m minimum for End Dwelling units;
 - II. 2 m minimum for End Dwelling Units that flank a public roadway other than a Lane; and
 - III. 0 m for Internal Dwelling units.
 - B. Blatchford Townhousing developed as a Multi-unit Project Development and Stacked Row Housing:
 - I. 1.2 m minimum where the Side Yard abuts a flanking public roadway, including a Lane; and

- 1 m per 4 m increment of building Height or portion thereof, with a minimum 2 m where the Side Yard does not flank a public roadway.
- f. For the purposes of determining Side and Rear Lot Lines, the Front Lot Line shall be determined on a hierarchy based on the Lot Line firstly abutting:
 - i. a Primary Active Street;
 - ii. a Secondary Active Street;
 - iii. a Site zoned BP;
 - iv. a Primary Quiet Street; and finally
 - v. a Secondary Quiet Street.
- g. The average number of bedrooms for Blatchford Townhousing Dwelling units developed on Multi-unit Project Development Sites shall be 2. 5 bedrooms or more per Dwelling.
- h. For Sites which abut Blatchford Townhousing, an Accessory building or structure shall be located not less than 0.75 m from the Side Lot Line, except where a Garage or Blatchford Lane Suite may be erected on the common property line to the satisfaction of the Development Officer.
- i. Group Homes, Limited Group Homes and Lodging Houses shall comply with Section 96 of the Zoning Bylaw.
- j. Separation Space shall be provided in accordance with Section 48 of the Zoning Bylaw except that it shall not be required:
 - i. for the portion of a Building which abuts a Site zoned BP or a public street other than a Lane; or
 - ii. where side walls of abutting buildings face each other and habitable windows are not located directly opposite each other, such that privacy is not impacted and:
 - A. in the case of Dwellings on separate Sites, each development complies with the minimum Side Setback requirements for each Dwelling;
 - B. in the case of Dwellings on the same Site, the separation distance between Dwellings is at least equal to the total minimum Side Setback requirements for both Dwellings.
- k. Amenity Areas
 - i. Notwithstanding Section 47 of the Zoning Bylaw, where Private Outdoor Amenity Area is provided the minimum dimension shall be 2 m.
 - ii. Where a Dwelling has an individual external access at grade, and no communal outdoor Amenity Area is provided for on the Site, a minimum of 30 m² of Private Outdoor Amenity Area shall be provided. This Private Outdoor Amenity Area may be provided in the Front Yard where the minimum depth of the Front Yard is 2 m.
 - iii. Where a Dwelling has an individual external access at grade, and outdoor communal Amenity Area is provided for on the Site, a minimum of 15 m² of Private Outdoor Amenity Area shall be provided. This Private Outdoor Amenity Area may be provided in the Front Yard where the minimum depth of the Front Yard is 2 m.

- iv. For Dwellings located above the first Storey of a building, a minimum Amenity Area of 7.5 m² per Dwelling unit on the Site shall be provided.
- v. For all Multi-unit Project Developments containing 20 or more Dwelling units, a minimum of 2.5 m² of Amenity Area per Dwelling unit shall be provided as outdoor communal Amenity Area which shall not be located in any required Setback unless the Setback directly abuts a Site zoned BP and shall be aggregated into areas of not less than 50 m².
- vi. Amenity Area may be provided on rooftops in the form of gardens or patios.
- I. Live Work Units shall only be permitted where they front onto Primary Active Streets or Secondary Active Streets, and shall have individual front entrances at grade.
- m. Notwithstanding Section 54 of the Zoning Bylaw, the following parking regulations shall apply:
 - i. Individual Lot Blatchford Townhousing developments shall provide a minimum of 1 parking stall per unit;
 - ii. 1 parking stall shall be required for each Blatchford Lane Suite or Blatchford Accessory Suite. Any individual lot Blatchford Townhousing development containing a Blatchford Lane Suite or Blatchford Accessory Suite shall not provide more than 2 parking stalls on the Site;
 - iii. Multi-unit Project Developments containing Blatchford Townhousing and Stacked Row Housing shall meet the Dwelling unit parking space requirements and visitor parking requirements as specified for Transit Oriented Developments (TOD) in Section 54 Schedule 1 (A);
 - iv. Parking for Non-Residential Use Classes shall be provided on the basis of 50% of the requirements identified in Section 54 Schedule 1(A); and
 - v. Bicycle Parking for Residential and Residential-Related Use classes of 20 Dwelling units or more shall be provided in an amount equal to at least 20% of the number of Dwelling units located on the Site, to a maximum of 50 Bicycle Parking spaces, with 5 Bicycle Parking spaces being the minimum to be provided.
- n. Vehicular access to Sites from public streets shall be restricted to the abutting Lanes. Where there is no abutting Lane, vehicular access shall be provided from a Secondary Quiet Street. Where there is no abutting Secondary Quiet Street or the Secondary Quiet Street does not provide for vehicle access, vehicular access shall be provided from a Primary Quiet Street. Where there is no Primary Quiet Street or the Primary Quiet Street does not provide for vehicle access, then the street access shall be provided from a Secondary Active Street. Street access shall be limited to one shared access point per block face. Where a Site is more than 0.5 ha in size, more than one Site access may be developed, provided that street access shall be limited to one shared access point per block face.
- o. Resident parking for Blatchford Townhousing shall be provided at grade at the rear of the Site or incorporated into the rear of the Row House, or in a below grade parkade structure.

- p. Where residential parking for Blatchford Townhousing is provided abutting a Lane and a Garage or Hardsurfaced parking pad is provided, the following regulations shall apply:
 - i. the minimum distance from the Rear Lot Line to a Garage or Hardsurfaced parking pad shall be 1.2 m;

Bylaw 17973 April 24, 2017

- ii. a Hardsurfaced Walkway between the Garage or Hardsurfaced parking pad and an entry to the Dwelling shall be provided;
- iii. where no Garage is proposed, a Hardsurfaced parking pad to support a future Garage with a minimum width of 4.88 m and depth of 5.49 m shall be constructed a minimum distance of 1.2 m from the Rear Lot Line; and
- iv. any Hardsurfaced parking pad shall include an underground electrical power connection with an outlet on a post approximately 1.0 m in Height, located within 1.0 m of the Hardsurfaced parking pad.
- q. Resident and visitor parking for Stacked Row Housing shall be located at grade behind the principal building, such that it is not seen from the street and is accessed from an abutting Lane or a private on-site road, or in an underground parkade structure.
- r. Where detached rear parking Garages are developed, the building containing the Garage(s) shall not contain more than four separate Garages.
- s. No parking, loading, storage, or trash collection area shall be permitted within any Setback other than the Rear Setback. Loading, storage and trash collection areas shall be screened in accordance with Section 55.4. If parking abuts a Residential Zone or a Lane serving a Residential Zone, parking areas shall be screened in accordance with Section 55.4. Notwithstanding the above, no parking, loading, storage or trash collection shall be permitted within any Site Setback abutting a Site zoned BP.
- t. Notwithstanding Section 54.4 Schedule 3, only 1 off-street vehicular loading space shall be required for any building containing 20 or more Dwelling units. Where the building contains less than 20 Dwelling units, no off-street vehicular loading space shall be required.
- u. Landscaping shall comply with Section 55 of this Bylaw. In addition to Section 55, landscaping shall be as follows:
 - i. Landscape plans for Multi-unit Project Developments shall be prepared by a professional landscape architect or horticulturalist; and
 - ii. Landscape design shall consider appropriate plant material for horticultural zone 3a.

Bylaw 17973 April 24, 2017

- v. Where any Site has a length or width of 160 m or greater, a pedestrian connection shall be provided through the Site, perpendicular to the 160 m or greater length or width. A pedestrian connection is a publicly-accessible private pedestrian corridor, distinct from a public Walkway. The following regulations apply to pedestrian connections:
 - i. The pedestrian connection shall be generally located at the middle of the block and connect to public sidewalks adjacent to the Site;

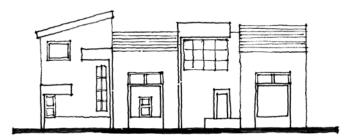
- ii. The pedestrian connection shall be a minimum 6 m in width and shall incorporate a minimum 2.5 m wide hard surfaced Walkway with soft Landscaping such as shrub planting, ornamental grasses and/or tree planting, and shall include pedestrian scaled lighting. When a width of 10 m or greater is provided for the pedestrian connection, it may be applied towards the required Amenity Area for the Site;
- iii. The facades of ground floor Dwellings abutting the pedestrian connection shall be articulated by a combination of recesses, windows, projections, change in building materials, colours, and/or physical breaks in building mass;
- iv. Ground floor Dwellings abutting the pedestrian connection that do not front onto a public street or a Site zoned BP shall provide an entrance facing the pedestrian connection; and
- v. The owner(s) shall register a Public Access Easement for the pedestrian connection to ensure public access through the Site. Easements shall ensure the owner(s) are responsible for maintenance and liability. The areas having Public Access Easements shall be accessible to the public at all times. Such an easement shall be a required condition of a Development Permit.
- w. Signs shall comply with Schedule 59A of the Zoning Bylaw. Notwithstanding this schedule, the following apply:
 - there shall be no exterior display or advertisement for Live Work Units other than an identification plaque or sign which is a maximum of 20 cm x 30.5 cm in size located on the ground floor building face, where appropriate; and
 - a Comprehensive Sign Design Plan in accordance with the Provisions of Section 59.3 may be required at the discretion of the Development Officer.
- x. Maintenance and/or drainage and utility easement(s) between abutting buildings and/or through private Yards of one or more Dwellings may be required as a condition of Development Permit approval to ensure adequate access for property, drainage and utility maintenance.

Bylaw 17973 April 24, 2017

- y. Blatchford Lane Suites shall be limited to Individual Lot Blatchford Townhousing. They shall further be limited to Lots where at least one Side Lot Line abuts a public right-of-way such as a street, Lane or Walkway.
- z. When Blatchford Accessory Suites are developed within an internal Dwelling, the Development Officer shall consult with Fire Rescue Services with respect to emergency access and safety requirements prior to the issuance of a Development Permit.

5. Urban Design Regulations

a. All facades of a principal building, and any Accessory building containing a Blatchford Lane Suite, shall be designed with detail and articulation to ensure that each Dwelling unit is individually identifiable to create attractive streetscapes and interfaces where abutting a Site zoned BP, a public street or a Lane. Building facades shall be articulated by a combination of recesses, entrances, windows, projections, change in building materials, colours, or physical breaks in building mass. The following illustration provides a possible conceptual application of this regulation for interpretive purposes.



- b. Every façade of a principal building shall contain at least 1 window to provide overlook into Yards and open spaces.
- c. The length of the front façade of any building shall not exceed 75 m.
- d. For any Dwelling fronting a public street or a Site zoned BP, an individually articulated entrance at grade facing the public street or Site zoned BP shall be provided. In addition, features such as porches, stoops, landscaped terraces, pedestrian lighting and patios, decks or gardens shall be provided. Where a Dwelling abuts both a public street and a Site zoned BP, the entrance shall face the Site zoned BP.

Bylaw 17727 August 22, 2016 Bylaw 17973 April 24, 2017

- e. Where any part of a Dwelling unit abuts a Site zoned BP, a public Walkway or an at-grade Amenity Area, a maximum 1.2 m high Fence or landscaped buffer shall be provided along the property line to delineate the division between public and private space. Openings or gates shall be provided to ensure connectivity between public and private space.
- f. All mechanical equipment, except solar panels, on a roof of any building shall be concealed from view from the abutting public streets by screening in a manner compatible with the architectural character of the building, or concealed by incorporating it within the building.
- g. The roof design of a building may include a combination of Green Roofs, solar panels, and/or Amenity Area for residents of the building.
- h. Decorative and security lighting shall be designed and finished in a manner consistent with the architectural theme of the development and will be provided to ensure a well-lit environment for pedestrians, and to accentuate architectural elements and/or public art.
- i. Exterior lighting associated with the development shall be designed, located or screened so as to reduce impacts on adjacent off-site residential units.

997.9 (BLMR) Blatchford Low to Medium Rise Residential Zone

1. General Purpose

The purpose of this Zone is to provide for low to medium rise residential development, with the potential for limited ground floor commercial, office and service Uses along Active Streets, developed in a manner sensitive to the street environment and adjacent residential areas.

2. Permitted Uses

- a. Apartment Housing
- b. Bars and Neighbourhood Pubs, for less than 100 occupants and 120 m² of Public Space
- c. Child Care Services, on Sites fronting onto Active Streets
- d. Convenience Retail Stores
- e. Creation and Production Establishments
- f. General Retail Stores
- g. Health Services
- h. Indoor Participant Recreation Services
- i. Live Work Units
- j. Minor Alcohol Sales
- k. Minor Home Based Business
- I. Non-accessory Parking, limited to underground parking structures
- m. Personal Service Shops
- n. Private Clubs
- o. Professional, Financial and Office Support Services
- p. Religious Assembly, on Sites fronting onto Active Streets
- q. Second Hand Stores
- r. Specialty Food Services, for less than 100 Occupants and 120 m² of Public Space
- s. Residential Sales Centres
- t. Restaurants, for less than 100 Occupants and 120 m² of Public Space
- u. Row Housing
- v. Stacked Row Housing

Bylaw 17901 March 6, 2017

- w. Urban Gardens
- x. Fascia On-premises Signs
- y. Projecting On-premises Signs

3. Discretionary Uses

- a. Child Care Services, on Sites fronting onto Quiet Streets
- b. Lodging Houses
- c. Limited Group Homes
- d. Major Home Based Businesses

Bylaw 17901 March 6, 2017

- e. Urban Outdoor Farms
- f. Temporary On-premises Signs

4. Development Regulations

- a. The maximum Density for Apartment Housing shall be 275 Dwellings/ha.
- b. The maximum Density for Stacked Row Housing shall be 130 Dwellings/ha.
- c. Height shall be a minimum of 12 m and a maximum of 23 m.
- d. The Site Area, Site Dimensions and Site Coverage shall be as follows:

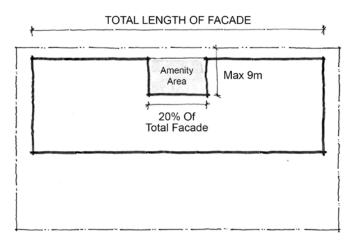
		Minimum Site Area	Minimum Site Width	Minimum Site Depth	Maximum Site Coverage
a.	Stacked Row Housing	522 m ²	17.4 m	30 m	50 %
b.	Apartment Housing, Mixed Use Apartment Housing and Comprehensive Site Development	875 m ²	25 m	35 m	60 %

- e. Site Setbacks shall be as follows:
 - i. All Sites shall provide a minimum 2 m setback from Sites zoned BP.

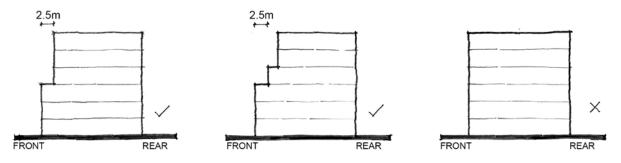
- ii. All Sites shall provide a minimum 2 m, and maximum 3 m, setback from public Walkways.
- iii. The Front Setback shall be:
 - A. For Stacked Row Housing and Apartment Housing, a minimum of 2 m and a maximum of 3 m;
 - B. For Mixed Use Apartment Housing and Comprehensive Site Development:
 - I. A minimum of 0 m, and a maximum of 3 m, where the Front Lot Line abuts a Primary Active Street, excepting that a Front Setback may be increased up to a maximum of 9 m where a communal outdoor Amenity Area or a Public Amenity Space is provided within the Setback area. The portion of the building which is Setback shall be a maximum of 20% of the total length of the building façade.

Edmonton Zoning Bylaw 12800

The following graphic representation provides a possible conceptual application of this regulation for interpretive purposes; and



- A minimum of 2 m and a maximum of 3 m where the Front Lot Line abuts a Secondary Active, Primary Quiet or Secondary Active Street.
- iv. The minimum Rear Setback shall be:
 - A. 2 m for Rear Yards that abut a public roadway, including a Lane; and
 - B. 1 m per 4 m increment of building Height or portion thereof, with a minimum 3 m, where Rear Yards do not abut a public roadway.
- v. Minimum Side Setbacks shall be 1 m per 4 m increment of building Height or portion thereof, up to a maximum of 4 m.
- f. For the purposes of determining Side and Rear Lot Lines, the Front Lot Line shall be determined on a hierarchy based on the Lot Line firstly abutting:
 - i. a Primary Active Street;
 - ii. a Secondary Active Street;
 - iii. a Site zoned BP;
 - iv. a Primary Quiet Street; and finally
 - v. a Secondary Quiet Street.
- g. All buildings greater than 14 m in Height shall include a podium base. The podium of the building shall be a minimum Height of 6 m up to a maximum of 14m. The portion of the building located above the podium shall Stepback a minimum of 2.5 m on all sides excepting that side directly abutting a Lane. The following illustration provides a possible conceptual application of this regulation for interpretive purposes.



- h. Limited Group Homes and Lodging Houses shall comply with Section 96 of this Bylaw.
- i. Separation Space shall be provided in accordance with Section 48 of the Zoning Bylaw except that it shall not be required:
 - ii. for the podium portion of a building, as defined in 997.9.4(g);
 - iii. in the case of Dwellings on separate Sites, where each development complies with the minimum Side Setback requirements for each Dwelling and when the side walls of abutting buildings face each other and habitable windows are not located directly opposite each other, such that privacy is not impacted; and
 - iv. in the case of Dwellings on the same Site, where the separation distance between Dwellings is at least equal to the total minimum Side Setback requirements for both Dwellings and when the side walls of abutting buildings face each other and habitable windows are not located directly opposite each other, such that privacy is not impacted.
- j. Amenity Areas
 - i. Notwithstanding Section 47 of this Zoning Bylaw, where Private Outdoor Amenity Area is provided the minimum dimension shall be 2 m.
 - Where a Dwelling has an individual external access at grade, and no communal outdoor Amenity Area is provided on the Site, a minimum of 30 m² of Private Outdoor Amenity Area shall be provided. This Private Outdoor Amenity Area may be provided in the Front Yard where the minimum depth of the Front Yard is 2 m.
 - iii. Where a Dwelling has an individual external access at grade, and outdoor communal Amenity Area is provided on the Site, a minimum of 15 m² of Private Outdoor Amenity Area shall be provided. This Private Outdoor Amenity Area may be provided in the Front Yard where the minimum depth of the Front Yard is 2 m.
 - iv. For Dwellings located above the ground Storey of a building a minimum Amenity Area of 7.5 m^2 per Dwelling unit on the Site shall be provided.
 - v. Except for developments which contain less than 20 Dwelling units, a minimum of 2.5 m² of Amenity Area per Dwelling unit shall be provided as outdoor communal Amenity Area which shall not be located in any required Setback unless the Setback directly abuts a Site zoned BP and shall be aggregated into areas of not less than 50 m².
 - vi. Notwithstanding the above, where an Apartment Building contains 20 or more Dwelling units and has commercial uses located on the ground floor,

except for Live Work Units, a minimum of 2.5 m^2 of Amenity Area per Dwelling unit shall be provided as indoor and/or outdoor communal Amenity Area(s) on the Site. Where outdoor communal Amenity Area is provided at grade it shall not be located in any required Setback, unless the Setback directly abuts a Site zoned BP and shall be aggregated into areas of not less than 50 m².

- vii. Amenity Area may be provided on rooftops in the form of gardens or patios.
- k. The maximum Floor Area of any Religious Assembly or individual business premises shall not exceed 275 m2, excluding Live Work units.
- I. The following Uses shall be limited to Sites fronting onto Active Streets, shall not be in any free standing structure separate from a structure containing Residential Uses, and shall not be developed above the ground floor: Bars and Neighbourhood Pubs, Convenience Retail Stores, Creation and Production Establishments, General Retail Stores, Health Services, Indoor Participant Recreation Services, Minor Alcohol Sales, Personal Service Shops, Private Clubs, Professional, Financial and Office Support Services, Religious Assembly, Restaurants, Second Hand Stores, and Specialty Food Services.
- m. Where Use Classes, that may in the opinion of the Development Officer, create negative impacts such as noise, light or odours which may be noticeable on adjacent properties or within the same Building, and where the Site containing such Use Classes is directly adjacent to Sites used or zoned for residential activities, the Development Officer may, at the Development Officer's discretion, require that these potential impacts be minimized or negated. This may be achieved through a variety of measures including: Landscaping and screening, which may exceed the requirements of Section 55 of the Zoning Bylaw; noise attenuation measures such as structural soundproofing; and downward direction of all exterior lighting on to the proposed development.
- n. Vehicular-oriented Uses, including but not limited to drive through operations and Accessory drive through pick up services, shall not be permitted in this Zone.
- o. Live Work Units shall only be permitted where they front onto a Primary Active Street or Secondary Active Street, and shall have individual front entrances at grade.
- p. Parking shall comply with Section 54 of this Bylaw. Notwithstanding Section 54 the following regulations apply:
 - i. Stacked Row Housing and Apartment Housing shall meet the Dwelling unit parking space requirements and visitor parking requirements as specified for Transit Oriented Developments (TOD) in Section 54 Schedule 1 (A);

Bylaw 17422 November 16, 2015 Effective Date: December 1, 2015

- Parking for Residential-Related and Commercial Use Classes shall be provided on the basis of 50% of the requirements identified in Section 54 Schedule 1(A);
- iii. Resident Bicycle Parking spaces for Apartment Housing shall be provided in an amount equal to at least 50% of the number of Dwelling units

Edmonton Zoning Bylaw 12800

located on the Site and shall be in a weather protected, well-lit, and secure area; and

- iv. Visitor Bicycle Parking for Residential and Residential-Related Use classes of 20 Dwelling units or more, and all Non-residential Use Classes, shall be provided in an amount equal to at least 10% of the number of Dwelling units located on the Site, to a maximum of 50 Bicycle Parking spaces, with 5 Bicycle Parking spaces being the minimum to be provided. Visitor Bicycle Parking shall be located adjacent to a high-traffic area such as a building entrance.
- q. Vehicular access to Sites from public streets shall be restricted to the abutting Lanes. Where there is no abutting Lane, vehicular access shall be provided from a Secondary Quiet Street. Where there is no abutting Secondary Quiet Street or the Secondary Quiet Street does not provide for vehicle access, vehicular access shall be provided from a Primary Quiet Street. Where there is no Primary Quiet Street or the Primary Street does not provide for vehicle access, then the street access shall be provided from a Secondary Active Street. Street access shall be limited to one shared access point per block face. In no case shall off–street parking be accessed from a Primary Active Street. Where a Site is more than 0.5 ha in size, more than one Site access may be developed, provided that street access shall be limited to one shared access point per block face.
- r. Resident Parking for Apartment Housing and mixed use developments shall be provided in underground parking structures.
- s. Parking for Stacked Row Housing, non-residential Uses, and visitor Parking is permitted at grade and in underground parking structures. Where parking is provided at grade, it shall be located such that it is not seen from the street and is accessed from an abutting Lane or a private on-site road. Surface parking shall not comprise more than 15% of the total site area.
- t. No parking, loading, storage, or trash collection area shall be permitted within any Setback other than the Rear Setback. Loading, storage and trash collection areas shall be screened from view in accordance with the provisions of subsection 55.4 of the Zoning Bylaw. If Parking abuts a Residential Zone or a Lane serving a Residential Zone, parking areas shall be screened in accordance with Section 55.4 of the Zoning Bylaw. Notwithstanding the above, no parking, loading, storage or trash collection shall be permitted within any Site Setback abutting a Site zoned BP.
- Notwithstanding Section 54.4 Schedule 3, only 1 off-street vehicular loading space shall be required for any building. Where the building contains less than 20 Dwelling units, and does not contain any non-residential uses, no off-street vehicular loading space shall be required.
- v. Landscaping shall comply with Section 55 of this Bylaw. In addition to Section 55, landscaping shall be as follows:
 - i. Landscape plans shall be prepared by a professional landscape architect or horticulturalist; and
 - ii. Landscape design shall consider appropriate plant material for horticultural zone 3a.

Bylaw 17973 April 24, 2017

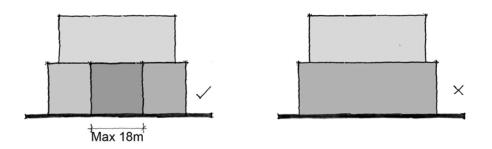
- w. Where any Site has a length or width of 160 m or greater a pedestrian connection shall be provided through the Site, perpendicular to the 160 m or greater length or width. A pedestrian connection is a publicly-accessible private pedestrian corridor, distinct from a public Walkway. The following regulations apply to pedestrian connections:
 - i. The pedestrian connection shall be generally located at the middle of the block and connect to public sidewalks adjacent to the Site;

- ii. The pedestrian connection shall be a minimum 6 m in width and shall incorporate a minimum 2.5 m wide hard surfaced Walkway with soft Landscaping such as shrub planting, ornamental grasses and/or tree planting, and shall include pedestrian scaled lighting. When a width of 10 m or greater is provided for the pedestrian connection, it may be applied towards the required Amenity Area for the Site;
- iii. The facades of ground floor Dwellings abutting the pedestrian connection shall be articulated by a combination of recesses, windows, projections, change in building materials, colours, and/or physical breaks in building mass;
- iv. Ground floor Dwellings abutting the pedestrian connection that do not front onto a public street or a Site zoned BP shall provide an entrance facing the pedestrian connection; and
- v. The owner(s) shall register a Public Access Easement for the pedestrian connection to ensure public access through the Site. Easements shall make the private property owner(s) responsible for maintenance and liability. The areas having Public Access Easements shall be accessible to the public at all times. Such an easement shall be a required condition of a Development Permit.
- x. Row Housing shall only be permitted as part of a comprehensive site development that includes development of two or more different Dwelling types. Comprehensive site development may or may not include nonresidential uses.
- y. Signs shall comply with Schedule 59B of the Zoning Bylaw. Notwithstanding this schedule, the following regulations apply:
 - There shall be no exterior display or advertisement for Live Work Units other than an identification plaque or sign which is a maximum of 20 cm x 30.5 cm in size located on the ground floor building face, where appropriate; and
 - A Comprehensive Sign Design Plan in accordance with the Provisions of Section 59.3 may be required at the discretion of the Development Officer.
- z. Child Care Services fronting onto Quiet Streets shall consider the presence of other Child Care Services Uses within the same block to ensure that the approval of additional Child Care Services Uses does not unduly restrict on-street parking availability.

aa. Professional, Financial and Office Support Services shall not include loan offices.

5. Urban Design Regulations

- a. Where non-residential uses, excluding Live Work Units, are developed fronting onto a public street, not including a Lane, or a Site zoned BP, the following regulations shall apply:
 - i. At least 70% of each individual store Frontage and the flanking side of a store located on a corner shall have clear non reflective glazing on the exterior on the ground floor. Transparency is calculated as a percent of linear metres at 1.5 m above the finished Grade; and
 - ii. Each unit shall have an external entrance at grade that shall be universally accessible.
- b. Building façade(s) abutting a Site zoned BP, or a public street, shall be articulated by a combination of recesses, entrances, windows, projections, change in building materials, colours, or physical breaks in building mass, to create attractive streetscapes and interfaces. A continuous building façade without recess, balcony or other form of articulation shall not exceed 18 m in horizontal direction. The following illustration provides a possible conceptual application of this regulation for interpretive purposes.



c. For any Dwelling fronting a public street or a Site zoned BP, an individually articulated entrance at grade facing the public street or Site zoned BP shall be provided. In addition, features such as porches, stoops, landscaped terraces, pedestrian lighting and patios, decks or gardens shall be provided. Where a Dwelling abuts both a public street and a Site zoned BP, the entrance shall face the Site zoned BP.

Bylaw 17727 August 22, 2016 Bylaw 17973 April 24, 2017

- d. Where any part of a Dwelling unit abuts a Site zoned BP, a public Walkway or an at-grade Amenity Area, a maximum 1.2 m high Fence or landscaped buffer shall be provided along the property line to delineate the division between public and private space. Openings or gates shall be provided to ensure connectivity between public and private space.
- e. All mechanical equipment, except solar panels, on a roof of any building shall be concealed from view from the abutting public streets by screening in a manner compatible with the architectural character of the building, or concealed by incorporating it within the building.

- f. The roof design of a building may include a combination of Green Roofs, solar panels, and/or Amenity Area for residents of the building.
- g. Decorative and security lighting shall be designed and finished in a manner consistent with the architectural theme of the development and will be provided to ensure a well-lit environment for pedestrians, and to accentuate architectural elements and public art.
- h. Exterior lighting associated with the development shall be designed, located or screened so as to reduce impacts on adjacent off-Site residential units.

997.10 (BMR) Blatchford MEDIUM RISE RESIDENTIAL ZONE

1. General Purpose

The purpose of this Zone is to provide for medium rise residential development, with the potential for limited ground floor commercial, office and service Uses along Active Streets, developed in a manner sensitive to the street environment and adjacent residential areas.

2. Permitted Uses

- a. Apartment Housing
- b. Bars and Neighbourhood Pubs, for less than 100 occupants and 120 m² of Public Space
- c. Child Care Services
- d. Convenience Retail Stores
- e. Creation and Production Establishments
- f. General Retail Stores
- g. Health Services
- h. Indoor Participant Recreation Services
- i. Live Work Units
- j. Minor Alcohol Sales
- k. Minor Home Based Businesses
- I. Non-accessory Parking, limited to underground parking structures
- m. Personal Service Shops
- n. Private Clubs
- o. Professional, Financial and Office Support Services
- p. Religious Assembly
- q. Second Hand Stores
- r. Specialty Food Services, for less than 100 Occupants and 120 m² of Public Space
- s. Residential Sales Centres
- t. Restaurants, for less than 100 Occupants and 120 m² of Public Space

Bylaw 17901 March 6, 2017

- u. Urban Gardens
- v. Fascia On-premises Signs
- w. Projecting On-premises Signs

3. Discretionary Uses

a. Major Home Based Businesses

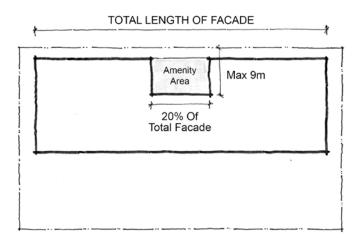
Bylaw 17901 March 6, 2017

- b. Urban Outdoor Farms
- c. Temporary On-premises Signs

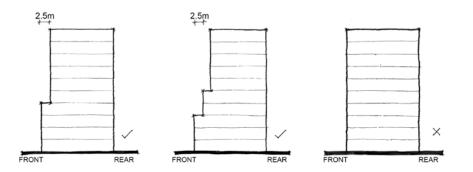
4. Development Regulations

- a. The maximum Density shall be 425 Dwellings/ha.
- b. The minimum Site Area shall be 875 m2.
- c. Height shall be a minimum of 21 m and a maximum of 39 m.
- d. The minimum Site Width shall be 25 m.
- e. The minimum Site Depth shall be 35 m.
- f. The maximum Site Coverage shall be 65%.
- g. Site Setbacks shall be as follows:
 - i. All Sites shall provide a minimum 2 m setback from Sites zoned BP.

- ii. All Sites shall provide a minimum 2 m, and maximum 3 m, setback from public Walkways.
- iii. The Front Setback shall be:
 - A. For Apartment Housing, a minimum of 2 m and a maximum of 3 m;
 - B. For Mixed Use Apartment Housing where the Front Lot Line abuts a Secondary Active, Primary Quiet or Secondary Active Street, a minimum of 2 m and a maximum of 3 m; and
 - C. For Mixed Use Apartment Housing where the Front Lot Line abuts a Primary Active Street, a minimum of 0 m and a maximum of 3 m, excepting that a Front Setback may be increased up to a maximum of 9 m where a communal outdoor Amenity Area or a Public Amenity Space is provided within the Setback area. The portion of the building which is Setback shall be a maximum of 20% of the total length of the building façade. The following graphic representation provides a possible conceptual application of this regulation for interpretive purposes;



- iv. The minimum Rear Setback shall be:
 - A. 2 m for Rear Yards that abut a public roadway, including a Lane; and
 - B. 1 m per 4 m increment of building Height or portion thereof, with a minimum 6 m, where Rear Yards do not abut a public roadway.
- v. The minimum Side Setback shall be 1 m per 4 m increment of building Height or portion thereof, up to a maximum of 4 m.
- h. For the purposes of determining Side and Rear Lot Lines, the Front Lot Line shall be the Lot Line abutting a Primary Active Street. Where the Lot does not abut a Primary Active Street, the Front Lot Line shall be the Lot Line abutting a Secondary Active Street.
- i. All buildings shall include a podium base. The podium of the building shall be a minimum Height of 6 m up to a maximum of 14 m. The portion of the building located above the podium shall Stepback a minimum of 2.5 m on all sides excepting that side directly abutting a Lane. The following illustration provides a possible conceptual application of this regulation for interpretive purposes.



- j. Separation Space shall be provided in accordance with Section 48 of the Zoning Bylaw except that it shall not be required:
 - i. for the podium portion of a building, as defined in 997.10.4(i);

- ii. in the case of Dwellings on separate Sites, where each development complies with the minimum Side Setback requirements for each Dwelling and when the side walls of abutting buildings face each other and habitable windows are not located directly opposite each other, such that privacy is not impacted ; and
- iii. in the case of Dwellings on the same Site, where the separation distance between Dwellings is at least equal to the total minimum Side Setback requirements for both Dwellings and when the side walls of abutting buildings face each other and habitable windows are not located directly opposite each other, such that privacy is not impacted.
- k. Amenity Areas
 - i. Notwithstanding Section 47 of this Zoning Bylaw, where Private Outdoor Amenity Area is provided the minimum dimension shall be 2 m.
 - Where a Dwelling has an individual external access at grade, and no communal outdoor Amenity Area is provided on the Site, a minimum of 30 m2 of Private Outdoor Amenity Area shall be provided. This Private Outdoor Amenity Area may be provided in the Front Yard where the minimum depth of the Front Yard is 2 m.
 - iii. Where a Dwelling has an individual external access at grade, and outdoor communal Amenity Area is provided on the Site, a minimum of 15 m2 of Private Outdoor Amenity Area shall be provided. This Private Outdoor Amenity Area may be provided in the Front Yard where the minimum depth of the Front Yard is 2 m.
 - iv. For Dwellings located above the ground Storey of a building a minimum Amenity Area of 7.5 m2 per Dwelling unit on the Site shall be provided.
 - v. Except for developments which contain less than 20 Dwelling units, a minimum of 2.5 m2 of Amenity Area per Dwelling unit shall be provided as outdoor communal Amenity Area which shall not be located in any required Setback unless the Setback directly abuts a Site zoned BP and shall be aggregated into areas of not less than 50 m2.
 - vi. Notwithstanding the above, where an Apartment Building contains 20 or more Dwelling units and has commercial uses located on the ground floor, except for Live Work Units, a minimum of 2.5 m2 of Amenity Area per Dwelling unit shall be provided as indoor and/or outdoor communal Amenity Area(s) on the Site. Where outdoor communal Amenity Area is provided at grade it shall not be located in any required Setback, unless the Setback directly abuts a Site zoned BP, and shall be aggregated into areas of not less than 50 m2.
 - vii. Amenity Area may be provided on rooftops in the form of gardens or patios.
- I. The maximum Floor Area of any Religious Assembly or individual business premises shall not exceed 275 m2, excluding Live Work units.
- m. The following Uses shall not be in any free standing structure separate from a structure containing Residential Uses, and shall not be developed above the ground floor: Bars and Neighbourhood Pubs, Child Care Services, Convenience Retail Stores, Creation and Production Establishments, General Retail Stores, Health Services, Indoor Participant Recreation Services, Minor

Alcohol Sales, Personal Service Shops, Private Clubs, Professional, Financial and Office Support Services, Restaurants, Religious Assembly, Second Hand Stores, and Specialty Food Services.

- n. Where Use Classes, that may in the opinion of the Development Officer, create negative impacts such as noise, light or odours which may be noticeable on adjacent properties or within the same Building, and where the Site containing such Use Classes is directly adjacent to Sites used or zoned for residential activities, the Development Officer may, at the Development Officer's discretion, require that these potential impacts be minimized or negated. This may be achieved through a variety of measures including: Landscaping and screening, which may exceed the requirements of Section 55 of the Zoning Bylaw; noise attenuation measures such as structural soundproofing; and downward direction of all exterior lighting on to the proposed development.
- o. Vehicular-oriented Uses, including but not limited to drive through operations and Accessory drive through pick up services, shall not be permitted in this Zone.
- p. Live Work Units shall only be permitted where they front onto a Primary Active Street or Secondary Active Street, and shall have individual front entrances at grade.
- q. Parking shall comply with Section 54 of the Zoning Bylaw. Notwithstanding Section 54 the following regulations apply:
 - i. Apartment Housing shall meet the Dwelling unit parking space requirements and visitor parking requirements as specified for Transit Oriented Developments (TOD) in Section 54 Schedule 1 (A); \

Bylaw 17422 November 16, 2015 Effective Date: December 1, 2015

- Parking for Residential-Related and Commercial Use Classes shall be provided on the basis of 50% of the requirements identified in Section 54 Schedule 1(A);
- iii. Resident Bicycle Parking spaces for Apartment Housing shall be provided in an amount equal to at least 50% of the number of Dwelling units located on the Site and shall be in a weather protected, well-lit, and secure area; and
- r. Visitor Bicycle Parking for Residential and Residential-Related Use classes shall be provided in an amount equal to at least 10% of the number of Dwelling units located on the Site, to a maximum of 50 Bicycle Parking spaces, with 5 Bicycle Parking spaces being the minimum to be provided. Visitor Bicycle Parking shall be located adjacent to a high-traffic area such as a building entrance.
- s. Vehicular access to Sites from public streets shall be restricted to the abutting Lanes. Where there is no abutting Lane, vehicular access shall be provided from a Secondary Quiet Street. Where there is no Secondary Quiet Street or the Secondary Quiet Street does not provide for vehicle access, then the street access shall be provided from a Primary Quiet Street. Where there is no Primary Quiet Street or the Primary Quiet Street does not provide for vehicle access, then the street access shall be provided from a Primary Quiet Street does not provide for vehicle access, then the street access shall be provided from a Secondary Active

Street. Street access shall be limited to one shared access point per block face. In no case shall off-street parking be accessed from a Primary Active Street. Where a Site is more than 0.5 ha in size, more than one Site access may be developed, provided that street access shall be limited to one shared access point per block face.

- t. Resident Parking for Apartment Housing and mixed use developments shall be provided in underground parking structures.
- u. Parking for non-residential Uses and visitor Parking is permitted at grade and in underground parking structures. Where parking is provided at grade, it shall be located such that it is not seen from the street and is accessed from an abutting Lane or a private on-site road. Surface parking shall not comprise more than 15% of the total site area.
- No parking, loading, storage, or trash collection area shall be permitted within any Setback other than the Rear Setback. Loading, storage and trash collection areas shall be screened from view in accordance with the provisions of subsection 55.4 of the Zoning Bylaw. If Parking abuts a Residential Zone or a Lane serving a Residential Zone, parking areas shall be screened in accordance with the provisions of subsection 55.4 of the Zoning Bylaw. Notwithstanding the above, no parking, loading, storage or trash collection shall be permitted within any Site Setback abutting a Site zoned BP.
- w. Notwithstanding Section 54.4 Schedule 3, only 1 off-street vehicular loading space shall be required for any building.
- x. Landscaping shall comply with Section 55 of this Bylaw. In addition to Section 55, landscaping shall be as follows:
 - i. Landscape plans shall be prepared by a professional landscape architect or horticulturalist; and
 - ii. Landscape design shall consider appropriate plant material for horticultural zone 3a.

Bylaw 17973 April 24, 2017

- y. Where any Site has a length or width of 160 m or greater a pedestrian connection shall be provided through the Site, perpendicular to the 160 m or greater length or width. A pedestrian connection is a publicly-accessible private pedestrian corridor, distinct from a public Walkway. The following regulations apply to pedestrian connections: walk
 - i. The pedestrian connection shall be generally located at the middle of the block and connect to public sidewalks adjacent to the Site;

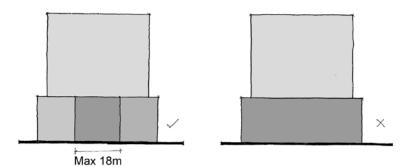
- ii. The pedestrian connection shall be a minimum 6 m in width and shall incorporate a minimum 2.5 m wide hard surfaced Walkway with soft Landscaping such as shrub planting, ornamental grasses and/or tree planting, and shall include pedestrian scaled lighting. When a width of 10 m or greater is provided for the pedestrian connection, it may be applied towards the required Amenity Area for the Site;
- iii. The facades of ground floor Dwellings abutting the pedestrian connection shall be articulated by a combination of recesses, windows, projections,

change in building materials, colours, and/or physical breaks in building mass;

- iv. Ground floor Dwellings abutting the pedestrian connection that do not front onto a public street or a Site zoned BP shall provide an entrance facing the pedestrian connection; and
- v. The owner(s) shall register a Public Access Easement for the pedestrian connection to ensure public access through the Site. Easements shall ensure the owner(s) are responsible for maintenance and liability. The areas having Public Access Easements shall be accessible to the public at all times. Such an easement shall be a required condition of a Development Permit.
- z. Signs shall comply with Schedule 59B of the Zoning Bylaw. Notwithstanding this schedule, the following regulations apply:
 - There shall be no exterior display or advertisement for Live Work Units other than an identification plaque or sign which is a maximum of 20 cm x 30.5 cm in size located on the ground floor building face, where appropriate; and
 - A Comprehensive Sign Design Plan in accordance with the Provisions of Section 59.3 may be required at the discretion of the Development Officer.
- aa. Professional, Financial and Office Support Services shall not include loan offices.

5. Urban Design Regulations

- a. Where non-residential uses, excluding Live Work Units, are developed fronting onto a public street, not including a Lane, or a Site zoned BP, the following regulations shall apply:
 - i. At least 70% of each individual store Frontage and the flanking side of a store located on a corner shall have clear non reflective glazing on the exterior on the ground floor. Transparency is calculated as a percent of linear metres at 1.5 m above the finished Grade; and
 - ii. Each unit shall have an external entrance at grade that shall be universally accessible.
- b. Building façade(s) abutting a Site zoned BP, or a public street shall be articulated by a combination of recesses, windows, projections, change in building materials, colours, or physical breaks in building mass, to create attractive streetscapes and interfaces. A continuous building façade without recess, balcony or other form of articulation shall not exceed 18 m in horizontal direction. The following illustration provides a possible conceptual application of this regulation for interpretive purposes.



c. For any Dwelling fronting a public street or a Site zoned BP, an individually articulated entrance at grade facing the public street or Site zoned BP shall be provided. In addition, features such as porches, stoops, landscaped terraces, pedestrian lighting and patios, decks or gardens shall be provided. Where a Dwelling abuts both a public street and a Site zoned BP, the entrance shall face the Site zoned BP.

Bylaw 17727 August 22, 2016 Bylaw 17973 April 24, 2017

- d. Where any part of a Dwelling unit abuts a Site zoned BP, a public Walkway or an at-grade Amenity Area, a maximum 1.2 m high fence or landscaped buffer shall be provided along the property line to delineate the division between public and private space. Openings or gates shall be provided to ensure connectivity between public and private space.
- e. Buildings located at the intersection of two Active Streets shall provide courtyards / plaza, major entryways or distinctive architectural features consistent with the style of the building or influences on the other corners of the intersection to enhance pedestrian circulation and, where applicable, enhance axial views.
- f. All mechanical equipment, except solar panels, on a roof of any building shall be concealed from view from the abutting public streets by screening in a manner compatible with the architectural character of the building, or concealed by incorporating it within the building.
- g. The roof design of a building may include a combination of Green Roofs, solar panels, and/or Amenity Area for residents of the building.
- h. Decorative and security lighting shall be designed and finished in a manner consistent with the architectural theme of the development and will be provided to ensure a well-lit environment for pedestrians, and to accentuate architectural elements and public art.
- i. Exterior lighting associated with the development shall be designed, located or screened so as to reduce impacts on adjacent off-Site residential units.

997.11 Blatchford Environmental Overlay

1. General Purpose

The purpose of this Overlay is to identify areas within the Blatchford Neighbourhood

that require environmental testing and potential remediation due to the former City Centre Airport operations, so that prior to development approval a site is suitable for its intended use.

2. Application

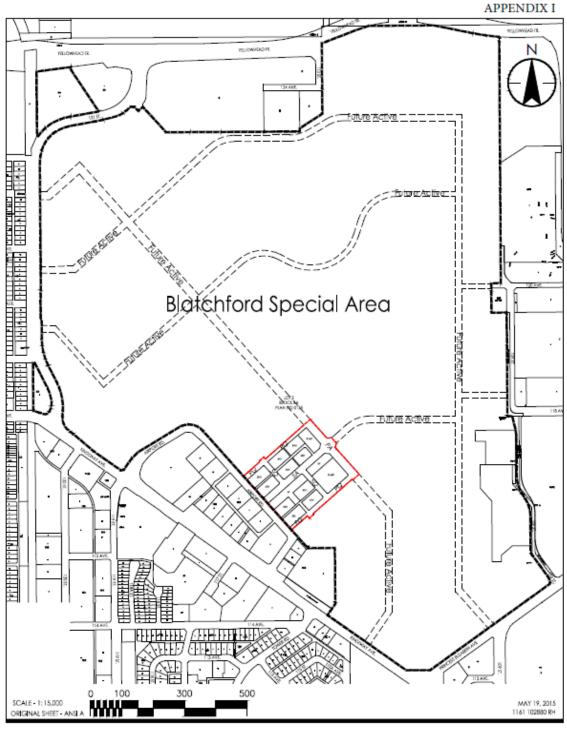
This Overlay applies to lands included within the Blatchford Environmental Overlay boundary as shown in Appendix II.

3. Development Regulations

- a. Any areas that are included as part of a land development application, and are identified on the Environmental Overlay Map as areas requiring environmental testing and potential remediation, are subject to remediation measures where necessary, as identified through an Environmental Site Assessment process to the satisfaction of the City of Edmonton's Environmental and Energy Coordination Unit.
- b. Completion of any remediation measures for the subject lands, to the satisfaction of the City of Edmonton's Environmental and Energy Coordination Unit, is required as:
 - i. a condition of subdivision approval, to be completed prior to endorsement of the final plan; or
 - ii. a condition of Development Permit approval, prior to the release of drawings for Building Permit review

whichever occurs first.

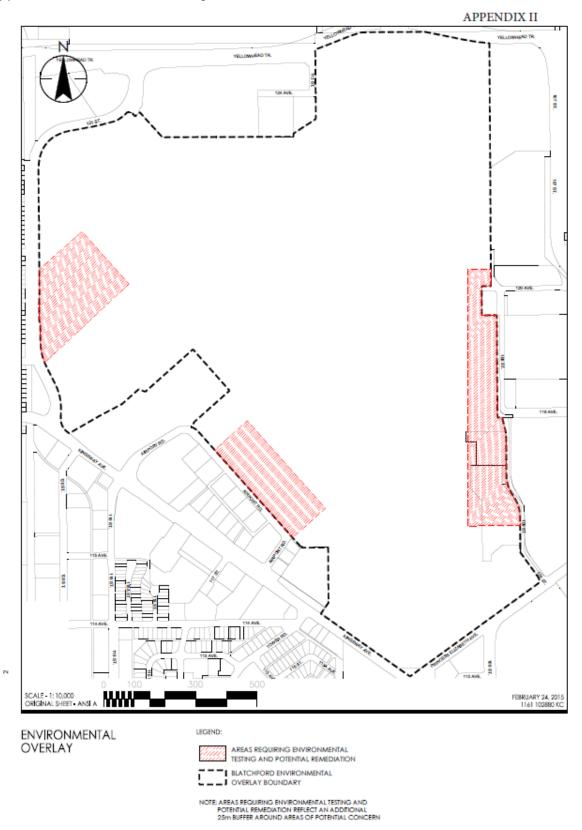
Special Area Blatchford Appendix I to Section 997 of Bylaw 12800



Blatchford Special Area

- LEGEND
- Blatchford Special Area Boundary
- PA- PrimaryActive Street
- SA- SecondaryActive Street PQ- Primary Quiet Street
- SQ Secondary Quiet Street

Blatchford Environmental Overlay Appendix II to Section 997 of Bylaw 12800



Bylaw 17875 February 22, 2017

998. Special Area Stillwater

998.1 General Purpose

The purpose of this zone is to designate a portion of Stillwater, as shown on Appendix I of this Section, as a Special Area and to adopt appropriate land use regulations to achieve the development objectives of the Stillwater Neighbourhood Structure Plan.

998.2 Application

The designation, location, and boundaries of each Land Use Zone created through Section 998 shall apply as indicated on Appendix I to this Section.

998.3 Zones Created by Special Area Provisions

Zones, as contained in Section 998, have been created in conformance with Section 900 of the Edmonton Zoning Bylaw.

- 998.4 (SLD) Stillwater Low Density Residential Zone
- 998.5 (SRH) Stillwater Row Housing Zone
- 998.6 (SRA) Stillwater Rear Attached Row Housing Zone

Appendix I - Special Area Stillwater

998.4 (SLD) STILLWATER LOW DENSITY RESIDENTIAL ZONE

1. General Purpose

The purpose of this Zone is to provide for Single and Semi-detached Housing with attached and detached Garages on shallow Lots, efficiently utilizing undeveloped suburban land.

2. Permitted Uses

- a. Limited Group Homes
- b. Minor Home Based Business
- c. Secondary Suites
- d. Semi-detached Housing
- e. Single Detached Housing
- f. Fascia On-premises Signs
- g. Urban Gardens

3. Discretionary Uses

- a. Child Care Services
- b. Community Recreation Services
- c. Garage Suites
- d. Garden Suites
- e. Group Homes
- f. Lodging Houses
- g. Major Home Based Business
- h. Publicly Accessible Private Park
- i. Residential Sales Centre
- j. Freestanding On-premises Signs
- k. Temporary On-premises Signs
- I. Urban Outdoor Farms

4. Development Regulations for Permitted and Discretionary Uses

- a. Single Detached Housing with front drive access shall herein be referred to as "Single Detached front drive Dwelling".
- b. Single Detached Housing with detached Garage and Lane access shall herein be referred to as "Single Detached detached Garage and Lane access Dwelling".
- c. Single Detached Housing with attached Garage Lane access shall herein be referred to as "Single Detached attached Garage Lane access Dwelling".
- d. Semi-detached Housing with front drive and detached Garage Lane access shall herein be referred to as "Semi-detached front drive and detached Garage Lane access Dwelling".
- e. Semi-detached Housing with attached Garage Lane access shall herein be referred to as "Semi-detached attached Garage Lane access Dwelling".

f. The minimum Site Area per Dwelling shall be in accordance with Table 998.4(f) as follows:

Table 998.4(f) - Minimum Site Area			
Single Detached - front drive Dwelling	225 m²		
Single Detached - detached Garage and Lane access Dwelling	212 m²		
Single Detached - attached Garage Lane access Dwelling	171 m²		
Semi-detached - front drive and detached Garage Lane access Dwelling	187 m²		
Semi-detached - attached Garage Lane access Dwelling	142 m²		

g. The minimum Site Width per Dwelling shall be in accordance with Table 998.4(g) as follows:

Table 998.4(g) - Minimum Site Width			
Single Detached - front drive Dwelling	9.0 m		
Single Detached - detached Garage and Lane access Dwelling	8.5 m		
Single Detached - attached Garage Lane access Dwelling	9.0 m		
Semi-detached - front drive and detached Garage Lane access Dwelling	7.5 m		
Semi-detached - attached Garage Lane access Dwelling	m		

h. The minimum Site Depth per Dwelling shall be in accordance with Table 998.4(h) as follows:

Table 998.4(h) - Minimum Site Depth			
Single Detached - front drive Dwelling	25.0 m		
Single Detached - front drive Dwelling where minimum Lot Width is 9.14	22.0 m		
m			
Single Detached - detached Garage and Lane access Dwelling	25.0 m		
Single Detached - attached Garage Lane access Dwelling	19.0 m		
Semi-detached - front drive and detached Garage Lane access Dwelling	25.0 m		
Semi-detached - attached Garage Lane access Dwelling	19.0 m		

i. The maximum total Site Coverage shall be in accordance with Table 998.4(i) as follows:

Table 998.4(i) - Maximum Total Site Coverage			
Single Detached - front drive Dwelling	60%		
Single Detached - detached Garage and Lane access Dwelling	57%		
Single Detached - attached Garage Lane access Dwelling	67.5%		
Semi-detached - front drive and detached Garage Lane access Dwelling	60%		
Semi-detached - attached Garage Lane access Dwelling	72%		

- j. The maximum Height shall not exceed 11.0 m.
- k. For Single Detached front drive Dwelling and Semi-Detached front drive Dwelling, the following Front Setbacks shall apply:
 - i. The minimum Front Setback shall be 5.5 m to the front of the Garage; and

Bylaw 17973 April 24, 2017

ii. The minimum Front Setback shall be 4.0 m to the front of the Dwelling where no landscaped boulevard is provided and 3.5 m to the front of the Dwelling where a landscaped boulevard strip between the curb and the Walkway of the cross section at the front of the Lot is provided.

Bylaw 17973 April 24, 2017

- I. For all Lane access Dwelling developments, the minimum Front Setback shall be 4.0 m to the front of the Dwelling where no landscaped boulevard is provided and 3.5 m to the front of the Dwelling where a landscaped boulevard strip between the curb and the Walkway of the cross section at the front of the Lot is provided.
- m. The minimum Front Setback shall be 5.5 m to the front of the Garage, where a Garage faces a public roadway other than a Lane.

- n. The minimum Front Setback shall be 4.0 m to the front of the Dwelling where no landscaped boulevard is provided and 3.5 m to the front of the Dwelling where a landscaped boulevard strip between the curb and the Walkway of the cross section at the front of the Lot is provided.
- o. Notwithstanding Section 44(1)(a) of the Zoning Bylaw and Section 4(k)(i) of this Zone, an Enclosed or Unenclosed Front Porch or balcony, with or without foundation, may encroach into the Front Setback a maximum of 1.5 m and may encroach into the Corner Lot Side setback a maximum of 1.5 m. Porch footings, unfounded steps, and eaves may encroach beyond the Front Porch providing they are setback at least 0.4 m from the Lot line and do not extend over a registered utility easement.
- p. The minimum Rear Setback for both Single Detached and Semi-detached Housing shall be 6.0 m where there is front drive access and 1.1 m for Lane access where a rear attached or detached Garage is provided.
- q. Where Single Detached attached Garage Lane access Dwelling and Semi-detached attached Garage Lane access Dwelling are proposed, a stepback of 2.1 m shall be provided from the rear property line for the second Storey.
- r. The minimum Side Setback shall be in accordance with Table 998.4(p) Minimum Side Setback as follows:

Table 998.4(p) - Minimum Side Setback				
	Side 1	Side 2	Corner	
Single Detached	1.2 m	0.6 m	2.5 m	
Semi-detached Housing (for end units)	1.2 m	n/a	2.5 m	

- s. Notwithstanding Section 4(p) of this Zone, one Side Setback may be reduced to less than 1.2 m provided the Side Setback on the adjacent Lot abutting the reduced Setback is a minimum of 1.2 m.
- t. The minimum Side Setback to the corner cut for Corner Lots shall be 0.3 m, as shown in the foll



- u. For Side Setbacks that are less than 1.2 m in width, the following shall apply:
 - i. A private maintenance easement a minimum of 0.6 m in width shall be provided and registered on each title of land to ensure adequate access to the easement area for maintenance of the adjacent property;
 - ii. Notwithstanding Section 44(2)(a) of the Zoning Bylaw, eaves shall be setback a minimum of 0.30 m from the property line;
 - iii. Fences, walls and gates shall not be permitted within the Side Yard, except where the Side Yard Abuts a public roadway other than a Lane.
- v. One Side Setback may be reduced to 0 m where:
 - i. The Side Setback on the adjacent Lot abutting the Zero Lot Line Development is a minimum of 1.5 m;
 - ii. All roof leaders from the Dwelling are connected to the individual storm sewer service for each Lot;
 - iii. All roof leaders from Accessory Buildings are connected to the storm sewer service or directed to drain directly to an adjacent Lane;
 - iv. No roof leader discharge shall be directed to the maintenance easement; and
 - v. The owner of a Lot within a development proposed for the Zero Lot Line Development and the owner of the adjacent Lot shall register, on titles for all adjacent Lots, a 1.5 m private maintenance easement that provides for:
 - A. A 0.30 m eave encroachment easement with the requirement that the eaves must not be closer than 0.90 m to the eaves of the building on an adjacent parcel;
 - B. A 0.60 m footing encroachment easement;
 - C. Permission to access the easement area for maintenance of both properties.
 - vi. The owner of the Site proposed for a Zero Lot Line Development of Single Detached Housing, the owner of the Site proposed for the Zero Lot Line Development shall register on all titles within the Zero Lot Line development as well as all titles on the adjacent Site, a restrictive covenant and easement that:
 - A. Requires a drainage swale constructed to City of Edmonton Design and Construction Standards; and
 - B. Provides for the protection of drainage of the Site, including the right for water to flow across Lots and the requirement not to inhibit the flow of water across Lots.
 - vii. The owner of the Site proposed for Zero Lot Line Development shall register utility easement(s) on all abutting Lots that ensure adequate access for utility maintenance.
 - viii. The Side Setback for a Garage in a Zero Lot Line Development may only be reduced to zero where:
 - A. A 1.5 m private maintenance easement identical to that registered for the principal building is provided;
 - B. All roof leaders from Accessory Buildings are connected to the individual storm sewer service for each Lot or directed to drain directly to an adjacent Lane; and
 - C. No roof leader discharge shall be directed to the maintenance easement.

- w. Except where Semi-detached Housing, Secondary Suites, Garage Suites and Garden Suites are allowed in this Zone, and may thereby constitute two Dwellings on a Lot, a maximum of one Dwelling per Lot shall be allowed.
- x. Signs shall be in accordance with Schedule 59A of the Zoning Bylaw.
- y. Notwithstanding Section 48 of the Zoning Bylaw, Separation Space shall not be required.
- z. Notwithstanding Section 54 of the Zoning Bylaw, Single Detached and Semi-detached Housing shall provide a minimum of two parking spaces per dwelling unit. Parking spaces may be provided within a Garage and/or Driveway and may be provided as Tandem Parking.
- aa. A minimum Private Outdoor Amenity Area of 30 m² per principal Dwelling shall be provided and designated on the Site plan. Neither the width nor length of the Private Amenity Area shall be less than 3.0 m. The Private Outdoor Amenity Area may be located within a required Yard, and shall be permanently retained as open space, unencumbered by an Accessory Building or future additions.
- bb. Notwithstanding Section 47.3 of the Zoning Bylaw, screening of Private Outdoor Amenity Areas shall not be required where adjacent to a Lane or open space.
- cc. Limited Group Homes and Group Homes shall comply with Section 96 of the Zoning Bylaw.
- dd. Lodging Houses shall comply with Sections 76 and 96 of the Zoning Bylaw.
- ee. Urban Gardens shall comply with Section 98 of the Zoning Bylaw.

5. Additional Development Regulations for Discretionary Uses

- a. Child Care Services, Group Homes, Limited Group Homes, and Lodging Houses shall only be permitted when designed as an integral component of the built form for Single Detached Housing or Semi-detached Housing.
- b. A Publicly Accessible Private Park shall only occur where developed as part of a Residential Sales Centre Use or Community Recreation Service Use on the same Lot.
- c. Except where modified through the regulations in this Zone, Residential Sales Centres shall be developed in accordance with Section 82 of the Zoning Bylaw.
- d. The following regulations shall apply to Residential Sales Centres:
 - i. Residential Sales Centres may be located within a temporary structure.
 - ii. Where a temporary Residential Sales Centre is located, an accessory parking lot may be provided. The accessory parking lot shall be:
 - A. Located within the same or Abutting parcel;
 - B. Hardsurfaced; and
 - C. Temporary and must be removed once the Residential Sales Centre is no longer in operation.
 - iii. Residential Sales Centres may be built on temporary or permanent foundations.
 - iv. Residential Sales Centres may be permitted to remain for a period of up to 15 years. Additional extensions may be permitted at the discretion of the Development Officer.

- v. Notwithstanding Section 82(2)(b) of the Zoning Bylaw, the maximum Height of a temporary Residential Sales Centre shall not exceed 10.0 m.
- vi. Urban Outdoor Farms shall comply with Section 98 of the Zoning Bylaw.

998.5 (SRH) Stillwater Row Housing Zone

1. General Purpose

The purpose of this Zone is to provide for medium density residential development, in a variety of different forms of Row Housing with attached and detached Garages. This Zone is generally intended for Sites located in close proximity to open space amenity.

2. Permitted Uses

- a. Limited Group Homes
- b. Minor Home Based Business
- c. Row Housing
- d. Semi-detached Housing
- e. Fascia On-premises Signs
- f. Urban Gardens

3. Discretionary Uses

- a. Child Care Services
- b. Garage Suites
- c. Garden Suites
- d. Group Homes
- e. Lodging Houses
- f. Major Home Based Business
- g. Residential Sales Centre
- h. Secondary Suites
- i. Single Detached Housing
- j. Freestanding On-premises Signs
- k. Temporary On-premises Signs
- I. Urban Outdoor Farms

4. Development Regulations for Permitted and Discretionary Uses

a. The minimum Site Area per Dwelling shall be in accordance with Table 998.5(a) as follows:

Table 998.5(a) - Minimum Site Area		
Row Housing - front drive access Dwelling	132 m²	
Row Housing - front drive access Dwelling, Corner Lot 164		
Row Housing - Lane access Dwelling60 m²		
Row Housing - Lane access Dwelling, Corner Lot	79 m²	

b. The minimum Site Width per Dwelling shall be in accordance with Table 998.5(b) as follows:

Table 998.5(b) - Minimum Site Width		
Row Housing - front drive access Dwelling	5.4 m	
Row Housing - front drive access Dwelling, Corner Lot	6.7 m	
Row Housing - Lane access Dwelling	4.2 m	
Row Housing - Lane access Dwelling, Corner Lot	5.5 m	

c. The minimum Site Depth per Dwelling shall be in accordance with Table 998.5(c) as follows:

Table 998.5(c) - Minimum Site Depth			
Row Housing - front drive access Dwelling	24.5 m		
Row Housing - Lane access Dwelling	14.5 m		

d. The maximum total Site Coverage shall be in accordance with Table 998.5 (d) as follows:

Table 998.5(d) - Maximum Total Site Coverage				
Site Coverage - Individual Units	(i) Principal Dwelling /Building	(ii) Accessory building	(iii) Principal building with attached Garage or where parking is provided below Grade	
(A) Row Housing - front drive access Dwelling - Internal Unit	n/a	6%	65%	
(B) Row Housing - front drive access Dwelling - End Unit	n/a	6%	55%	
(C) Row Housing - front drive access Dwelling - Corner Unit	n/a	6%	50%	
(D) Row Housing - Lane access Dwelling - Internal Unit	55%	28%	90%	
(E) Row Housing - Lane access Dwelling - End Unit	45%	25%	75%	
(F) Row Housing - Lane access Dwelling - Corner Unit	40%	22%	72%	

- e. The maximum Height shall not exceed 13.5 m.
- f. For Single Detached front drive Dwelling and Semi-Detached front drive Dwelling, the following Front Setbacks shall apply:
 - i. The minimum Front Setback shall be 5.5 m to the front of the Garage; and

Bylaw 17973 April 24, 2017


ii. The minimum Front Setback shall be 4.0 m to the front of the Dwelling where no landscaped boulevard is provided and 3.5 m to the front of the Dwelling where a landscaped boulevard strip between the curb and the Walkway of the cross section at the front of the Lot is provided.

Edmonton Zoning Bylaw 12800

Bylaw 17973 April 24, 2017

g. For all Lane access Dwelling developments, the minimum Front Setback shall be 4.0 m to the front of the Dwelling where no landscaped boulevard is provided and 3.5 m to the front of the Dwelling where a landscaped boulevard strip between the curb and the Walkway of the cross section at the front of the Lot is provided. The minimum Front Setback shall be 5.5 m to the front of the Garage.

- h. The minimum Front Setback shall be 4.0 m to the front of the Dwelling where no landscaped boulevard is provided and 3.5 m to the front of the Dwelling where a landscaped boulevard strip between the curb and the Walkway of the cross section at the front of the Lot is provided.
- i. Notwithstanding Section 44(1)(a) of the Zoning Bylaw and Section 4(f)(i) of this Zone, an Enclosed or Unenclosed Front Porch or balcony, with or without foundation, may encroach into the Front Setback a maximum of 1.5 m and may encroach into the Corner Lot Side setback a maximum of 1.5 m. Porch footings, unfounded steps, and eaves may encroach beyond the Front Porch providing they are setback at least 0.4 m from the Lot line and do not extend over a registered utility easement.
- j. The minimum Rear Setback shall be 6.0 m where there is front drive access and 1.1 m for Lane access where a rear attached or detached garage is provided.
- k. The minimum Side Setback shall be 1.2 m for end units and 2.5 m where the Side Yard abuts a flanking public roadway other than a Lane.
 - i. The flanking side of the Principle Building shall not be a Blank Wall, and may be articulated through architectural elements such as recesses or projections, including but not limited to windows, a side entrance, a porch or other architectural elements that would be compatible with adjacent development.
- I. The minimum Side Setback to the corner cut for Corner Lots shall be 0.3 m, as shown in the following illustration:



- m. Notwithstanding Section 54 in the Zoning Bylaw, a minimum of two parking spaces per Dwelling unit shall be provided. Parking spaces may be provided within a Garage and/or Driveway and may be provided as Tandem Parking. Visitor parking shall not be required.
- n. A mutual Garage may be constructed on the common property line, to the satisfaction of the Development Officer.
- o. All roof leaders from the Dwellings are connected to the individual storm sewer service for each Lot.

- p. All roof leaders from Accessory buildings are connected to the individual storm sewer service for each Lot or directed to drain directly to an adjacent Lane.
- Maintenance and/or drainage and utility easement(s) may be required between
 Abutting buildings and/or through private Yards of one or more Dwellings to ensure adequate access for property, drainage and utility maintenance.
- r. Except where modified through the regulations in this Zone, Single Detached Housing and Semi-detached Housing shall be developed in accordance with the provisions of the (SLD) Stillwater Low Density Residential Zone.
- s. Signs shall be in accordance with Schedule 59A in the Zoning Bylaw.
- t. Limited Group Homes, Group Homes, and Lodging Houses shall comply with Section 96.
- u. Each Dwelling unit within Semi-detached Housing and Row Housing shall be individually defined through a combination of architectural features that may include variations in the rooflines, projection or recession of the façade, porches or entrance features, building materials, or other treatments.
- v. On Corner Sites the facades of a principal building Abutting the Front Lot Line and the flanking Side Lot Line shall use consistent building materials and architectural features, and shall include features such as windows, doors, and porches.
- w. Row Housing shall not repeat the same architectural features more than six times on a block face.
- x. Site design for Row Housing developments consisting of six or more attached Dwellings should include entry transition features such as but not limited to steps, decorative fences, gates, hedges, low walls and/or planting beds in the Front Yard.
- y. Each Dwelling that has direct access to Grade shall have an entrance door or entrance feature facing a public roadway, other than a Lane. On Corner Sites, the entrance door or entrance feature may face either the Front Lot Line or the flanking Side Lot Line.
- z. Notwithstanding Sections 46 and 47 in the Zoning Bylaw, Private Outdoor Amenity Area shall be provided as follows:
 - i. The Private Outdoor Amenity Area shall be permanently retained as open space, unencumbered by an Accessory building or future additions;
 - ii. For fee simple Lots, Row Housing front drive access Dwelling shall provide a minimum of 30 m² per Dwelling unit, at or above grade. Where Row Housing with detached garage is provided, neither the width nor the length of the Private Amenity Area shall be less than 4.0 m and a minimum of 16 m² in area. For Row Housing- Lane access Dwelling where an attached garage is provided, the Private Amenity Area may be provided above Grade provided that it shall be at least 5 m² in area, with neither the width nor the depth less than 2.0 m.
 - iii. Private Outdoor Amenity Areas may be provided in the Front Yard or for a Corner Lot within the Front and Side Yard.
 - iv. Private Outdoor Amenity Areas may be provided above Grade provided that it shall be at least 5 m² in area, with neither the width nor the depth less than 2.0 m.
- aa. Notwithstanding Section 4(y) of this Zone, above, and Sections 46 and 47 in the Zoning Bylaw, where Multi-unit Project Developments do not provide individual amenity areas, the following shall apply:
 - i. A minimum outdoor communal recreational space of 50 m² shall be provided; or

- ii. A Public Park shall be located adjacent to the Multi-unit Project site and not separated from the site by a roadway, other than a Lane.
- bb. Notwithstanding Section 47.3 in the Zoning Bylaw, screening of Private Outdoor Amenity Areas shall not be required where adjacent to a Lane or open space.
- cc. Notwithstanding Section 48 in the Zoning Bylaw, Separation Space shall not be required.
- dd. Limited Group Homes and Group Homes shall comply with Section 96 of the Zoning Bylaw.
- ee. Lodging Houses shall comply with Sections 76 and 96 of the Zoning Bylaw.
- ff. Urban Gardens shall comply with Section 98 in the Zoning Bylaw.

5. Additional Development Regulations for Discretionary Uses

- a. Child Care Services, Group Homes, Limited Group Homes, and Lodging Houses shall only be permitted when designed as an integral component of the built form for Row Housing, Single Detached Housing, or Semi-detached Housing.
- b. Except where modified through the regulations in this Zone, Residential Sales Centres shall be developed in accordance with Section 82 in the Zoning Bylaw.
- c. The following regulations shall apply to Residential Sales Centres:
 - i. Residential Sales Centres may be located within a temporary structure.
 - ii. Where a temporary Residential Sales Centre is located, an accessory parking lot may be provided. The accessory parking lot:
 - A. Shall be located within the same or abutting parcel;
 - B. May be Hardsurfaced; and
 - C. Shall be temporary and must be removed once the Residential Sales Centre is no longer in operation.
 - iii. Residential Sales Centres may be built on temporary or permanent foundations.
 - iv. Residential Sales Centres may be permitted to remain for a period of up to 15 years. Additional extensions may be permitted at the discretion of the Development Officer.
- d. Urban Outdoor Farms shall comply with Section 98 in the Zoning Bylaw.

998.6 (SRA) Stillwater Rear Attached Row Housing Zone

1. General Purpose

The purpose of this Zone is to provide for medium density residential development in the form of Stacked Row Housing, with Dwellings attached at the sides and/or rear. This Zone is generally intended for Sites located in close proximity to open space amenity.

Permitted Uses

- a. Group Homes
- b. Limited Group Homes
- c. Lodging Houses
- d. Minor Home Base Business
- e. Row Housing
- f. Stacked Row Housing
- g. Fascia On-premises Signs
- h. Projecting On-premises Signs
- i. Urban Gardens

3. Discretionary Uses

- a. Child Care Services
- b. Major Home Based Business
- c. Residential Sales Centre
- d. Freestanding On-premises Signs
- e. Temporary On-premises Signs
- f. Urban Outdoor Farms

4. Development Regulations for Permitted and Discretionary Uses

- a. The minimum Site area shall be 78 m².
- b. The minimum Site Width shall be 6 m.
- c. The minimum Site depth shall be 13 m.
- d. The maximum total Site Coverage shall not exceed 89%.
- e. The maximum Height shall not exceed 13.5 m.
- f. The minimum Front Setbacks shall be:

- i. 4.0m to the front of the Dwelling where no landscaped boulevard is provided and 3.5m to the front of the Dwelling where a landscaped boulevard strip between the curb and the Walkway of the cross section at the front of the Lot is provided; and
- ii. 5.5m to the front of the Garage.

- g. Notwithstanding Section 44(1)(a) of the Zoning Bylaw and Section 4(f)(ii) of this Zone, an Enclosed or Unenclosed Front Porch or balcony, with or without foundation, may encroach into the Front Setback a maximum of 1.5 m and may encroach into the Corner Lot Side setback a maximum of 1.5 m. Porch footings, unfounded steps, and eaves may encroach beyond the Front Porch providing they are setback at least 0.4 m from the Lot line and do not extend over a registered utility easement.
- h. The minimum Side Setback shall be 1.2 m for end units and 2.5 m where the Side Yard Abuts a flanking public roadway other than a Lane.
 - i. The flanking side of the Principle Building shall not be a Blank Wall, and may be articulated through architectural elements such as recesses or projections, including but not limited to windows, a side entrance, a porch or other architectural elements that would be compatible with adjacent development.
- i. The minimum Side Setback to the corner cut for Corner Lots shall be 0.3 m, as shown in the following illustration:



- j. Except where modified through the regulations in this Zone, Row Housing shall be developed in accordance with the provisions of the (SRH) Stillwater Row Housing Zone.
- k. Signs shall be in accordance with Schedule 59A.
- I. Notwithstanding Section 54 of the Zoning Bylaw, a minimum of two parking spaces per Dwelling unit shall be provided. Parking spaces may be provided within a Garage and/or Driveway and may be provided as Tandem Parking. Visitor parking shall not be required.
- m. All roof leaders from the Dwellings are connected to the individual storm sewer service for each Lot.
- n. All roof leaders from Accessory buildings are connected to the individual storm sewer service for each Lot or directed to drain directly to an adjacent Lane.
- Maintenance and/or drainage and utility easement(s) may be required between Abutting buildings and/or through private Yards of one or more Dwellings to ensure adequate access for property, drainage and utility maintenance.
- p. Each Dwelling unit within Row Housing and Stacked Row Housing shall be individually defined through a combination of architectural features that may include variations in the rooflines, projection or recession of the façade, porches or entrance features, building materials, or other treatments.
- q. Row Housing and Stacked Row Housing uses shall not repeat the same architectural features more than six times on a black face.

- r. Site design for Row Housing and Stacked Row Housing developments consisting of six or more attached Dwellings should include entry transition features such as but not limited to steps, decorative fences, gates, hedges, low walls, and/or planting beds in the Front Yard.
- s. Notwithstanding Sections 46 and 47 of the Zoning Bylaw, Private Outdoor Amenity Area shall be provided as follows:
 - i. The Outdoor Amenity Area shall be permanently retained as open space, unencumbered by an Accessory building or future additions;
 - ii. Private Outdoor Amenity Areas may be provided in the Front Yard or on a corner site within the Front and Side Yard.
 - iii. Private Outdoor Amenity Areas may be provided above Grade provided that it shall be at least 5 m² in area, with neither the width nor the depth less than 2.0 m
 - iv. Screening of Private Outdoor Amenity Areas shall not be required from a public roadway, Lane or private roadway.
- t. Notwithstanding Section 4(t) of this Zone, above, and Sections 46 and 47 of the Zoning Bylaw, where Bare Land Condominium sites do not provide individual amenity areas, the following shall apply:
 - i. A minimum outdoor communal recreational space of 50 m² shall be provided; or
 - ii. A Public Park shall be located adjacent to the Bare Land Condominium Site and not separated from the site by a roadway, other than a Lane.
- u. Notwithstanding Section 48 of the Zoning Bylaw, Separation Space shall not be required.
- v. Limited Group Homes and Group Homes shall comply with Section 96 of the Zoning Bylaw.
- w. Lodging Houses shall comply with Sections 76 and 96 of the Zoning Bylaw.
- x. Urban Gardens shall comply with Section 98 of the Zoning Bylaw.

5. Additional Development Regulations for Discretionary Uses

- a. Child Care Services, Group Homes, Limited Group Homes, and Lodging Houses shall only be permitted when designed as an integral component of the built form for Row Housing or Stacked Row Housing.
- b. The following regulations shall apply to Residential Sales Centres:
 - i. Residential Sales Centres may be located within a temporary structure.
 - ii. Where a temporary Residential Sales Centre is located, an accessory parking lot may be provided. The accessory parking lot shall be:
 - A. Located within the same or Abutting parcel;
 - B. Hardsurfaced; and
 - C. Temporary and must be removed once the Residential Sales Centre is no longer in operation.
 - iii. Residential Sales Centres may be built on temporary or permanent foundations.

- Residential Sales Centres may be permitted to remain for a period of up to 15 years. Additional extensions may be permitted at the discretion of the Development Officer.
- c. Urban Outdoor Farms shall comply with Section 98 of the Zoning Bylaw.

Bylaw 17875 February 22, 2017

