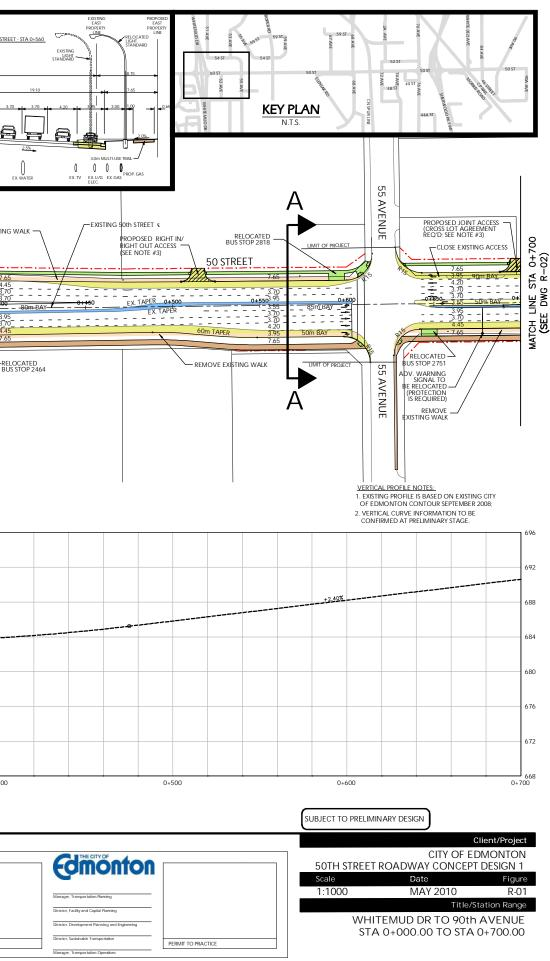




Existing Conc. Median Proposed Landscaped Area Proposed Access

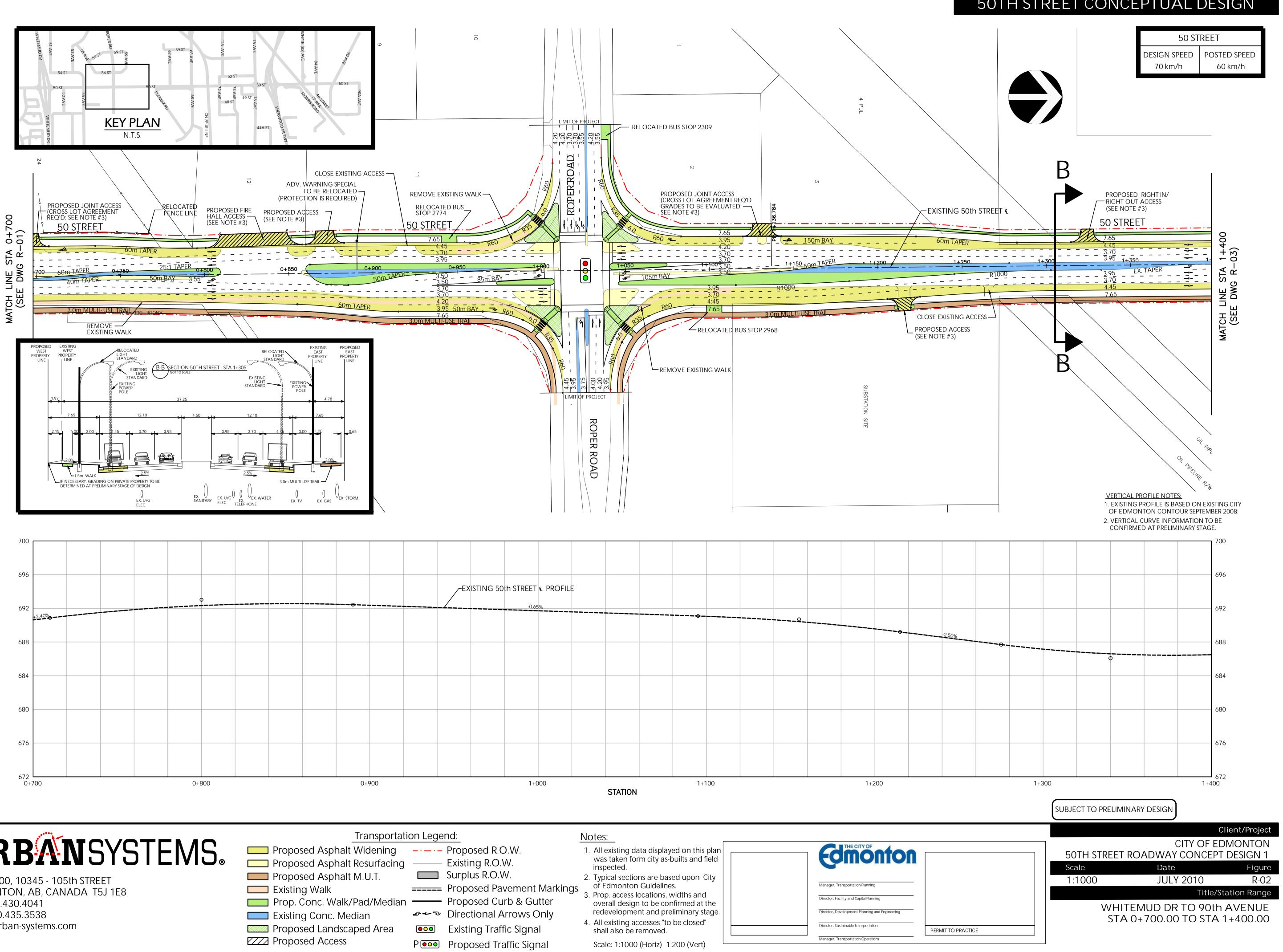
→ → → Directional Arrows Only ••• Existing Traffic Signal P ••• Proposed Traffic Signal

- 4. All existing accesses "to be closed" shall also be removed.
- Scale: 1:1000 (Horiz) 1:200 (Vert)



Fax. 780.435.3538 www.urban-systems.com

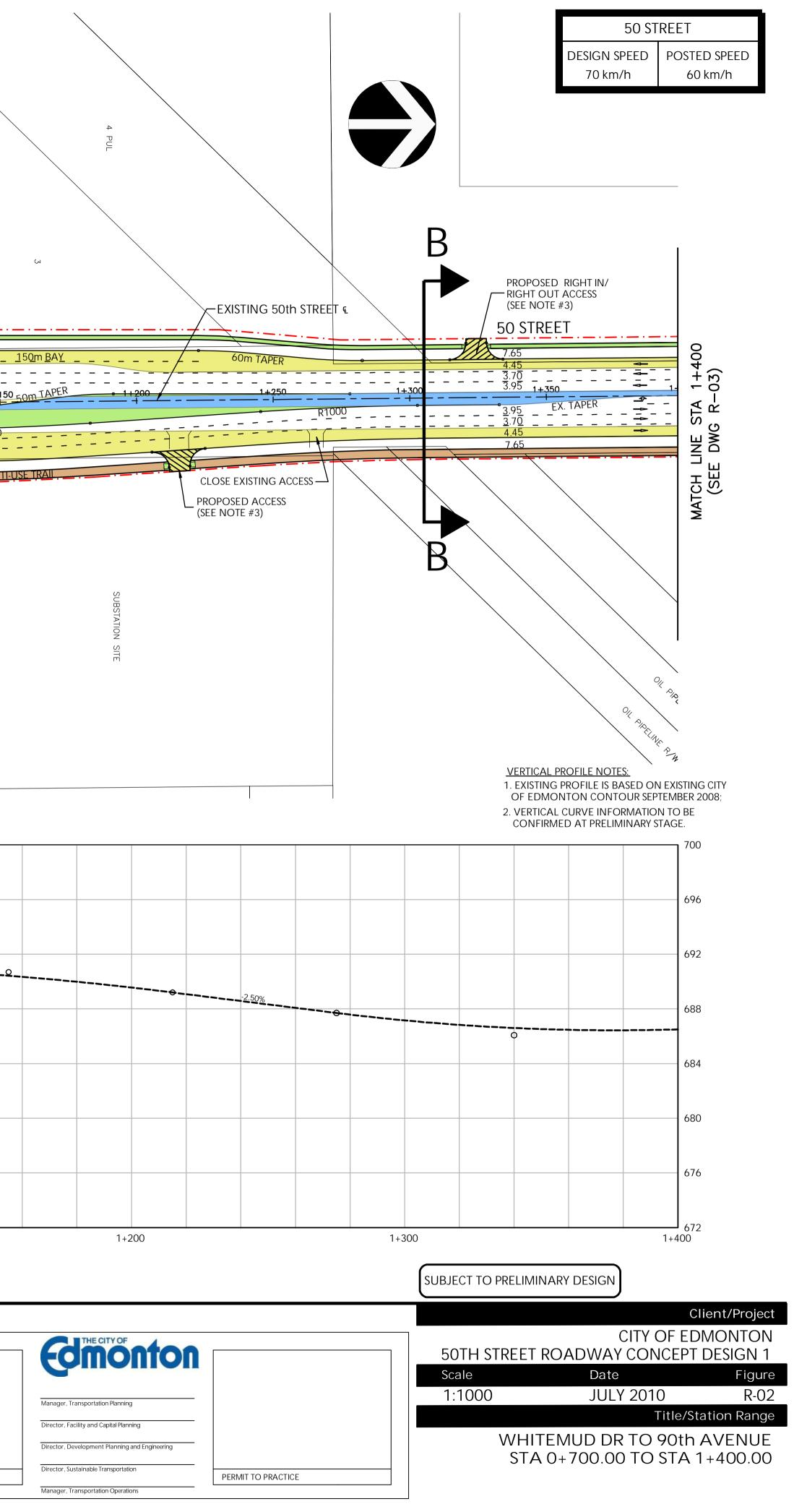
50TH STREET CONCEPTUAL DESIGN



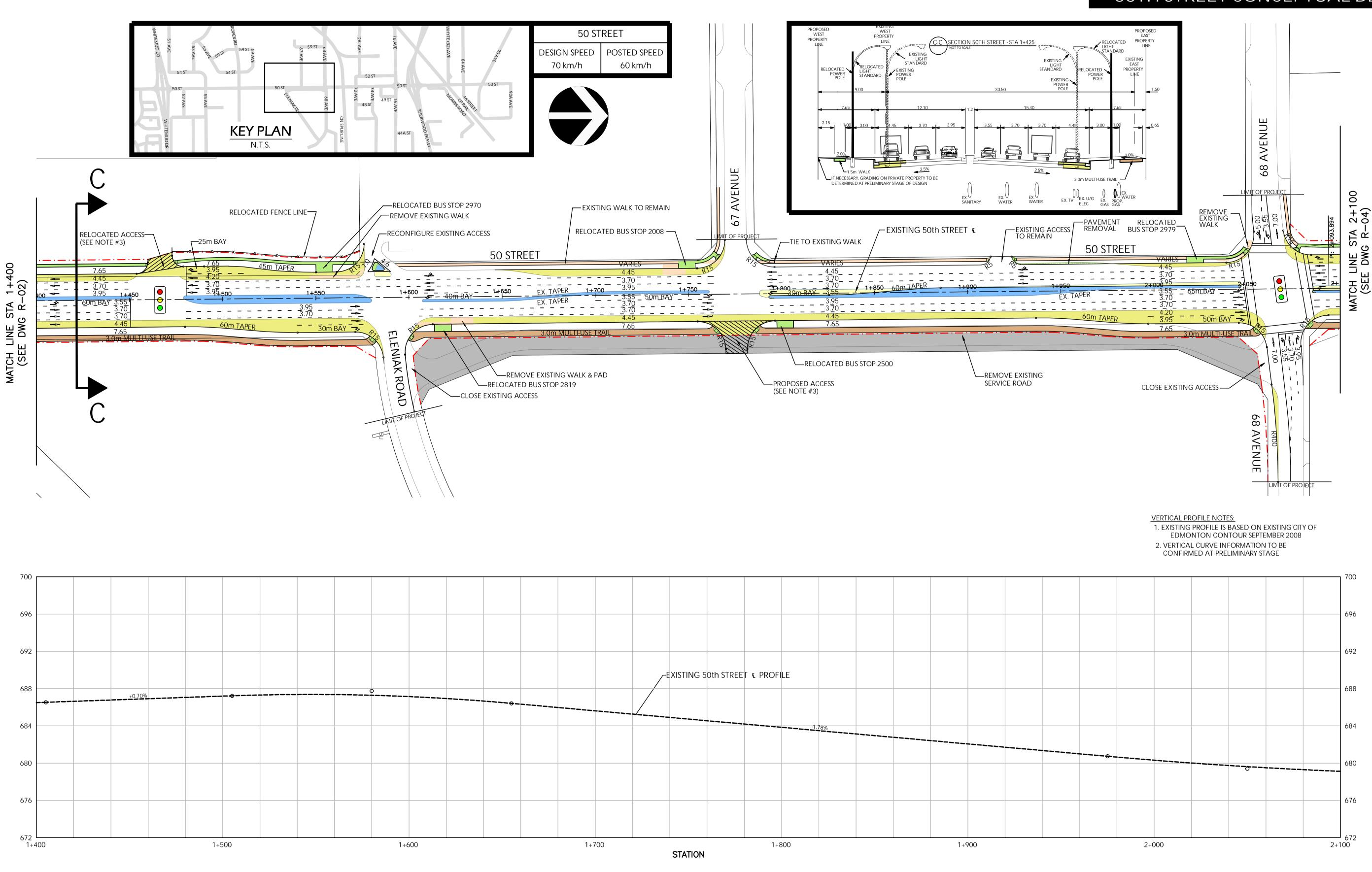


SUITE 200, 10345 - 105th STREET EDMONTON, AB, CANADA T5J 1E8 Tel. 780.430.4041 Fax. 780.435.3538 www.urban-systems.com

| Transportat | ior |
|------------------------------|-----|
| Proposed Asphalt Widening | _ |
| Proposed Asphalt Resurfacing | _ |
| Proposed Asphalt M.U.T. | |
| Existing Walk | = |
| Prop. Conc. Walk/Pad/Median | - |
| Existing Conc. Median | 4 |
| Proposed Landscaped Area | (|
| ZZZ Proposed Access | F |



50TH STREET CONCEPTUAL DESIGN






SUITE 200, 10345 - 105th STREET EDMONTON, AB, CANADA T5J 1E8 Tel. 780.430.4041 Fax. 780.435.3538 www.urban-systems.com

Transportation Legend: Proposed Asphalt Widening Proposed Asphalt Resurfacing Proposed Asphalt M.U.T. Existing Walk Prop. Conc. Walk/Pad/Median — Proposed Curb & Gutter Existing Conc. Median Proposed Landscaped Area Proposed Access

- ---- Proposed R.O.W.
 - Existing R.O.W.
- Surplus R.O.W.
- ----- Proposed Pavement Markings
- → → → → Directional Arrows Only
- ••• Existing Traffic Signal
- P ••• Proposed Traffic Signal

Notes:

- All existing data displayed on this plan was taken form city as-builts and field inspected.
- 2. Typical sections are based upon City of Edmonton Guidelines.
- 3. Prop. access locations, widths and overall design to be confirmed at the redevelopment and preliminary stage.
- 4. All existing accesses "to be closed" shall also be removed.
- Scale: 1:1000 (Horiz) 1:200 (Vert)

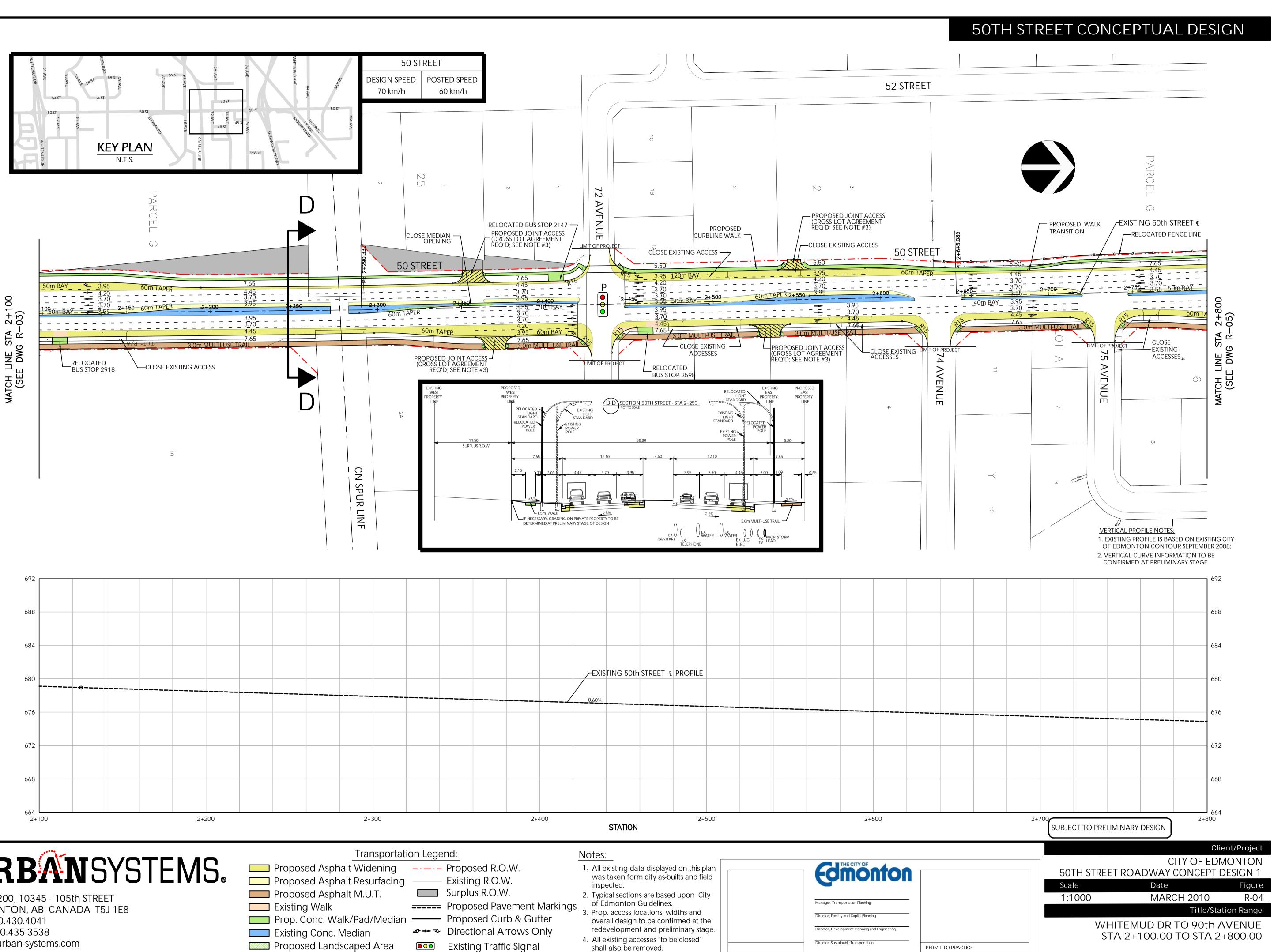


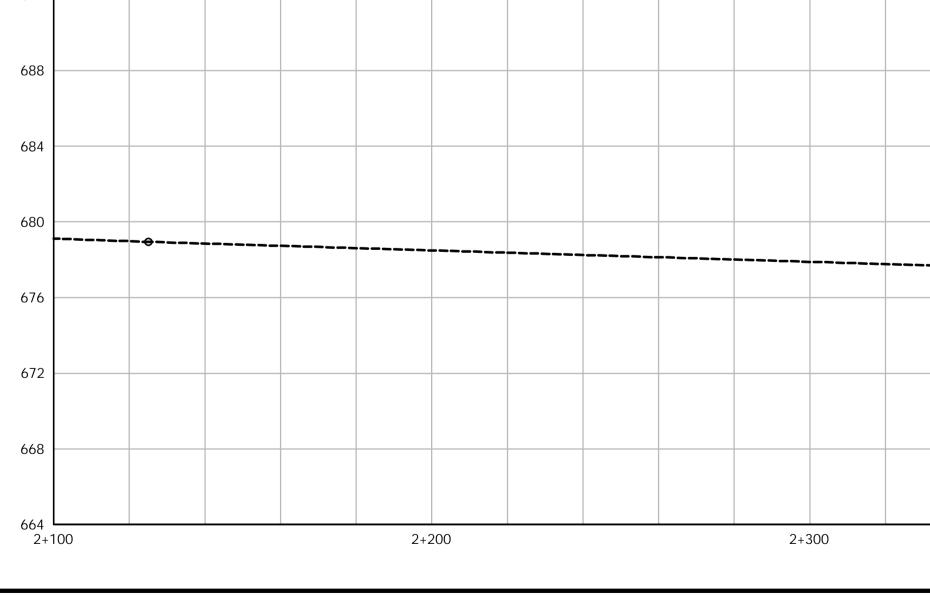
50TH STREET CONCEPTUAL DESIGN

| | | | | | 700 |
|----|-----|-----|------|------|-----------|
| | | | | | 700 |
| | | | | | 696 |
| | | | | | 692 |
| | | | | | 688 |
| | | | | | 684 |
| -0 | | | | | 680 |
| | | | | | |
| | | | | | 676 |
| | 2+0 | 000 | | 2+1 | 672 00 |

SUBJECT TO PRELIMINARY DESIGN

Client/Project CITY OF EDMONTON **50TH STREET ROADWAY CONCEPT DESIGN 1** Scale Date Figure MARCH 2010 1:1000 R-03 Title/Station Range WHITEMUD DR TO 90th AVENUE STA 1+400.00 TO STA 2+100.00







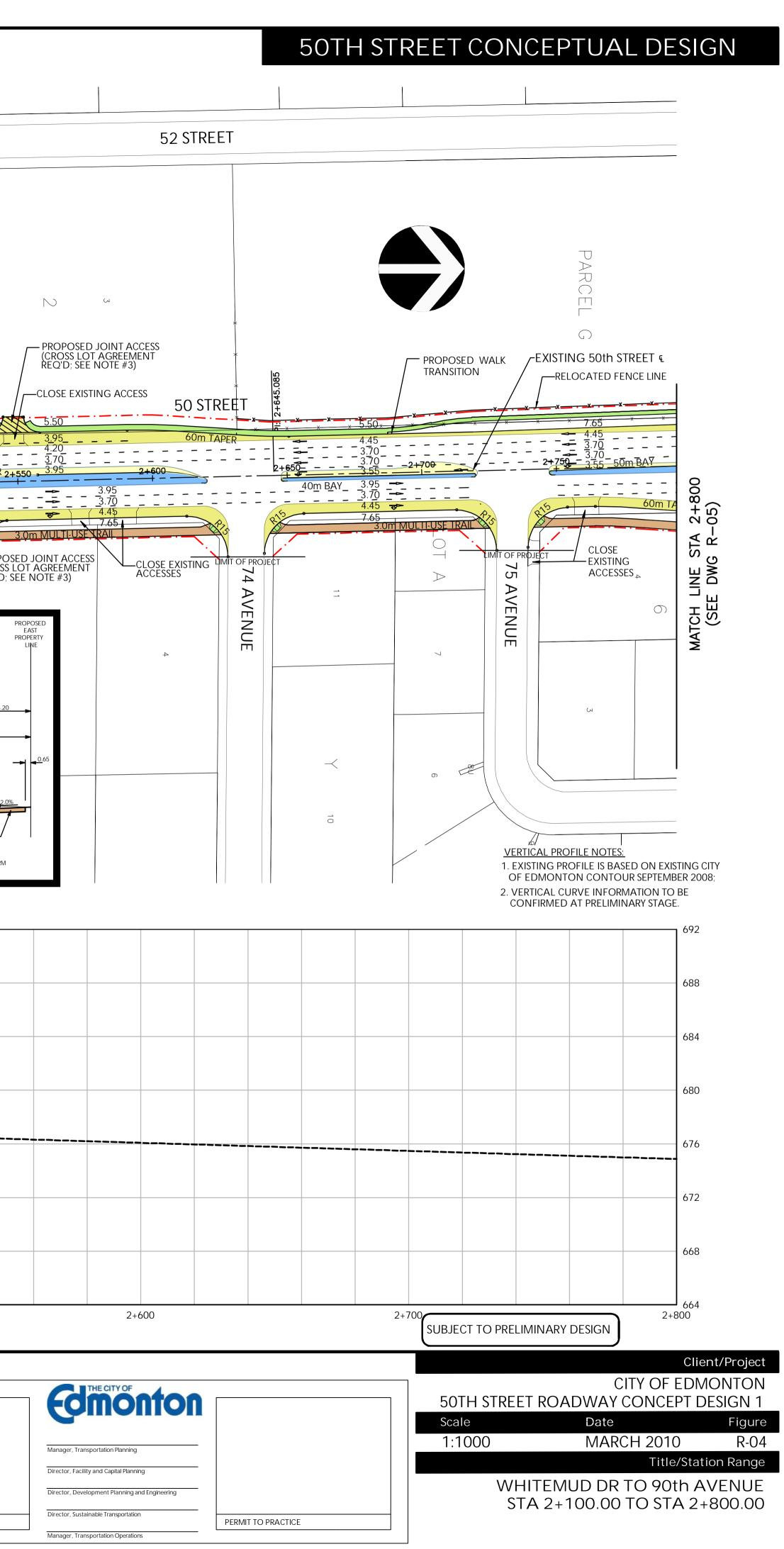
SUITE 200, 10345 - 105th STREET EDMONTON, AB, CANADA T5J 1E8 Tel. 780.430.4041 Fax. 780.435.3538 www.urban-systems.com

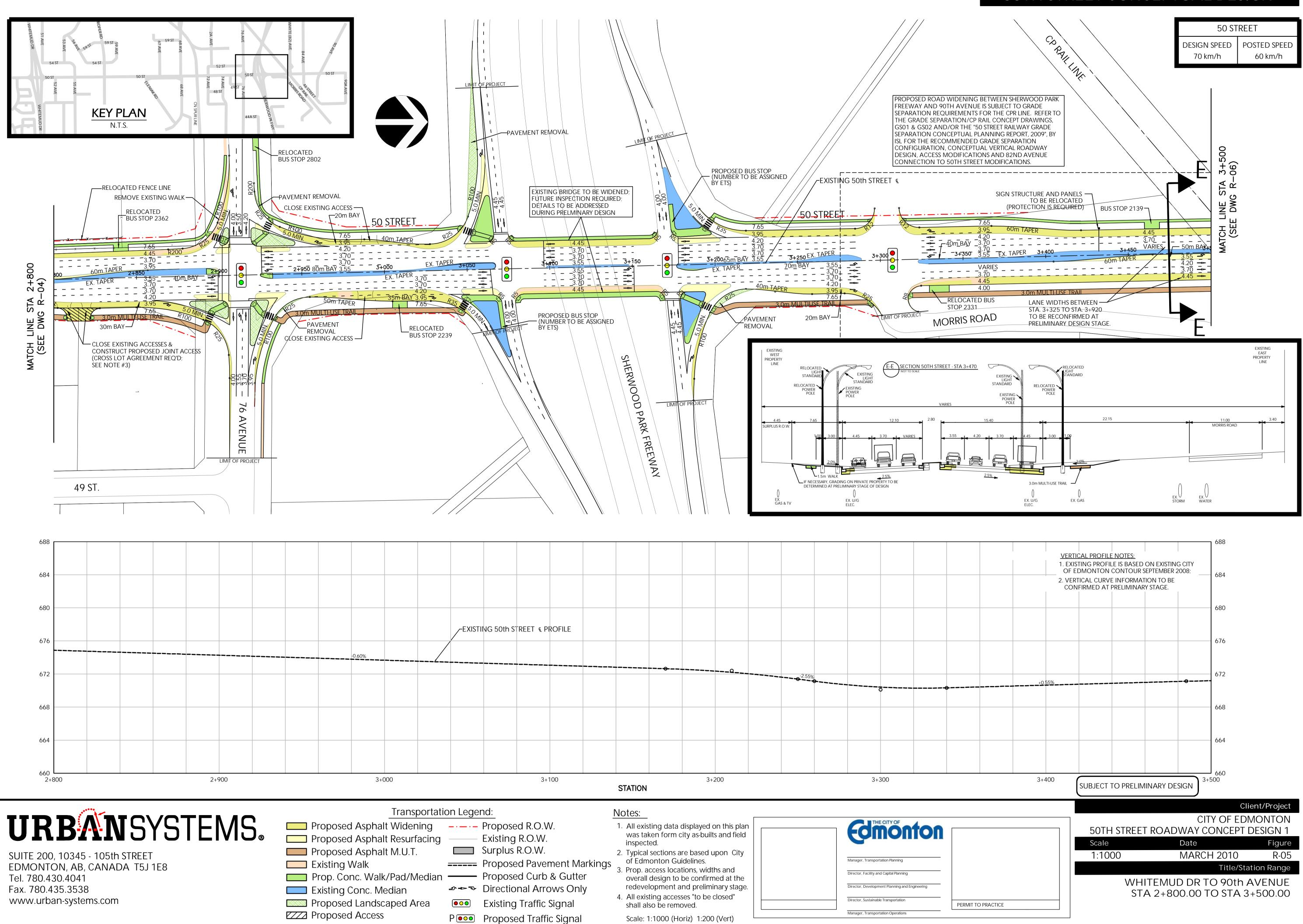
Proposed Landscaped Area ZZZ Proposed Access

| | | | | | | | | | |
|------|------|--------|-----------|----------|---------|------|------|--|------|
| | | | | | | | | | |
| | | | | | | | | | |
| | | | | | | | | | |
| | | | | | | | | | |
| | | | | | | | | | |
| | | -0.60% | | | | | | | |
| | | | | | | | | | |
| | | EXIS | TING 50th | STREET 🧉 | PROFILE | | | | |
| | | | | | | | | | |
| | | | | | | | | | |
| | | | | | | | | | |
| | | | | | | | | | |
| | | | | | | | | | |

- P ••• Proposed Traffic Signal

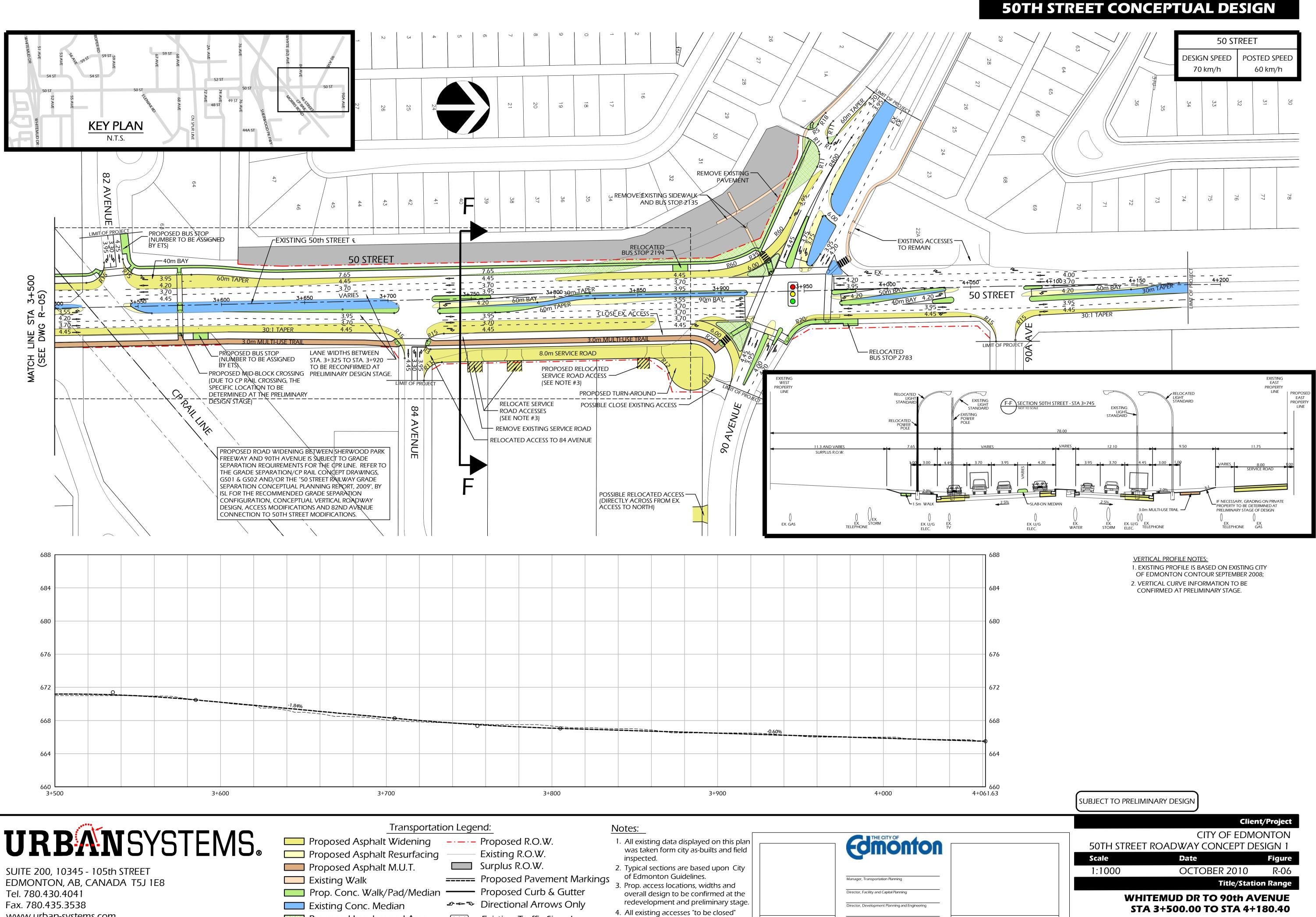
- shall also be removed.
- Scale: 1:1000 (Horiz) 1:200 (Vert)





| (ISTINC | G 50th ST | reet € PI | ROFILE | | | | | | | | | | |
|---------|-----------|-----------|--------|---------|---|-----|-----|------|---|-----|-----|------|---|
| | | | | | & | | | | | | | | |
| | | | | | | | | | | | 5 | | • |
| | | | | | | | | | | | | | |
| | | | | | | | | | | | | | |
| • | | 3+7 | 100 | STATION | | 3+2 | 200 | | - | 3+3 | 300 | | |

50TH STREET CONCEPTUAL DESIGN





www.urban-systems.com

Proposed Landscaped Area ZZZ Proposed Access

- Existing Traffic Signal
- Peoo Proposed Traffic Signal

- shall also be removed.

Scale: 1:1000 (Horiz) 1:200 (Vert)

