Guiding Principles



1 Connect: Chinatown and Little Italy with downtown and surrounding areas



2 Strengthen: Cultural character in Chinatown and Little Italy



3 Develop: Strong East – West pedestrian connections **4 Attract:** Market Housing between Chinatown and Little Italy





5 Encourage: Major anchors to promote the area as a destination of choice for citizens as well as tourists



6 Create: An interconnected network of walkable open spaces, streets and community gardens



7 Program: Year-round community events



8 Recognize: 96 Street (Church Street) as a major heritage destination

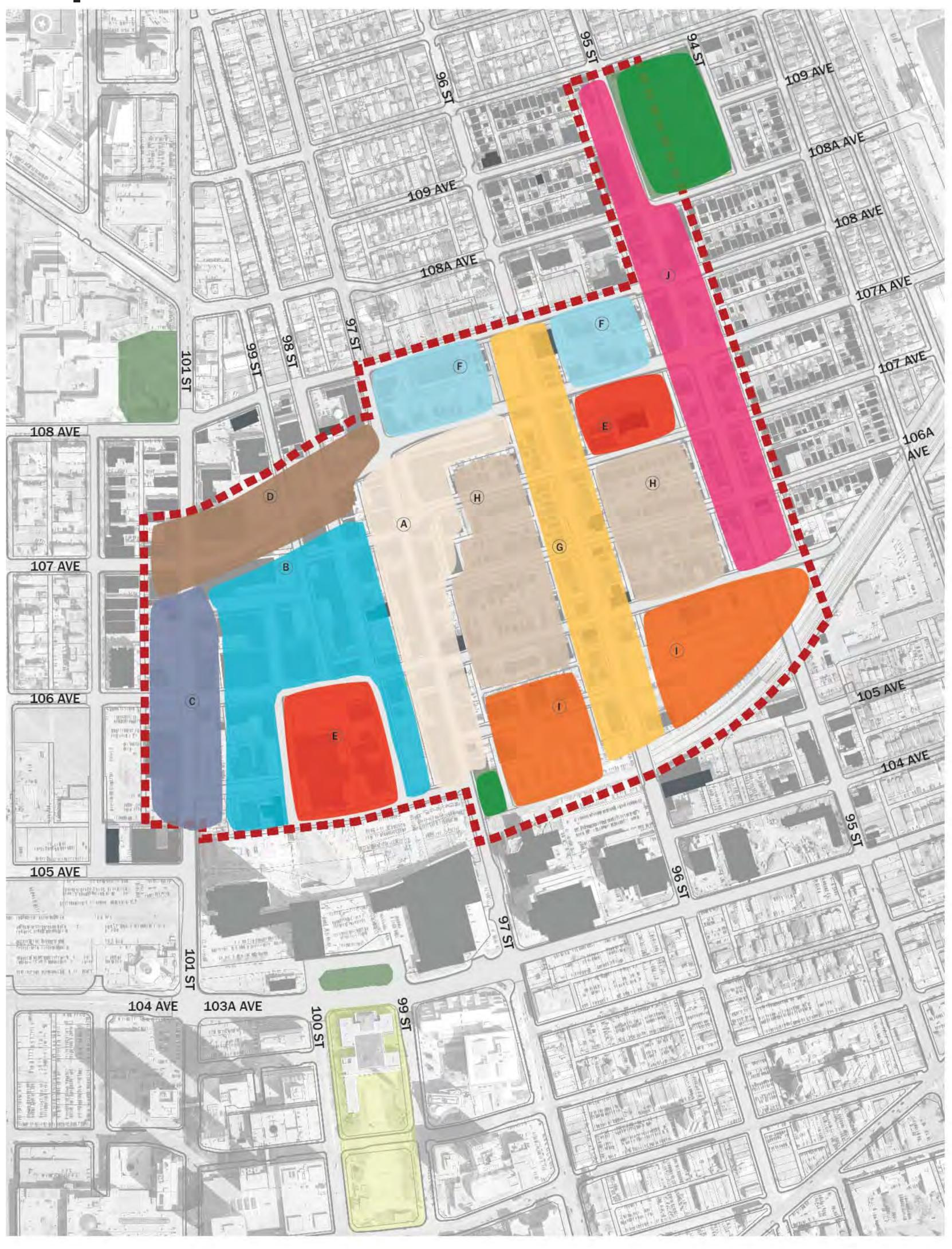


9 Promote: Sustainability and high quality public realm **10 Reinforce:** The fine-grain





Proposed Precincts




Legend:

| (A) | 97 St Main Street |
|-----|-------------------|
| A | 31 St Mail Street |

B Walkable Residential / Commercial

101 St Commercial Corridor

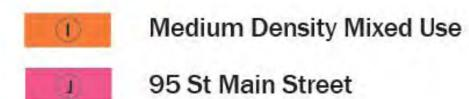
107 Ave Main St Extension



f 107A Ave Residential / Commercial Nodes

G Church St Cultural Main Street

Medium Density Residential



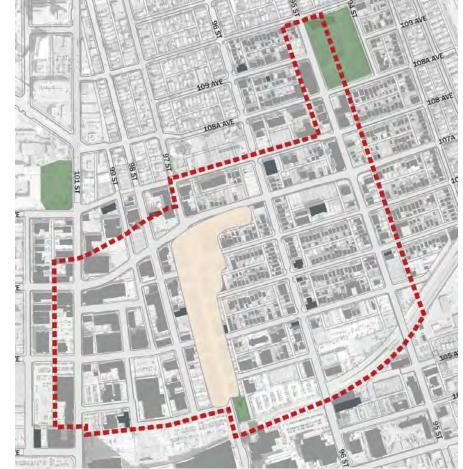


97 Street - Main Street Precinct

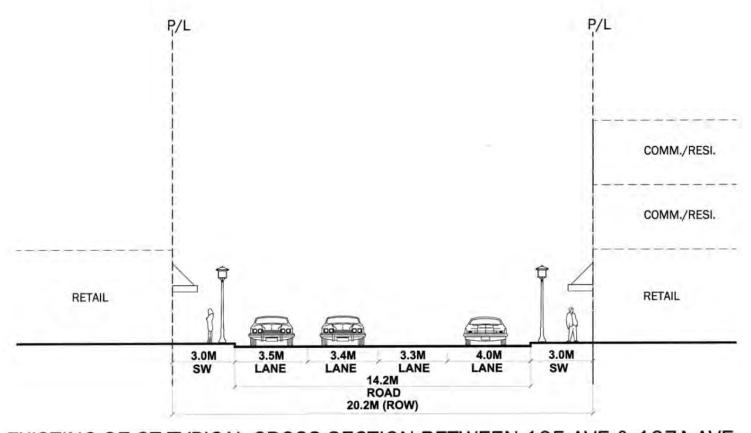








Existing 97 Street

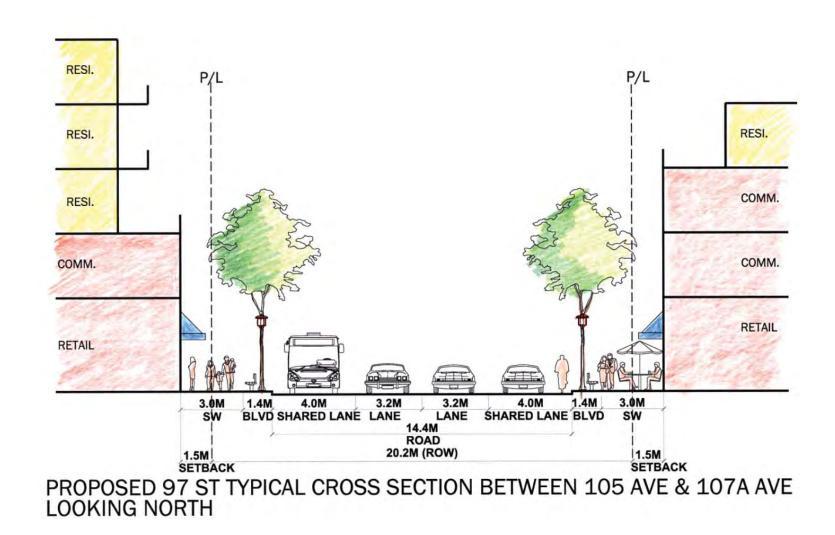


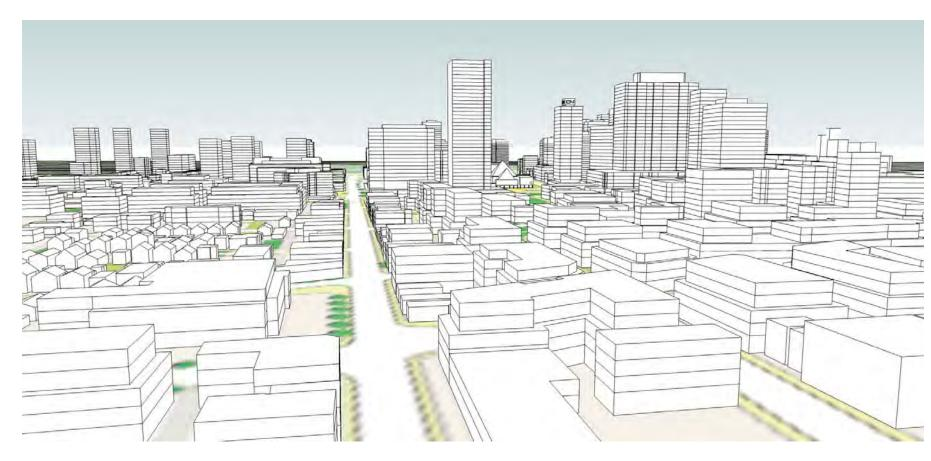
EXISTING 97 ST TYPICAL CROSS SECTION BETWEEN 105 AVE & 107A AVE LOOKING NORTH

Proposed Character:


- Pedestrian oriented mixed use Main Street
- Street oriented retail / commercial
- Enhance Chinatown character
- Low scale buildings
- Potential mid-block crosswalks
- Quality public realm
- Fine-grain development
- Major tourist destination

Potential 97 Street





97 Street Looking South







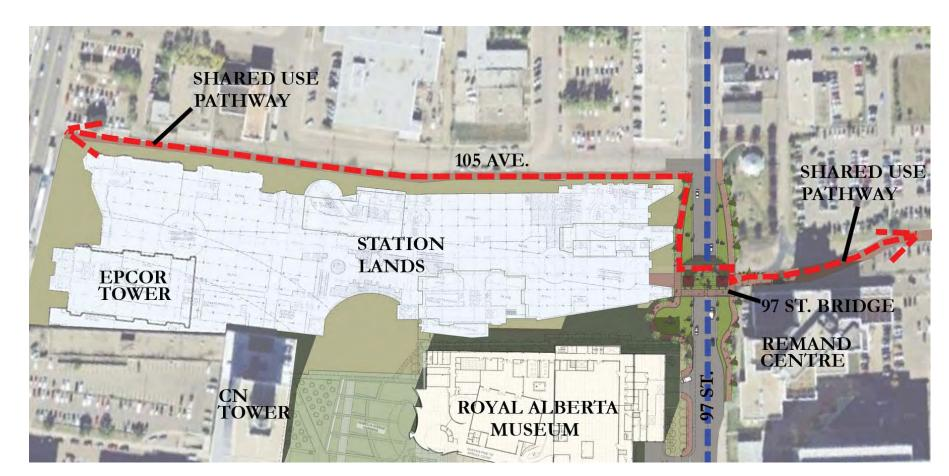




97 Street Bridge (The bridge is currently owned by Qualico as part of the Station Lands Development)



EXISTING CONDITION



CONTEXT MAP - 97 ST BRIDGE

Design Concepts



- **OPTION 1: LOOKING NORTH**



OPTION 2: LOOKING NORTH



OPTION 3: LOOKING NORTH




OPTION 3 (ALTERNATE): LOOKING NORTH

- Reuse of modified existing bridge and reconfigure 97 St sidewalks to provide direct access to the bridge.
- Provides levelled and secured East-West connection to the 105 Ave Shared-use pathway.
- Bridge deck could be developed as a landscaped garden to act as a potential cultural amenity space.
- Construct a new narrow-width, potentially transparent, pedestrian bridge over 97 St and reconfigure 97 St sidewalks to provide direct access to the bridge.
- Provides levelled and secured East-West connection to the 105 Ave shared-use path.
- Provides transparency and open view of Chinatown.
- Demolish existing bridge and keep existing sidewalks and grade of 97 St.
- No direct East-West connection along 105 Ave Shared-use pathway.
- Provides better visual link to Chinatown.
- Construct a new narrow-width, potentially transparent, pedestrian bridge over 97 St. Keep existing sidewalks and grade of 97 St.
- Provides levelled and secured East-West connection to the 105 Ave Shared-use pathway.
- No direct access from sidewalks to the bridge deck.



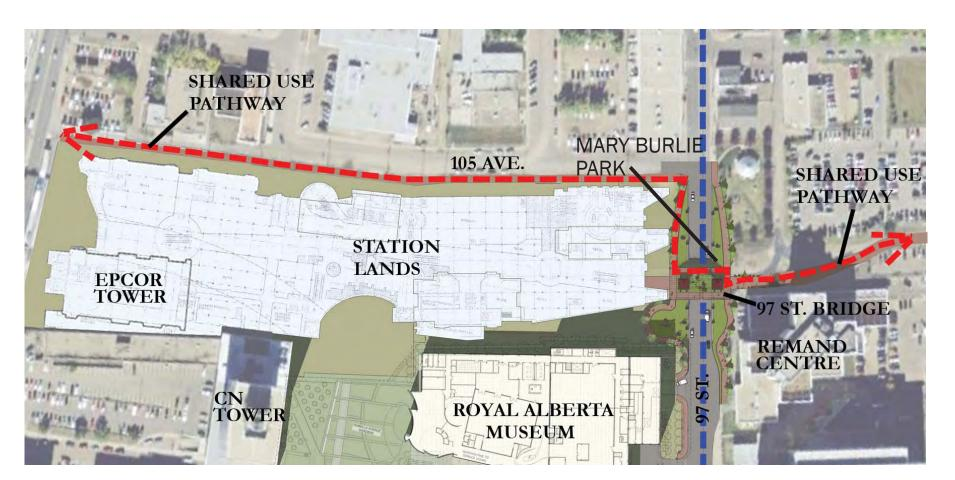
Existing Mary Burlie Park





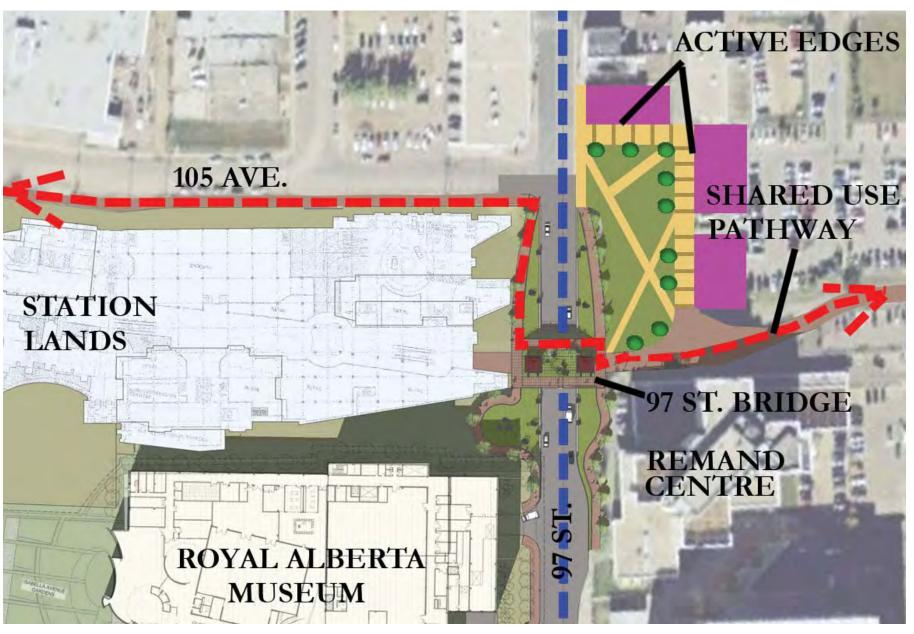
Challenges:

- Hidden and under-used space
- Social & safety issues
- Not well connected
- Physical improvement required



CONTEXT MAP - MARY BURLIE PARK

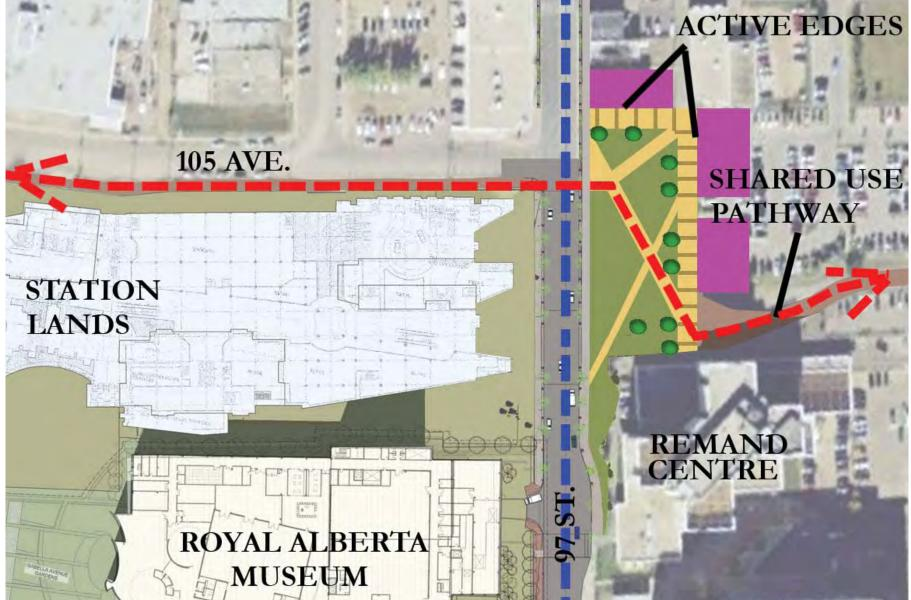
Redevelopment Concept Design



OPTION 1 - WITH BRIDGE

Option 1 - With Existing 97 St Bridge:

- Bridge acts as a possible East-West pedestrian connection
- Park integrated with Shared-use pathway, bridge & 97 St sidewalk
- Provide active edges around the park to keep 24/7 eyes on the park
- Potential urban park/plaza with year round programming



OPTION 2 - WITHOUT BRIDGE

Option 2 - Removal of 97 St Bridge:

- Park acts as East-West pedestrian connection
- Park integrated with Shared-use pathway & 97 St sidewalk
- Provide active edges around the park to keep 24/7 eyes on the park
- Potential urban park/plaza with year round programming









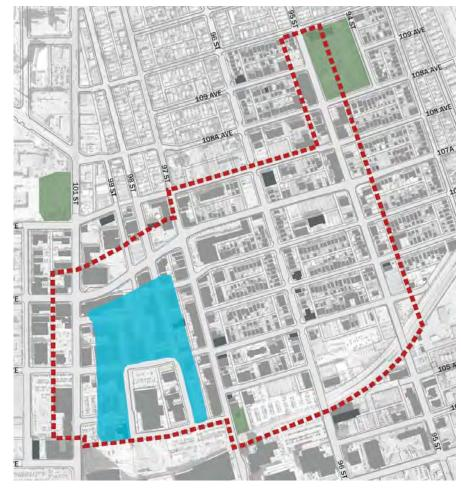


Walkable Residential/Commercial Precinct

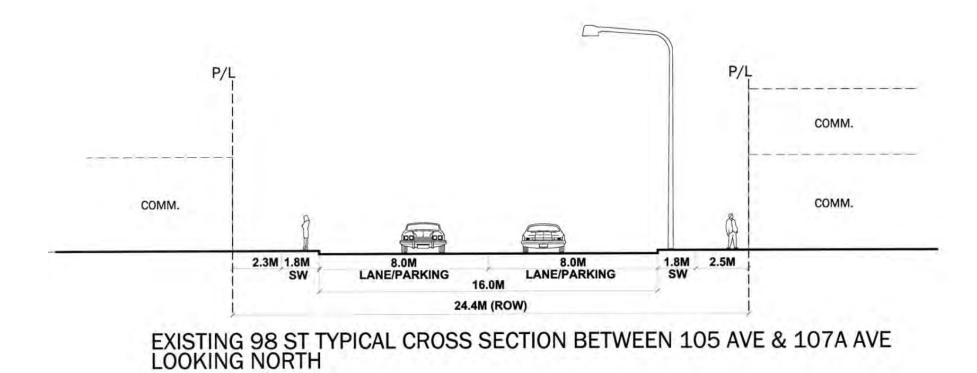




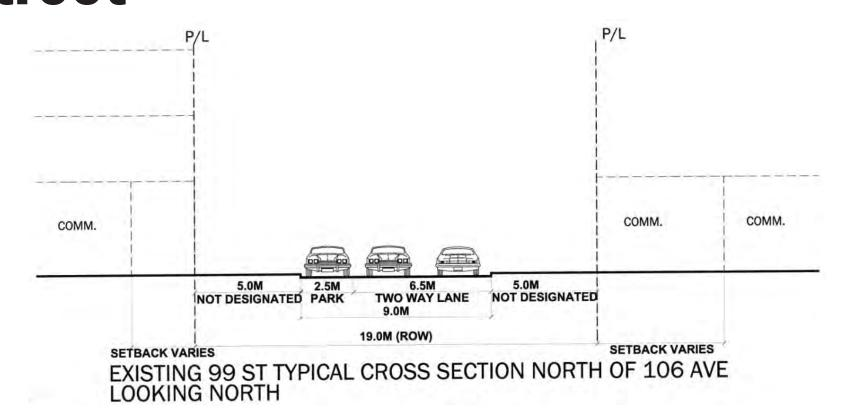




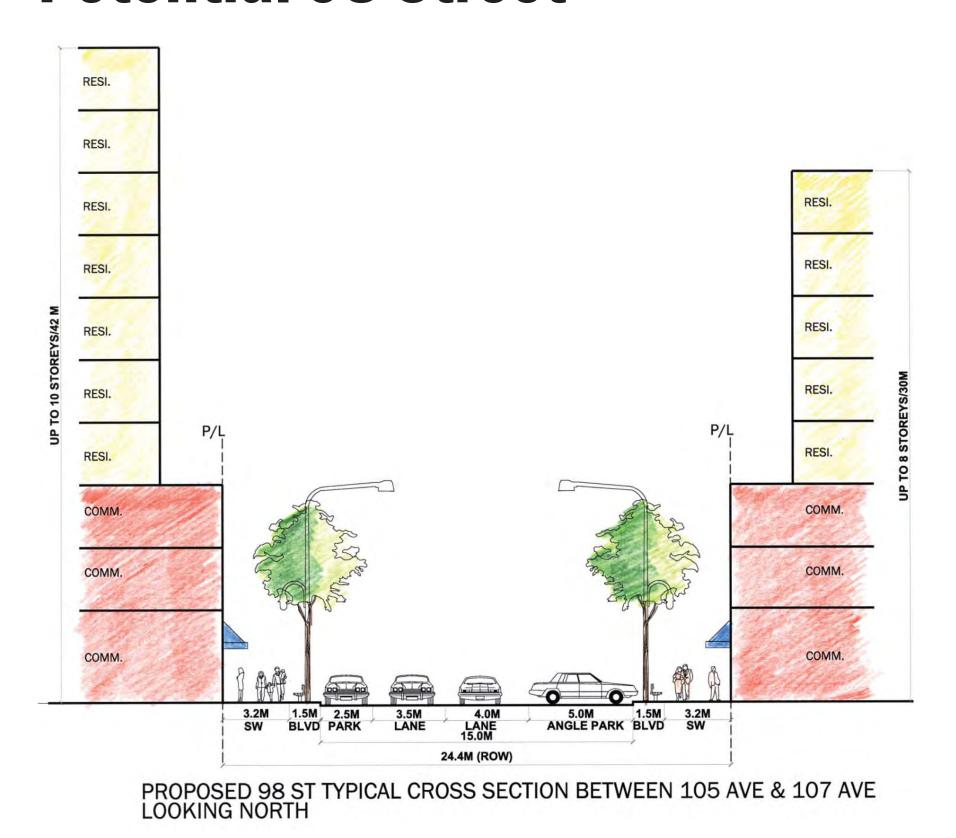
Existing 98 Street



Existing 99Street



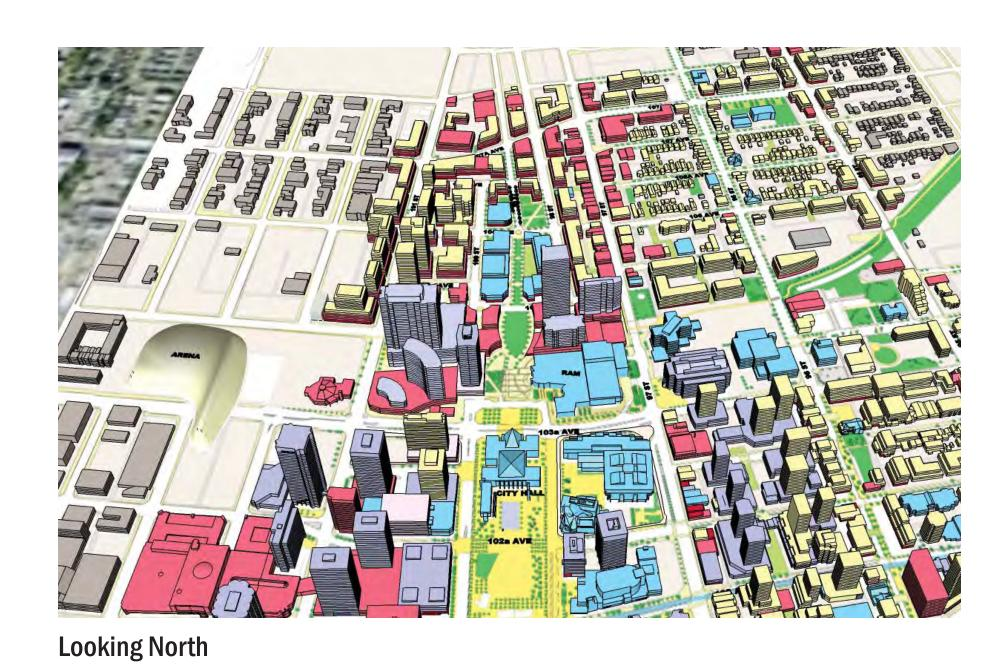
Potential 98 Street



Potential 99 Street



PROPOSED 99 ST TYPICAL CROSS SECTION NORTH OF 106 AVE-SHORT TERM LOOKING NORTH



RESI.

RESI.

P/L

RESI.

P/L

RESI.

RESI.

COMM.

COMM.

COMM.

COMM.

RETAIL

RETAIL

RETAIL

RETAIL

RETAIL

RETAIL

19.0M (ROW)

PROPOSED 99 ST TYPICAL CROSS SECTION NORTH OF 106 AVE-LONG TERM LOOKING NORTH



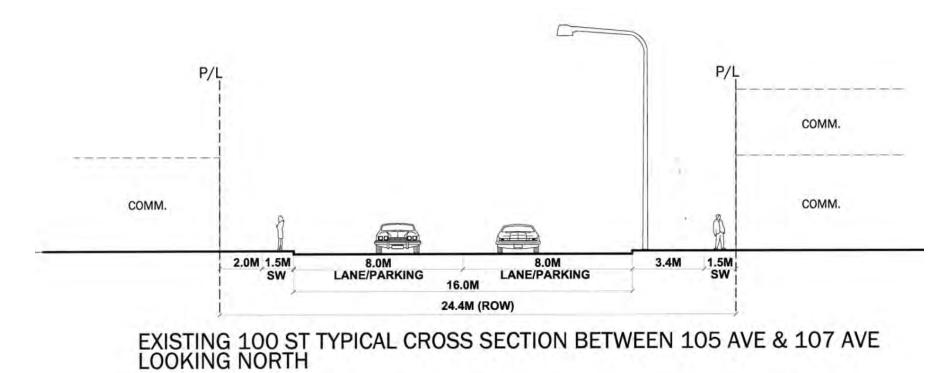


Walkable Residential/Commercial Precinct

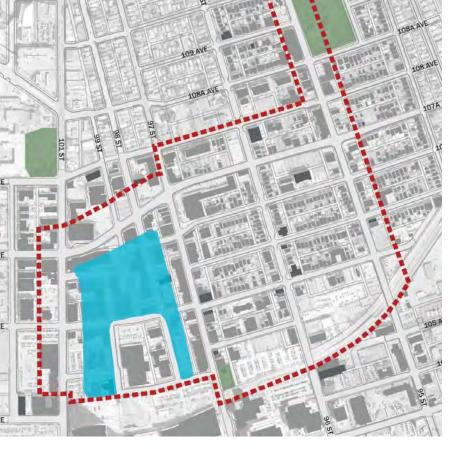


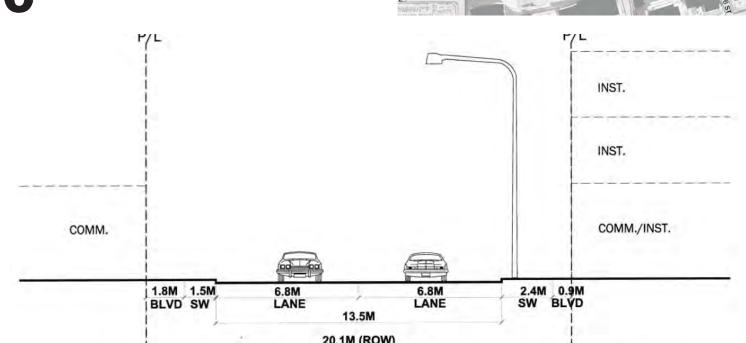


Existing 100 Street



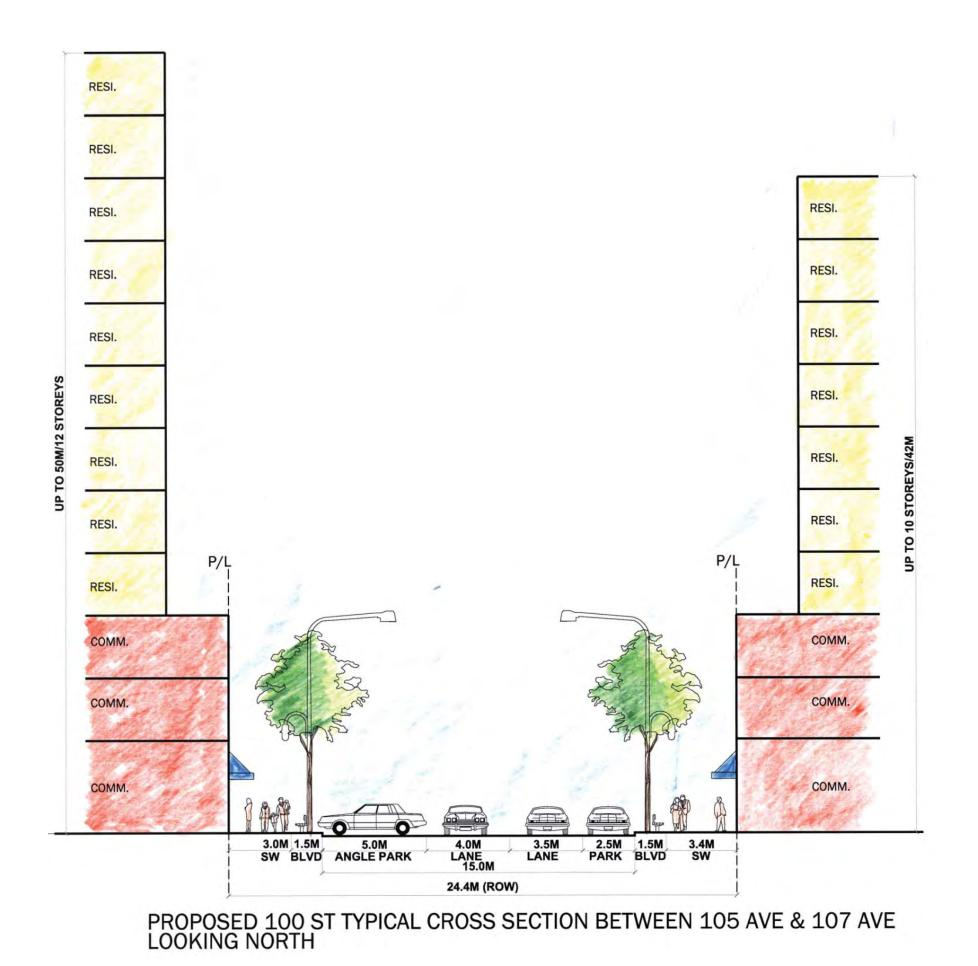
Existing 106 Ave





EXISTING 106 AVE TYPICAL CROSS SECTION WEST OF 97 ST LOOKING WEST

Potential 100 Street



Potential 106 Ave



PROPOSED 106 AVE TYPICAL CROSS SECTION WEST OF 97 ST LOOKING WEST

Concept Photos





Walkable Residential / Commercial Precinct Proposed Character:

- Low to medium rise comm/residential
- Major tourist destination
- Low-speed traffic
- Quality streetscape and lighting
- Vibrant pedestrian scale retail district

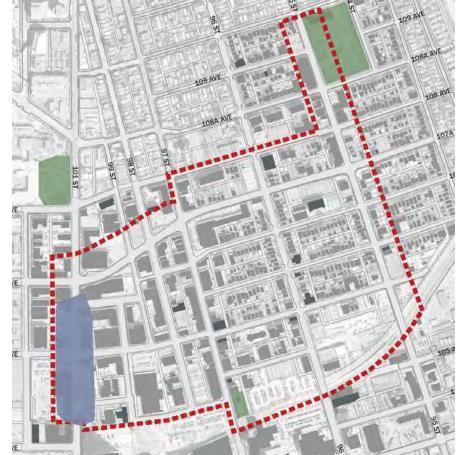


101 Street Commercial Corridor Precinct

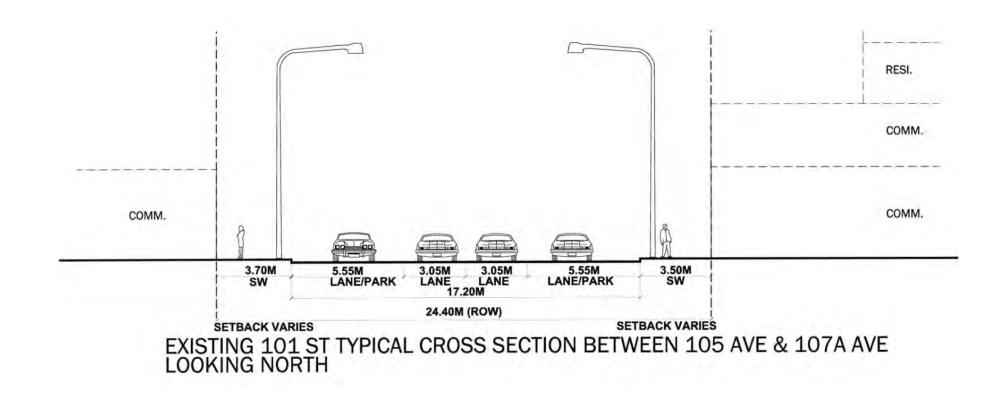




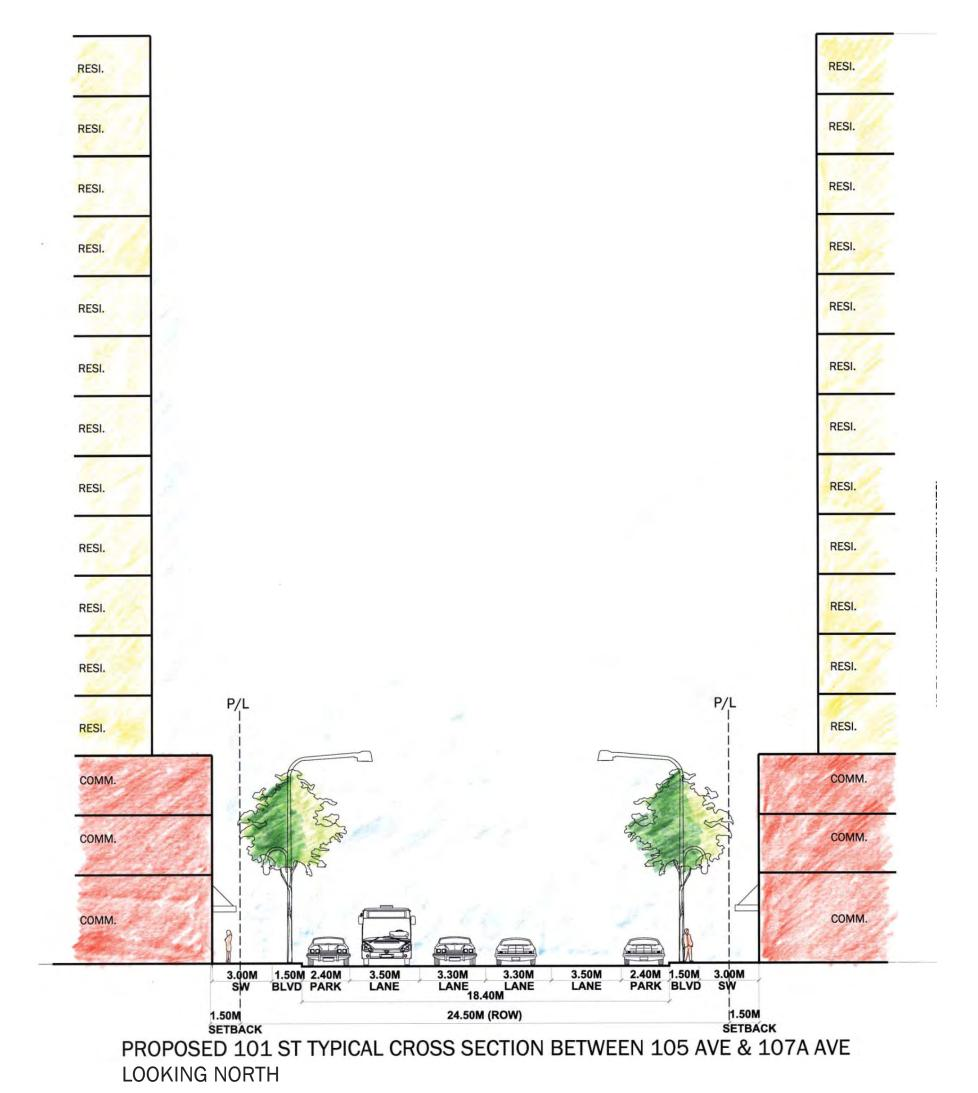




Existing 101 Street

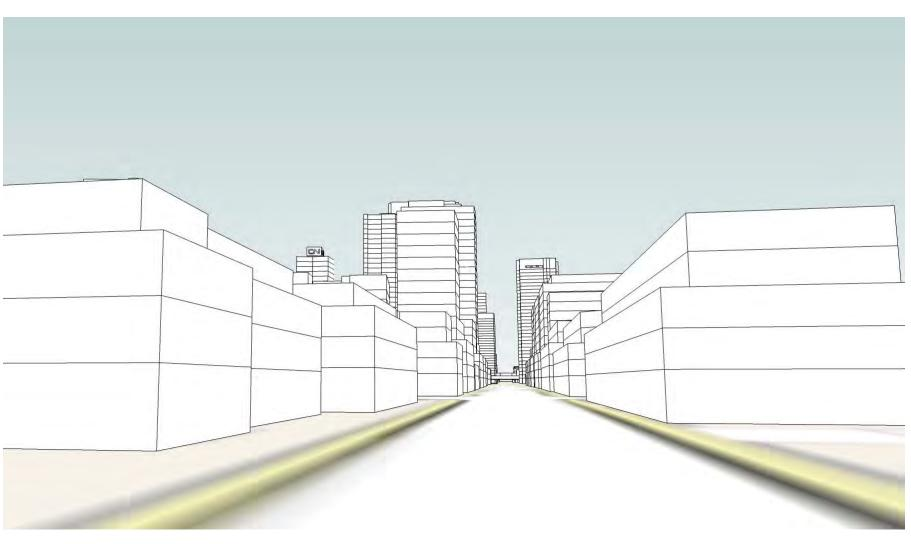


Potential 101 Street



101 Street Proposed Character:

- Extension of downtown commercial corridor
- Continuation of downtown urban design character
- Transition from high-rise downtown to low-rise north of 107A Ave
- 3-4 storeyed commercial podium with residential/comm above
- Wider sidewalks and trees on both sides



101 Street Looking South











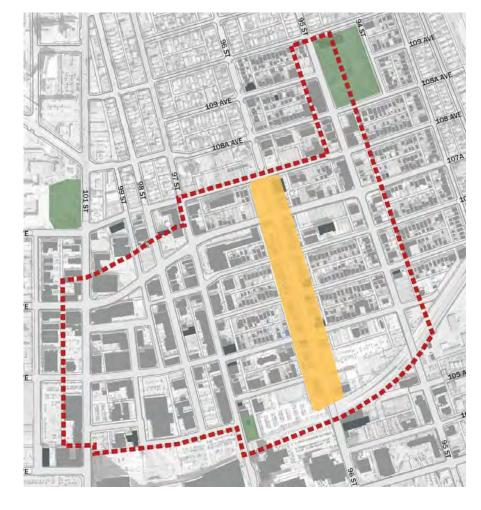


96 St (Church Street) - Cultural Main Street Precinct

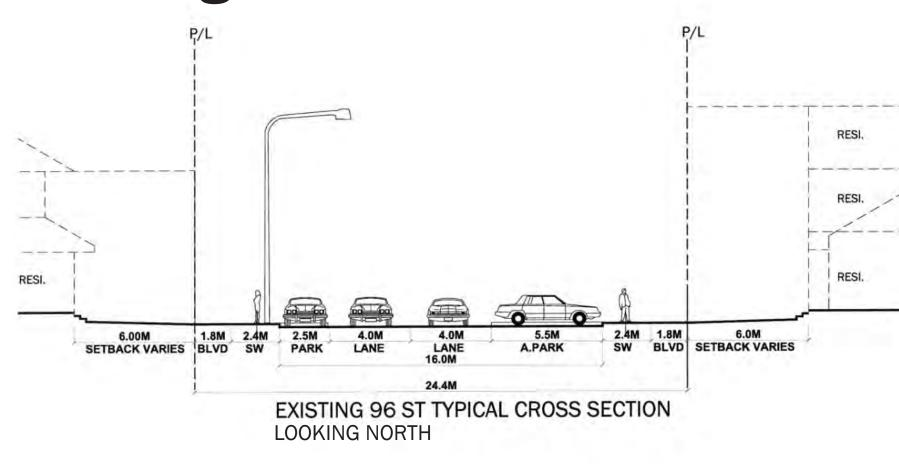








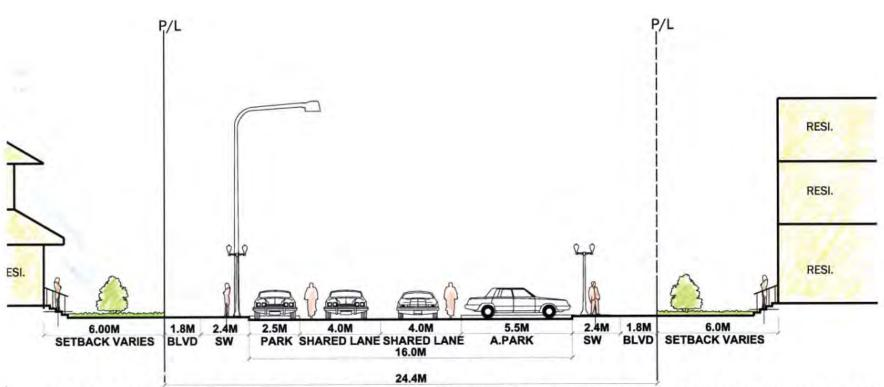
Existing 96 Street



Existing Character:

- Wide street lined with churches and lowscale development in between
- Churches & their steeples dominate the skyline
- Mainly residential character
- Angular parking on east side of road and parallel parking on west side

Potential 96 Street




PROPOSED 96 ST TYPICAL CROSS SECTION BETWEEN 105 AVE & 108 AVE (SHORT-TERM)
LOOKING NORTH

Possible Short Term Improvements:

- No change in existing road profile
- Existing traffic lanes converted into Shareduse lanes
- New light poles at intersections only
- Improved landscaping

RESI. RE

Approx 27 Cars/Block



Approx 26
Cars/Block


Concept Photos





Long Term Suggested Character - Option 1:

- Provide 1.8m wide boulevard on both sides with street trees
- Existing lanes converted into Shared-use lanes
- New light poles & banners
- New street furniture



PROPOSED 96 ST TYPICAL CROSS SECTION BETWEEN 105 AVE & 108 AVE (LONG-TERM) OPTION 2 LOOKING NORTH

Approx 26
Cars/Block

Long Term Suggested Character - Option 2:

- Provide 1.8m wide boulevard on both with street trees
- Dedicated bike lanes
- New light poles & banners
- New street furniture

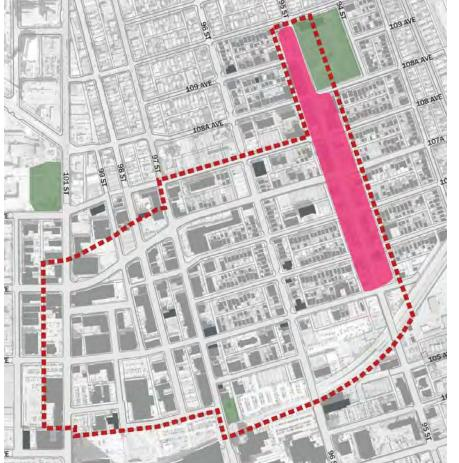


95 Street - Main Street Precinct

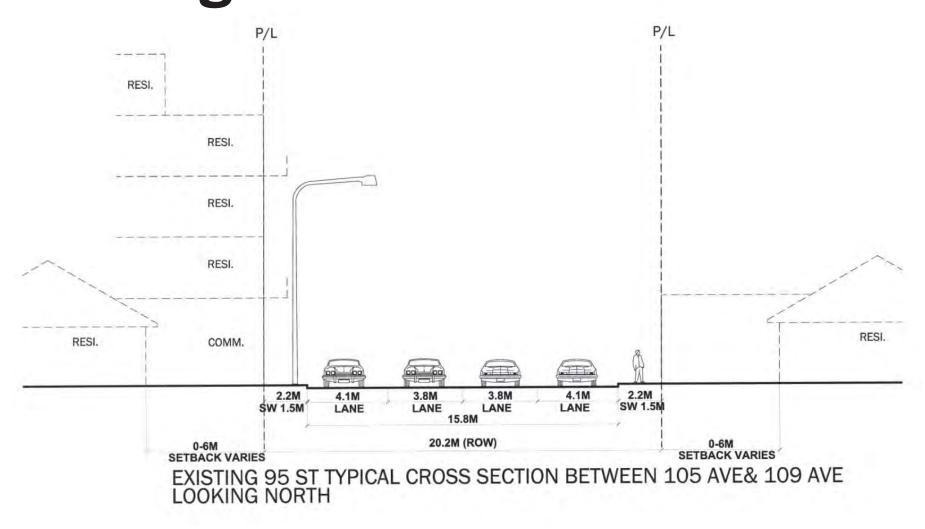




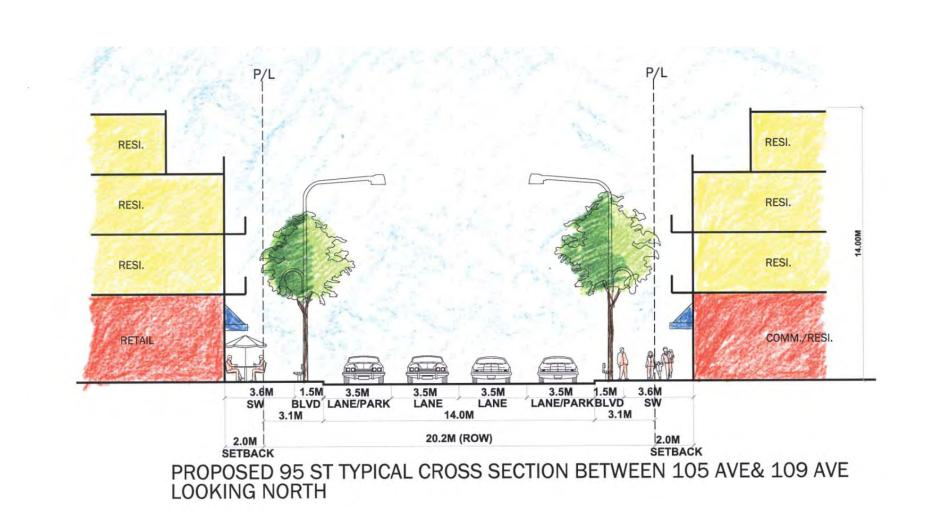


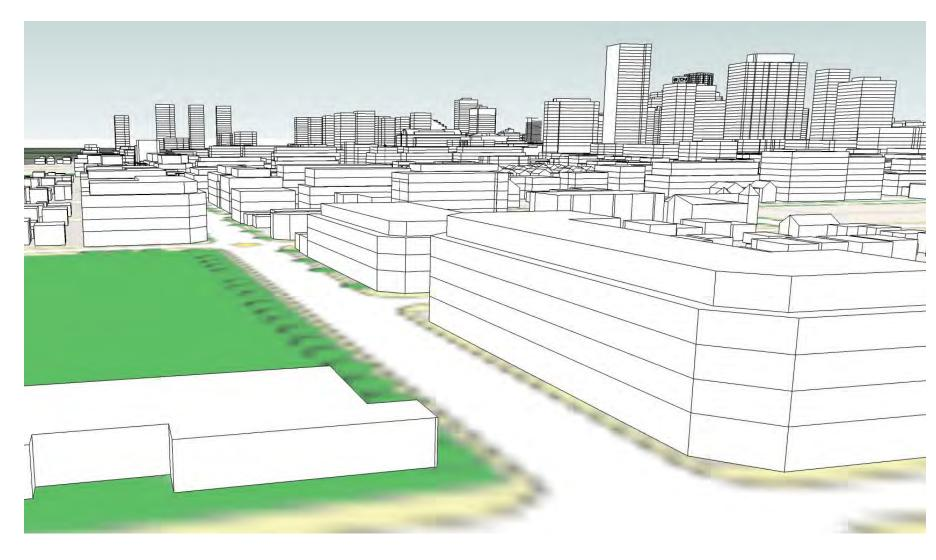


Existing 95 Street



Potential 95 Street





95 Street Looking South

95 Street Proposed Character:

- Extension of Little Italy main street
- Continuation of low-medium rise mixed use
- Enhanced pedestrian connectivity and amenities
- Enhanced cultural character of Little Italy
- Quality public realm









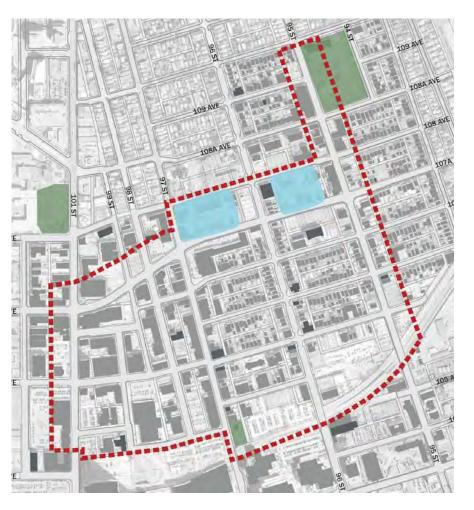


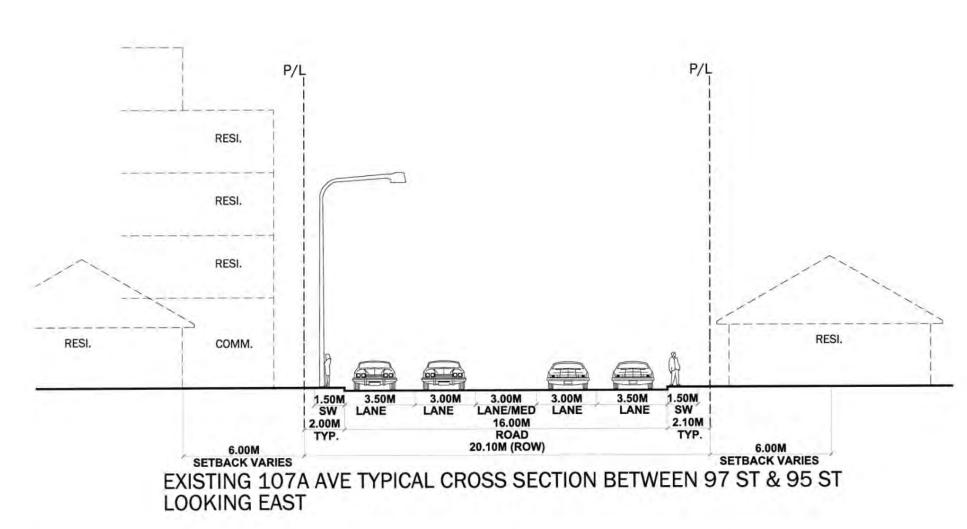
107A Ave Residential/Commercial Precinct

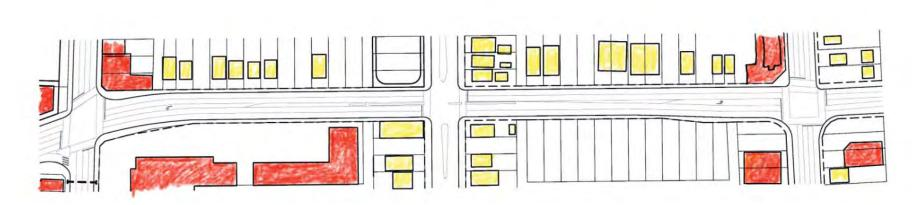






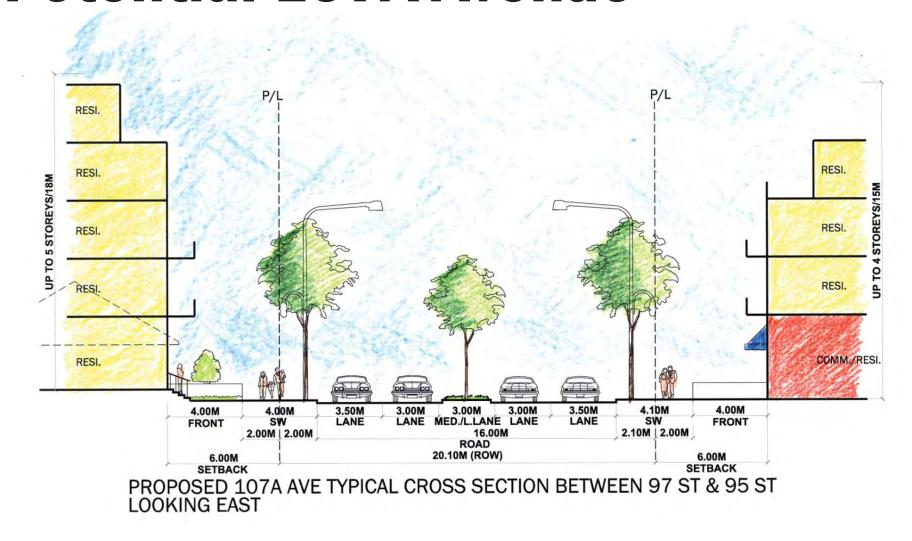


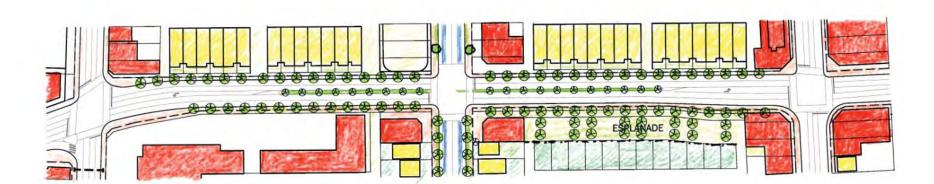




EXISTING 107A AVE STREETSCAPE BETWEEN 97 ST & 95 ST

Potential 107A Avenue

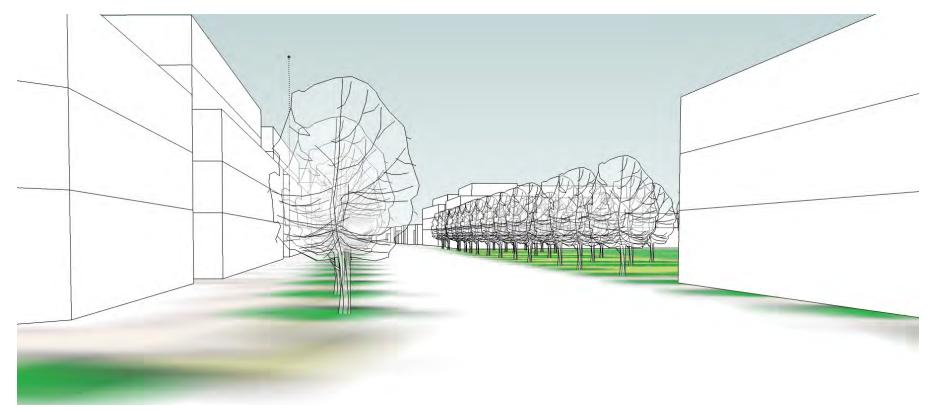




PROPOSED 107A AVE STREETSCAPE BETWEEN 97 ST & 95 ST

107A Ave Proposed Character:

- High quality medium density residential
- Street oriented retail at some locations
- Pedestrian friendly streetscape
- Enhanced pedestrian connectivity between Little Italy & Chinatown



107A Ave Looking East











3D Concept



Perspective - Looking North

Legend:







McCauley Area Proposed Street Improvements up to \$10.5 million

107A Ave. between 95 St. & 97 St.

- Proposed south side pedestrian esplanade between 95 St. & 96 St.
- New lighting
- Street trees where possible
- Median with trees where possible

106 Ave. between 96 St. & 101 St.

- Wider sidewalks
- New themed lighting
- Street trees
- Possible feature at 99 St. intersection

97 St. between the Bridge & 107A Ave.

New themed lighting

95 St. between 107A Ave. & 109A Ave.

- New themed lighting with banners & furnishings
- Possible feature at 108A Ave. intersection

95 St. between LRT x-ing & 107A Ave.

- New themed lighting
- Street trees where possible

Other streets within the study area

• Street trees where possible

